

## City of Chicago



## Office of the City Clerk

#### **Document Tracking Sheet**

**Meeting Date:** 9/6/2017

Sponsor(s): Moreno (1)

Type: Order

Issuance of permits for sign(s)/signboard(s) at 2656 N Elston Ave - southwest elevation Title:

Committee on Zoning, Landmarks and Building Standards **Committee(s) Assignment:** 

# CITY COUNCIL COMMITTEE ON ZONING, LANDMARKS AND BUILDING STANDARDS

## COUNCIL ORDER

| RE: Approval of sign over 100 square feet in area or over 24 feet above grade  |  |  |  |  |  |  |  |
|--|--|--|--|--|--|--|--|
| ORDERED, that the City Council hereby approves the following sign application submitted by:  |  |  |  |  |  |  |  |
| Applicant*: Target   |  |  |  |  |  |  |  |
| (* The Applicant is the owner of the real property or the business tenant of the real property. Do not list the sign contractor, sign erector, sign company or advertising entity in the above space.)   |  |  |  |  |  |  |  |
| This Order approves the following sign in accordance with Municipal Code of Chicago Section 13-20-680:   |  |  |  |  |  |  |  |
| Address of Sign: 2656 N. Elston Ave Chicago, IL 606 47   |  |  |  |  |  |  |  |
| Zoning District: PD 526  |  |  |  |  |  |  |  |
| DOB Sign Permit Application #: 100716769   |  |  |  |  |  |  |  |
| Sign Details:  1. On-premise X OR Off-premise  |  |  |  |  |  |  |  |
| 2. Static sign X OR Dynamic-image display sign   |  |  |  |  |  |  |  |
| 3. Number of sign faces  |  |  |  |  |  |  |  |
| 4. Projecting over the public way No (Yes or No) If yes, Public Way Use #:   |  |  |  |  |  |  |  |
| 5. Dimensions: Length 16 feet inches Height 16 feet inches   |  |  |  |  |  |  |  |
| Total square feet in area: 256 feet inches   |  |  |  |  |  |  |  |
| 6. Height above grade: 26 feet inches  |  |  |  |  |  |  |  |
| 7. Elevation (side of building or lot where the sign will be erected): Southwest   |  |  |  |  |  |  |  |
| 8. Name of Sign Contractor/Erector: Modern Signs, Inc.   |  |  |  |  |  |  |  |
| To be legal, such sign shall comply with all provisions of Title 17 of the Chicago Municipal Code ("Zoning Ordinance") and all other provisions of the Municipal Code governing the permitting, construction and maintenance and removal of signs and sign structures. Failure of the applicant and the applicant's successors to comply shall be grounds for invalidation or revocation of the sign permit. |  |  |  |  |  |  |  |
| Selow 1  |  |  |  |  |  |  |  |
| Alderman Ward  |  |  |  |  |  |  |  |



CITY OF CHICAGO

# DEPARTMENT OF BUILDINGS

#### **Sign Permit Application**

|  |                        |          | 3              | ==   |                             |              |                          |                           |           |           |
|--|------------------------|----------|----------------|--|-----------------------------|--------------|--------------------------|---------------------------|-----------|-----------|
| APPROVAL NUMBER  | j                      | 00716769 | ANNUAL FEE     | WORK CODE  |                             |              | DRAWINGS YES ATTACHED NO |                           |           |           |
| DATE OF APPLICATION 07/24/2017   |                        |          |                | TYPE OF SIGN FLAT OR BOX                         |                             |              |                          |                           |           |           |
| ADDRESS OF SIGN  |                        |          |                |  | 1                           | Ff.          | IN.                      |                           | FT.       | IN        |
| 2656 N ELSTON AVE, 60647-  |                        |          |                |  | LENGTH                      | 16           |                          | HEIGHT                    | 16        | ]         |
| BUILDING   | ORIGINAL PERMIT NUMBER |          |                |  | AREA                        | so ft<br>256 |                          | WEIGHT                    |           | LBS<br>80 |
| TYPE OF PERMIT NEW CONS  | STRUCTION              | (SIGN)   |                |  |                             |              |                          |                           | гт.<br>10 |           |
| PAYER OF ANNUAL INSPECTION BRANDELL, MARLYS  |                        |          |                | SHAPE OF SIGN REGULAR                            |                             |              |                          |                           |           |           |
| 1000 NICOLET MALL  |                        |          |                |  | GN WILL READ                | ·            |                          | <del></del>               | ·-··      |           |
| MINNEAPOLIS, MN 55403<br>(612)761-1547   |                        |          |                | LOGO ONLY  |                             |              |                          |                           |           |           |
| SIGN MANUFACTURER  |                        |          |                |  |                             |              | ····                     |                           |           |           |
| PHILADELPHIA SIGN  |                        |          |                |  | NO OF LAMPS                 |              |                          | TOTAL WATTAGE             |           |           |
| ADDRESS WHERE SIGN CAN BE SEEN PRIOR TO ERECTION   |                        |          |                |  |                             |              |                          |                           |           |           |
|  |                        |          |                | TYPE OF LAMP OTHER                               |                             |              |                          |                           |           |           |
|  |                        |          |                |  | NO. OF BALLAST/TRANSFORMERS |              |                          | INPUT OF TRANSFORMERS     |           |           |
| TICKET NUMBER RE   | I                      |          |                |  | 1                           |              |                          | 120                       |           |           |
| TYPE OF SUPPORT FOR SIGN BUILDING  |                        |          |                |  | CONTRACTOR WILL INSTALL Y   |              |                          | FEEDERS<br>CUSTOMER LEADS |           |           |
| SIGN BOARD SUPPORT MEMBERS STEEL   |                        |          |                | TYPE OF SWITCH SPECIAL                           |                             |              |                          |                           |           |           |
| ANNUAL FEE   | <del></del>            | ·        |                | ız   | OCATION OF SWITCH           | LISTED       | FLUSH TO                 | OGGLE                     |           |           |
| CONSTRUCTION FEE   |                        | 700.00   | \ "            | Si   | GN LOCATION                 | ·            |                          |                           |           |           |
| 1017 B FEE   |                        |          | k # for Zoning |  | NSTALL ILLU                 | JMINATED     | WALL SI                  | GN FACING                 | G         | ĺ         |
| TOTAL FEE  |                        | 700.00   |                | SOUTHWEST OVER PRIVATE PROPERTY. SWITCH IS       |                             |              |                          |                           |           |           |
| AMOUNT PAID  |                        |          | ck # for DCAP  | PART OF UL SIGN. EXISTING SIGNAGE TO BE REMOVED. |                             |              |                          |                           |           |           |
| BALANCE DUE  | \$ 5                   | 500.00   |                | Ľ  | TEMOVED.                    |              |                          |                           |           |           |
| The undersigned certify that the statements in this application are true and correct and that all work done under the proposed permit will conform to the requirements of the Chicago Municipal Code |                        |          |                |  |                             |              |                          |                           |           |           |
|  | <del></del>            |          | F94792         | Γ  |                             |              |                          | na vo                     | NO?       | 993       |

ELECT CONTR
MODERN SIGNS, INC.

ADDRESS
1727 ARMITAGE COURT
ADDISON, IL 60101

SUPERVISOR SIGNATURE

REG. NO

E94792

ELECTR

ADDRESS

1727 ARMITAGE COURT

ADDISON, IL 60101

BOND NO

REG. NO

N93883

SIGN ERECTOR
MODERN SIGNS INC

ADDRESS
1727 ARMITAGE CT
ADDISON IL, 60101SIGNATURE

The permit issued on this application will authorize only signs here applied for If other signs are to be erected they must be covered by additional permits

City of Chicago Rahm Emanuel, Mayor



Department of Buildings

Judith Frydland, Commissioner

| TYPE OF BUSINESS  COMMERCIAL Other: RETAIL   | SIGN BOND REQUIRED?                                  | 3                   |  |  |  |
|--|--|---------------------|--|--|--|
| Name: TARGET   | COUNCIL ORDER REQUIRED X YES                         |                     |  |  |  |
| LIC #. 15538 Renewal Date:   | IS SPECIAL PERMISSION REQUIRED FROM CHIEF ELECTRICAL |                     |  |  |  |
| Projects Over:   | YES  |                     |  |  |  |
| Y Private Property   |  |                     |  |  |  |
| N Public Way Grant Permit #:   | IF YES, ATTACH LETTER OF REQUEST                     | ·                   |  |  |  |
| X Planned Development/Manufacturing PMD/PD#: PD 526  Zoning District: OTHER Other: PD526 | TIME STAMP   |                     |  |  |  |
| Zoning District: OTHER Other: PD526  TYPE OF SIGN:                                       |  |                     |  |  |  |
| ADVERTISING X ILLUMINATE MOVEABLE  |  |                     |  |  |  |
| X BUSINESS FLASHING  |  |                     |  |  |  |
| TOTAL STREET FRONTAGE OF LOT (IN FEET) 1,390   |  |                     |  |  |  |
| TOTAL AREA OF NEW SIGN (SQ.FT.) 256  |  |                     |  |  |  |
| TOTAL AREA OF ALL SIGNS ON LOT (SQ.FT.) 1,126  | •  |                     |  |  |  |
| HEIGHT OF SIGN ABOVE GRADE (TO TOP) 26ft in  |  |                     |  |  |  |
| DISTANCE OF CURB LINE OUTER EDGE (ft) 485  | SIGN CLERK   | APPROVED FOR PERMIT |  |  |  |
| DISTANCE OF STRUCTURE INNER EDGE (ft) 501  |  |                     |  |  |  |
| DISTANCE FROM (ft):  | REMARKS  |                     |  |  |  |
| A. PUBLIC PARK (OVER 10 ACRES) 500   |  |                     |  |  |  |
| B. EXPRESSWAY (IF LESS THAN 1,000 FT.) 1,000   |  |                     |  |  |  |
| C RESIDENCE DISTRICT (ADVERTISING SIGNS ONLY) 50   | :  |                     |  |  |  |
| IF REPLACEMENT SIGN OR CHANGE OF FACE, WHAT DOES THE EXISTING SIGN READ?                 |  |                     |  |  |  |
|  | ·  |                     |  |  |  |
| Original Payce:  |  |                     |  |  |  |
|  | i  |                     |  |  |  |
| Landmark Hold: Status:   | :  |                     |  |  |  |
| ZONING (OFFICE USE ONLY)   | ;  |                     |  |  |  |
|  | ,  |                     |  |  |  |
|  |  |                     |  |  |  |
| 1  |  |                     |  |  |  |
|  |  |                     |  |  |  |
|  |  |                     |  |  |  |
|  |  |                     |  |  |  |
|  |  |                     |  |  |  |
|  | İ  |                     |  |  |  |

## CITY OF CHICAGO SIGN PERMIT APPLICATION CONTINUED Expediter: Address: License #: Phone #: \_\_\_\_\_ Mobile #: \_\_\_\_\_ Email: \_\_\_\_\_ Website: Section 3 - Sign and Structure Details (Please check all that apply) Sign Category: On-Premise (Business ID): Dynamic Static Business License # of Tenant Business: 2938601 Acct #15538 Off-Premise (Advertising): Dynamic Static Temporary: Special Event: Sign will read (Please provide a description, picture and shop drawing): \_\_\_\_ \( \lambda\_{060} \) ON / \( \lambda\_{9} \) Type of sign (Mark all that apply): ☐ Awning ☐ Canopy ☐ Freestanding ☐ Marquee ☐ Projecting ☐ Dynamic Image Display ■ Wall □ Painted □ Cabinet/Frame □ Vinyl □ Projected image □ Flashing ☐ High Rise Building ☐ Hotel/Hospitals ☐ Other buildings: What is the dimension of the wall on which the sign will be installed? 240' > × 28' T Where is sign or sign structure mounted? Inside the building Outside the building Is the sign or sign structure attached to a building or wall?: X Yes No If yes, which wall of building? N E(S W) Which direction does sign copy face? N E/S W Does any portion of the sign, sign structure or attachments cover, obscure or obstruct an existing window in a residential unit whether occupied or not? Yes No Does any portion of the sign, sign structure, or attachments extend on or over the public way? Yes No If yes, what is the public way use permit number? Sign Panels: Back to back within 30 degrees of parallel 🔲 Yes 💆 No Number of Faces: Sign Support Structure: ☐ Pole ☐ Roof ☐ Ground Ø Building ☐ Windows ☐ Other: Does any portion of the sign or sign structure extend 24 inches above the roof line as defined in 17-17-02149 of the Municipal Code of Chicago? ☐ Yes 💆 No Picture or rendering must be attached depicting sign placement with before and after view.

Section 3 continues on next page

# CITY OF CHICAGO SIGN PERMIT APPLICATION CONTINUED

Section 3 continued

| Dimensions of Sign Structure (i.e. cabinet, frame, awning, canopy)   |
|--|
| Length: 16 Feet Inches Height: 16 Feet Inches Depth: Feet 5 Inches   |
| Area: 256 Sq Ft. Weight: 80 lbs.   |
| Shape of Sign: REGULAR   |
| Sign Height above Grade:   |
| From Grade to Bottom of sign or sign structure, whichever is lowest:Ft.  |
| From Grade to Top of sign or sign structure, whichever is highest:Ft.  |
| Is City Council Order required?*   |
| *All signs in excess of 100 Square Feet in area OR in excess of 24 feet above grade require a City Council Order pursuant to Section 13-20-680 of the Municipal Code of Chicago  |
| Dimension of Sign Elements pursuant to Section 17-12-0601 of the Chicago Zoning Ordinance:   |
| Length:FeetInches Height:Feetinches Area:Sq Ft.  |
| Static:   Yes   No   No   No   No   No   No   Number of Lamps:   Total Wattage:   Total W |
| Self Dimming Capability: ☐ Yes ☐ No  |
| What is the total of the sign face area devoted to dynamic image display? Sq Ft.   |
| Section 4 - Zoning Information  Zoning District or Planned Development #:  |
| Is sign located in a special sign district?   Yes  No  |
| If yes: ☐ Michigan Avenue Corridor ☐ Oak Street Corridor ☐ State Street/Wabash Avenue Corridor   |
| Total Street frontage of Zoning Lot: 1390 (Ft.)  |
| Total Area of new sign: 250 (Sq Ft.) Gross Area of all proposed signs: 1029 (Sq Ft.)   |
| REPLACES 204 SF SIGN 97 (SQ FL) REMOVING 1281 SF OF SIGNAGE  |
| Picture or rendering must be attached depicting sign placement with before and after view.   |

Section 4 continues on next page

## CITY OF CHICAGO SIGN PERMIT APPLICATION CONTINUED

Section 4 continued Distance from outer edge of sign or structure to curb line: 485 (Ft.) Distance from inner edge of sign or sign structure to curb line:  $_{\sim}$  50 / Distance from: Public Park 10 acres or more: \_\_\_\_\_\_ (Ft.) Public Park 2 acres or more: \_\_\_\_\_\_ (Ft.) Expressway or Toll Road: \_\_\_\_\_\_ (Ft.) Lake Shore Drive: Michigan Avenue (Oak St. to Roosevelt Rd.): \_\_\_\_\_ (Ft.) Residential District: \_\_\_\_\_\_(Ft.) Residential building in a D district: \_\_\_\_\_\_ (Ft.) Existing off-premise/advertising signs on same side of street? ☐ Yes ☐ No In a B or C District: \_\_\_\_\_\_ (Ft.) In a D or M District: (Ft.) Waterways: Section 5 - Sign Permit History REPLACES 204 SF Does the proposed sign, change, alter or replace an existing sign? ☑ Yes □ No If yes, were permits issued for the sign being replaced, changed or altered? \(\sigma\) Yes \(\sigma\) No If yes, please list each permit number and date each permit was issued: Permit Number: \_\_\_\_\_ Date issued: \_\_\_\_ Permit Number: \_\_\_\_\_ Date issued: \_\_\_\_\_ Permit Number: \_\_\_\_\_ Date issued: \_\_\_\_\_ Permit Number: \_\_\_\_\_ Date issued: \_\_\_\_ Does the proposed sign change a static sign to a dynamic image display sign? Yes No Does the proposed sign change or alter the square footage or the height of the sign or sign structure? \(\sigma\) Yes \(\sigma\) No Section 6 - Attestation and Signatures We, the undersigned, under penalty of perjury, do hereby affirm and attest that the above information is true, complete, and correct and acknowledge that incorrect information is grounds to revoke of rescind a permit. Man Cys Francillosto 7/24/17 Owner of Real Property: Lessee of Real Property: \_\_\_\_ \_\_\_\_\_ Date \_\_\_\_ Expediter: \_\_\_\_\_ Supervising Electrician: \_\_ Sign Erector:

Picture or rendering must be attached depicting sign placement with before and after view.

# CITY OF CHICAGO SIGN PERMIT APPLICATION CONTINUED

|                       | For Office U  | se         |
|-----------------------|---------------|------------|
| ZONIN                 | G             | PUBLIC WAY |
|                       |               |            |
|                       |               |            |
|                       |               |            |
|                       |               |            |
| Review Fee:           |               | •          |
| Zoning Review Fee: \$ | Total Fee: \$ |            |
| Amount Paid: \$       |               |            |

PERMIT IS VALID FOR A PERIOD OF FIVE YEARS AFTER ISSUANCE. IT IS SOLELY THE RESPONSIBILITY OF THE OWNER OR LESSEE TO FILE FOR RENEWAL

\* Once zoning fee is paid, this application is valid for a period of up to six months from payment date.


Applies to sign permits applied for on or after April 2, 2014.

City of Chicago Mayor Rahm Emanuel



Department of Buildings Felicia Davis, Commissioner





DRAWN BY:

6/23/16

1 of 16

ENGINEER SEAL: DWG MUMBER: 868868

SCALE: NTS

D

PHILADELPHIASIGN

707 West Epring Gerdan Street Palmyra, New Jersey 08065

T0942

CUSTOMER:

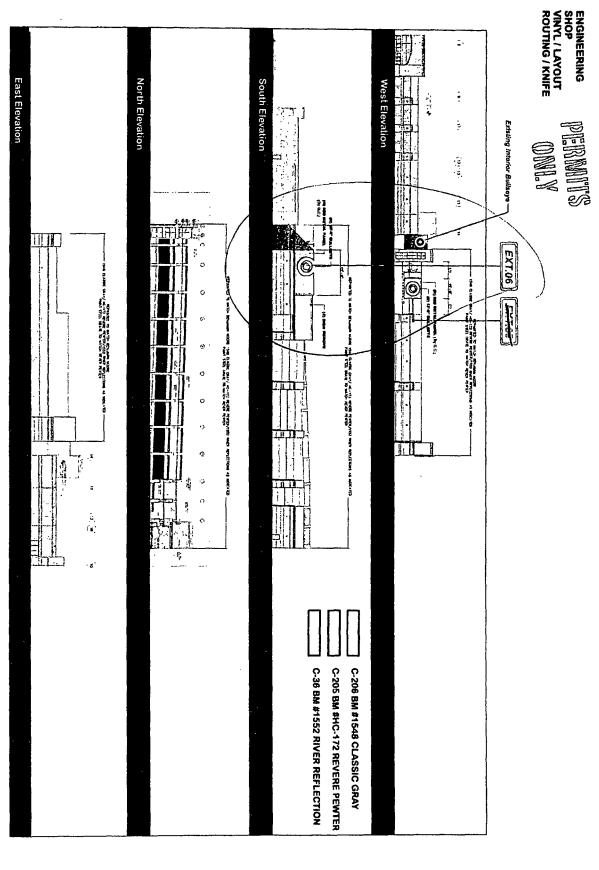
TARGET

SIGN TYPE: Varies

LOCATION:

2656 N. Elston Ave. Chkago, IL 60647

MAX DESIGN WINDS SPEED 90 MPH EXPOSURE C



PROPOSED GARAGE SIGNAGE ELEVATION
SCALE: NTS



707 West Spring Gerden Street Palmyra, New Jersey 06065

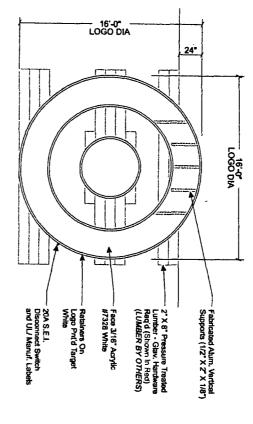
| B68868 | SHEET:<br>3 of 16 | REVISION<br>Number:  | DRAWN BY: | DATE:<br>6/23/16 | LOCATION:<br>2656 N.<br>Chicago,                      | SIGN TYPE:<br>Varies | ,08 NUMBER:<br>T0942 | CUSTOMER: | Phone: 658.<br>Fax: 858.628<br>www.phillad |
|--------|-------------------|----------------------|-----------|------------------|---|----------------------|----------------------|-----------|--|
| 68     | 6                 | :<br>Date<br>6/20/17 | у;        | 16               | )CATION:<br>2656 N. Elston Ave.<br>Chicago, fl. 69647 | ω i <u>i</u>         | BER:                 | SET .     | 6.829.1468<br>29.8549<br>delphiastyn.com   |
|        | ENG DEPT          | By.                  |           |                  |   |                      |                      | ļ         |  |

ENGINEER SEAL:

MAX DESKON YEARD SPEED NO MPH EXPOSURE C

VINYL / LAYOUT ROUTING / KNIFE ENGINEERING SHOP





16' - 0" Bullseye - Elevation - (Sign Ext.06) SCALE: 1/4" = 1' 0"

Square Footage: 256 sq ft (1x Box)

ELECTRICAL LOAD

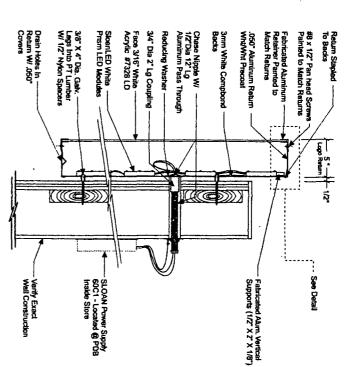
18' LOGO
(5) Amps @ 120 Volts
ELECTRICAL REQVITS
(1) 20 Amps/120 Volt Circuits

2. Letter To Letter Wiring & Final Primary Hook-up
By Others.
3. Sign Shall Be U.L. Listed.
4. Mounting Hardware By Sign Installer.
5. Full Size Drilling Template Furnished With Sign.
Note: This sign is intended to be resided in accordance with the requirements of Ancies 600 of the National Electrical Code and/or other applicable local codes.
This includes proper grounding and boarding of the sign.

ы

By Others.

STANDARD LETTER NOTES:
1. Sufficient Primary Circuit In Vicinity Of Sign



JOB NUMBER:

**T0942** 

CUSTOMER:

TARGET

PHILADELPHIASIGN

707 West Spring Gerden Street Palmyra, New Jersey 08065

Phone: 1558.029,1469 Fax: 856.029.8549 Week philiadalphilasign.com

SIGN TYPE:

Varies

LOCATION:

MIE

Chicago, IL 60647 2656 N. Elston Ave.

6/23/16

DRAWN BY:

REVISION:

Date 6/20/17

중 END DEF7

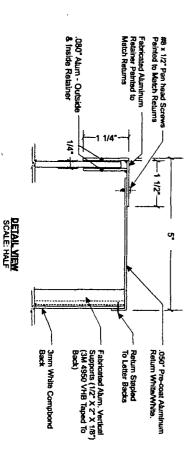
14 of 16

ENGINEER SEAL:

WG NUMBER:

B68868

# TYP. LOGO CROSS SECTION SCALE: 1-1/2" =1'0"



Target White MP LVG 202 Gloss

THE R M DOCUMENT STORM LODGE MANAGEMENT OF THE PART THE PROPERTY OF THE STREET PART THE PROPERTY OF THE PART TH

MAX DESION WIND SPEED TO MPH

ECPOSURE C

City of Chicago::Zoning Website

