

City of Chicago



Or2017-458

Office of the City Clerk

Document Tracking Sheet

Meeting Date: 9/6/2017

Sponsor(s): Moreno (1)

Type: Order

Title: Issuance of permits for sign(s)/signboard(s) at 2656 N

Elston Ave - 514 sq. ft. - northwest elevation

Committee(s) Assignment: Committee on Zoning, Landmarks and Building Standards

CITY COUNCIL COMMITTEE ON ZONING, LANDMARKS AND BUILDING STANDARDS

COUNCIL ORDER

RE: Approval of sign over 100 square feet in area or over 24 feet above grade	
ORDERED, that the City Council hereby approves the following sign application submit	ted by:
Applicant*: Target (* The Applicant is the owner of the real property or the business tenant of the real property contractor, sign erector, sign company or advertising entity in the above space.	
This Order approves the following sign in accordance with Municipal Code of Chicago	Section 13-20-680:
Address of Sign: 2656 N. Elston Ave	Chicago, IL 606 <u>47</u>
Zoning District: PD 526	
DOB Sign Permit Application #: 100716760	
Sign Details: 1. On-premise X OR Off-premise	
2. Static sign X OR Dynamic-image display sign	
3. Number of sign faces 1	
4. Projecting over the public way NO (Yes or No) If yes, Public Way Use #:	
5. Dimensions: Length 42 feet 10 inches Height 12 feet inches	?S
Total square feet in area: 514 feet inches	
6. Height above grade: 24 feet inches	
7. Elevation (side of building or lot where the sign will be erected): northwest	
8. Name of Sign Contractor/Erector: Modern Signs, Inc.	
To be legal, such sign shall comply with all provisions of Title 17 of the Chicago Municip Ordinance") and all other provisions of the Municipal Code governing the permitting, maintenance and removal of signs and sign structures. Failure of the applicant and the successors to comply shall be grounds for invalidation or revocation of the sign permit	construction and e applicant's
pet ou 1	
Alderman Ward	



CITY OF CHICAGO

DEPARTMENT OF BUILDINGS

Sign Permit Application										
APPROVAL NUMBER	APPLICATION NUMBER 100716760	ANNUAL FEE	w	WORK CODE				DRAWINGS YES ATTACHED NO		
DATE OF APPLICATION	07/24/2017		TYPE OF SIGN	FLAT OR	BOX					
ADDRESS OF SIGN 2656 N ELSTON AVE, 60647-			1.ENGTH	FT 42	in 10	неіонт.	гт. 12	IN.		
BUILDING	ORIGINAL PERMIT NUMBER		AREA	SQ FT. 514		WEIGHT		LBS 150		
TYPE OF PERMIT NEW CONS	STRUCTION (SIGN)		SIGN HEIGHT ABOV	'E GRADE/ROOF				гт. 12		
PAYER OF ANNUAL INSPECTION BRANDELL, MARLYS 1000 NICOLET MALL			SHAPE OF SIGN	REGULAR						
MINNEAPOLIS, MN 554 (612)761-1547			SIGN WILL READ TARGET WITH	LOGO	_					
SIGN MANUFACTURER PHILADELPHIA SIGN			NO OF LAMPS TOTAL WATTAGE 150							
ADDRESS WHERE SIGN CAN BE SEEN	PRIOR TO ERECTION		TYPE OF LAMP	OTHER						
TICKET NUMBER 0					NO OF BALLAST/TRANSFORMERS INPUT OF TRANSFORME 1 120					
	UILDING		CONTRACTOR	WILL INSTALL	N	2	EADS			
SIGN BOARD SUPPORT MEMBERS	STEEL		TYPE OF SWITCH	SPECIAL						
ANNUAL FEE		i	LOCATION OF SWITCH	LISTED I	FLUSH TO	OGGLE				
CONSTRUCTION FEE 1017 B FEE TOTAL FEE AMOUNT PAID BALANCE DUE	1,200.00	k # for Zoning	SIGN LOCATION INSTALL ILLUMINATED WALL SIGN FACING NORTHWEST OVER PRIVATE PROPERTY. SWITCH IS PART OF UL SIGN. EXISTING SIGNAGE TO BE REMOVED.							

The understaned certify that the statements in this annification are true and correct and that all work done under the proposed permit will conform to the requirements of the Chicago Municipal Code

	REG. NO	E94792
ELECT CONTR MODERN SIGNS, INC.		ELECTR
ADDRESS 1727 ARMITAGE COURT ADDISON, IL 60101	1	1
SUPERVISOR SIGNATURE WW.	- 1 h	e hy

BOND NO REG. NO N93883

SIGN ERECTOR MODERN SIGNS INC SIGNER

ADDRESS

1727 ARMITAGE CT

ADDISON IL, 60101
SIGNATURE

The permit issued on this application will authorize only signs here applied for If other signs are to be erected they must be covered by additional permits

City of Chicago Rahm Emanuel, Mayor



Department of Buildings

Judith Frydland, Commissioner

TYPE OF BUSINESS COMMERCIAL Other: RETAIL	į	SIGN BOND REQUIRED?	YES
Name: TARGET		COUNCIL ORDER REQUIRED	X YES
LIC#: 15538			
Renewal Date:		IS SPECIAL PERMISSION REQUIRED FRO	OM CHIEF ELECTRICAL
Projects Over:		YES	
Y Private Property			
N Public Way Grant Permit #:		IF YES, ATTACH LETTER OF REQUEST	
X Planned Development/Manufacturing PMD/PD#: PD 5 Zoning District: OTHER Other: PD526	26	TIME STAMP	
TYPE OF SIGN:	,		
ADVERTISING X ILLUMINATE	MOVEABLE		, ,
X BUSINESS FLASHING			
TOTAL STREET FRONTAGE OF LOT (IN FEET)	1,390		
TOTAL AREA OF NEW SIGN (SQ.FT.)	514		
TOTAL AREA OF ALL SIGNS ON LOT (SQ.FT.)	1,126		
HEIGHT OF SIGN ABOVE GRADE (TO TOP)	24ft in		
DISTANCE OF CURB LINE OUTER EDGE (ft)	327	SIGN CLERK	APPROVED FOR PERMIT
DISTANCE OF STRUCTURE INNER EDGE (ft)	327		
DISTANCE FROM (ft):		REMARKS	
A. PUBLIC PARK (OVER 10 ACRES)	500		
B. EXPRESSWAY (IF LESS THAN 1,000 FT.)	1,000		
C. RESIDENCE DISTRICT (ADVERTISING SIGNS ONLY)	50	,	
IF REPLACEMENT SIGN OR CHANGE OF FACE, WHAT DOES THE EXISTING S READ?	BIGN		
Original Payee:			
Landmark Hold: Status:			
ZONING (OFFICE USE ONLY)			
		1	
		•	
		į.	

Section 3 - Sign and Structure Details (Please check all that apply) Sign Category: On-Premise (Business ID): Dynamic Static Business License # of Tenant Business: 2438601 Acct F18538 Off-Premise (Advertising): Dynamic Static Temporary: Special Event: Static Temporary: Special Event: Sign will read (Please provide a description, picture and shop drawing): TARGET WLOGO
Section 3 - Sign and Structure Details (Please check all that apply) Sign Category: On-Premise (Business ID): Dynamic Static Business License # of Tenant Business: 2438601 Acct #15538 Off-Premise (Advertising): Dynamic Static Temporary: Dynamic Static Temporary: Special Event: Sign will read (Please provide a description, picture and shop drawing): TARGET Whose
(Please check all that apply) Sign Category: On-Premise (Business ID): Dynamic Static Business License # of Tenant Business: 2438601
Sign Category: On-Premise (Business ID): Dynamic Static Business License # of Tenant Business: Z438601 Acct #15538 Off-Premise (Advertising): Dynamic Static Temporary: Special Event: Sign will read (Please provide a description, picture and shop drawing): TARGET LOGO
On-Premise (Business ID): Dynamic Static Business License # of Tenant Business: 2438601
Business License # of Tenant Business: 2438601 Acct #15538 Off-Premise (Advertising): Dynamic Static Temporary: Special Event:
Temporary: Special Event: Static Sign will read (Please provide a description, picture and shop drawing): TARGET LUGO
Temporary: Special Event: Static Sign will read (Please provide a description, picture and shop drawing): TARGET LUGO
Type of sign (Mark all that apply):
Alta at a But from the way which the
☐ Awning ☐ Canopy ☐ Freestanding ☐ Marquee ☐ Projecting ☐ Dynamic Image Display
W Wall □ Painted □ Cabinet/Frame □ Vinyl □ Projected image □ Flashing
☐ High Dice Building ☐ Hotel/Hospitals ☐ Other buildings
What is the dimension of the wall on which the sign will be installed? $525 \rightarrow \times 28^{\circ}$
Where is sign or sign structure mounted? ☐ Inside the building ❷ Outside the building Is the sign or sign structure attached to a building or wall?: ❷ Yes ☐ No If yes, which wall of building? N E S ❷ Is this a freestanding sign? ☐ Yes ❷ No Location of sign on lot: N E S W Which direction does sign copy face? N E S ❷
Does any portion of the sign, sign structure or attachments cover, obscure or obstruct an existing window in a residential unwhether occupied or not? Yes No
Does any portion of the sign, sign structure, or attachments extend on or over the public way? Yes X No
If yes, what is the public way use permit number?
Sign Panels: Back to back within 30 degrees of parallel
Number of Faces:
Sign Support Structure: □ Pole □ Roof □ Ground ☑ Building □ Windows □ Other:
Does any portion of the sign or sign structure extend 24 inches above the roof line as
defined in 17-17-02149 of the Municipal Code of Chicago? Tyes 🗱 No
Picture or rendering must be attached depicting sign placement with before and after view.

Section 3 continues on next page

CITY OF CHICAGO SIGN PERMIT APPLICATION CONTINUED Section 3 continued Dimensions of Sign Structure (i.e. cabinet, frame, awning, canopy) Length: 42 Feet 10 Inches Height: 12 Feet Inches Depth: Feet 5 Inches Area: 514 Sq Ft. Weight: 150 lbs. Shape of Sign: IRREGULAR Sign Height above Grade: From Grade to Bottom of sign or sign structure, whichever is lowest: ____/ Z___Ft. From Grade to Top of sign or sign structure, whichever is highest: 24 Ft. *All signs in excess of 100 Square Feet in area OR in excess of 24 feet above grade require a City Council Order pursuant to Section 13-20-680 of the Municipal Code of Chicago Dimension of Sign Elements pursuant to Section 17-12-0601 of the Chicago Zoning Ordinance: Length: _____Feet _____Inches Height: _____Feet ____inches Area: Sq Ft. Electrical Contractor will Install: Feeders: Yes No Customer Leads: Yes No Number of Lamps: _____ Total Wattage: ____/SD___ Type of Lamp: ____LE \(\Delta \) Number of Ballast/Transformers: _____ Input of Transformers: _____ 12-0 Type of Switch: SPECIAL Location of Switch: LISTED FLUSH TOGGLE Static: Yes No Illuminated: XYes I No If yes - External Internal X Dynamic Image Display:

Yes
No (An affidavit of compliance is required for all dynamic image display signs pursuant to Section 13-20-675(d)(2) of the Municipal Code of Chicago.) Max Nits Max Foot Candles Message Time (Screen Hold): seconds What is the total of the sign face area devoted to dynamic image display? ______Su Ft. **Section 4 - Zoning Information** Zoning District or Planned Development #: PD 526 is sign located in a special sign district? 🗆 Yes 💢 No If yes:

Michigan Avenue Corridor
Oak Street Corridor
State Street/Wabash Avenue Corridor Total Street frontage of Zoning Lot: 1390 (Ft.) Total Area of new sign: 514 (Sq Ft.) Gross Area of all proposed signs: 1029 (Sq Ft.)

REPLACES 480 SF 514N

> Picture or rendering must be attached depicting sign placement with before and after view. Section 4 continues on next page

Total Area of all existing signs on Zoning Lot: 97 (Sq Ft.) REMOVING 1281 SF OF SIGNAGE

CITY OF CHICAGO SIGN PERMIT APPLICATION CONTINUED

Section 4 continued Distance from outer edge of sign or structure to curb line: 327 (Ft.) Distance from inner edge of sign or sign structure to curb line: 327 (Ft.) Distance from: Public Park 10 acres or more: (Ft.) Public Park 2 acres or more: ______(Ft.) Expressway or Toll Road: ______ (Ft.) Lake Shore Drive: ______(Ft.) Michigan Avenue (Oak St. to Roosevelt Rd.): _____ (Ft,) Residential District: _____(Ft.) Residential building in a D district: Existing off-premise/advertising signs on same side of street? \(\square\$ Yes \(\square\$ No. In a B or C District: ______ (Ft.) In a D or M District: ______(Ft.) Waterways: _____ (Ft.) **Section 5 - Sign Permit History** REPLACES 480 SF SIGN Does the proposed sign, change, after or replace an existing sign? 🔀 Yes 🔲 No If yes, were permits issued for the sign being replaced, changed or altered? \(\sigma\) Yes \(\sigma\) No \(\lambda\) If yes, please list each permit number and date each permit was issued: Permit Number: _____ Date issued: _____ Permit Number: _____ Date issued: _____ Permit Number: _____ Date issued: _____ Permit Number: _____ Date issued: ____ Does the proposed sign change a static sign to a dynamic image display sign? \(\sigma\) Yes \(\sigma\) No Does the proposed sign change or alter the square footage or the height of the sign or sign structure? \(\sigma\) Yes \(\sigma\) No Section 6 - Attestation and Signatures We, the undersigned, under penalty of perjury, do hereby affirm and attest that the above information is true, complete, and correct and acknowledge that incorrect information is grounds to revoke of rescind a permit. Man Cys Fear belloate 7/24/17 Lessee of Real Property: ___ ____ Date ____ Expeditor: Supervising Electrician: ___ Sign Erector: ___

Picture or rendering must be attached depicting sign placement with before and after view.

CITY OF CHICAGO SIGN PERMIT APPLICATION CONTINUED.

	For Office Use	
ZONIN	G	PUBLIC WAY
		,
n Review Fee:	Total Con. C	
Zoning Review Fee: \$ Amount Paid: \$	Total Fee: \$ Balance Due: \$	

• Once zoning fee is paid, this application is valid for a period of up to six months from payment date.

Applies to sign permits applied for on or after April 2, 2014.


PERMIT IS VALID FOR A PERIOD OF FIVE YEARS AFTER ISSUANCE. IT IS SOLELY THE RESPONSIBILITY OF THE OWNER OR LESSEE TO FILE FOR RENEWAL

City of Chicago Mayor Rahm Emanuel



Department of Buildings Felicia Davis, Commissioner





REVISION:
Number Date
4 6/20/17

8HEET: 1 of 16

DWG MUMBER: .

ENGINEER SEAL:

DRAWN BY:

DATE: 6/23/16

SCALE: NTS



PHILADELPHIASIGN

707 West Spring Gerden Street Palmyra, New Jersey 00065

CUSTOMER:

TARGET

JOB NUMBER:

T0942

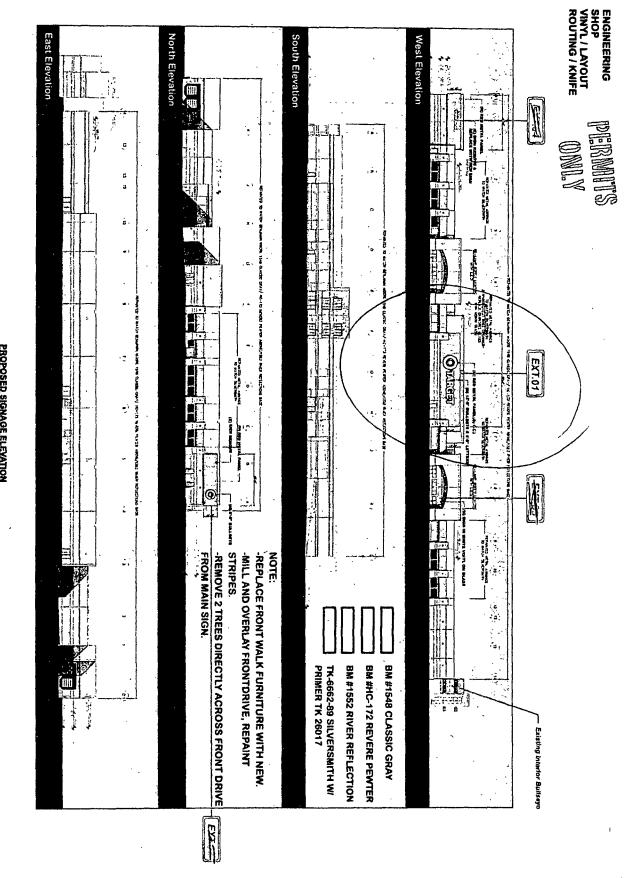
SIGN TYPE: Varies

LOCATION:

2656 N. Elston Ave. Chicago, IL 60647

Phone: 156.829, 1460 Fac: 856.829.8549 www.philadelphiasign.com

MAX DESIGN WIND SPEED SO MPH EXPOSURE C



ENGINEER BEAL:


MAX DESIGN WOND SPEED SO MPH EXPOSURE C

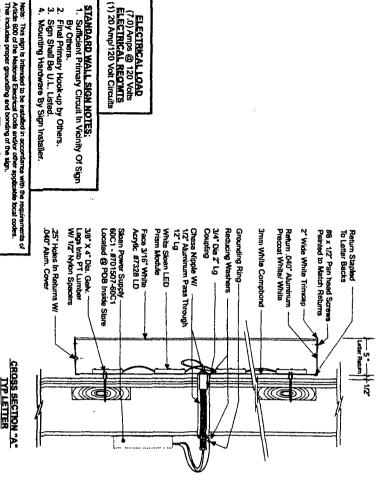
PROPOSED SIGNAGE ELEVATION
SCALE: NTS

DATE: 6/23/16 SIGN TYPE: Varies REVISION: JOB NUMBER: CUSTOMER: 2 of 16 DRAWN BY: 707 Wast Spring Genden Street Palmyra, New Jersey 05065 PHILADELPHIASIGN 13375 OCATION: **T0942** SINGING THE WOLLD S JOAKDS TO LIVE JWG NUMBER: DCH TARGET Phone: 850,829,1460 Paz. 650,829,8549 Persephiladish Masign.com B68868 Chicago, IL 60647 2656 N. Elston Ave. Date: 6/20/17 충용 ENG DEPT

ENGINEERING SHOP VINYL / LAYOUT ROUTING / KNIFE

premination





ELECTRICAL LOAD
(7.0) Amps @ 120 Volts
ELECTRICAL RECTITS
(1) 20 Amp/120 Volt Circuits

STANDARD WALL SIGN NOTES:

1. Sufficient Primary Circuit In Vicinity Of Sign

By Others.

Final Primary Hook-up by Others.

Sign Shall Be U.L. Listed.

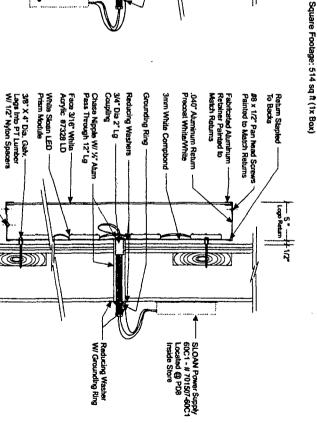
Mounting Hardware By Sign Installer.

CROSS SECTION "A"

TYP LETTER

SCALE: 1-1/2" =1'0"

.25" Holes in Returns W/-



ENGOVEER SEAL:


B66868

REVISION: CUSTOMER: DWG NUMBER: 5 of 16 9 SIGN TYPE: JOB NUMBER: 707 West Spring Gerden Street Palmyrs, New Jersey 05065 PINGHE THE WOLLD S STANDS TO LIFE PHILADELPHIASIGN LOCATION: S **Varies** HAWARY: **T0942** hone: 858,829,1460 'ax: 858,829,8549 rww.philiadelphiasign.com 6/23/16 Chicago, IL 60647 2656 N. Elston Ave. TARGET 024. 8/29/17 ENG DEPT 5 %

THE IS AN OPPOSED CONTRICTED PARAMETERS OF THE PROPERTY OF THE

MAX DESIGN WIND SPEED 90 MPH

CROSS SECTION "B"
TYP LOGO
SCALE: 1-1/2" =1'0"



SIGN TYPE: Varies

LOCATION:

2656 N. Elston Ave. Chicago, IL 60647

JOB NUMBER:

T0942

CUSTOMER:

TARGET

Phone: 856.829,1460 Fax: 856.629.8549 www.phthadalphlasign.com

707 West Spring Cerden Street Pubnyra, New Jersey 08065

12' Ø Logo W/ 5'-8" Letters @ 40' - 0" L = 480 Sq Ft

Existing Front / West Elevation Scale, NTS

THE S AS SCHOOL SEPARATED COLUMN COSCIDE OF POAR IT & CAMBETTED FOR YOU FEMALE ON THE ASSAURTED AND ATTACK FEMALE ON THE ASSAURT OF A THE ASSAURT SCHOOL THE ASSAURT AS A THE ASSAURT FEMALE ASSAURT AS A THE ASSAURT ASSAURT SCHOOL THE ASSAURT ASSAURT ASSAURT ASSAURT SCHOOL TO ASSAURT ASSAURT ASSAURT ASSAURT ASSAURT.	MAX DESIGN WHID SPEED 90 MPH EXPOSURE C	ENGREER SEAL:	B68868	SHEET: ENGGEPT 6 of 16	REVISION: Number: Date By: 4 6/20/17 DCH	DRAWN BY: DCH	6/23/16



City of Chicago::Zoning Website

