

City of Chicago

Office of the City Clerk

Document Tracking Sheet



SO2017-4814

Meeting Date:

Sponsor(s):

Type:

Title:

Committee(s) Assignment:

6/28/2017

Misc. Transmittal

Ordinance

Zoning Reclassification Map No. 13-H at 2256 W Foster Ave - App No. 19267T1 Committee on Zoning, Landmarks and Building Standards

ţ,

19267 INTRO. DATE: JUNE 28, 2017

١.

ORDINANCE

BE IT ORDAINED BY THE CITY COUNCIL OF THE CITY OF CHICAGO:

SECTION 1. Title 17 of the Municipal Code of Chicago, the Chicago Zoning Ordinance, is hereby amended by changing all of the RS-3 Residential Single-Unit (Detached House) District, as shown on Map 13-H in the area bounded by:

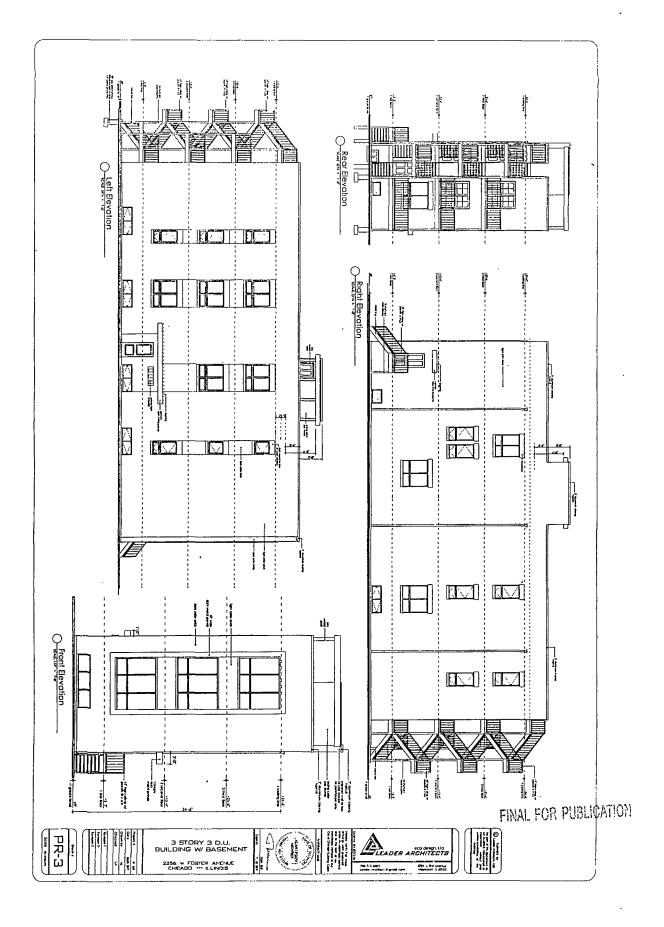
West Foster Avenue, a line 24.22 feet East of North Oakley Avenue, the alley North of and parallel to West Foster Avenue, and North Oakley Avenue.

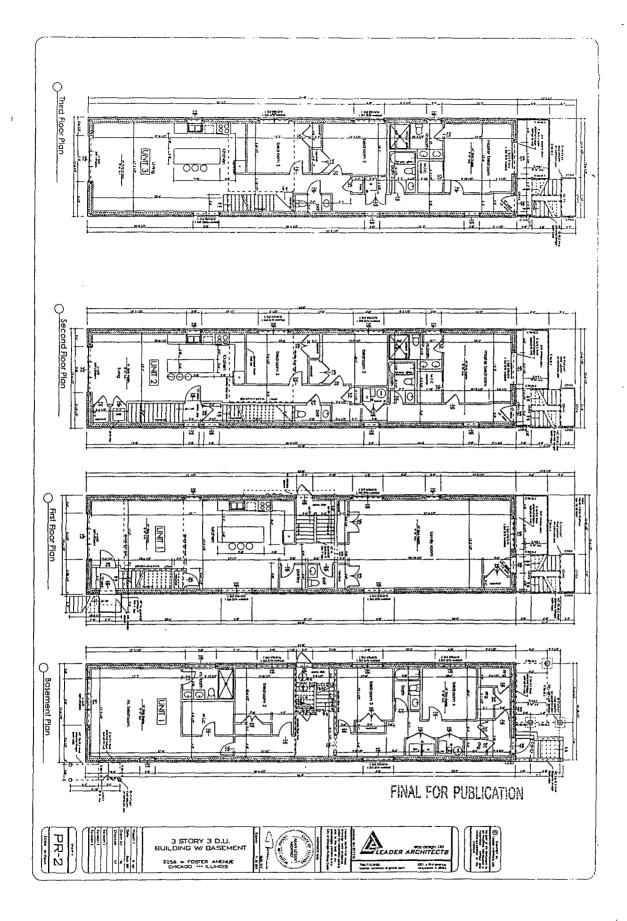
To those of RM-4.5 Residential Multi-Unit District

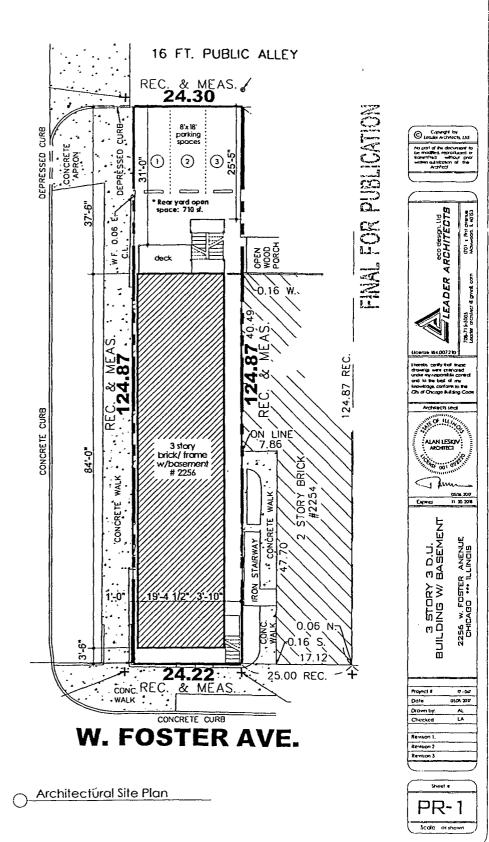
SECTION 2. This ordinance shall be in force and effect from and after its passage and due publication.

Common Address of Property: 2256 West Foster Avenue, Chicago, Illinois

- r







r

,