

City of Chicago

Office of the City Clerk

Document Tracking Sheet



SO2017-5491

Meeting Date:

Sponsor(s):

Type:

Title:

Committee(s) Assignment:

7/26/2017

Misc. Transmittal

Ordinance

Zoning Reclassification Map No. 3-G at 1420 W Chestnut St - App No. 19308T1 Committee on Zoning, Landmarks and Building Standards

Application Number: 19308 T1

SUBSTITUTE ORDINANCE

BE IT ORDAINED BY THE CITY COUNCIL OF THE CITY OF CHICAGO: SECTION 1. Title 17 of the Municipal Code of Chicago, the Chicago Zoning Ordinance is hereby amended by changing all of the RS3 Residential Single–Unit (Detached House) District symbols as shown on Map No. 3 - G in the area bounded by:

The public alley next North of and parallel to West Chestnut Street; a line 192 feet West of and parallel to North Noble Street; West Chestnut Street; a line 216 feet West of and parallel to North Noble Street.

To those of an RM4.5, Residential Multi-Unit District

SECTION 2. This Ordinance takes effect after its passage and due publication.

Common address of property: 1420 West Chestnut Street, Chicago IL.

FINAL FOR FUELICATION

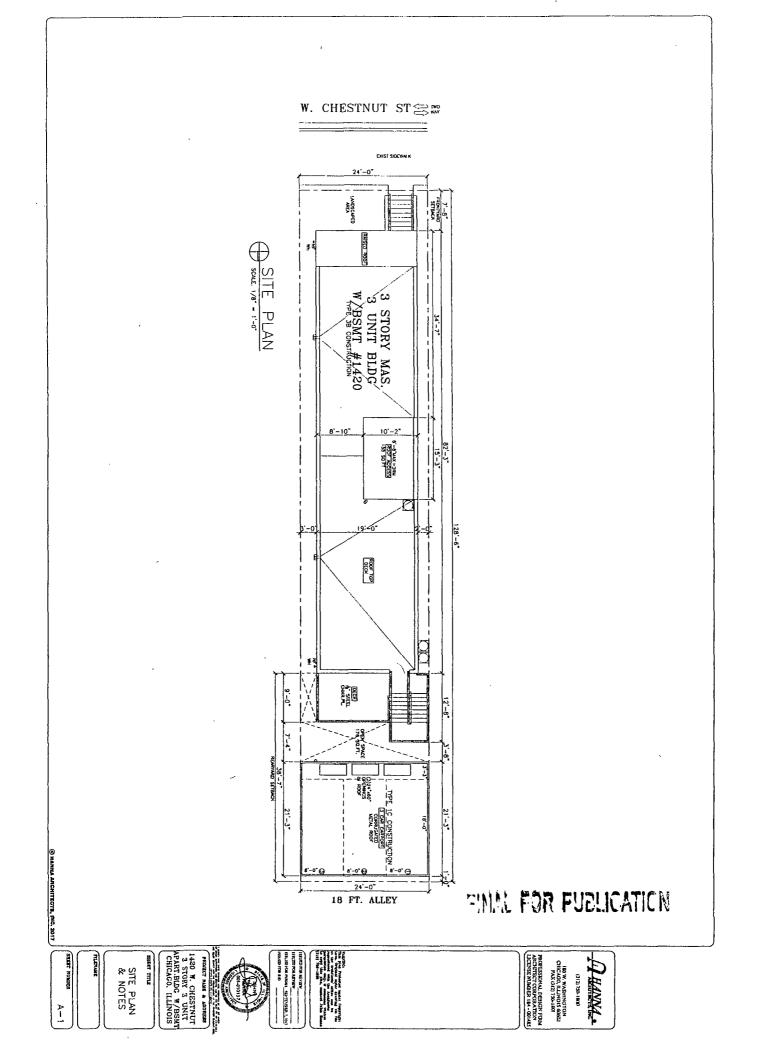
Application Number: 19308 T1

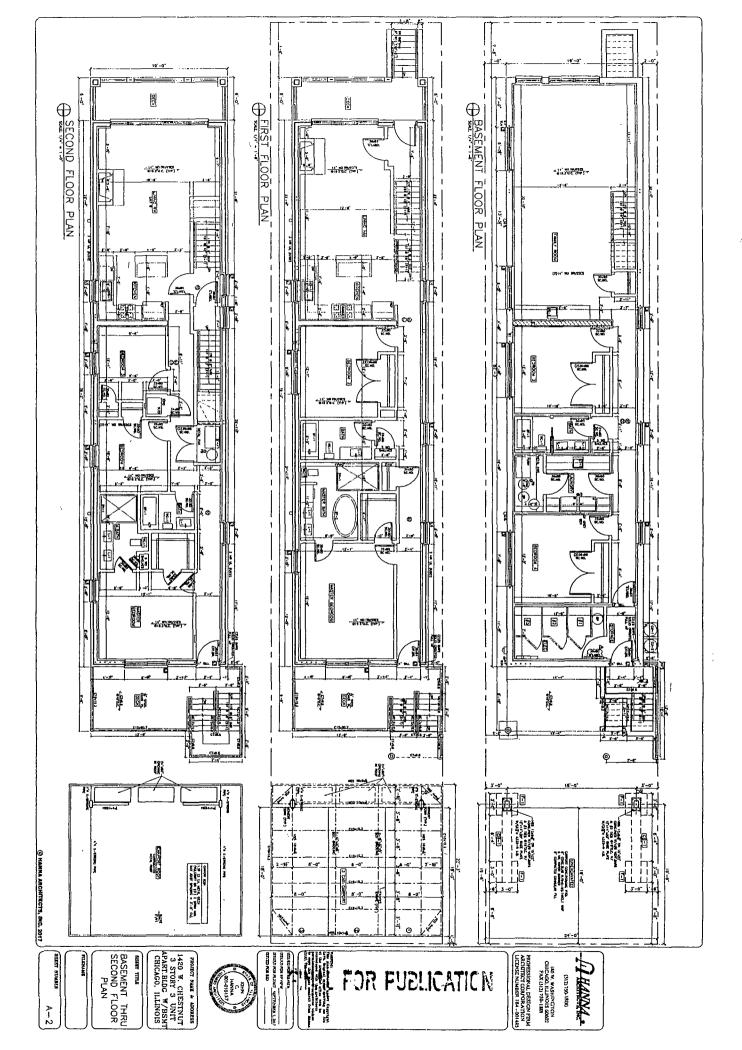
SUBSTÍTUTE NARRATIVE FOR TYPE 1 REZONING FOR 1420 WEST CHESTNUT STREET, CHICAGO, ILLINOIS

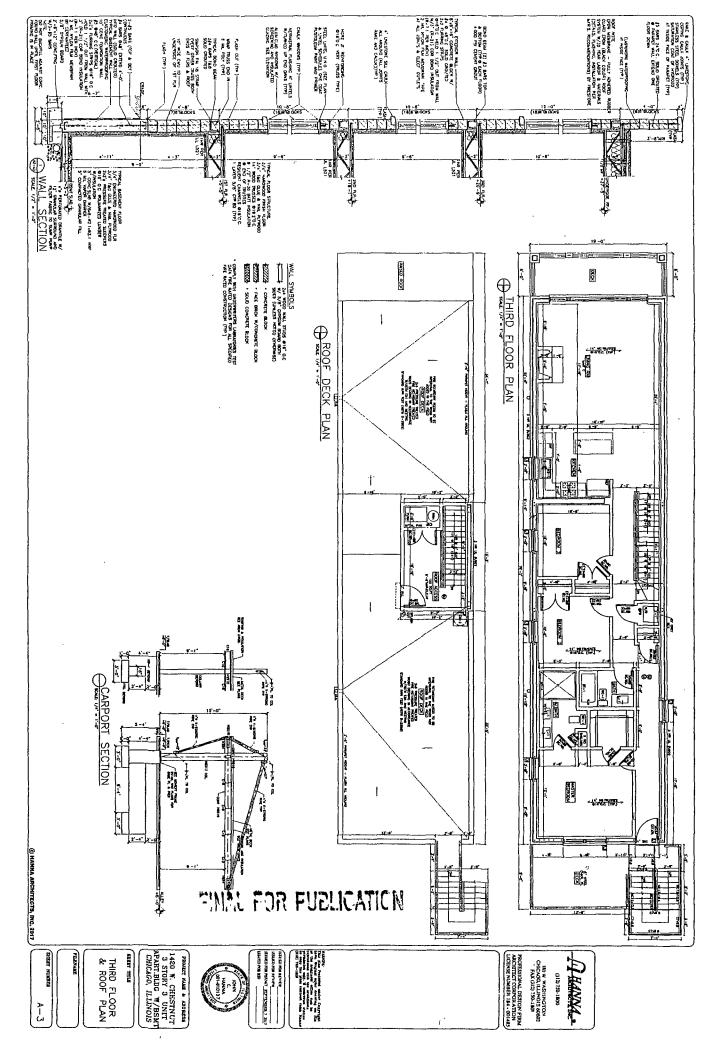
The subject property is improved with a residential building. The Applicant needs a zoning change in order to comply with a minimum lot area and maximum floor area in order to build a new 4-story residential building with 3 dwelling units.

Project Description:	Zoning Change from an RS3 to an RM4.5
Use:	Residential building with 3 dwelling units
Floor Area Ratio:	1.42
Lot Area:	3,084 square feet
Building Floor Area:	4,380 square feet
Density:	1,028 square feet per dwelling unit
Off- Street parking:	Parking spaces: 3
Set Backs:	Front: 7 feet 8 inches East Side: 3 feet / West Side: 2 feet Rear: 38 feet 7 inches Rear Yard Open space: 176 square feet
Building height:	37 feet 5 inches

FINAL FOR FUELICATION







.

