

City of Chicago



O2018-636

Office of the City Clerk

Document Tracking Sheet

Meeting Date:

1/17/2018

Sponsor(s):

Sawyer (6)

Type:

Ordinance

Title:

Zoning Reclassification Map No. 16-F at 6745-6859 S

Normal Ave; 300-458 W 69th St

Committee(s) Assignment:

Committee on Zoning, Landmarks and Building Standards

ORDINANCE

BE IT ORDAINED BY THE CITY COUNCIL OF THE CITY OF CHICAGO:

SECTION 1: That the Chicago Zoning Ordinance be amended by changing all of the RT-4 Residential Two Flat, Townhouse and Multi-Unit District symbols and indications as shown on Map 16-F in the area bounded by:

South Normal Avenue; West Normal Parkway; the western right-of-way line of the Chicago Rock Island and Pacific Railroad; and West 69th Street.

to those of an Institutional Planned Development No. _____, which is hereby established in the area above described, subject to such Use and Bulk Regulations as set forth in the Plan of Development herewith attached and made a part hereof and to no others.

SECTION 2: This Ordinance shall be in full force and effect from and after its passage.

Roderick T. Sawyer

Alderman, 6th Ward

INSTITUTIONAL PLANNED DEVELOPMENT NO.

PLANNED DEVELOPMENT STATEMENTS

- 1. The area delineated herein as Institutional Planned Development Number ______, ("Planned Development") consists of approximately 1,083,250 net square feet of property (24.86 acres) which is depicted on the attached Planned Development Boundary, Property Line and Subarea Map ("Property") and is controlled by the Board of Education of the City of Chicago (the "Applicant").
- 2. The requirements, obligations and conditions contained within this Planned Development shall be binding upon the Applicant, its successors and assigns and, if different than the Applicant, the legal title holders and any ground lessors. All rights granted hereunder to the Applicant shall inure to the benefit of the Applicant's successors and assigns and, if different than the Applicant, the legal title holder and any ground lessors. Furthermore, pursuant to the requirements of Section 17-8-0400 of the Chicago Zoning Ordinance, the Property, at the time of application for amendments, modifications or changes (administrative, legislative or otherwise) to this Planned Development are made, shall be under single ownership or designated control. Single designated control is defined in Section 17-8-0400 of the Zoning Ordinance.
- 3. All applicable official reviews, approvals or permits are required to be obtained by the Applicant or its successors, assignees or grantees. Any dedication or vacation of streets or alleys or grants of easements or any adjustment of the right-of-way shall require a separate submittal to the Department of Transportation on behalf of the Applicant or its successors, assign or grantees.

Any requests for grants of privilege, or any items encroaching on the public way, shall be in compliance with the Plans.

Ingress or egress shall be pursuant to the Plans and may be subject to the review and approval of the Departments of Planning and Development and Transportation. Closure of all or any public street or alley during demolition or construction shall be subject to the review and approval of the Department of Transportation.

All work proposed in the public way must be designed and constructed in accordance with the Department of Transportation Construction Standards for Work in the Public Way and in compliance with the Municipal Code of the City of Chicago. Prior to the issuance of any Part II approval, the submitted plans must be approved by the Department of Transportation.

4. This Plan of Development consists of 15 Statements: a Bulk Regulations Table; an Existing Zoning Map; an Existing Land-Use Map; a Planned Development Boundary, Property Line and Subarea Map; Site and Landscape Plan; and Building Elevations dated January 17, 2018, submitted herein. In any instance where a provision of this Planned

APPLICANT: ADDRESS:

Alderman Sawyer on behalf of The Board of Education of the City of Chicago

EILING DATE:

6745-6859 South Normal Avenue; 300-458 West 69th Street

FILING DATE:

January 17, 2018

TBD

PLAN COMMISSION DATE:

Development conflicts with the Chicago Building Code, the Building Code shall control. This Planned Development conforms to the intent and purpose of the Zoning Ordinance, and all requirements thereto, and satisfies the established criteria for approval as a Planned Development. In case of a conflict between the terms of this Planned Development Ordinance and the Zoning Ordinance, this Planned Development Ordinance shall control.

- 5. The following uses are allowed in the area delineated herein: Subarea A-school, athletic facilities, accessory parking and related accessory uses; Subarea B-school, daycare, power plant, accessory parking and related accessory uses.
- 6. On-Premise signs and temporary signs, such as construction and marketing signs, shall be permitted within the Planned Development, subject to the review and approval of the Department of Planning and Development. Off-Premise signs are prohibited within the boundary of the Planned Development.
- 7. For purposes of height measurement, the definitions in the Zoning Ordinance shall apply. The height of any building shall also be subject to height limitations, if any, established by the Federal Aviation Administration.
- 8. The maximum permitted Floor Area Ratio ("FAR") for the site shall be in accordance with the attached Bulk Regulations Table. For the purposes of FAR calculations and measurements, the definitions in the Zoning Ordinance shall apply. The permitted FAR identified in the Bulk Regulations Table has been determined using a total Net Site Area of 1,083,250 square feet, a Net Site Area for Subarea A of 829,115 square feet and a Net Site Area for Subarea B of 254,135 square feet.
- 9. The Site and Landscape Plan shall be in substantial conformance with the Landscape Ordinance and any other corresponding regulations and guidelines. Final landscape plan review and approval will be by the Department of Planning and Development. Any interim reviews associated with site plan review or Part II reviews are conditional until final Part II approval. The Department of Planning and Development acknowledges and agrees that no site or building improvements are contemplated nor required in Subarea B as part of this Planned Development.
- 10. The Applicant shall comply with Rules and Regulations for the Maintenance of Stockpiles promulgated by the Commissioners of the Departments of Streets and Sanitation, Fleet and Facility Management and Buildings, under Section 13-32-085 of the Municipal Code, or any other provision of that Code.
- 11. The terms and conditions of development under this Planned Development ordinance may be modified administratively, pursuant to section 17-13-0611-A of the Zoning Ordinance by the Zoning Administrator upon the application for such a modification by the Applicant, its successors and assigns and, if different than the Applicant, the legal title holders and any ground lessors.

APPLICANT:

Alderman Sawyer on behalf of The Board of Education of the City of Chicago

ADDRESS:

6745-6859 South Normal Avenue; 300-458 West 69th Street

FILING DATE:

January 17, 2018

TBD

PLAN COMMISSION DATE:

- 12. The Applicant acknowledges that it is in the public interest to design, construct and maintain the project in a manner which promotes, enables and maximizes universal access throughout the Property. Plans for all buildings and improvements on the Property shall be reviewed and approved by the Mayor's Office for People with Disabilities to ensure compliance with all applicable laws and regulations related to access for persons with disabilities and to promote the highest standard of accessibility.
- 13. The Applicant acknowledges that it is in the public interest to design, construct, renovate and maintain all buildings in a manner that provides healthier indoor environments, reduces operating costs and conserves energy and natural resources. The Applicant shall obtain the number of points necessary to meet the requirements of the Chicago Sustainable Development Policy, in effect at the time the Part II review process is initiated for each improvement that is subject to the aforementioned Policy and must provide documentation verifying compliance.
- 14. The Applicant acknowledges that it is the policy of the City to maximize opportunities for Minority and Women-owned Business Enterprises ("M/WBEs") and city residents to compete for contracts and jobs on construction projects approved through the planned development process. To assist the city in promoting and tracking such M/WBE and city resident participation, an applicant for planned development approval shall provide information at three points in the city approval process. First, the applicant must submit to DPD, as part of its application for planned development approval, an M/WBE Participation, Proposal. The M/WBE Participation Proposal must identify the applicant's goals for participation of certified M/WBE firms in the design, engineering and construction of the project, and of city residents in the construction work. The city encourages goals of 26% MBE and 6% WBE participation (measured against the total construction budget for the project or any phase thereof), and (ii) 50% city resident hiring (measured against the total construction work hours for the project or any phase thereof). The M/WBE Participation Proposal must include a description of the Applicant's proposed outreach plan designed to inform M/WBEs and city residents of job and contracting opportunities. Second, at the time of the Applicant's submission for Part II permit review for the project or any phase thereof, the Applicant must submit to DPD (a) updates (if any) to the Applicant's preliminary outreach plan, (b) a description of the Applicant's outreach efforts and evidence of such outreach, including, without limitation, copies of certified letters to M/WBE contractor associations and the ward office of the alderman in which the project is located and receipts thereof (c) responses to the Applicant's outreach efforts, and (d) updates (if any) to the applicant's M/WBE and city resident participation goals. Third, prior to issuance of a Certificate of Occupancy for the project or any phase thereof, the Applicant must provide DPD with the actual level of M/WBE and city resident participation in the project or any phase thereof, and evidence of such participation. In addition to the forgoing, DPD may request such additional information as the department determines may be necessary or useful in evaluating the extent to which M/WBEs and city residents are informed of and utilized in planned development projects. All such information will be provided in a form acceptable to the

APPLICANT: Alderman Sawyer on behalf of The Board of Education of the City of Chicago

ADDRESS: 6745-6859 South Normal Avenue; 300-458 West 69th Street

FILING DATE: January 17, 2018

PLAN COMMISSION DATE: TBD

Zoning Administrator. DPD will report the data it collects regarding projected and actual employment of M/WBEs and city residents in planned development projects twice yearly to the Chicago Plan Commission and annually to the Chicago City Council and the Mayor.

15. This Planned Development shall be governed by Section 17-13-0612 of the Zoning Ordinance. Should this Planned Development ordinance lapse, the Commissioner of the Department of Planning and Development shall initiate a Zoning Map Amendment to rezone the property to the RT-4 Residential Two Flat, Townhouse and Multi-Unit District.

APPLICANT: ADDRESS:

10

Alderman Sawyer on behalf of The Board of Education of the City of Chicago 6745-6859 South Normal Avenue; 300-458 West 69th Street

FILING DATE:

January 17, 2018

PLAN COMMISSION DATE:

TBD

INSTITUTIONAL PLANNED DEVELOPMENT NO. _____, BULK REGULATIONS

Gross Site Area: 1,207,148 square feet (27.70 acres)

Total Net Site Area:

Net Site Area for Subarea A:

Net Site Area for Subarea B:

1,083,250 square feet (24.86 acres)

829,115 square feet (19.03 acres)

254,135 square feet (5.83 acres)

Public Area Right-of-Way: 123,898 square feet (2.84 acres)

Maximum Floor Area Ratio:

Subarea A: 1.2 Subarea B: 1.2

Minimum Number of Off-Street

Loading Spaces:

Subarea A: 1 (10x50)

Subarea B:

Minimum Number of Off-Street Parking and Bike Spaces:

Subarea A:

Parking Spaces: 105 Bike Spaces: 65

Subarea B:

Parking Spaces: 117
Bike Spaces: 12

Maximum Building Height: 55 feet (as measured in accordance

with the Chicago Zoning Ordinance)

Minimum Required Setback: In accordance with the Site Plan

APPLICANT:

Alderman Sawyer on behalf of The Board of Education of the City of Chicago

ADDRESS:

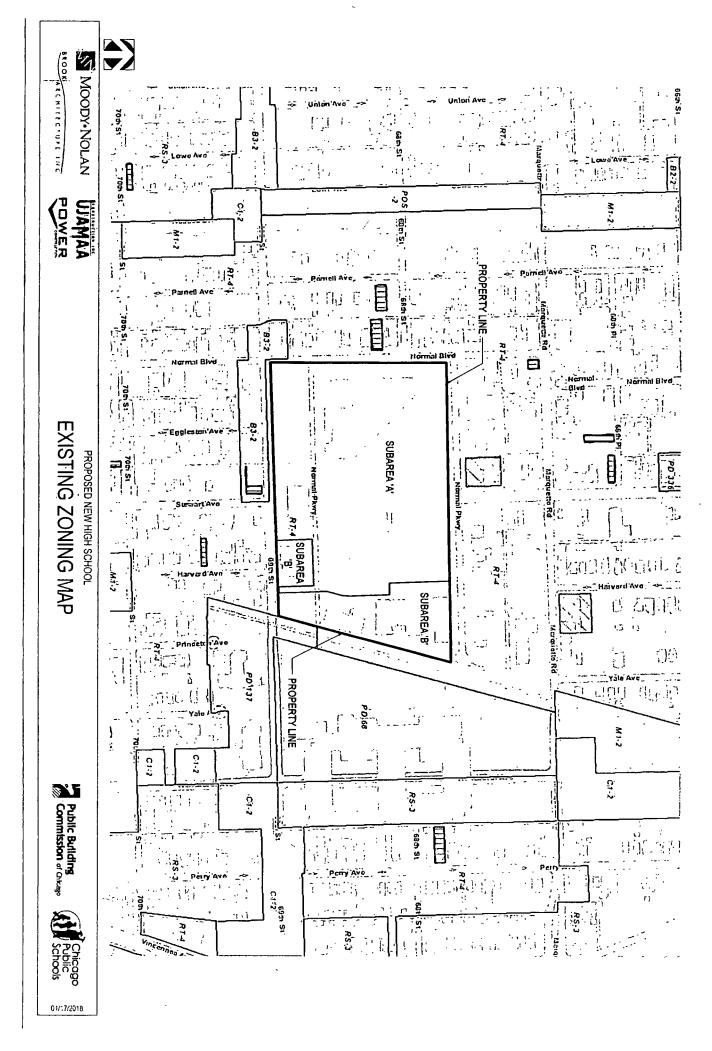
6745-6859 South Normal Avenue; 300-458 West 69th Street

FILING DATE:

January 17, 2018

PLAN COMMISSION DATE:

TBD







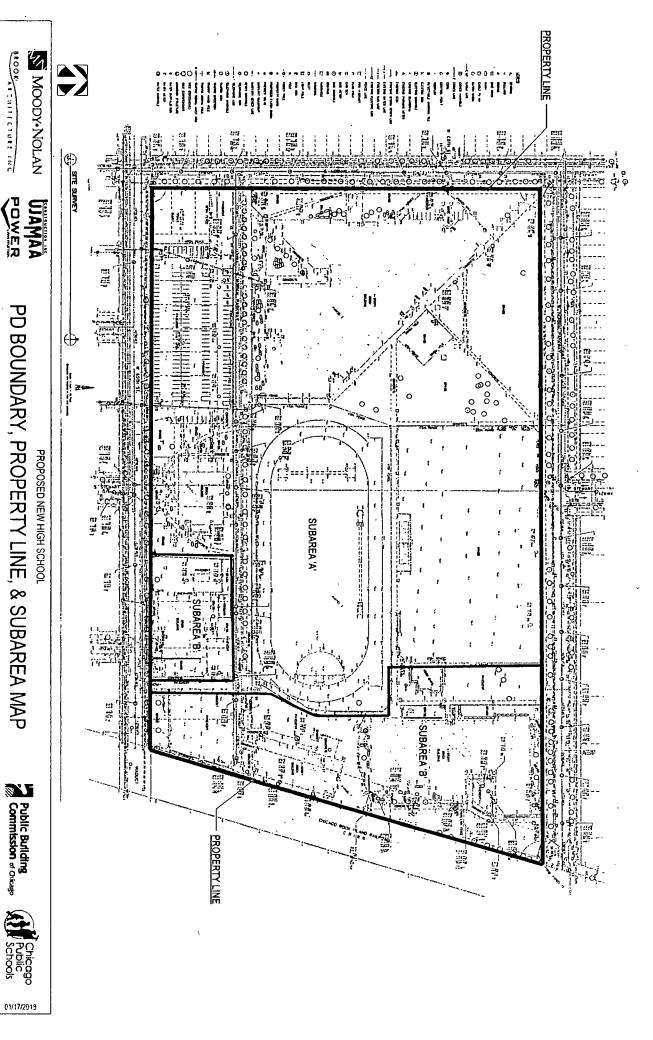
DJAMAA

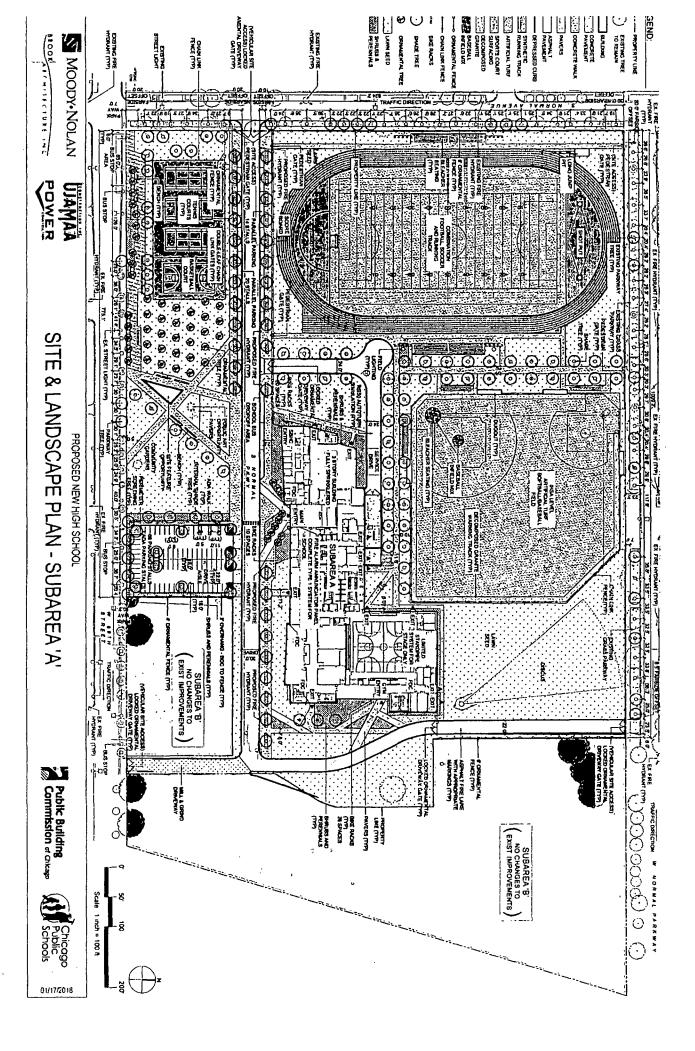
GENERAL LAND USE MAP PROPOSED NEW HIGH SCHOOL

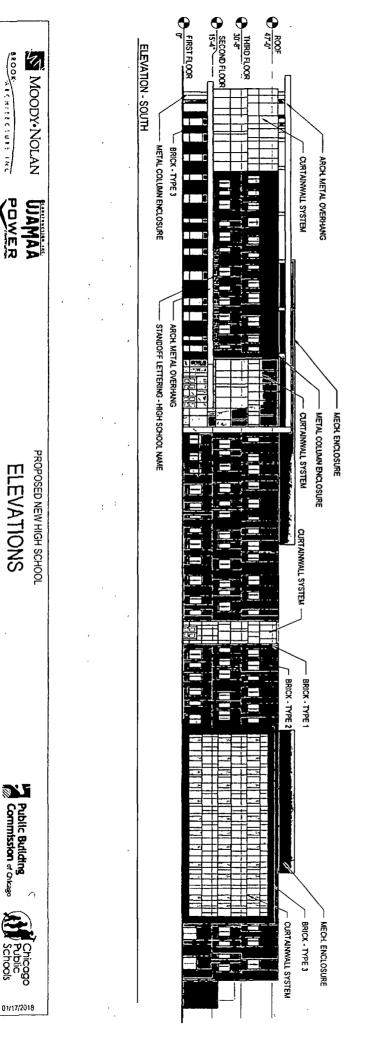










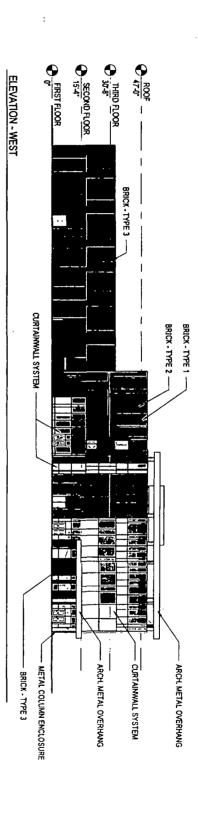


BROOK.

POWER

ELEVATIONS

Public Building Commission of Cheago



BRICK - TYPE 1 + MECH, ENCLOSURE -BRICK - TYPE 2 -ELEVATION - NORTH BROOK. MOODY NOLAN - BRICK - TYPE 3 CURTAINWALL SYSTEM AAMALU POWER BRICK - TYPE 2 BRICK - TYPE 1 -CURTAINWALL SYSTEM -PROPOSED NEW HIGH SCHOOL **ELEVATIONS** BRICK - TYPE 1 CURTAINWALL SYSTEM Public Building Commission of Charge METAL COLUMN ENCLOSURE CURTAINWALL SYSTEM -ARCH, METAL OVERHANG SECOND FLOOR THIRD FLOOR 30'-8" FIRST FLOOR

01/17/2018

BRICK - TYPE 1 -

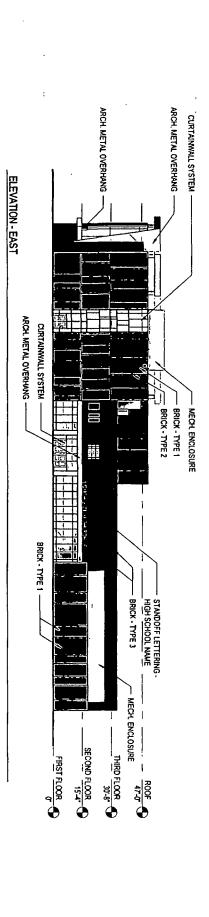
MECH ENCLOSURE -

MECH ENCLOSURE -BRICK - TYPE 3 —

MECH ENCLOSURE -

ARCH, METAL OVERHANG

ROOF 47-0*



CITY OF CHICAGO

APPLICATION FOR AN AMENDMENT TO THE CHICAGO ZONING ORDINANCE

Ward Number that	property is located in: 6th	
	erman Roderick T. Sawyer on behalf the Public Building Commission of C	of the Board of Education of the City of Chicago
	. Martin Luther King Drive	CITY Chicago
STATE_Illinois	ZIP CODE 60619	PHONE_c/o 312/641-7144
c/o EMAIL sborstein@	nealandleroy.com_CONTACT PER	SON_c/o Scott R. Borstein
s the applicant the	owner of the property? YES	NO X
		e provide the following information from the owner allowing the application
proceed.	er and attach written authorization is Building Commission of Chicago	
oroceed. DWNER Public	Building Commission of Chicago	CITY Chicago
proceed.	Building Commission of Chicago	CITY Chicago
oroceed. DWNER Public ADDRESS 50 W. STATE Illinois	Building Commission of Chicago Washington	CITY_Chicago
oroceed. DWNER Public ADDRESS 50 W. STATE Illinois EMAIL I the Applicant/Or	E Building Commission of Chicago Washington ZIP CODE 60602 CONTACT PER	CITY_Chicago
oroceed. DWNER Public ADDRESS 50 W. STATE Illinois EMAIL I the Applicant/Overzoning, please property	E Building Commission of Chicago Washington ZIP CODE 60602 CONTACT PER wher of the property has obtained a	CITY Chicago PHONE 312/641-7144

On what date did the owner acquire legal title to the subject property? 1989 Has the present owner previously rezoned this property? If yes, when? No Present Zoning DistrictRT-1		N/A
On what date did the owner acquire legal title to the subject property? 1989 Has the present owner previously rezoned this property? If yes, when? No Present Zoning District_RT-1		
On what date did the owner acquire legal title to the subject property? 1989 Has the present owner previously rezoned this property? If yes, when? No Present Zoning District RT-4 Proposed Zoning District IPD Lot size in square feet (or dimensions) Current Use of the property School and Daycare Reason for rezoning the property Mandatory planned development required for school uses on sites over 2 acres. Describe the proposed use of the property after the rezoning. Indicate the number of dwelling units; number of parking spaces; approximate square footage of any commercial space; and height of the proposed building. (BE SPECIFIC) A new 3 story high school with a capacity for approximately 1,400 students and 105 parking space and athletic facilities. Maintain existing 3-story elementary school and 1-story daycare facilities of 117 parking spaces. The Affordable Requrements Ordinance (ARO) requires on-site affordable housing units and/a financial contribution for residential housing projects with ten or more units that receive a zechange which, among other triggers, increases the allowable floor area, or, for existing Planne Developments, increases the number of units (see attached fact sheet or visit www.cityofchicago.org/ARO for more information). Is this project subject to the ARO?		
Present Zoning District RT-1 Proposed Zoning District IPD Lot size in square feet (or dimensions) Current Use of the property School and Daycare Reason for rezoning the property Mandatory planned development required for school uses on sites over 2 acres. Describe the proposed use of the property after the rezoning. Indicate the number of dwelling units; number of parking spaces; approximate square footage of any commercial space; and height of the proposed building. (BE SPECIFIC) A new 3 story high school with a capacity for approximately 1,400 students and 105 parking space and athlete facilities. Maintain existing 3-story elementary school and 1-story daycare facilities of 117 parking spaces. The Affordable Requrements Ordinance (ARO) requires on-site affordable housing units and/orationary with ten or more units that receive a zechange which, among other triggers, increases the allowable floor area, or, for existing Planne Developments, increases the number of units (see attached fact sheet or visit www.cityofchicago.org/ARO for more information). Is this project subject to the ARO?	On what date	
Current Use of the property School and Daycare Reason for rezoning the property Mandatory planned development required for school uses on sites over 2 acres. Describe the proposed use of the property after the rezoning. Indicate the number of dwelling units; number of parking spaces; approximate square footage of any commercial space; and height of the proposed building. (BE SPECIFIC) A new 3 story high school with a capacity for approximately 1,400 students and 105 parking space and athletic facilities. Maintain existing 3-story elementary school and 1-story daycare facilities of 117 parking spaces. The Affordable Requrements Ordinance (ARO) requires on-site affordable housing units and/a financial contribution for residential housing projects with ten or more units that receive a zechange which, among other triggers, increases the allowable floor area, or, for existing Planne Developments, increases the number of units (see attached fact sheet or visit www.cityofchicago.org/ARO for more information). Is this project subject to the ARO?	-	
Reason for rezoning the property Mandatory planned development required for school uses on sites over 2 acres. Describe the proposed use of the property after the rezoning. Indicate the number of dwelling units; number of parking spaces; approximate square footage of any commercial space; and height of the proposed building. (BE SPECIFIC) A new 3 story high school with a capacity for approximately 1,400 students and 105 parking space and athletic facilities. Maintain existing 3-story elementary school and 1-story daycare facilities of 117 parking spaces. The Affordable Requirements Ordinance (ARO) requires on-site affordable housing units and/or a financial contribution for residential housing projects with ten or more units that receive a zechange which, among other triggers, increases the allowable floor area, or, for existing Planne Developments, increases the number of units (see attached fact sheet or visit www.cityofchicago.org/ARO for more information). Is this project subject to the ARO?		
Reason for rezoning the property Mandatory planned development required for school uses on sites over 2 acres. Describe the proposed use of the property after the rezoning. Indicate the number of dwelling units; number of parking spaces; approximate square footage of any commercial space; and height of the proposed building. (BE SPECIFIC) A new 3 story high school with a capacity for approximately 1,400 students and 105 parking space and athletic facilities. Maintain existing 3-story elementary school and 1-story daycare facilities of 117 parking spaces. The Affordable Requirements Ordinance (ARO) requires on-site affordable housing units and/of a financial contribution for residential housing projects with ten or more units that receive a zechange which, among other triggers, increases the allowable floor area, or, for existing Planne Developments, increases the number of units (see attached fact sheet or visit www.cityofchicago.org/ARO for more information). Is this project subject to the ARO?	Lot size in sq	uare feet (or dimensions)
Describe the proposed use of the property after the rezoning. Indicate the number of dwelling units; number of parking spaces; approximate square footage of any commercial space; and height of the proposed building. (BE SPECIFIC) A new 3 story high school with a capacity for approximately 1,400 students and 105 parking space and athletic facilities. Maintain existing 3-story elementary school and 1-story daycare facilities of 117 parking spaces. The Affordable Requirements Ordinance (ARO) requires on-site affordable housing units and/or a financial contribution for residential housing projects with ten or more units that receive a zechange which, among other triggers, increases the allowable floor area, or, for existing Planne Developments, increases the number of units (see attached fact sheet or visit www.cityofchicago.org/ARO for more information). Is this project subject to the ARO?	Current Use of	f the property School and Daycare
Describe the proposed use of the property after the rezoning. Indicate the number of dwelling units; number of parking spaces; approximate square footage of any commercial space; and height of the proposed building. (BE SPECIFIC) A new 3 story high school with a capacity for approximately 1,400 students and 105 parking space and athletic facilities. Maintain existing 3-story elementary school and 1-story daycare facilities of 117 parking spaces. The Affordable Requrements Ordinance (ARO) requires on-site affordable housing units and/or a financial contribution for residential housing projects with ten or more units that receive a zechange which, among other triggers, increases the allowable floor area, or, for existing Planne Developments, increases the number of units (see attached fact sheet or visit www.cityofchicago.org/ARO for more information). Is this project subject to the ARO?		
and athletic facilities. Maintain existing 3-story elementary school and 1-story daycare facilities of 117 parking spaces. The Affordable Requirements Ordinance (ARO) requires on-site affordable housing units and/of a financial contribution for residential housing projects with ten or more units that receive a zechange which, among other triggers, increases the allowable floor area, or, for existing Planne Developments, increases the number of units (see attached fact sheet or visit www.cityofchicago.org/ARO for more information). Is this project subject to the ARO?	Describe the punits; number	proposed use of the property after the rezoning. Indicate the number of dwelling of parking spaces; approximate square footage of any commercial space; and
The Affordable Requrements Ordinance (ARO) requires on-site affordable housing units and/or a financial contribution for residential housing projects with ten or more units that receive a zerohange which, among other triggers, increases the allowable floor area, or, for existing Planne Developments, increases the number of units (see attached fact sheet or visit www.cityofchicago.org/ARO for more information). Is this project subject to the ARO?	A new 3 story	high school with a capacity for approximately 1,400 students and 105 parking space
The Affordable Requrements Ordinance (ARO) requires on-site affordable housing units and/or a financial contribution for residential housing projects with ten or more units that receive a zero change which, among other triggers, increases the allowable floor area, or, for existing Planne Developments, increases the number of units (see attached fact sheet or visit www.cityofchicago.org/ARO for more information). Is this project subject to the ARO?		
a financial contribution for residential housing projects with ten or more units that receive a zechange which, among other triggers, increases the allowable floor area, or, for existing Planne Developments, increases the number of units (see attached fact sheet or visit www.cityofchicago.org/ARO for more information). Is this project subject to the ARO?	117 parking s	paces.
www.cityofchicago.org/ARO for more information). Is this project subject to the ARO?	a financial cor change which	atribution for residential housing projects with ten or more units that receive a zor among other triggers, increases the allowable floor area, or, for existing Planned
· · · · · · · · · · · · · · · · · · ·	-	·

COUNTY OF COOK STATE OF ILLINOIS		
otatamanta and the atutamanta containa	, being	first duly sworn on oath, states that all of the above cuments submitted herewith are true and correct.
statements and the statements containe	d iii tiie doo	cuments submitted belewith are true and correct.
		See Ordinance Signature of Applicant
Subscribed and Sworn to before me thi	is	·
day of		·
Notary Public		
	For Offi	ice Use Only
,	1010111	ice ose omy
Date of Introduction:		
File Number:		: -
ರ Ward:		·

•

1