

City of Chicago



O2017-8288

Office of the City Clerk Document Tracking Sheet

Meeting Date:

11/15/2017

Sponsor(s):

Misc. Transmittal

Type:

Ordinance

Title:

Zoning Reclassification Map No. 4-F at 611-621 W 16th St

and 1601-1613 S Desplaines St - App No. 19446T1

Committee(s) Assignment:

Committee on Zoning, Landmarks and Building Standards

ORDINANCE

BE IT ORDAINED BY THE CITY COUNCIL OF THE CITY OF CHICAGO:

SECTION 1. Title 17 of the Municipal Code of Chicago, the Chicago Zoning Ordinance, is hereby amended by changing all the RM-6 Residential Multi-Unit District symbols and indications as shown on Map No. 4-F in the area bounded by:

West 16th Street; a line 123.85 feet east of South DesPlaines Street; a line 134.00 feet south of West 16th Street; and South DesPlaines Street

to those of a B2-5 Neighborhood Mixed-Use District.

SECTION 2. This Ordinance shall be in force and effect from and after its passage and due publication.

Address: 611 - 21 West 16th Street/1601 - 13 South DesPlaines Street

FINAL FOR PUBLICATION

NARRATIVE

611 - 21 West 16th Street/1601 - 13 South DesPlaines Street TYPE I REGULATIONS

Narrative: The subject property contains 16,594 square feet and is currently improved with a three-story building and a one-story building. The Applicant proposes to rezone the property to a B2-5 district and convert the existing three-story building to residential use and construct a seven-story addition to that building also for residential uses. The development would contain a total of forty-four residential dwelling units, forty-five parking spaces, and no loading berth.

Lot Area:

16,594 square feet

FAR:

4.06

FLOOR AREA:

67,388 square feet

Residential Dwelling Units:

MLA:

377.14 square feet

Height:

75.0 feet

Bicycle Parking:

23 spaces

Automobile Parking:

45 spaces

Loading:

None*

Setbacks:

Front (DesPlaines Street):

North Side (16th Street):

South Side:

Rear:

None

None

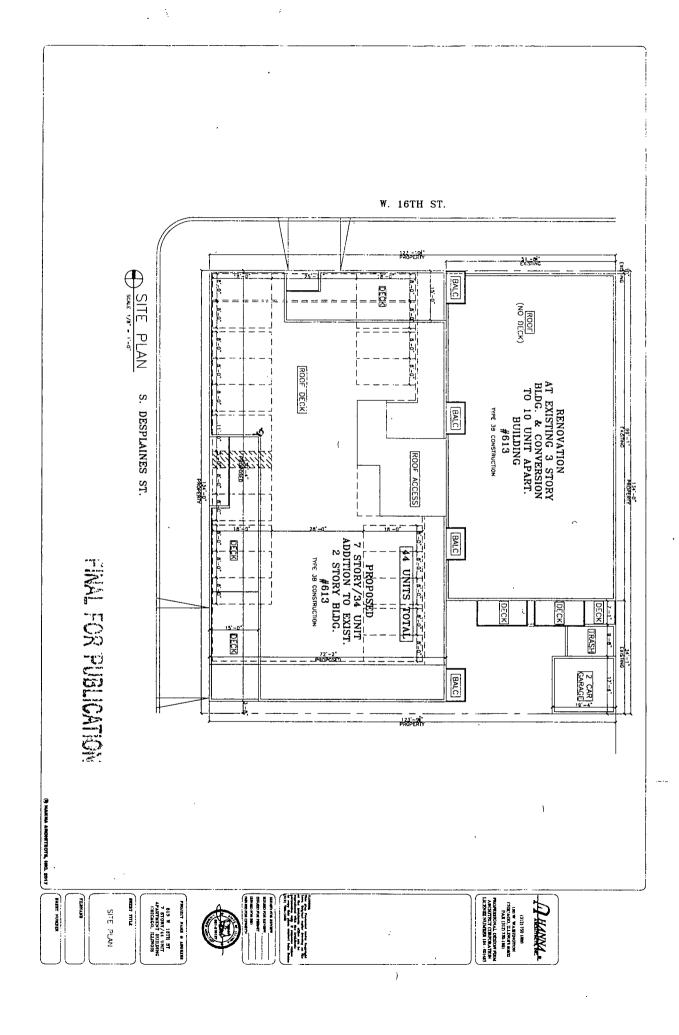
3.8 feet

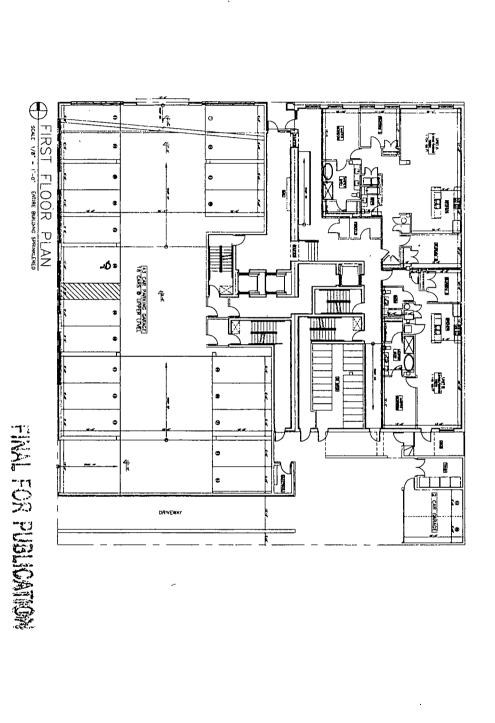
36.5 feet

FINAL FOR PUBLICATION

A set of plans are attached.

^{*} Applicant will seek a Variation.





PROPERTY NAME & LOCATOR

1 1 1074 MT

7 1000/(4) UNT

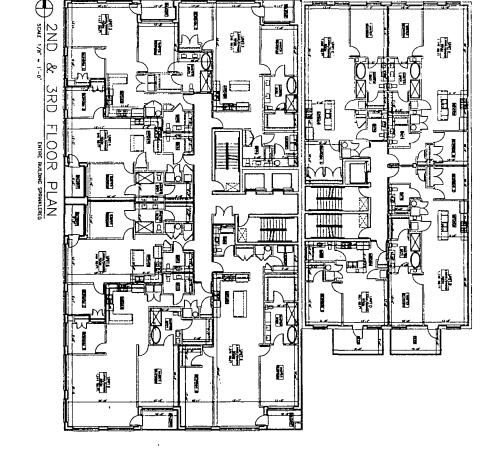
7 1000/(4) UNT

1 1000/(









FINAL FOR PUBLICATION

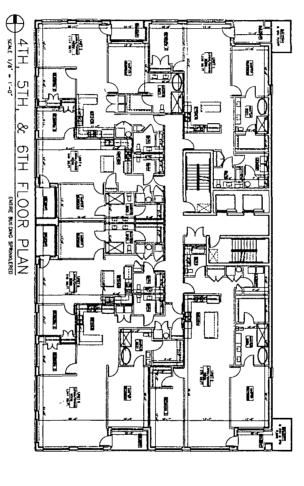


SECOND & THIRD FLAN









FINAL FOR PUBLICATION

PROJECT NAME & ADDRESS

613 W. 10TH ST
7 STORY/44 UNIT
APARTMENT BUILDING
LINCAGO, ILLINGS

FOURTH THRU
SIXTH FLOOR
PLANS

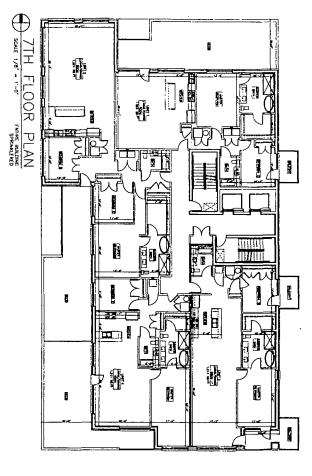
PLINA



(112) YE-1000
(112) YE-1000 DHAMA.

FILENALI

WASHIN LIBRO





PROJECT NAME & ADDRESS

013 W 10TH ST

1 STORY/44 UNIT
APARTMENT BUILDING
CHECAGO, ILLINOIS

PLUL LOUR

SEVENTH





BASEMENT PLAN 4 ٥ Э 4 FINAL FOR PUBLICATION 25 CARS @ LOWER LEVEL î

KENNUK LERRY

BASEMENT









