

### City of Chicago



SO2018-669

### Office of the City Clerk

### **Document Tracking Sheet**

**Meeting Date:** 

1/17/2018

Sponsor(s):

Misc. Transmittal

Type:

Ordinance

Title:

Zoning Reclassification Map No. 11-L at 5540 W Montrose

Ave - App No. 19519T1

**Committee(s) Assignment:** 

Committee on Zoning, Landmarks and Building Standards

**Application Number: 19519 T1** 

SUBSTITUTE ORDINANCE

BE IT ORDAINED BY THE CITY COUNCIL OF THE CITY OF CHICAGO:

SECTION 1. Title 17 of the Municipal Code of Chicago, the Chicago Zoning

Ordinance is hereby amended by changing all of the B3-1, Community Shopping

District symbols as shown on Map No. 11-L

in the area bounded by:

The public alley next north of and parallel to West Montrose Avenue; a line 224.55 feet

east of and parallel to North Central Avenue; West Montrose Avenue; the public alley

next east of and parallel to North Central Avenue.

To those of a B2-3, Neighborhood Mixed-Use District

SECTION 2. This Ordinance takes effect after its passage and due publication.

Common address of property: 5540 West Montrose Avenue

FINAL FOR FUBLICATION

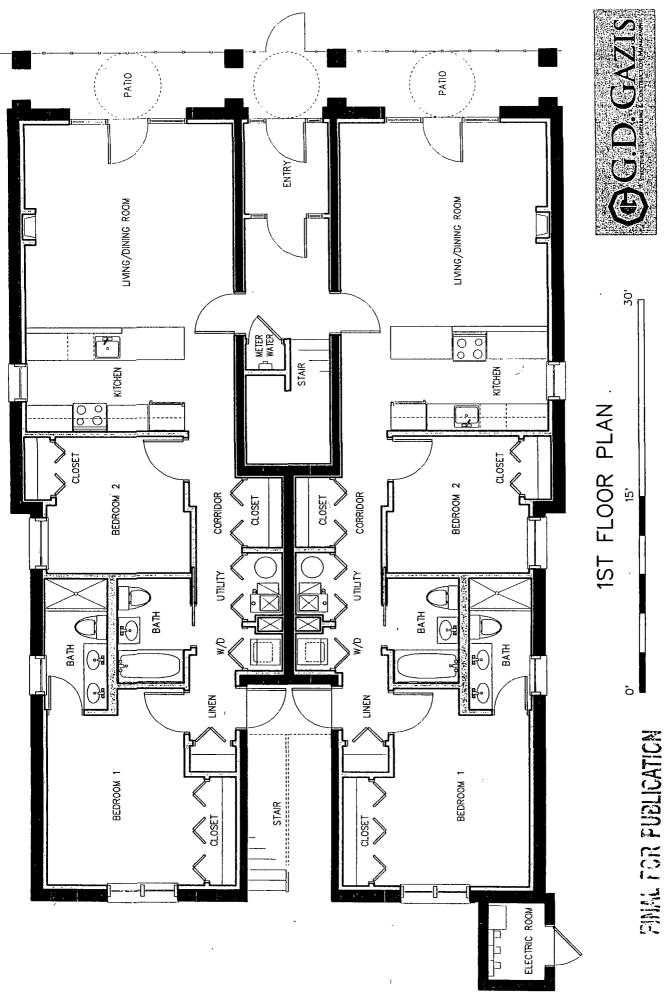
### SUBSTITUTE NARRATIVE AND SUBSTITUTE PLANS FOR TYPE 1 REZONING FOR 5540 WEST MONTROSE AVENUE

The subject property is currently improved with a vacant commercial building. The Applicant intends to demolish the existing building and divide the property into 2 zoning lots and build a new 3 story, 6 dwelling unit residential building with 6 parking spaces on each resulting lot (total of 12 dwelling units at the property). The Applicant needs a zoning change in order to comply with the minimum lot area and the maximum floor area requirements of the Zoning Ordinance.

Project Description:	Zoning Change from a B3-1 to a B2-3
Use:	Divide the property into 2 zoning lots and build a new 6 dwelling unibuilding on each resulting lot – total of 12 dwelling units
Lot Area:	Total of 11,282 Square Feet divided into 2 lots:
	5540 W. Montrose - 5,641.2 Square Feet
	5544 W. Montrose - 5,641.2 Square Feet
Floor Area	5540 W. Montrose - 1.26
Ratio:	5544 W. Montrose - 1.26
Building	5540 W. Montrose - 7,095.5 Square Feet
Floor Area:	5544 W. Montrose - 7,095.5 Square Feet
Tioui Aica.	3344 W. Woldose - 7,033.3 Square reet
Density:	5540 W. Montrose - 940 Square Feet per Dwelling Unit
	5544 W. Montrose - 940 Square Feet per Dwelling Unit
Off- Street	5540 W. Montrose - 6 parking spaces
parking:	5544 W. Montrose - 6 parking spaces
	5540 W. Montrose:
Set Backs:	Front: 0 Feet
	Side: east side: 1 foot 9 inches / west side – 1 foot 6 inches
	Rear: 53 Feet 7 ½ inches
	5544 W. Montrose:
	Front: 0 Feet
	Side: east: 1 foot 6 inches / west side: 1 foot 3 inches
	Rear: 53 Feet 7 ½ inches
Building	5540 W. Montrose - 34 feet 3 inches
Height:	5544 W. Montrose - 34 feet 3 inches

TWO SIX UNIT APARTMENT BUILDINGS 5540 W. MONTROSE AVE. CHICAGO, IL 60641 FEBRUARY 05, 2018

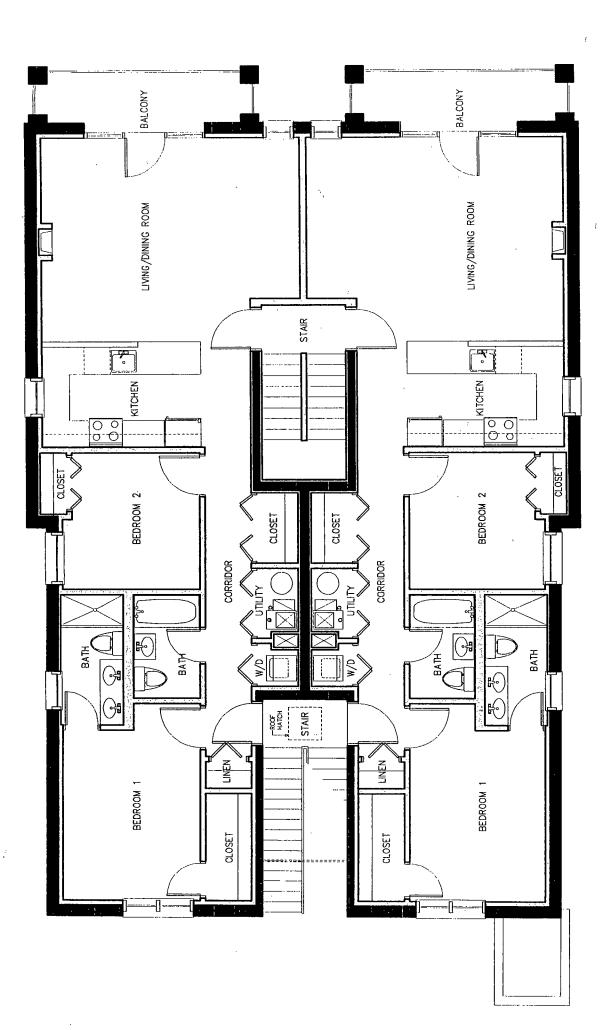
XX






3701 W. IRVING PARK RD. CHICAGO, IL 60618 (773) 905–5094 info@gdgazis.com www.gdgazis.com

# TWO SIX UNIT APARTMENT BUILDINGS 5540 W. MONTROSE AVE. CHICAGO, IL 60641 FEBRUARY 05, 2018





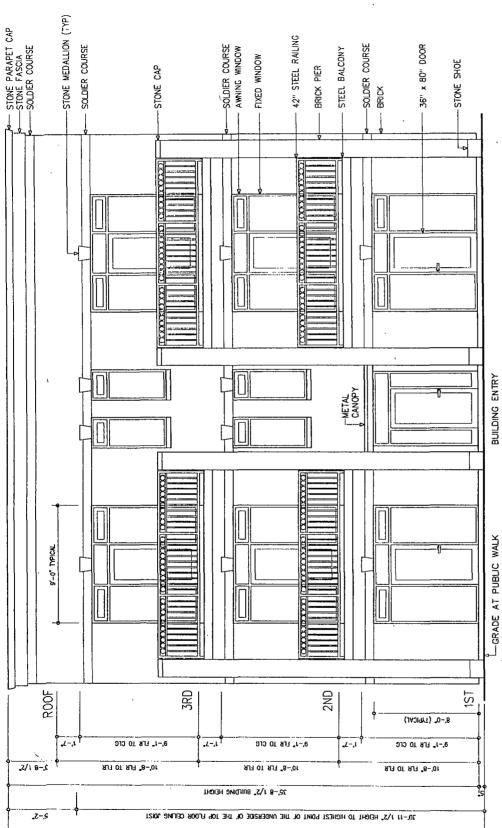
ō

PINAL FOR FUBLICATION

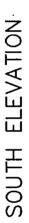


3701 W. IRVING PARK RD. CHICAGO, IL. 60618 (773) 905-5094 info@gdgazis.com www.gdgazis.com

TWO SIX UNIT APARTMENT BUILDINGS 5540 W. MONTROSE AVE. CHICAGO, IL 60641 FEBRUARY 05, 2018



.7/1 1-,92





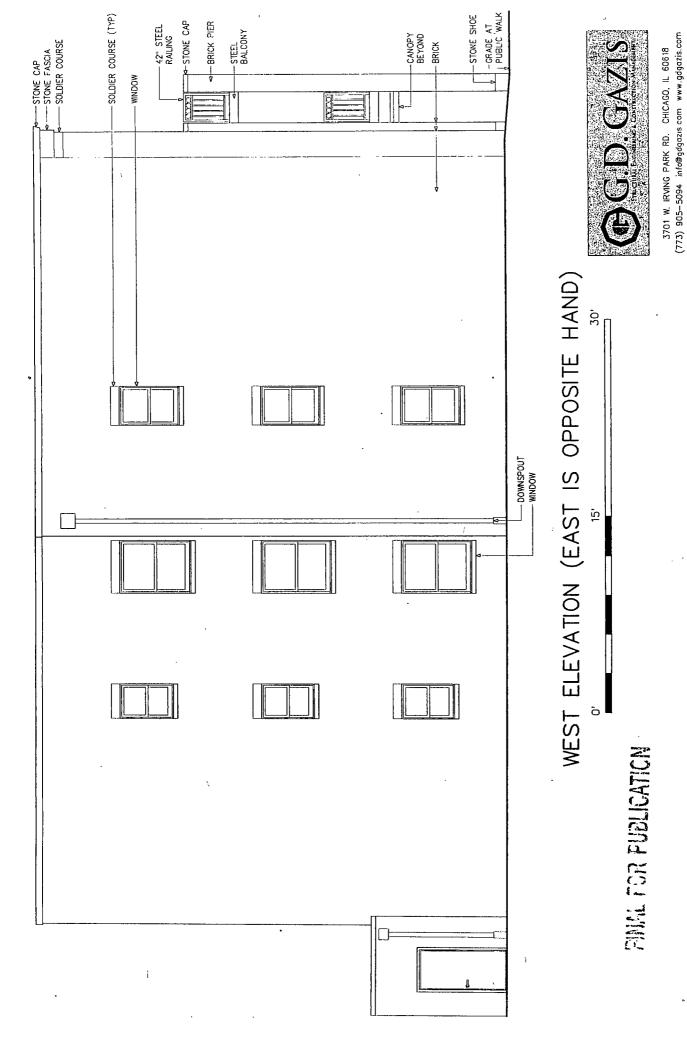
ó

FINAL FOR FUBLICATION



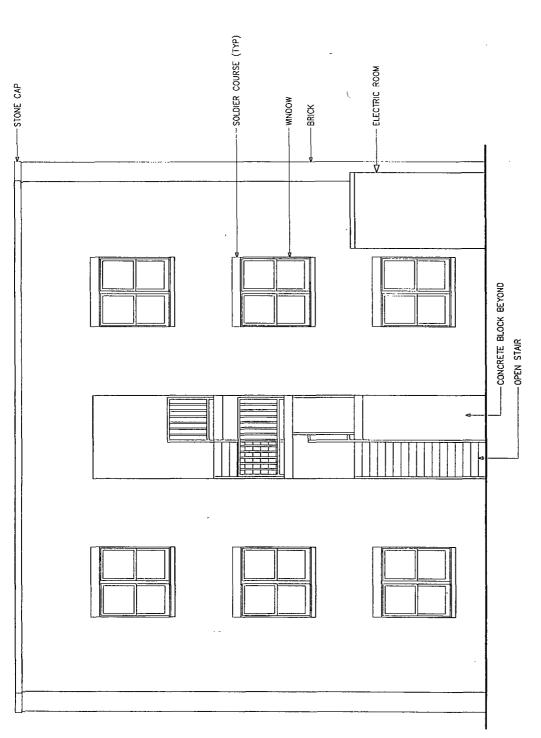
3701 W. IRVING PARK RD. CHICAGO, IL 60618 (773) 905–5094 info@gdgazis.com www.gdgazis.com

# TWO SIX UNIT APARTMENT BUILDINGS 5540 W. MONTROSE AVE. CHICAGO, IL 60641 FEBRUARY 05, 2018



TWO SIX UNIT APARTMENT BUILDINGS 5540 W. MONTROSE AVE. CHICAGO, IL 60641 FEBRUARY 05, 2018

A 6



### NORTH ELEVATION

15' 30'

ان

FINEL TOR FUBLICATION



3701 W. IRVING PARK RD. CHICAGO, IL 60618 (773) 905–5094 info@gdgazis.com www.gdgazis.com

DA TINII XI2 OWT

TWO SIX UNIT APARTMENT BUILDINGS 5540 W. MONTROSE AVE. CHICAGO, IL 60641 FEBRUARY 05, 2018

 $\bigvee$