

## City of Chicago



SO2017-8574

#### Office of the City Clerk

### Document Tracking Sheet

**Meeting Date:** 

12/13/2017

Sponsor(s):

Misc. Transmittal

Type:

Ordinance

Title:

Zoning Reclassification Map No. 13-H at 5348 N Ashland

Ave - App No. 19459T1

**Committee(s) Assignment:** 

Committee on Zoning, Landmarks and Building Standards

**ORDINANCE** 

BE IT ORDAINED BY THE CITY COUNCIL OF THE CITY OF CHICAGO:

SECTION 1. Title 17 of the Municipal Code of Chicago, the Chicago Zoning

Ordinance, is hereby amended by changing all of the RS3 Residential Single-Unit

(Detached House) District symbols and indications as shown on Map No. 13-H in an

area bound by

The public alley next West of and parallel to North Ashland Avenue, a line 82 feet

South of and parallel to West Balmoral Avenue, North Ashland Avenue, a line 107 feet

South of and parallel to West Balmoral Avenue

to those of an RM4.5 Residential Multi-Unit District.

SECTION 2. This ordinance takes effect after its passage and due publication.

Common Address of Property: 5348 North Ashland Avenue.

FINAL FOR PUBLICATION

# Substitute NARRATIVE And Plans Amended to be a Type I As Amended 5348 NORTH ASHLAND AVENUE

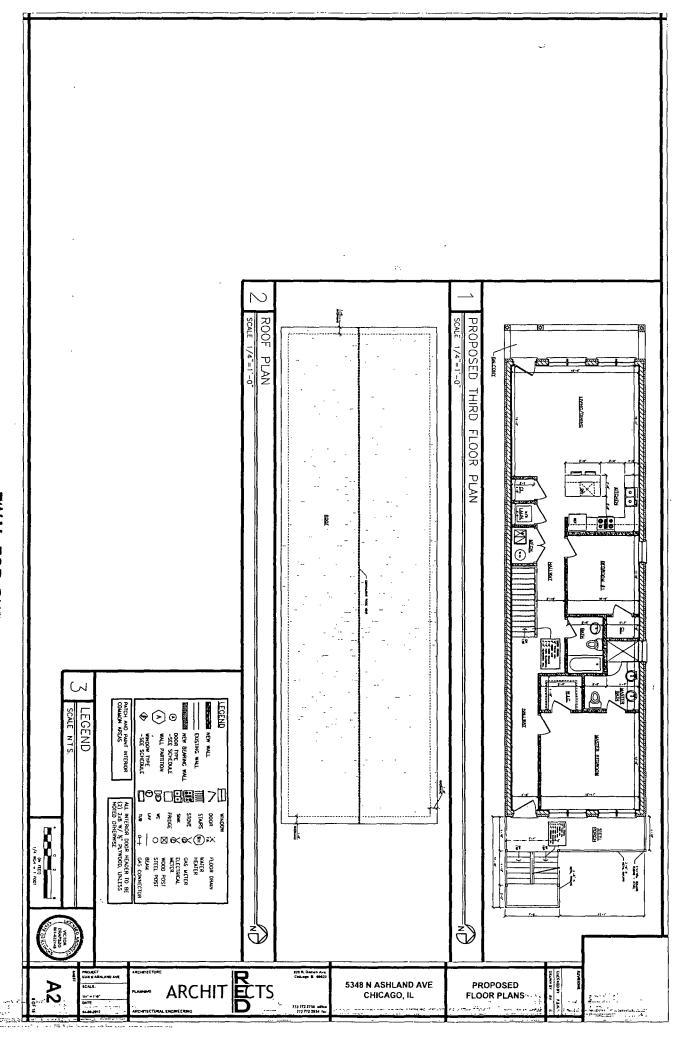
#### **RS3 TO RM4.5**

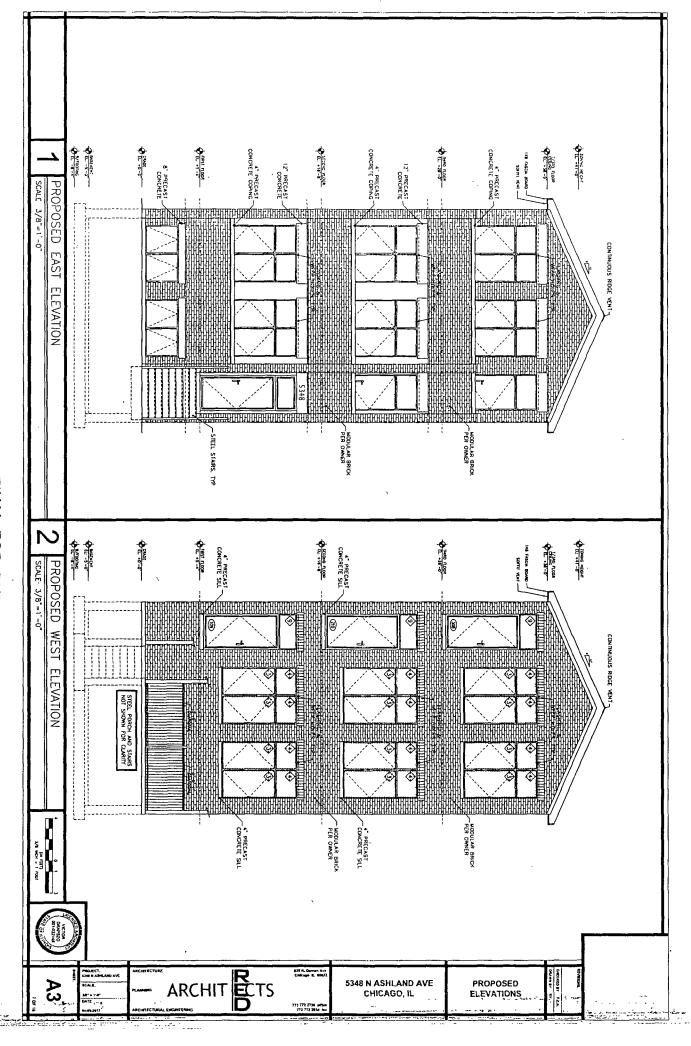
Applicant seeks to build a 3 story with basement, 3 dwelling unit building with a 3 car garage and a building height of 41 feet.

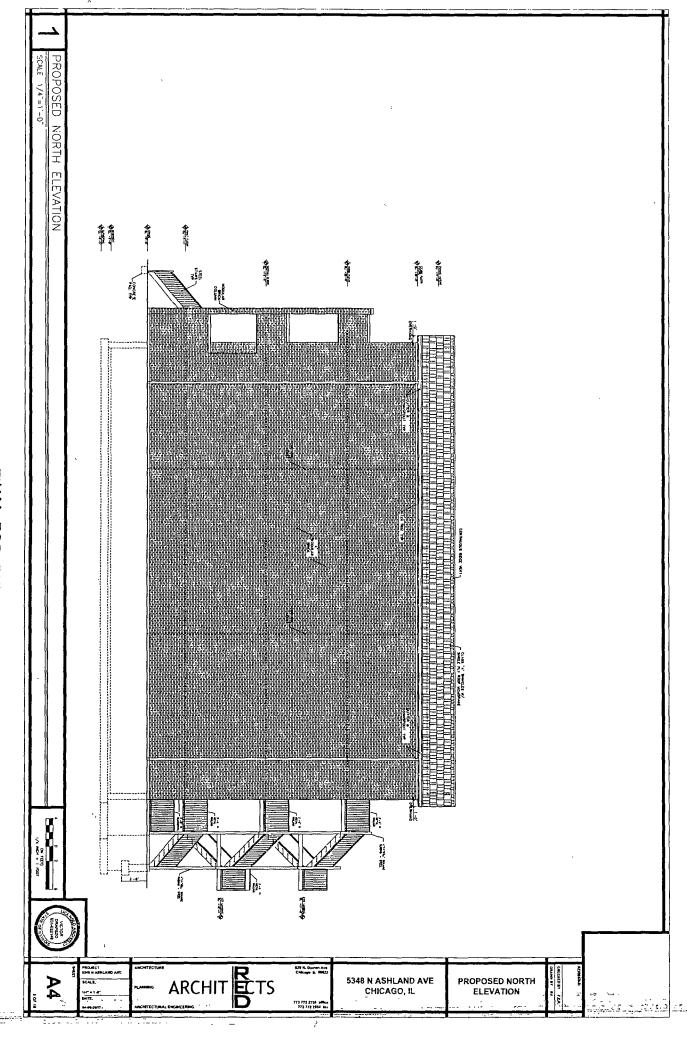
FAR	1.45
Lot Area	2,875.00 SQUARE FEET
Building Area	4,177.00 SQUARE FEET
Building Height	41 FEET
Front Setback	9 FEET
Rear Setback	36.67 FEET
North side Setback	2 FEET
South side Setback	3 FEET
Parking	3 GARAGE SPACES

FINAL FOR PUBLICATION

FINAL FOR PUBLICATION







FINAL TOR FUBLICATION