

City of Chicago

Office of the City Clerk

Document Tracking Sheet



Or2018-244

Meeting Date:

Sponsor(s):

Type:

Title:

Committee(s) Assignment:

5/25/2018

Waguespack (32)

Order

Issuance of permits for sign(s)/signboard(s) at 2745 N Elston Ave - Permit No. 100750296 Committee on Zoning, Landmarks and Building Standards

CITY COUNCIL COMMITTEE ON ZONING, LANDMARKS AND BUILDING STANDARDS

COUNCIL ORDER

.

RE: Approval of sign over 100 square feet in area or over 24 feet above grade

1

ORDERED, that the City Council hereby approves the following sign application submitted by:

pplicant*: Elston Ave Properties LLC
The Applicant is the owner of the real property or the business tenant of the real property. Do not list
ne sign contractor, sign erector, sign company or advertising entity in the above space.)
his Order approves the following sign in accordance with Municipal Code of Chicago Section 13-20-680:
ddress of Sign: 2745 N Elston Ave Chicago, IL 606 47
oning District: C1-1
OB Sign Permit Application #:
ign Details: X OR Off-premise
. Static sign OR Dynamic-image display sign
. Number of sign faces
. Projecting over the public way NO (Yes or No) If yes, Public Way Use #:
. Dimensions: Length $\frac{12}{12}$ feet $\frac{0}{12}$ inches Height $\frac{16}{16}$ feet $\frac{0}{12}$ inches
Total square feet in area: $\frac{192}{192}$ feet $\frac{0}{192}$ inches
. Height above grade: <u>16</u> feet <u>0</u> inches
. Elevation (side of building or lot where the sign will be erected): Southwest Property line
Name of Sign Contractor/Erector: Doyle Signs, Inc

To be legal, such sign shall comply with all provisions of Title 17 of the Chicago Municipal Code ("Zoning Ordinance") and all other provisions of the Municipal Code governing the permitting, construction and maintenance and removal of signs and sign structures. Failure of the applicant and the applicant's successors to comply shall be grounds for invalidation or revocation of the sign permit.

with in how was Alderman

		· · · · · · · · · · · · · · · · · · ·	<u> </u>		UII	LD	NIC	35
APPROVAL NUMBER	APPLICATION NUMBER	gn Permit		O II ORK CODE		DRAWD	NGS L	YES
	100750296					ATTÀC		ю
DATE OF APPLICATION	03/06/2018		TYPE OF SIGN	FLAT O	R BOX			
ADDRESS OF SIGN 2745 N ELSTON AVE,	60647-		LENGTH	рт. 12	, 1N. 0	Height	гт. 16	ы. О
BUILDING	ORIGINAL PERMIT NUMBER		AREA	sq. ft. 192		WEIGHT		l.bs. 800
TYPE OF PERMIT NEW CONS PAYER OF ANNUAL INSPECTION	TRUCTION (SIGN)		SIGN HEIGHT ABOV	GRADE/ROOF		. ·		гт. 2
	IES LLC, ELSTON AVE PRO 7E	PERTIES LLC	SHAPE OF SIGN IR SKIN WILL READ VARIOUS TEN.	REGULAR ANTS BAS		TACHED E	DRAWING	S.
SIGN MANUFACTURER DOYLE SIGNS, INC Address where sign can be seen p	RIOR TO ERECTION		NO. OF LAMPS 13 TYPE OF LAMP	0 OTHER		тотаl watta 940		
TICKET NUMBER REL	NSPECTION CONTROL NUMBER		NO. OF BALLAST/T	ransformers 2	<u>.</u> .	INPUT OF T 120	RANSFORMERS	
0 TYPE OF SUPPORT FOR SIGN GR	<u>JLEE BLOG</u> . OUND STRUCTURE		CONTRACTOR	VILL INSTALL		FEEDERS CUSTOMER LE	adş	
SIGN BOARD SUPPORT MEMBERS	NONE		TYPE OF SWITCH	SPECIA	L			
ANNUAL FEE	(00.00		LOCATION OF SWITCH	OUTSIE	E SIGN			
CONSTRUCTION FEE 1017 B FEE TOTAL FEE AMOUNT PAID BALANCE DUE	400.00	# for Zoning	SIGN LOCATION INSTALLATIC ILLUMINATEJ THE SOUTHW FOOTAGE OF	O MONUM EST PROP	ENT SIGN ERTY LIN	TO BE MO E. ACTUAL	UNTED A' . SQUARE	T `

The undersilened certify that the statements in this exclication are true and correct and that all work done under the proposed certain will conform to the continements of the Chicago Municipal Code

	LICENSE #	E92684	·	TGC101001
ELECT CONTR. DOYLE SIGINS INC		ELECTR	CONTRACTOR DOYLE SIGNS INC	GENCON
ADDRESS 232 INTERSTATE RD - P.O. BOX 1 ADDISON, IL 60101-	068		ADDRESS 232 WEST INTERSTATE ROAD ADDISON IL, 60101	
SUPERVISOR SIGNATURE			SIGNATURE	······

*IF APPLICABLE

The permit issued on this application will authorize only signs here applied for. If other signs are to be erected they must be covered by additional permits

City of Chicago Rahm Emanuel, Mayor



Department of Buildings Judith Frydland, Commissioner

ES_PERM_APP_WEB RD1218

AP #:100750296

TYPE OF BUSINESS	SIGN BOND REQUIRED?	
COMMERCIAL Other: Name: ELSTON & LOGAN RETAIL CENTER	COUNCIL ORDER REQUIRED	
LIC #: PLEASE SEE ATTA		
Renewal Date:	IS SPECIAL PERMISSION REQUIRED FROM CHIEF	ELECTRICAL
Projects Over:	YES	•
Y Private Property N Public Way Grant Permit #:	IF YES, ATTACH LETTER OF REQUEST	· ·
Planned Development/Manufacturing PMD/PD#:	TIME STAMP	
Zoning District: <u>C1</u> Other: <u>C1-1</u>		
TYPE OF SIGN:		· · · ·
Image: A state of the state		
TOTAL STREET FRONTAGE OF LOT (IN FEET) 890	•	
· · · · · · · · · · · · · · · · · · ·		,
TOTAL AREA OF NEW SIGN (SQ.FT.) 192		
TOTAL AREA OF ALL SIGNS ON LOT (SQ.FT.) 824		· · ·
HEIGHT OF SIGN ABOVE GRADE (TO TOP) 18ft 0in		· · ·
	-	r
DISTANCE OF CURB LINE OUTER EDGE (R)	SIGN CLERK	APPROVED FOR PERMIT
DISTANCE OF STRUCTURE INNER EDGE (#)		
DISTANCE FROM (ft):	REMARKS	
A. PUBLIC PARK (OVER 10 ACRES)	•	
B. EXPRESSWAY (IF LESS THAN 1,000 FT.)	•	
C. RESIDENCE DISTRICT (ADVERTISING SIGNS ONLY)	•	
IF REPLACEMENT SIGN OR CHANGE OF FACE, WHAT DOES THE EXISTING SIGN		
READ?		
Original Payee:		
Landmark Hold: Status:		
		,
ZONING (OFFICE USE ONLY)		
· · ·		• .
· ·		
· · · · · · · · · · · · · · · · · · ·		
·		

ES_PERM_APP_WEB RD1218

,

AP #:100750296

Page 2 of 2

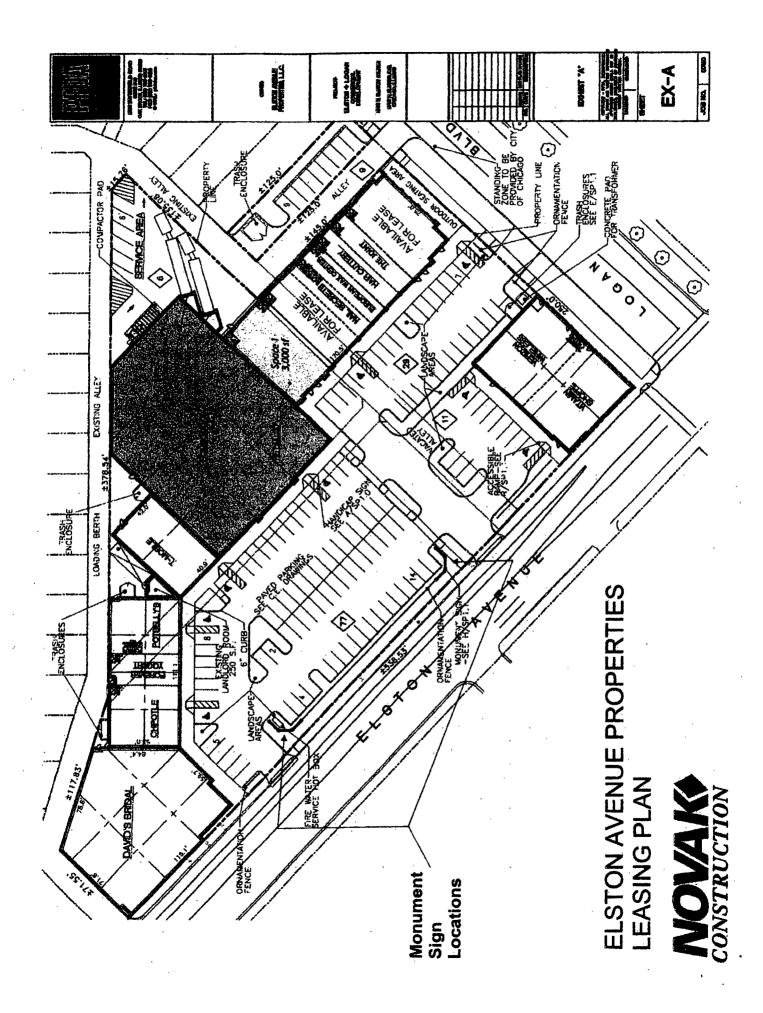
TYPE OF BUSINESS	SIGN BOND REQUIRED?	YES	
COMMERCIAL Other:			
Name: ELSTON & LOGAN RETAIL CENTER LIC #: PLEASE SEE ATTA	COUNCIL ORDER REQUIRED YES		
Renewal Date:	IS SPECIAL PERMISSION REQUIRED FROM	CHIEF ELECTRICAL	
Projects Over:	TUYES		
Y Private Property			
N Public Way Grant Permit #:	IF YES, ATTACH LETTER OF REQUEST		
Planned Development/Manufacturing PMD/PD#:	TIME STAMP		
Zoning District: <u>C1</u> Other: <u>C1-1</u>	-		
TYPE OF SIGN:			
X BUSINESS FLASHING TOTAL STREET FRONTAGE OF LOT (IN FEET) 890	-		
IOTAL STREET FRONTAGE OF LOT (IN FEET)		· · · ·	
TOTAL AREA OF NEW SIGN (SQ.FT.) 87	-	· ·	
		· · ·	
TOTAL AREA OF ALL SIGNS ON LOT (SQ.FT.) 824	-		
HEIGHT OF SIGN ABOVE GRADE (TO TOP) 11ft 8in	-		
DISTANCE OF CURB LINE OUTER EDGE (R) 15	SIGN CLÉRK	APPROVED FOR PERMIT	
DISTANCE OF STRUCTURE INNER EDGE (R) 15			
DISTANCE FROM (ft):	REMARKS		
A. PUBLIC PARK (OVER 10 ACRES)			
B. EXPRESSWAY (IF LESS THAN 1,000 FT.)	- - -		
C. RESIDENCE DISTRICT (ADVERTISING SIGNS ONLY)	-		
IF REPLACEMENT SIGN OR CHANGE OF FACE, WHAT DOES THE EXISTING SIGN READ?	-		
	APPREISE		
	APPRO .		
Original Payee:	- 1018		
	MARL		
Landmark Hold: Status:	MAR 1 4 2018	A Nor	
ZONING (OFFICE USE ONLY)	- PLIC VIII	· ·	
	Pour		
. · ·			
		· .	
· · · · · · · · · · · · · · · · · · ·			

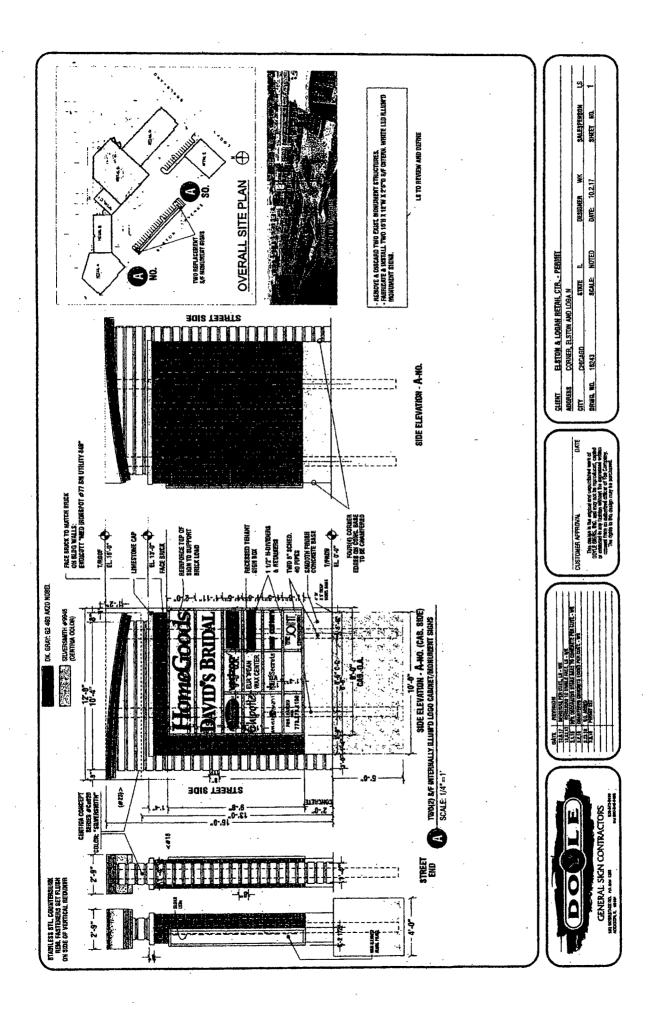
· · ·

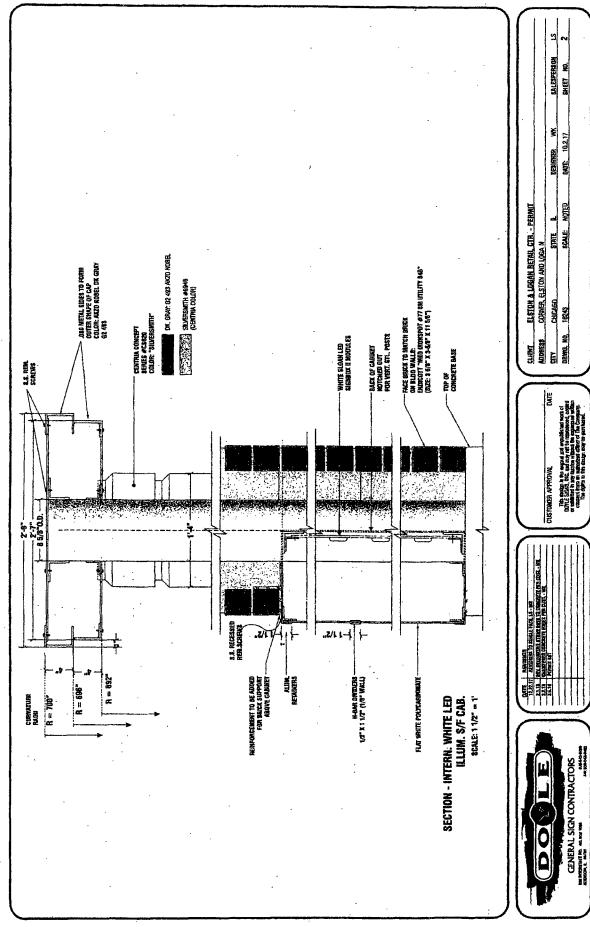
•

AP #:100750296

•







דבר המוברה אירה שקראו של השברה לכו בכורה בגובות, הרוב שה שקראו של האירה כו מי משומרה אירה איר שליניי המסוור לא היה שבריטים אוליבות של הייר המסוור לא היה שבריטים לא היירושות כו איר לאירה לא לגו'ה ג'ה לה מתוך השיך נה קורו לא היירושות.