

City of Chicago



O2018-3218

Office of the City Clerk Document Tracking Sheet

Meeting Date: 4/18/2018

Sponsor(s): Misc. Transmittal

Type: Ordinance

Title: Zoning Reclassification Map No. 8-G at 3132 S Lituanica

Ave - App No. 19628T1

Committee(s) Assignment: Committee on Zoning, Landmarks and Building Standards

ORDINANCE

BE IT ORDAINED BY THE CITY COUNCIL OF THE CITY OF CHICAGO:

SECTION 1. Title 17 of the Municipal Code of Chicago, the Chicago Zoning Ordinance, is hereby amended by changing all of the RS3 Residential Single-Unit (Detached House) District symbols and indications as shown on Map No. 8-G in an area bound by

The alley next West of and parallel to South Lituanica Avenue; a line 25 feet South of and parallel to West 31st Place; South Lituanica Avenue; a line 75 feet South of and parallel to West 31st Place

to those of an RM6 Residential Multi-Unit District.

SECTION 2. This ordinance takes effect after its passage and due publication.

Common Address of Property: 3132 South Lituanica Avenue

FINAL FOR FUBLICATION

NARRATIVE AND PLANS

3132 SOUTH LITUANICA

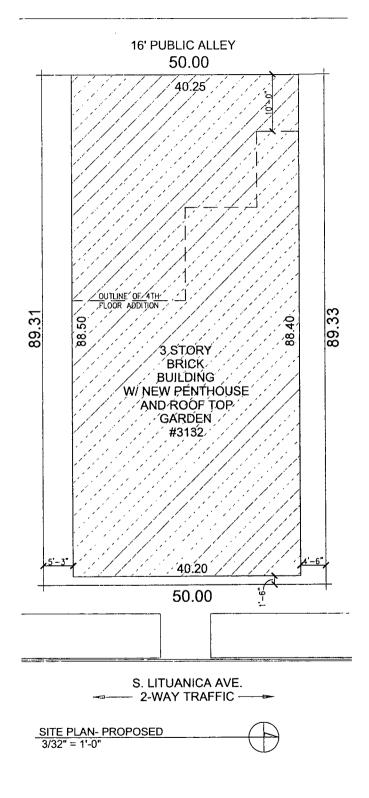
Zoning Change from RS 3 to RM6 Type-1

Applicant seeks to build 2 additional stories on an existing 2-story building for a total of 4 stories with 7 dwelling units and 6 parking spaces and a building height of 50 feet.

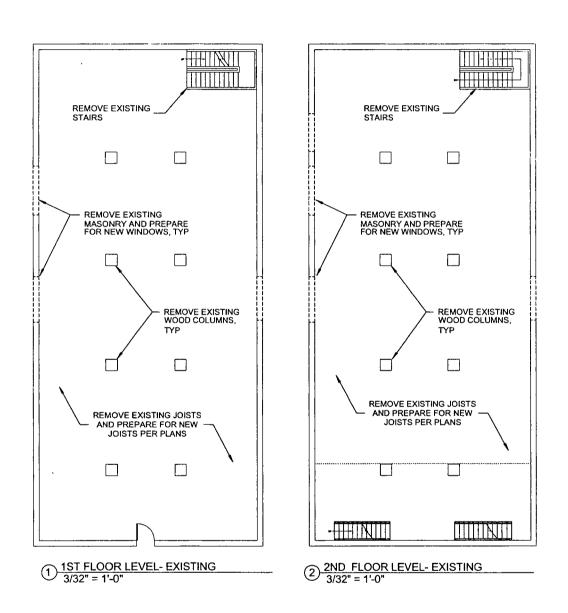
·	
FAR	2.95
Lot Area	4,466 Square Feet
Building Area	13,164.3 Square Feet
Building Height	50 Feet 0 Inches
Front Setback	1 Foot 6 Inches
Rear Setback	0 Inches (Existing)
	10 Feet 0 Inches (4 th floor) *
North side Setback	4 Feet 6 Inches
South side Setback	5 Feet 3 Inches
Parking	6 Spaces *

^{*} May seek variance as needed

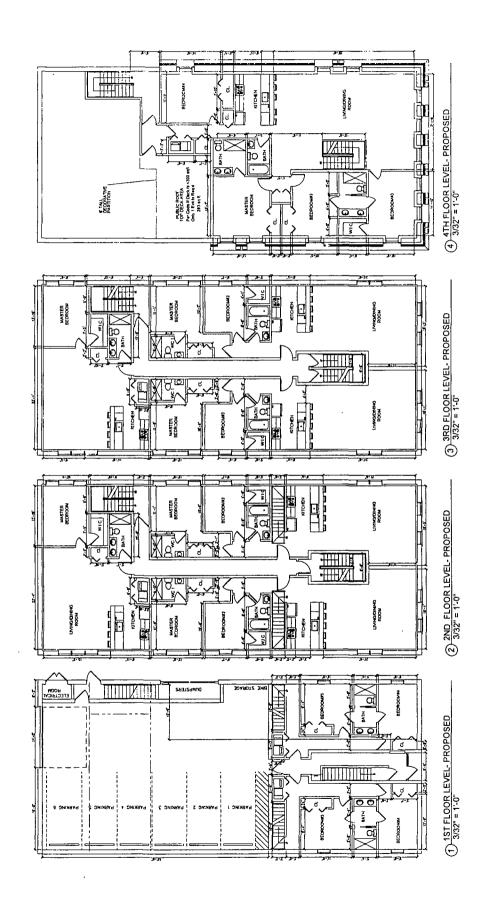
FINAL FOR PUBLICATION

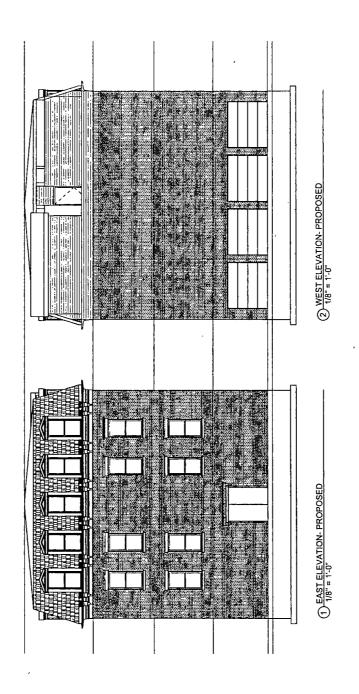


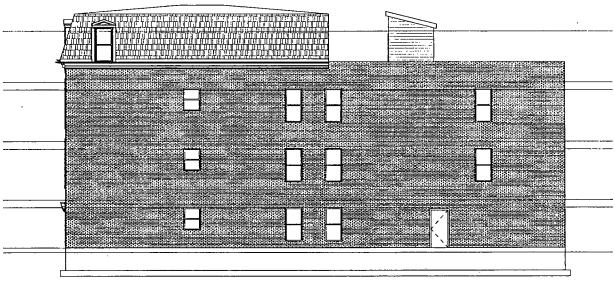
FINAL FOR PUBLICATION



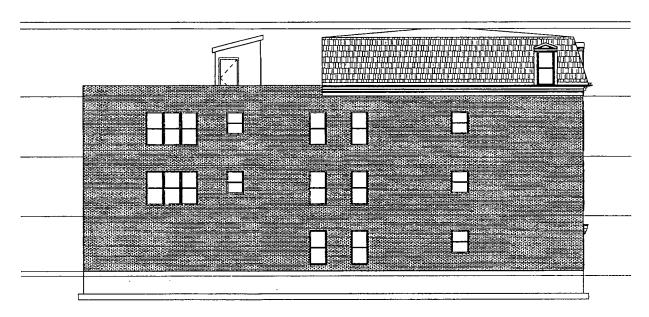
FINAL FOR PUBLICATION







1) NORTH ELEVATION- PROPOSED 3/32" = 1'-0"



2) SOUTH ELEVATION- PROPOSED 3/32" = 1'-0"

