

City of Chicago



O2018-3411

Office of the City Clerk

Document Tracking Sheet

Meeting Date:

4/18/2018

Sponsor(s):

Misc. Transmittal

Type:

Ordinance

Title:

Zoning Reclassification Map No. 5-H at 1737-1741 N

Western Ave - App No. 19635T1

Committee(s) Assignment:

Committee on Zoning, Landmarks and Building Standards

<u>ORDINANCE</u>

BE IT ORDAINED BY THE CITY COUNCIL OF THE CITY OF CHICAGO:

SECTION 1. Title 17 of the Municipal Code of Chicago, the Chicago Zoning Ordinance,

is hereby amended by changing all the B2-5 Neighborhood Mixed-Use District symbols

and indications as shown on Map No. 5-H in the area bounded by

West St. Paul Avenue; the alley next east of and parallel to North

Western Avenue; a line 70.50 feet south of and parallel to West

St. Paul Avenue; and North Western Avenue,

to those of a B2-3 Neighborhood Mixed-Use District and a corresponding uses district is

hereby established in the area above described.

SECTION 2. This ordinance shall be in force and effect from and after its passage and

due publication.

Common address of property:

1737-1741 North Western Avenue

FINAL FOR PUBLICATION

17-13-0303-C (1) Narrative Zoning Analysis and Plans for 1731-1741 N. Western Ave.

Proposed Zoning: B2-3

Lot Area: 7,614 square feet

Proposed Land Use: The Applicant is proposing to develop the subject property with a new fourstory residential building. The proposed building will contain twenty-five (25) dwelling units. Onsite garage parking for seven (7) cars will be provided. Twenty-eight (28) onsite bicyle spaces will be provided. One (1) loading berth will be provided within the proposed building. The proposed building will measure 49 feet-11 inches in height. The proposed development qualifies as a Transit Orient Development because it is located within 1,020 linear feet of the Western Ave. Blue Line Station. All three (3) ARO units will be provided within the proposed building. Four (4) of the proposed dwelling units will be handicapped accessible.

- The Project's floor area ratio: 3.47 (a)
- The project's density (Minium Lot Area Per Dwelling Unit): 304.56 square (b) feet *(TOD)
- (c) The amount of off-street parking: 7 parking spaces *(TOD)
- (d) Setbacks:

Front Setback: 0 North Side Setback: 0 South Side Setback: 0 Rear Setback: 0

Building Height: 49 feet and 11 inches (e)

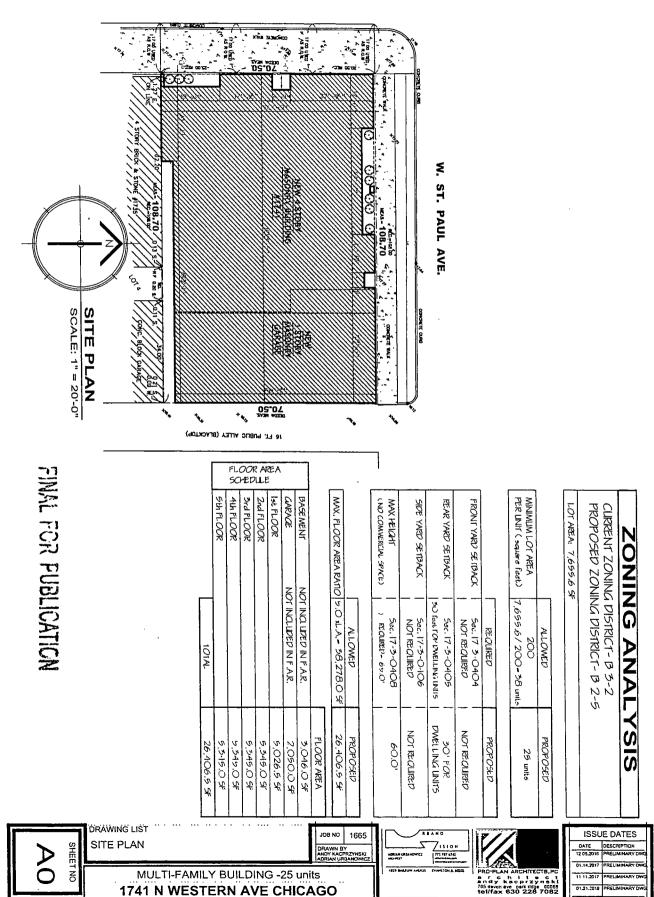
FINAL FOR PUBLICATION

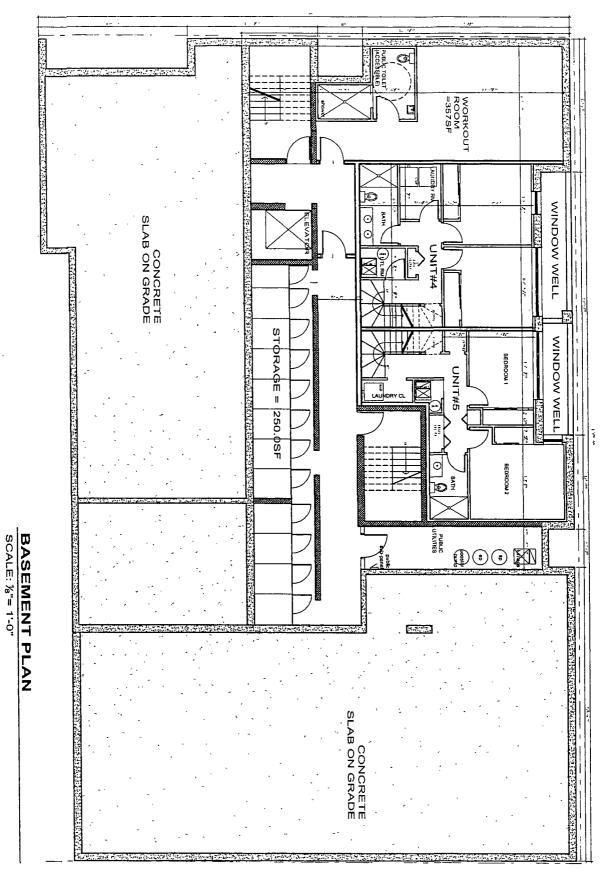
^{*17-10-0207-}A

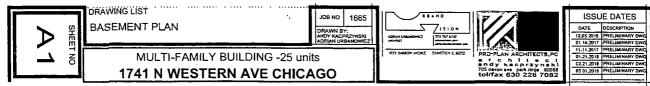
^{*17-13-0303-}C(2) - Plans Attached.

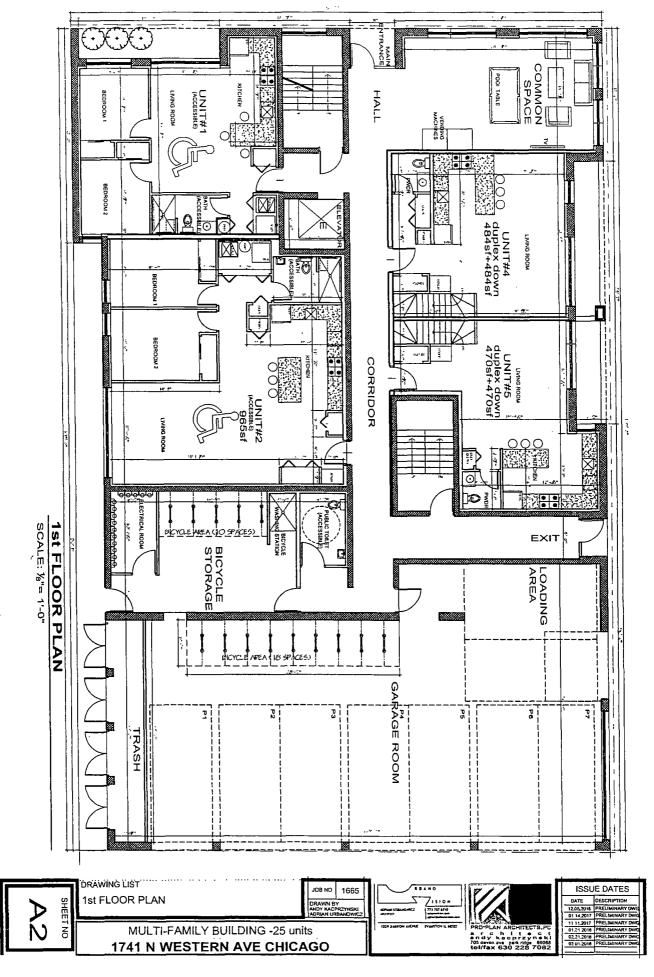
^{*17-3-0402-}B

N. WESTERN AVE.

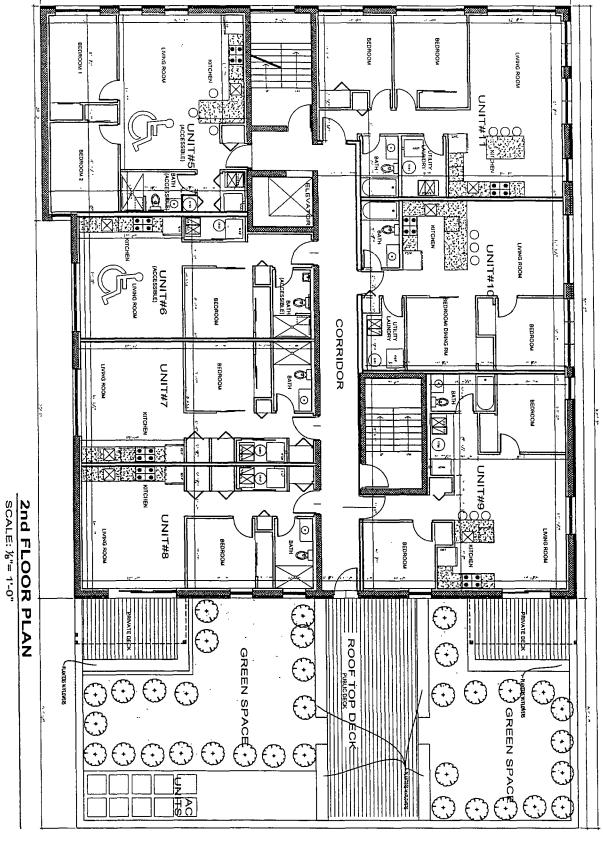








FINAL FOR PUBLICATION



DRÁWING LIST

2nd FLOOR PLAN

DRAWING LIST

2nd FLOOR PLAN

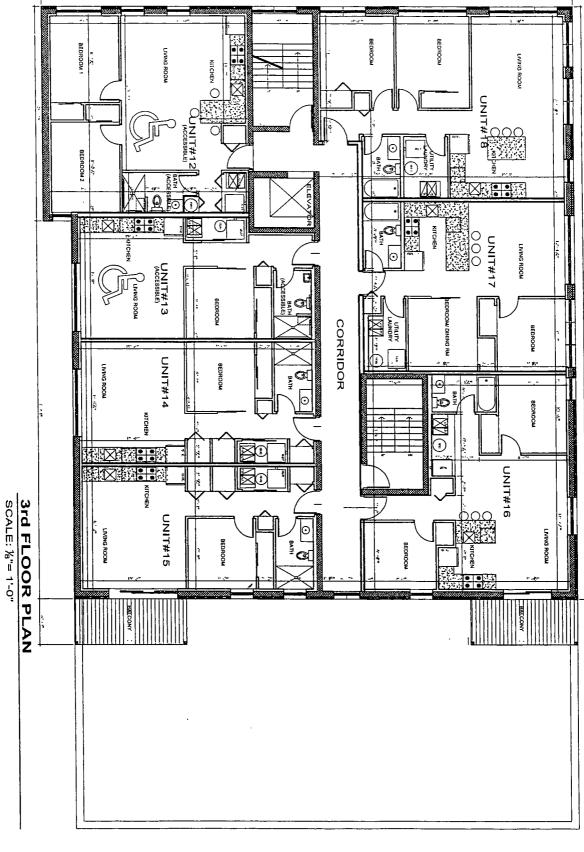
DRAWING BY
ARRAN URBANNOWICZ

MULTI-FAMILY BUILDING -25 units

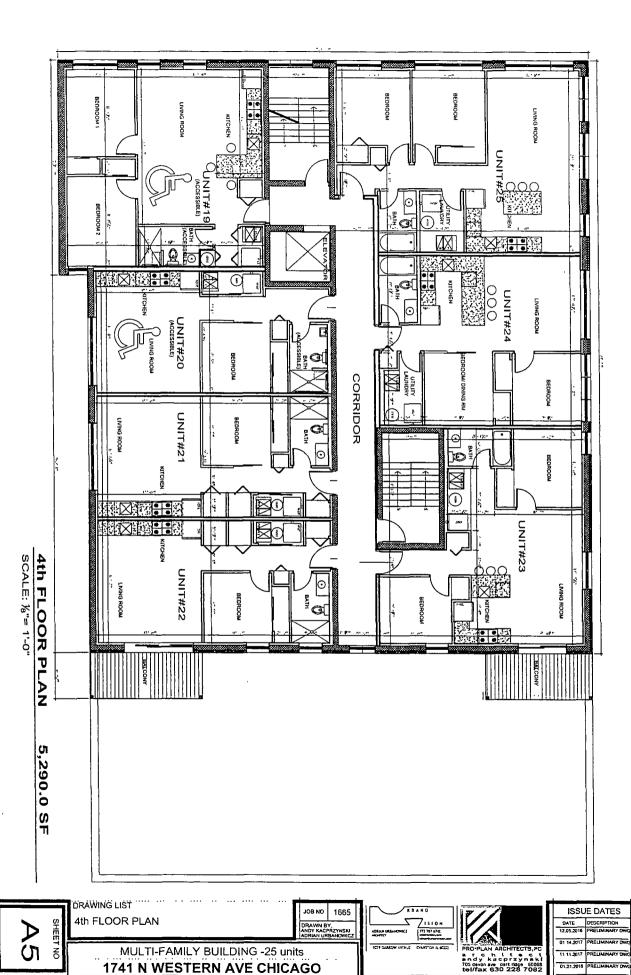
1741 N WESTERN AVE CHICAGO



ISSUE DATES
DATE DESCRIPTION
12,05,2016 PRELIMINARY DWG
01 14 2017 PRELIMINARY DWG
11 11,2017 PRELIMINARY DWG
01,21,2016 PRELIMINARY DWG

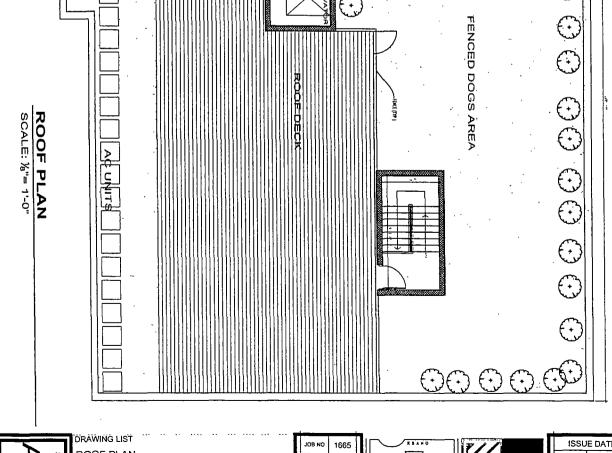




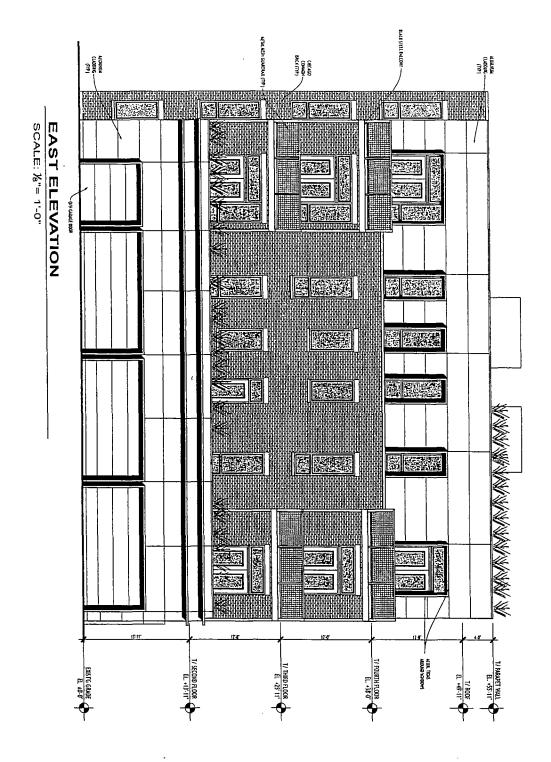


1741 N WESTERN AVE CHICAGO

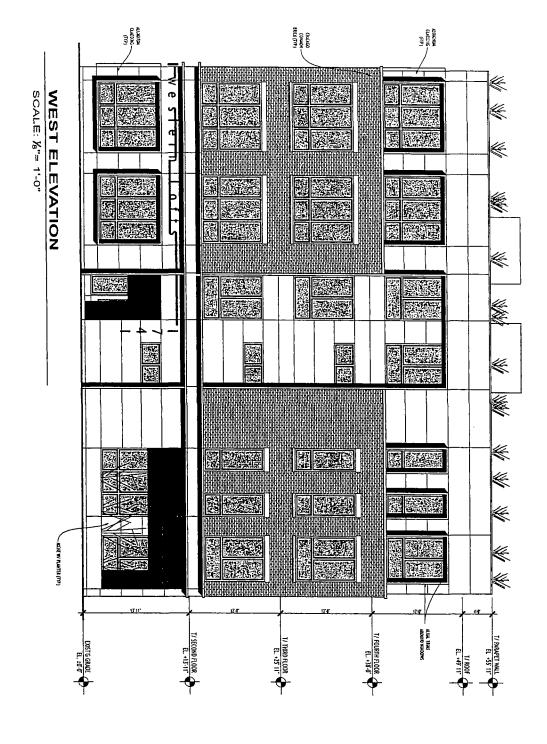
0000 000 (1) \odot $\bigcirc\bigcirc\bigcirc\bigcirc\bigcirc\bigcirc\bigcirc\bigcirc\bigcirc\bigcirc\bigcirc\bigcirc$ FENCED DOGS AREA AC UNITS













FINAL FOR FUBLICATION