

## City of Chicago



SO2017-6217

# Office of the City Clerk

**Document Tracking Sheet** 

**Meeting Date:** 

9/6/2017

Sponsor(s):

Misc. Transmittal

Type:

Ordinance

Title:

Zoning Reclassification Map No. 20-F at 8522 S Lafayette

Ave - App No. 19373

**Committee(s) Assignment:** 

Committee on Zoning, Landmarks and Building Standards

### SUBSTITUTE ORDINANCE

### BE IT ORDAINED BY THE CITY COUNCIL OF THE CITY OF CHICAGO:

**SECTION 1.** That the Chicago Zoning Ordinance be amended by changing all of the Commercial Institutional Planned Development Number 1243 District symbols and indications as shown on Map 20-F in the area bounded by:

West 85th Street; South Lafayette Avenue; a line 596.16 feet north of West 87th Street; a line 503.51 feet west of South Lafayette Avenue; a line 647.88 feet north of West 87th Street as measured along the west line of South Lafayette Avenue; and the westerly right-of-way line of South Wentworth Avenue as extended where no street exists,

to those of a Commercial Institutional Planned Development Number 1243, as amended, which is hereby established in the area described above and subject to such use and bulk regulations as are set forth in the Plan of Development attached hereto and to no others.

SECTION 2. This Ordinance shall be in force and effect from and after its passage and due publication.

Address:

8522 South Lafayette Avenue, Chicago, Illinois

EAST\145845666v:6-

# COMMERCIAL INSTITUTIONAL PLANNED DEVELOPMENT NO. 1243, AS AMENDED PLANNED DEVELOPMENT STATEMENTS

- 1. The area delineated herein as Commercial Institutional Planned Development Number 1243 ("Planned Development") consists of approximately 629,717 square feet of property which is depicted on the attached Planned Development Boundary and Property Line Map ("Property") and is owned or controlled by the Applicant, 8522 S. Lafayette (Chicago), LLC.
- 2. The requirements, obligations and conditions contained within this Planned Development shall be binding upon the Applicant, its successors and assigns and, if different than the Applicant, the legal title holders and any ground lessors. All rights granted hereunder to the Applicant shall inure to the benefit of the Applicant's successors and assigns and, if different than the Applicant, the legal title holders and any ground lessors. Furthermore, pursuant to the requirements of Section 17-8-0400 of the Chicago Zoning Ordinance, the Property, at the time of application for amendments, modifications or changes (administrative, legislative or otherwise) to this Planned Development are made, shall be under single ownership or designated control. Single designated control is defined in Section 17-8-0400 of the Zoning Ordinance.
- 3. All applicable official reviews, approvals or permits are required to be obtained by the Applicant or its successors, assignees or grantees. Any dedication or vacation of streets or alleys or grants of easements or any adjustment of the right-of-way shall require a separate submittal to the Department of Transportation on behalf of the Applicant or its successors, assigns or grantees.

Any requests for grants of privilege, or any items encroaching on the public way, shall be in compliance with the Planned Development.

Ingress or egress shall be pursuant to the Planned Development and may be subject to the review and approval of the Departments of Planning and Development and Transportation. Closure of all or any public street or alley during demolition or construction shall be subject to the review and approval of the Department of Transportation.

Pursuant to a negotiated and executed Perimeter Restoration Agreement ("Agreement") by and between the Department of Transportation's Division of Infrastructure Management and the Applicant, the Applicant shall provide improvements and restoration of all public way adjacent to the property, which may include, but not be limited to, the following as shall be reviewed and determined by the Department of Transportation's Division of Infrastructure Management:

- Full width of streets
- Full width of alleys
- Curb and gutter
- Pavement markings
- Sidewalks
- ADA crosswalk ramps
- Parkway & landscaping

The Perimeter Restoration Agreement must be executed prior to any Department of Transportation and Planned Development Part II review permitting. The Agreement shall reflect

Applicant: 8522 S. Lafayette (Chicago), LLC

Address: 8522 South Lafayette Avenue, Chicago, Illinois

Introduced: September 6, 2017 Plan Commission: June 21, 2018 that all work must comply with current Rules and Regulations and must be designed and constructed in accordance with the Department of Transportation's Construction Standards for work in the Public Way and in compliance with the Municipal Code of Chicago Chapter 10-20. Design of said improvements should follow the Department of Transportation's Rules and Regulations for Construction in the Public Way as well as The Street and Site Plan Design Guidelines. Any variation in scope or design of public way improvements and restoration must be approved by the Department of Transportation.

- 4. This plan of development consists of 16 statements; a Bulk Regulations Table; a Land Use Plan; a Planned Development Boundary and Property Line Map; an Existing Zoning Map: a Planned Development Sub Area Plan; Site Plans (Overall and Enlarged Sub-Area A and Sub-Area B); Landscape Plans (Overall, Enlarged Sub-Area A and Sub-Area B, Plant List and Plant Details and Self-Storage - Ornamental Fence Detail); Building Elevations (East, West, South and North), prepared by Baumann Studios and dated June 21, 2018 submitted herein. In any instance where a provision of this Planned Development conflicts with the Chicago Building Code, the Building Code shall control. This Planned Development conforms to the intent and purpose of the Zoning Ordinance, and all requirements thereto, and satisfies the established criteria for approval as a Planned Development. In case of a conflict between the terms of this Planned Development Ordinance and the Zoning Ordinance, this Planned Development Ordinance shall control.
- 5. The following uses are permitted in the area delineated herein as a Planned Development: colleges and universities; day care; school; business support services; residential storage warehousing, wholesaling and freight movement; co-located wireless warehouses; communication facilities; and accessory and incidental uses as authorized by the Chicago Zoning Ordinance.
- 6. On-premise signs and temporary signs, such as construction and marketing signs, shall be permitted within the Planned Development, subject to the review and approval of the Department of Planning and Development. Off-Premise signs are prohibited within the boundary of the Planned Development.
- 7. For purposes of height measurement, the definitions in the Zoning Ordinance shall apply. The height of any building shall also be subject to height limitations, if any, established by the Federal Aviation Administration.
- 8. The maximum permitted Floor Area Ratio ("FAR") for the site shall be in accordance with the attached Bulk Regulations Table. For the purposes of FAR calculations and measurements, the definitions in the Zoning Ordinance shall apply. The permitted FAR identified in the Bulk Regulations Table has been determined using a Net Site Area of 629,717 square feet.
- .9. Upon review and determination, "Part II Review", pursuant to Section 17-13-0610 of the Zoning Ordinance, a Part II Review fee shall be assessed by the Department of Planning and Development. The fee, as determined by staff at the time, is final and binding on the Applicant and must be paid to the Department of Revenue prior to the issuance of any Part II Approval.
- 10. The Site improvements on the Property and Landscape Plans shall be designed, constructed, renovated and maintained in substantial conformance with the approved Site Plans and exhibits,

Applicant:

8522 S. Lafayette (Chicago), LLC

Address:

8522 South Lafayette Avenue, Chicago, Illinois

Introduced:

September 6, 2017

the Landscape Ordinance and any other corresponding regulations and guidelines. Final landscape plan review and approval will be by the Department of Planning and Development. Any interim reviews associated with site plan review or Part II reviews, are conditional until final Part II approval.

- 11. The Applicant shall comply with Rules and Regulations for the Maintenance of Stockpiles promulgated by the Commissioners of the Departments of Streets and Sanitation. Environment and Buildings, under Section 13-32-085 of the Municipal Code, or any other provision of that Code.
- 12. The terms, conditions and exhibits of the Planned Development ordinance may be modified administratively, pursuant to Section 17-13-0611-A of the Zoning Ordinance by the Zoning Administrator upon the request of the Applicant, its successors and assigns and, if different than the Applicant, the legal title holders and any ground lessors, and after a determination by the Zoning Administrator that such modification is minor, appropriate, consistent with Section 17-13-0611 of the Chicago Zoning Ordinance and the nature of the development of the Property contemplated in this Planned Development ordinance. Any such modification shall be deemed to be a minor change in the Planned Development ordinance as contemplated by Section 17-13-0601 of the Chicago Zoning Ordinance.
- 13. The Applicant acknowledges that it is in the public interest to design, construct and maintain the project in a manner which promotes, enables and maximizes universal access throughout the Property. Plans for all buildings and improvements on the Property shall be reviewed and approved by the Mayor's Office for People with Disabilities to ensure compliance with all applicable laws and regulations related to access for persons with disabilities and to promote the highest standard of accessibility.
- 14. The Applicant acknowledges that it is in the public interest to design, construct, renovate and maintain all buildings in a manner that provides healthier indoor environments, reduces operating costs and conserves energy and natural resources. The Applicant shall obtain 25 points for Subarea A and 75 points for Subarea B to meet the requirements of the Chicago Sustainable Development Policy, in effect at the time the Part II review process is initiated for each improvement that is subject to the aforementioned Policy and must provide documentation verifying compliance.
- 15. The Applicant acknowledges that it is the policy of the City to maximize opportunities for Minority and Women-owned Business Enterprises ("M/WBEs") and city residents to compete for contracts and jobs on construction projects approved through the planned development process. To assist the city in promoting and tracking such M/WBE and city resident participation, an applicant for planned development approval shall provide information at three points in the city approval process. First, the Applicant must submit to DPD, as part of its application for planned development approval, an M/WBE Participation Proposal. The M/WBE Participation Proposal must identify the Applicant's goals for participation of certified M/WBE firms in the design, engineering and construction of the project, and of city residents in the construction work. The city encourages goals of 26% MBE and 6% WBE participation (measured against the total construction budget for the project or any phase thereof), and (ii) 50% city resident hiring (measured against the total construction work hours for the project or any phase thereof). The

Applicant:

8522 S. Lafayette (Chicago), LLC

Address:

8522 South Lafayette Avenue, Chicago, Illinois

Introduced:

September 6, 2017

### FINAL FOR PUBLICATION

M/WBE Participation Proposal must include a description of the Applicant's proposed outreach plan designed to inform M/WBEs and city residents of job and contracting opportunities. Second, at the time of the Applicant's submission for Part II permit review for the project or any phase thereof, the Applicant must submit to DPD (a) updates (if any) to the Applicant's preliminary outreach plan, (b) a description of the Applicant's outreach efforts and evidence of such outreach, including, without limitation, copies of certified letters to M/WBE contractor associations and the ward office of the alderman in which the project is located and receipts thereof; (c) responses to the Applicant's outreach efforts, and (d) updates (if any) to the Applicant's M/WBE and city resident participation goals. Third, prior to issuance of a Certificate of Occupancy for the project or any phase thereof, the Applicant must provide DPD with the actual level of M/WBE and city resident participation in the project or any phase thereof, and evidence of such participation. In addition to the forgoing, DPD may request such additional information as the department determines may be necessary or useful in evaluating the extent to which M/WBEs and city residents are informed of and utilized in planned development projects. All such information will be provided in a form acceptable to the Zoning Administrator. DPD will report the data it collects regarding projected and actual employment of M/WBEs and city residents in planned development projects twice yearly to the Chicago Plan Commission and annually to the Chicago City Council and the Mayor.

16. This Planned Development shall be governed by Section 17-13-0612 of the Zoning Ordinance. Should this Planned Development ordinance lapse, the Commissioner of the Department of Planning Development shall initiate a zoning map amendment to rezone the Property from to Commercial Institutional Planned Development No. 1243, as it existed prior to this amendment.

Applicant:

8522 S. Lafayette (Chicago), LLC

Address:

8522 South Lafayette Avenue, Chicago, Illinois

Introduced:

September 6, 2017

### COMMERCIAL INSTITUTIONAL PLANNED DEVELOPMENT NO. 1243 BULK REGULATIONS AND DATA TABLE

677,837 Gross Site Area (sf):

> Subarea A: 197,200

Subarea B: 480,637

Area of Public Rights-of-Way (sf): 48,120

> 35,699 Subarea A:

> Subarea B: 12,421

629,717 Net Site Area (sf):

> Subarea A: 161,501

> Subarea B: 468,216

2.2 Maximum Floor Area Ratio:

Minimum Off-Street Parking Spaces:

8 Subarea A:

Subarea B: 102

Minimum Number of Bicycle Parking

Spaces:

0 Subarea A:

Subarea B: 15

Minimum Off-Street Loading Spaces:

Subarea A: 3 (10'x25')

Subarea B:

Maximum Building Height: 27'0" (existing to remain)

5

Minimum Setbacks: Per plans

8522 S. Lafayette (Chicago), LLC Applicant:

Address: 8522 South Lafayette Avenue, Chicago, Illinois

Introduced: September 6, 2017

(M) MANUFACTURING USE

W RELIGIOUS USE

(H) MEDICAL USE

© COMMERCIAL USE

RESIDENTIAL USE

LEGEND

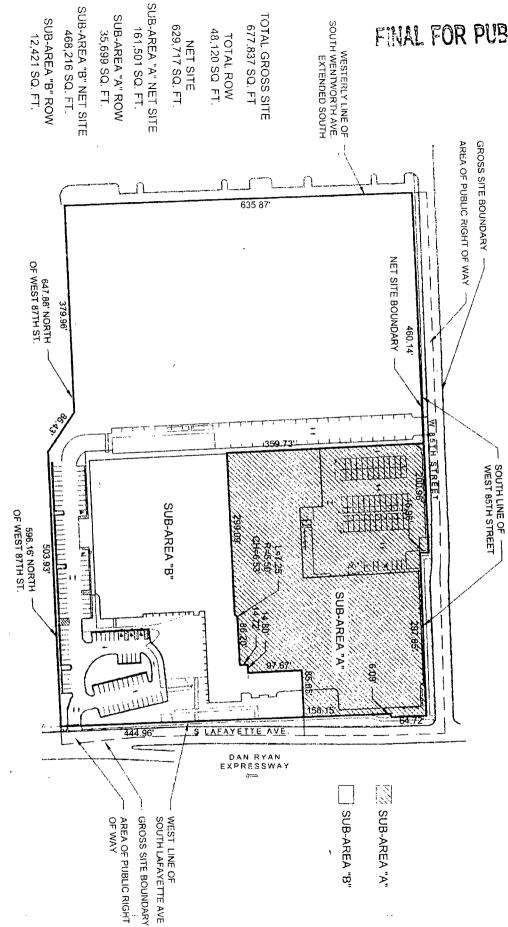
SUBJECT PROPERTY 8522 S. Lafayette Ave,

Chicago, IL

APPLICÁNT: 8522 S. LAFAYETTE (CHICAGO) LLC ADDRESS: 8522 S. LAFAYETTE AVENUE INTRODUCTION: MAY 31, 2018 PLAN COMMISSION: JUNE 21,2018

LAND USE PLAN

FINAL FOR PUBLICATION

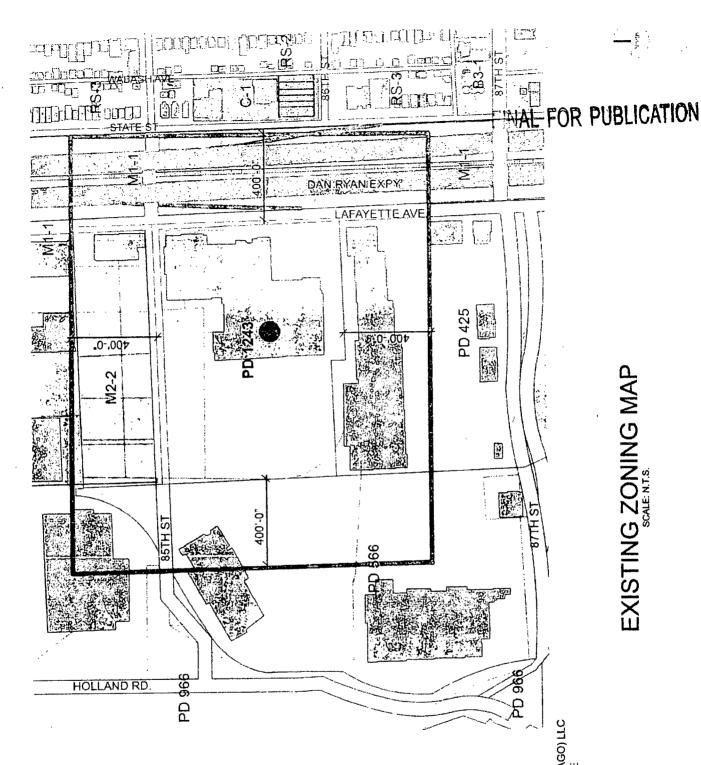


APPLICANT: 8522 S LAFAYETTE (CHICAGO) LLC ADDRESS: 8522 S, LAFAYETTE AVENUE INTRODUCTION: MAY 31, 2018 PLAN COMMISSION: JUNE 21,2018

10.21

PLANNED DEVELOPMENT BOUNDARY & PROP. LINE MAP

/ North



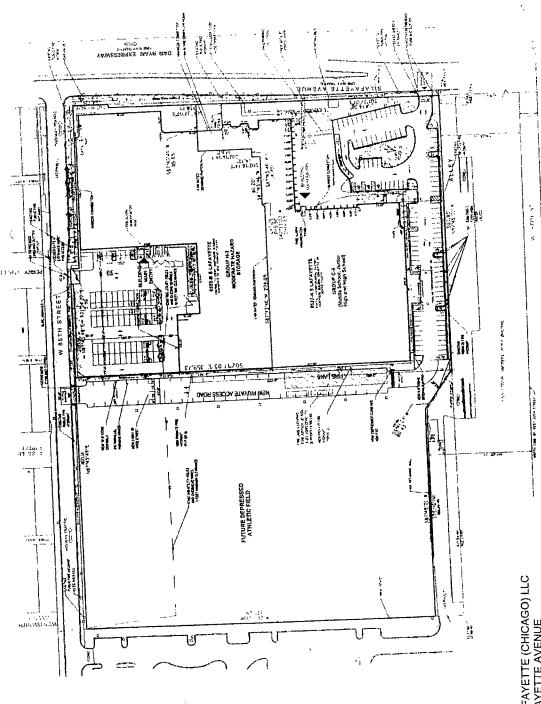
EXISTING ZONING MAP

APPLICANT: 8522 S. LAFAYETTE (CHICAGO) LLC ADDRESS: 8522 S. LAFAYETTE AVENUE INTRODUCTION: MAY 31, 2018 PLAN COMMISSION: JUNE 21,2018

FARPOINT

# PLANNED DEVELOPMENT SUB AREA PLAN

### FINAL FOR PUBLICATION



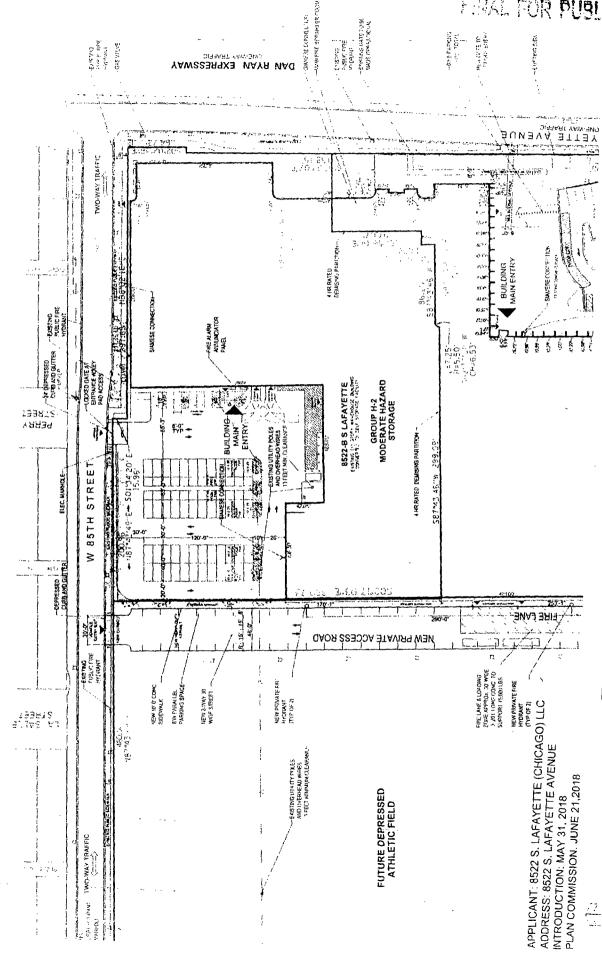
SITE PLAN SCALE: 1"-50"

APPLICANT: 8522 S. LAFAYETTE (CHICAGO) LLC ADDRESS: 8522 S. LAFAYETTE AVENUE INTRODUCTION: MAY 31, 2018 PLAN COMMISSION: JUNE 21,2018

777 333

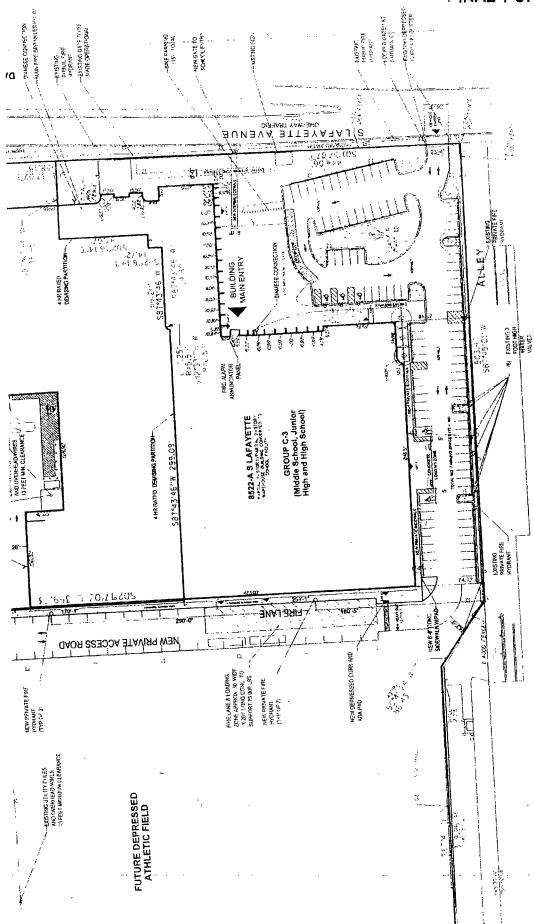
经基金债券 经股

FEMAL FOR PUBLICATION



ENLARGED SITE PLAN - SUB-AREA "A"

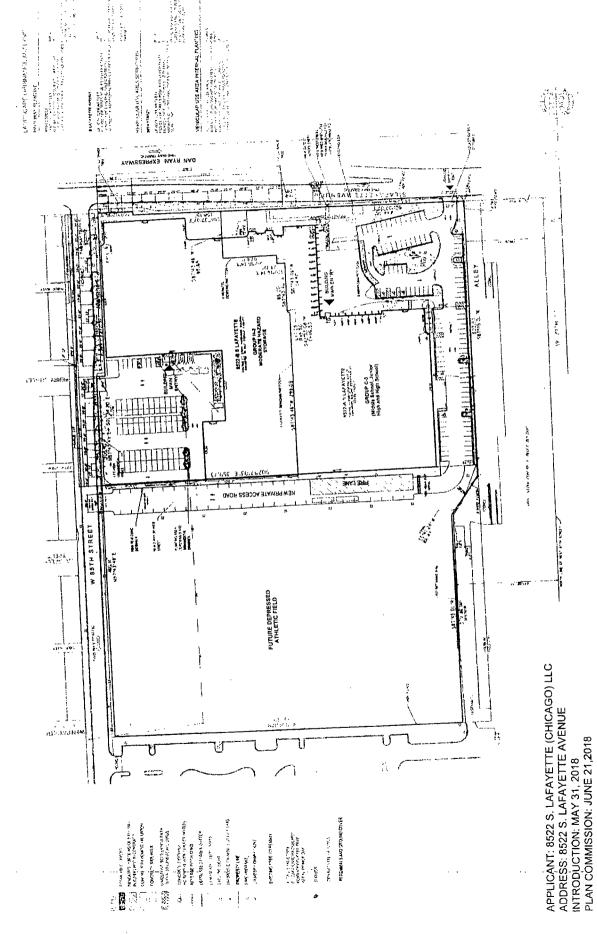
lbiodan



ENLARGED SITE PLAN - SUB-AREA "B"

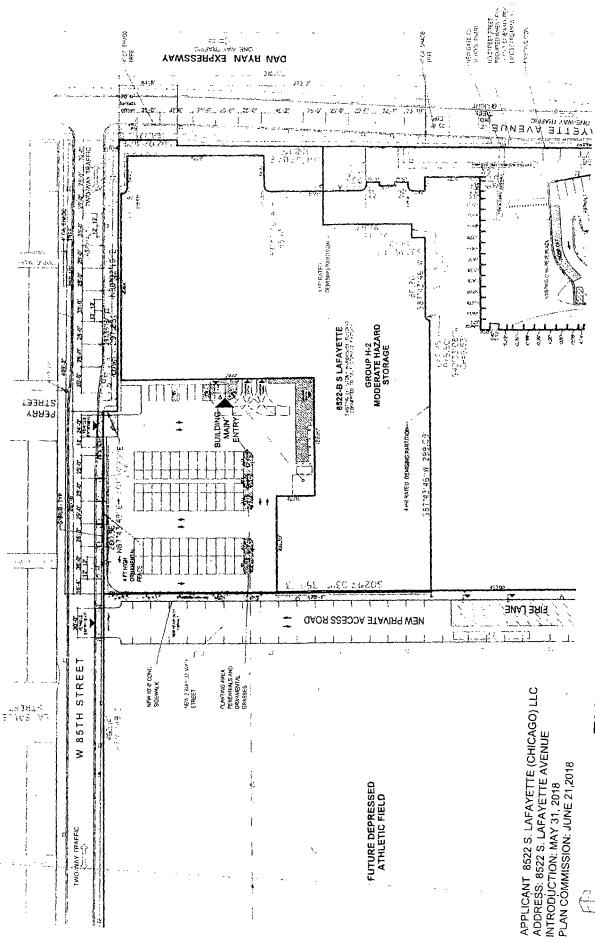
APPLICANT; 8522 S. LAFAYETTE (CHICAGO) LLC ADDRESS: 8522 S. LAFAYETTE AVENUE INTRODUCTION: MAY 31, 2018 PLAN COMMISSION: JUNE 21,2018

FALPOINT



LANDSCAPE PLAN

THIOGHY



ENLARGED LANDSCAPE PLAN - SUB-AREA "A"

FINAL FOR PUBLICA PEOUPEDWARM, 25% PEOUPEDWARM, 25% PEOUPEDWARM OFF LANDSCAFERON PRO mijopelokatijuki Historij MENGET TO SCHOOL ENTER EMSTAG SKIN 1AQ \$ X 2/3 3 SVETTE AVENUE Sign of the state ENLARGED LANDSCAPE PLAN - SUB-AREA "B" A HE RATED DEMISING PARTITION ALLEY 5.50 \$.50 \$.20 \$.50 \$.50 \$.50 ķ 2 GROUP C-3 (Middle School, Junfor High and High School) 8522-A S LAFAYETTE 4 AR PATED DEMISING PARTITION-3050777503 FIRE LANE ASSAULT NEW PRIVATE ACCESS ROAD :: AFPLICANT: 8522 S. LAFAYETTE (CHICAGO) LLC ADDRESS: 8522 S. LAFAYETTE AVENUE INTRODUCTION: MAY 31, 2018 PLAN COMMISSION: JUNE 21,2018 FUTURE DEPRESSED ATHLETIC FIELD FARDOINT 116.941.n

# WEST CONTRACTOR SERVICE SERVICES OF THE SERVIC Tiedstoals 3 SHRUB PLANTING DL. AP \*0 \*\*\*\*3\* 1.481009\*4 1.481009\*4 TAMPED FLANTING MICHOR AROUND BY SIT OF DIND FPALL ROOT BALL ON UNEXLAVALED IN TAMPET SOIL AGACAC NA PROBESTORY, WHILE BELL ARE AND THE AGAIN AND AGAIN AGAIN AND AGAIN AGA S DEPTHAULTH LAND AFTER SETTLEMPT PARE DAMERE BING DO HOT MADE MULCHIN COMAN. WITH 1950 YRUMA ROUGHEN EDGES OF PLANTER, PIT HOS BINDLAND DO BENEDADARNI --ENCANATE TRUE BIG TO REGIMES WIDER INC. THE RAIN TALL

1961

73 45 1940/134 (-081-31 (-6 8

Wile Control of the C

A Phillips And A Common of the Annual Annual

marger of perturbable and a series

Security of the second of the

Construction of the Constr

The company of the co Control of the control of the Williams of the control of the contr SHADE TREE PLANTING DE FAIL

APPLICANT: 8522 S. LAFAYETTE (CHICAGO) LLC

ADDRESS: 8522 S. LAFAYETTE AVENUE INTRODUCTION: MAY 31, 2018 PLAN COMMISSION: JUNE 21,2018

and a final in the control of the second decreases.

Angel Rang Street

CONTRACTOR CONTRACTOR OF STREET

ARTON CONTRACTOR OF THE ARTON

The first of the state of the s

2 ORNAMENTAL TREE PLANTING DETAIL

TRES WATERING DAS ISEE BPOINCANSWONESTAGE SAME DAY TREE IS PLANTED DAG TO REMAIN WETAKE FINDOMONEST CAREMITY PERIOD QPOWNÎS PERHÎ BALLE USP WITH FIE SECIPAJE LEMONSCE PERHÎ, PENSE VÎSBEÊ AT DEL LOP DE ROLD BALE

Company of the profession of t

FOR A LIPES AND COLD TO STANDARDS FOR THE PROPERTIES ON PROPERTIES ON DEPOTED AND INCOME. THE CHARGES ON THE CHARGES AND INCOME THE CHARGES AND INCOME.

-----

And the Highland

THE REPORTED TO THE PROPERTY OF THE PROPERTY O

919

HAVELING KANE FOURTAN GRASS POWCAGO, PAGINGS SEPREN COMMON NAME

(A) 1964-1965 (A

COOR PROTANICAL NAME

CARAME, ALLUMBUIC

A CONTROL OF THE WARRY TRANSPORT OF THE CONTROL OF

GENERAL NOTES

make the second of the control of the second of Control of the contro

resonance to the resistant and total control and section of the se

ROOT | REMARKS

SPRD

도

5 Ç Jan Charle

# PLANT LIST AND PLANT DETAILS SCALE N.T.S.

<del>[</del>]

I NI Octob

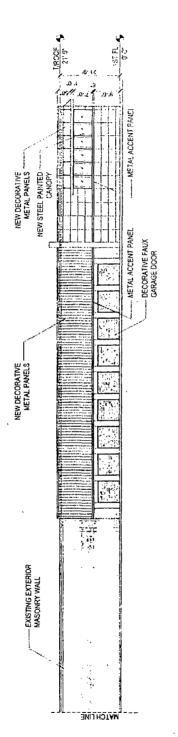
FINAL FOR PUBLICATION 3 SOMAMENTAL FENCE CHANNEL DETAIL 248 (22 0 )0 40 0 14654 -----4 SOME CONTAL PENCE STAT DETAIL --- Tailluck Liber Tren-----ととと LORGING SOUND SOUND SOUND TO SEE THE TOTAL SOUND TO SEE THE WORLD SOUND — CONCRETE POPITING, TYPICA TOP OF FORM DWING A 12 GLAMETER S TOUTURE FAIR I TOP OF GORGGETE FAIRS I miscend sweepin POSTUAN TABUAL SADI ASTO TO POSTABLE NAMES HTT S LES CHANGE. WITH HOLES TO RECENF PICKET PPECAL GOVERNMENT OF THE STATE OF THE ORNAMENTAL GRASSES / PERENNIAL / GROUNDCOVER DETAIL NOT BEACH COUNTY OF THE PARTY OF THE PART 4 APPLICANT: 8522 S. LAFAYETTE (CHICAGO) LLC ADDRESS: 8522 S. LAFAYETTE AVENUE INTRODUCTION: MAY 31, 2018 PLAN COMMISSION: JUNE 21,2018 2 SORNAMENTAL FENCE DETAIL (w)

SELF-STORAGE - ORNAMENTAL FENCE DETAIL

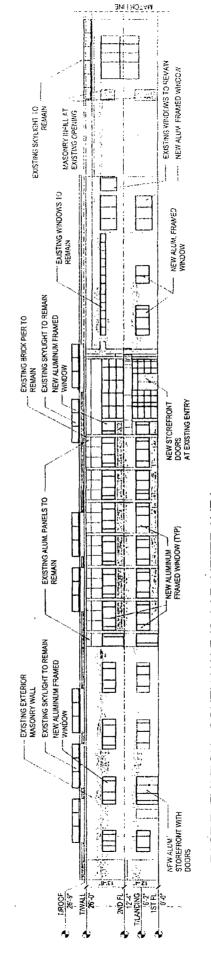
トロこののなせない

 $\langle \mathbb{T} \rangle$ 

## FINAL FOR PUBLICATION



EAST ELEVATION - NORTH HALF (S. LAFAYETTE AVE.)



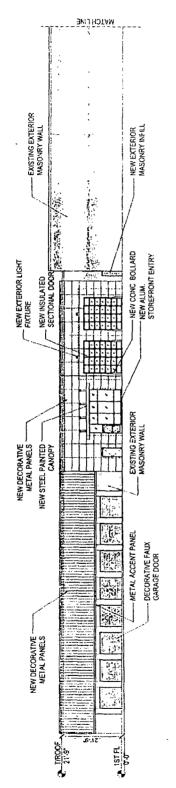
EAST ELEVATION - SOUTH HALF (S. LAFAYETTE AVE.)

APPLICANT: 8522 S. LAFAYETTE (CHICAGO) LLC ADDRESS: 8522 S. LAFAYETTE AVENUE INTRODUCTION: MAY 31, 2018 PLAN COMMISSION: JUNE 21,2018

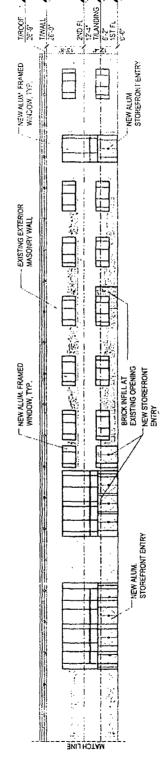
(7 (II

1. 2. 1. ひぬかずる

BUILDING ELEVATIONS



WEST ELEVATION - NORTH HALF (PRIVATE ACCESS ROAD)



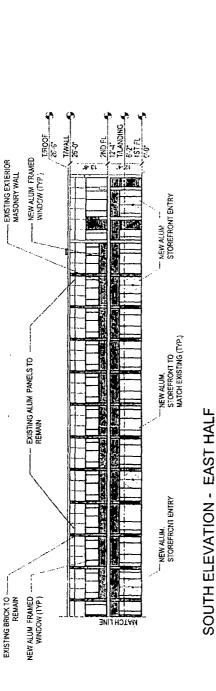
WEST ELEVATION - SOUTH HALF (PRIVATE ACCESS ROAD)

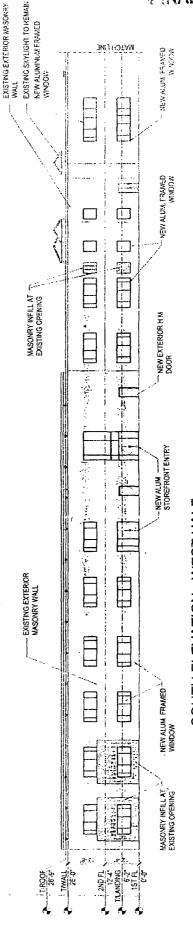
APPLICANT: 8522 S. LAFAYETTE (CHICAGO) LLC ADDRESS: 8522 S. LAFAYETTE AVENUE INTRODUCTION: MAY 31, 2018 PLAN COMMISSION: JUNE 21,2018



LVICOBER

BUILDING ELEVATIONS SCALE: 1° 10°



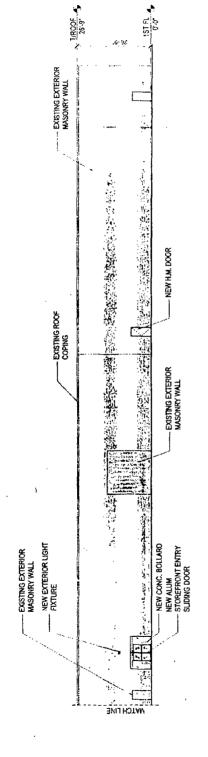


SOUTH ELEVATION - WEST HALF

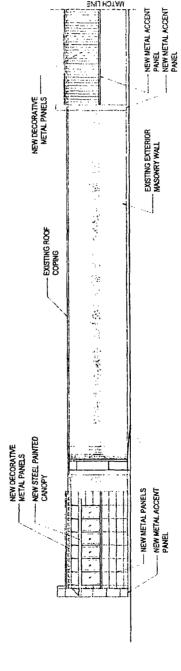
APPLICANT: 8522 S. LAFAYETTE (CHICAGO) LLC ADDRESS: 8522 S. LAFAYETTE AVENUE INTRODUCTION: MAY 31, 2018 PLAN COMMISSION: JUNE 21,2018

BUILDING ELEVATIONS

FARPOINT



# NORTH ELEVATION - WEST HALF (W. 85TH STREET)



NORTH ELEVATION - EAST HALF (W: 85TH STREET)

APPLICANT: 8522 S. LAFAYETTE (CHICAGO) LLC ADDRESS: 8522 S. LAFAYETTE AVENUE INTRODUCTION: MAY 31, 2018 PLAN COMMISSION: JUNE 21,2018

FARPOINT Œ

BUILDING ELEVATIONS



# DEPARTMENT OF PLANNING AND DEVELOPMENT CITY OF CHICAGO

### MEMORANDUM

То:

Alderman Dapiel S. Solis

Chairman, Lity Council Committee on Zoning

From:

David L. Reifman

Chicago Plan Commission

Date:

June 21, 2018

Re:

8552 S. Lafayette Avenue

On June 21, 2018, the Chicago Plan Commission recommended approval of an Amendment to Planned Development #1243 submitted by 8552 S. Lafayette (Chicago) LLC. A copy of the zoning application and proposal is attached. I would very much appreciate your assistance in having this introduced at the next possible City Council Committee on Zoning.

Also enclosed is a copy of the staff report to the Plan Commission, which includes the Department of Planning and Development, Bureau of Planning and Zoning recommendation and a copy of the resolution. If you have any questions in this regard, please do not hesitate to contact me at (312) 744-9476.

Cc:

Steve Valenziano

PD Master File (Original PD, copy of memo)

Jo: CATA CLERK - FFP PACKET

BS 12 S. LOFAYETTE

AND # 19373