

City of Chicago



SO2018-4963

Office of the City Clerk **Document Tracking Sheet**

Meeting Date:

6/27/2018

Sponsor(s):

Misc. Transmittal

Type:

Ordinance

Title:

Zoning Reclassification Map No. 2-G at 1401-1555 W Congress Pkwy, 500-532 S Loomis Ave, 1400-1554 W Harrison St and 501-531 S Ashland Ave - App No. 19692

Committee(s) Assignment:

Committee on Zoning, Landmarks and Building Standards

#19692 INTRO DATE JUNE 27,2018

ORDINANCE

BE IT ORDAINED BY THE CITY COUNCIL OF THE CITY OF CHICAGO:

SECTION 1. That the Chicago Zoning Ordinance be amended by changing all the Residential Planned Development Number 168 symbols and indications as shown on Map Number 2-G in the area bounded by:

South Ashland Avenue; West Congress Parkway; South Loomis Street and West Harrison Street,

to those of Institutional Planned Development Number 168, as amended.

SECTION 2. This ordinance shall be in force and effect from and after its passage and due publication.

INSTITUTIONAL PLANNED DEVELOPMENT NUMBER 168, AS AMENDED PLANNED DEVELOPMENT STATEMENTS

- 1. The area delineated herein as Institutional Planned Development Number 168, as amended, (the "Planned Development" or "PD") consists of a net site area of approximately 367,396.90 square feet (8.4342 acres) of property, including approximately 19,747.30 square feet of right-of-way to be vacated, all as depicted on the attached Property and Planned Development Boundary Map (the "Property"). The Applicant and owner of the Property is Rush University Medical Center, an Illinois nonprofit corporation.
- 2. The requirements, obligations and conditions contained within this Planned Development shall be binding upon the Applicant, its successors and assigns and, if different than the Applicant, the legal title holders and any ground lessors. All rights granted hereunder to the Applicant shall inure to the benefit of the Applicant's successors and assigns and, if different than the Applicant, the legal title holder and any ground lessors. Furthermore, pursuant to the requirements of Section 17-8-0400 of the Chicago Zoning Ordinance (the "Zoning Ordinance"), the Property, at the time of application for amendments, modifications or changes (administrative, legislative or otherwise) to this Planned Development are made, shall be under single ownership or designated control. Single designated control is defined in Section 17-8-0400.
- 3. All applicable official reviews, approvals or permits are required to be obtained by the Applicant or its successors, assignees or grantees. Any dedication or vacation of streets or alleys or grants of easements or any adjustment of the right-of-way shall require a separate submittal to the Department of Transportation on behalf of the Applicant or its successors, assigns or grantees.

Any requests for grants of privilege, or any items encroaching on the public way, shall be in compliance with the Planned Development. Ingress or egress shall be pursuant to the Planned Development and may be subject to the review and approval of the Departments of Planning and Development and Transportation. Closure of all or any public street or alley during demolition or construction shall be subject to the review and approval of the Department of Transportation.

Pursuant to a negotiated and executed Perimeter Restoration Agreement ("Agreement") by and between the Department of Transportation's Division of Infrastructure Management and the Applicant, the Applicant shall provide improvements and restoration of all public way adjacent to the property, which may include, but not be limited to, the following as shall be reviewed and determined by the Department of Transportation's Division of Infrastructure Management:

- Full width of streets
- Full width of alleys
- Curb and gutter
- Pavement markings
- Sidewalks

APPLICANT: Rush University Medical Center

ADDRESS: 1401-1555 West Congress Parkway; 500-532 South Loomis Avenue; 1400-1554 West Harrison Street; 501-531

South Ashland Avenue

DATE INTRODUCED: June 27, 2018 **PLAN COMMISSION:** September 13, 2018

- ADA crosswalk ramps
- Parkway & landscaping

The Perimeter Restoration Agreement must be executed prior to any Department of Transportation and Planned Development Part II review permitting. The Agreement shall reflect that all work must comply with current Rules and Regulations and must be designed and constructed in accordance with the Department of Transportation's Construction Standards for work in the Public Way and in compliance with the Municipal Code of Chicago Chapter 10-20. Design of said improvements should follow the Department of Transportation's Rules and Regulations for Construction in the Public Way as well as The Street and Site Plan Design Guidelines. Any variation in scope or design of public way improvements and restoration must be approved by the Department of Transportation.

- 4. This Plan of Development consists of these seventeen (17) Statements and the following exhibits prepared by HDR, Inc., collectively, the "Plans"):
 - (a) Bulk Regulations Table;
 - (b) Existing Zoning Map;
 - (c) Right-of-way Adjustment Map;
 - (d) Existing Land-Use Map;
 - (e) Property and Planned Development Boundary Map; and
 - (f) Site plans, landscape plans, building elevations, other drawings and plans;

Full-sized copies of the Site Plan, Landscape Plan and Building Elevations are on file with the Department of Planning and Development. In any instance where a provision of this Planned Development conflicts with the Chicago Building Code, the Building Code shall control.

This Planned Development conforms to the intent and purpose of the Chicago Zoning Ordinance, and all requirements thereto, and satisfies the established criteria for approval as a Planned Development. In case of a conflict between the terms of this Planned Development Ordinance and the Chicago Zoning Ordinance, this Planned Development shall control.

5. The following uses shall be allowed in this Planned Development: Office, Medical Service, Ambulatory, Educational, Residential, Research, Medical, Accessory Parking and non-accessory parking, Financial Services, Personal Services, Retail Sales (General); Eating and Drinking Establishments, Medium Venues, Indoor Special Events, and Institutional Uses, and accessory and incidental uses.

- 6. On-Premise signs and temporary signs, such as construction and marketing signs, shall be permitted within the Planned Development, subject to the review and approval of the Department of Planning and Development. Off-Premise signs are prohibited within the boundary of the Planned Development.
- 7. For purposes of height measurement, the definitions in the Chicago Zoning Ordinance shall apply. The height of any building shall also be subject to height limitations, if any, established by the Federal Aviation Administration.
- 8. The maximum permitted floor area ratio (FAR) for the Property shall be in accordance with the attached Bulk Regulations and Data Table. For the purpose of FAR calculations and measurements, the definitions in the Zoning Ordinance shall apply. The permitted FAR identified in the Bulk Regulations and Data Table has been determined using a net site area of 367,396.90 square feet and a base FAR of 4.5.
- 9. Upon review and determination, Part II Review, pursuant to Section 17-13-0610, a Part II Review Fee shall be assessed by DPD. The fee, as determined by staff at the time, is final and binding on the Applicant and must be paid to the Department of Revenue prior to the issuance of any Part II approval.
- 10. The Site and Landscape Plans shall be in substantial conformance with the Landscape Ordinance and any other corresponding regulations and guidelines, including Section 17-13-0800. Final landscape plan review and approval will be by DPD. Any interim reviews associated with site plan review or Part II reviews, are conditional until final Part II approval.
- 11. Future development, which shall follow construction of the New Ambulatory Building, will be subject to Site Plan Approval by the Zoning Administrator, following review and comment by DPD design review and Chicago Plan Commission, subject to this Statement 11 and 17-13-0610 of the Chicago Zoning Ordinance.

Prior to the Part II Approval (Section 17-13-0610 of the Chicago Zoning Ordinance), the Applicant shall submit a site plan, landscape plan and building elevations for review and approval by DPD. Review and approval by DPD is intended to assure that specific development components substantially conform with the Planned Development and to assist the City in monitoring ongoing development. Site Plan Approval Submittals (Section 17-13-0800) need only include that portion of the Property for which approval is being sought by the Applicant. If the Applicant is seeking approval for a portion of the Property that represents less than the total site area of the Property, the Applicant shall also include a site plan for that area of the Property which is bounded on all sides by either public Rights-of-Way or the boundary of the nearest adjacent property. The site plan provided shall include all dimensioned and planned street Rights-of-Way.

No Part II Approval for any portion of the Property shall be granted until Site Plan approval has been granted. Following approval by DPD, the approved Site Plan Approval Submittals, supporting data and materials shall be made part of the main file and shall be deemed to be an integral part of the PD.

APPLICANT: Rush University Medical Center

ADDRESS: 1401-1555 West Congress Parkway; 500-532 South Loomis Avenue; 1400-1554 West Harrison Street; 501-531

South Ashland Avenue

)

After approval of the Site Plan, changes or modifications may be made pursuant to the provisions of Statement 13. In the event of any inconsistency between approved plans and the terms of the PD, the terms of the PD shall govern. Any Site Plan Approval Submittals shall, at a minimum, provide the following information:

- fully-dimensioned site plan (including a footprint of the proposed improvements);
- fully-dimensioned building elevations;
- fully-dimensioned landscape plan(s); and,
- statistical information applicable to the subject area, including floor area, the applicable floor area ratio, uses to be established, building heights and setbacks.

Site Plan Approval Submittals shall include all other information necessary to illustrate substantial conformance to the PD. Furthermore, Applicant and the Department, at either party's request, may continue to evolve the design of the parking garage building elevations; changes to such elevations, if any, shall, if mutually agreed, be approved by the Department administratively as a part of a Site Plan Approval.

- 12. The Applicant shall comply with Rules and Regulations for the Maintenance of Stockpiles promulgated by the Commissioners of the Departments of Streets and Sanitation, Fleet and Facility Management and Buildings, under Section 13-32-085, or any other provision of the Municipal Code of Chicago.
- 13. The terms, conditions and exhibits of the Planned Development may be modified, administratively, by the Commissioner of the DPD upon the application for such a modification by Applicant or legal titleholder of the Property and after a determination by the Commissioner of the DPD that such a modification is minor, appropriate and consistent with the nature of the improvements contemplated by this Planned Development. Any such modification of the requirements of the Planned Development by the Commissioner of the DPD shall be deemed to be a minor change in the Planned Development as contemplated by Section 17-13-0611 of the Chicago Zoning Ordinance.
- 14. The Applicant acknowledges that it is in the public interest to design, construct and maintain the project in a manner which promotes, enables and maximizes universal access throughout the Property. Plans for all buildings and improvements on the Property shall be reviewed and approved by the Mayor's Office for People with Disabilities to ensure compliance with all applicable laws and regulations related to access for persons with disabilities and to promote the highest standard of accessibility.
- 15. The Applicant acknowledges that it is in the public interest to design, construct, renovate and maintain all buildings in a manner that provides healthier indoor environments, reduces operating costs and conserves energy and natural resources. The Applicant shall obtain the number of points necessary to meet the requirements of the Chicago Sustainable Development Policy, in effect at the time the Part II review process is initiated for each improvement that is subject to the aforementioned Policy and must provide documentation verifying compliance.

APPLICANT: Rush University Medical Center

ADDRESS: 1401-1555 West Congress Parkway; 500-532 South Loomis Avenue; 1400-1554 West Harrison Street; 501-531

South Ashland Avenue

DATE INTRODUCED: June 27, 2018 PLAN COMMISSION: September 13, 2018

- 16. The Applicant acknowledges that it is the policy of the City to maximize opportunities for Minority and Women-owned Business Enterprises ("M/WBEs") and city residents to compete for contracts and jobs on construction projects approved through the planned development process. To assist the city in promoting and tracking such M/WBE and city resident participation, an applicant for planned development approval shall provide information at three points in the city approval process. First, the applicant must submit to DPD, as part of its application for planned development approval, an M/WBE Participation Proposal. The M/WBE Participation Proposal must identify the applicant's goals for participation of certified M/WBE firms in the design, engineering and construction of the project, and of city residents in the construction work. The city encourages goals of 26% MBE and 6% WBE participation (measured against the total construction budget for the project or any phase thereof), and (ii) 50% city resident hiring (measured against the total construction work hours for the project or any phase thereof). The M/WBE Participation Proposal must include a description of the Applicant's proposed outreach plan designed to inform M/WBEs and city residents of job and contracting opportunities. Second, at the time of the Applicant's submission for Part II permit review for the project or any phase thereof, the Applicant must submit to DPD (a) updates (if any) to the Applicant's preliminary outreach plan, (b) a description of the Applicant's outreach efforts and evidence of such outreach, including, without limitation, copies of certified letters to M/WBE contractor associations and the ward office of the alderman in which the project is located and receipts thereof; (c) responses to the Applicant's outreach efforts, and (d) updates (if any) to the applicant's M/WBE and city resident participation goals. Third, prior to issuance of a Certificate of Occupancy for the project or any phase thereof, the Applicant must provide DPD with the actual level of M/WBE and city resident participation in the project or any phase thereof, and evidence of such participation. In addition to the forgoing, DPD may request such additional information as the department determines may be necessary or useful in evaluating the extent to which M/WBEs and city residents are informed of and utilized in planned development projects. All such information will be provided in a form acceptable to the Zoning Administrator. DPD will report the data it collects regarding projected and actual employment of M/WBEs and city residents in planned development projects twice yearly to the Chicago Plan Commission and annually to the Chicago City Council and the Mayor.
- 17. Any and all of the Applicant's development rights as contained in this Planned Development shall fully vest, and shall be enforceable upon the Applicant's commencement of any portion of the proposed improvements that are contemplated herein. Should this Planned Development ordinance lapse pursuant to the terms of Section 17-13-0612, the Commissioner of DPD shall initiate a Zoning Map Amendment to rezone the property to Planned Development No. 168, dated June 9, 1977.

PLANNED DEVELOPMENT NO. 168, AA BULK REGULATIONS AND DATA TABLE

Site Area

Gross Site Area

(includes 19,747.30 sq. ft. of public right-of-way to be vacated)

488,230.40 sq. ft.

Public Right-of-Way:

120,833.50 sq. ft.

Public Right-of-Way to be Vacated:

19,747.30 sq. ft.

Net Site Area:

367,396.90 sq. ft.

Maximum Height

205'

Floor Area Ratio & Buildable Area

Overall Maximum FAR:

4.0

Overall Maximum Buildable Area:

1,469,587.60 sq. ft.

Setbacks

Along Harrison Street:

Per Site Plan

Along South Ashland Avenue:

Per Site Plan

Along West Congress Parkway:

Per Site Plan

Along South Loomis Street:

Per Site Plan

Minimum Bicycle Spaces:

50

Minimum Parking Spaces:

900 spaces

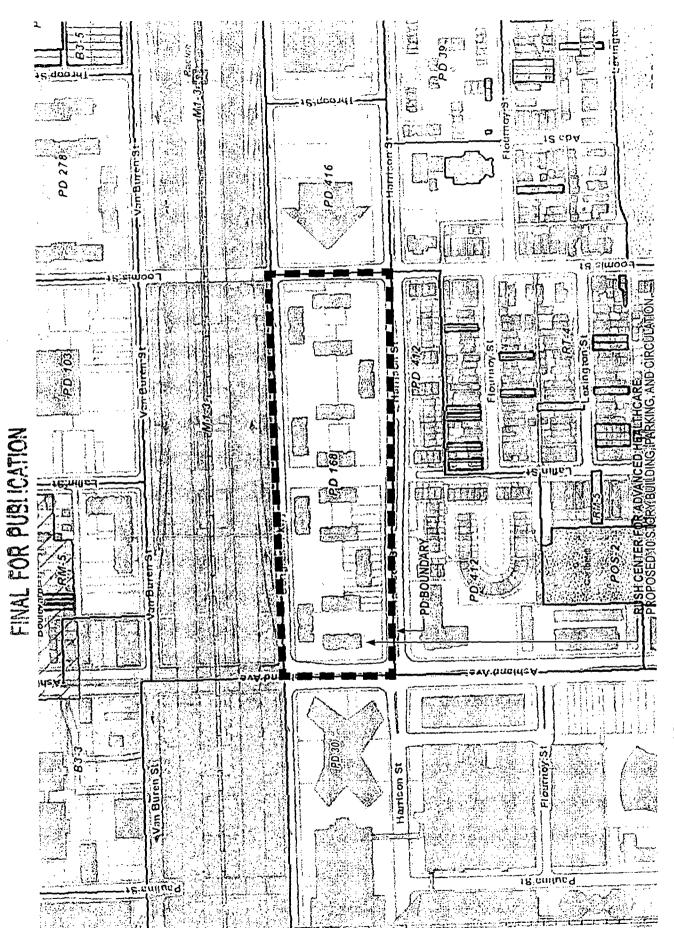
Minimum Loading Spaces:

3 spaces (10' x 25')

APPLICANT: Rush University Medical Center

ADDRESS: 1401-1555 West Congress Parkway; 500-532 South Loomis Avenue; 1400-1554 West Harrison

Street; 501-531 South Ashland Avenue DATE INTRODUCED: June 27, 2018 PLAN COMMISSION: September 13, 2018



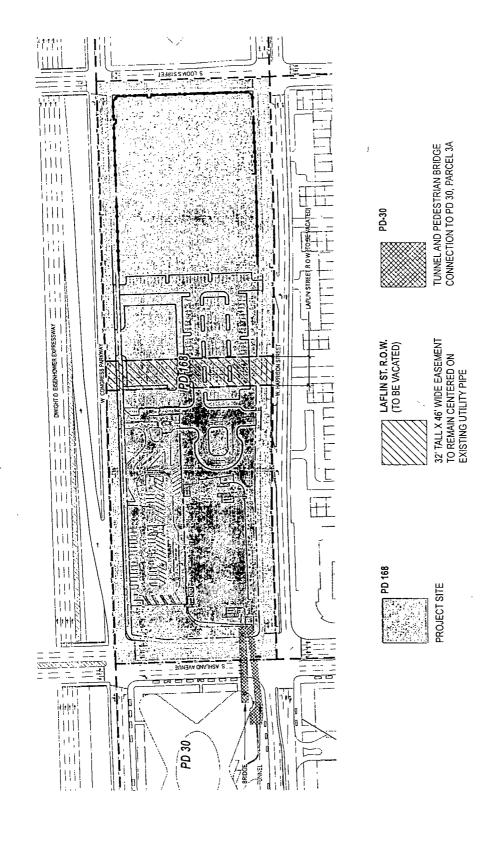
EXISTING ZONING MAP

ADDRESS: 1401-1555 W. CONGRESS PARKWAY; 500-532 S. LOOMIS AVENUE; 1400-1554 W. HARRISON STREET; 501-531 S. ASHLAND AVENUE DATE INTRODUCED: JUNE 27, 2018 PLAN COMMISSION: SEPTEMBER 13, 2018 APPLICANT: RUSH UNIVERSITY MEDICAL CENTER

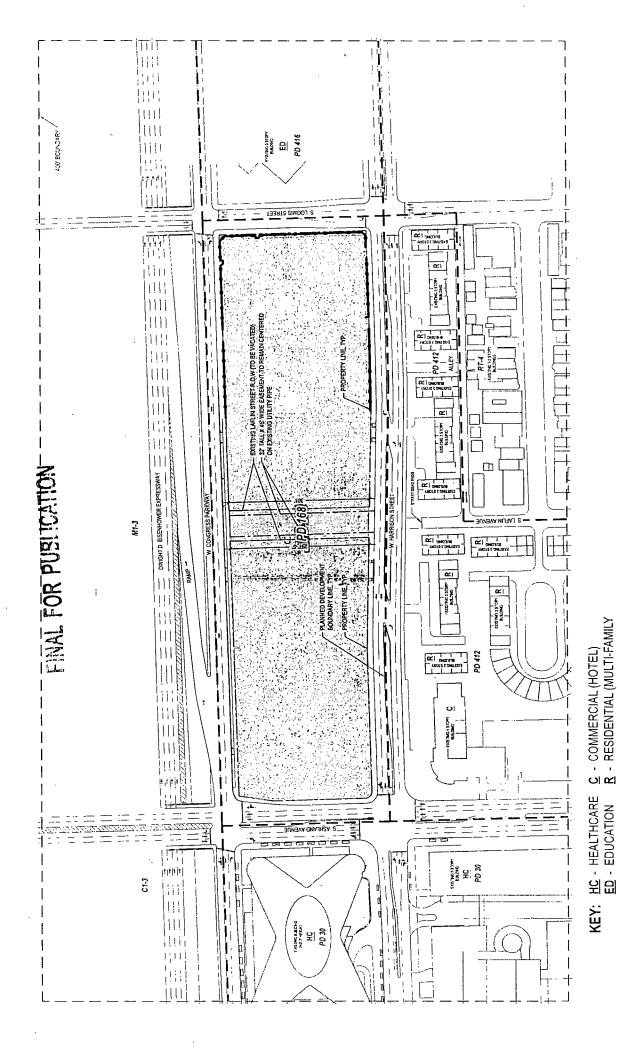
200.

— jg

FINAL FOR PUBLICATION



RIGHT-OF-WAY ADJUSTMENT MAP



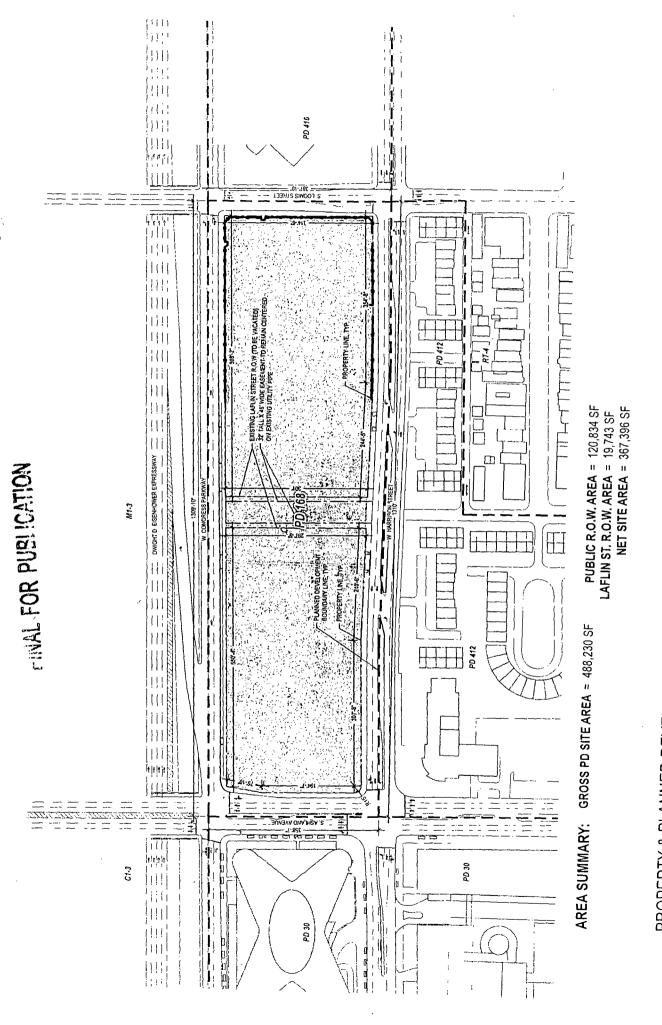
EXISTING LAND USE MAP

APPLICANT: RUSH UNIVERSITY MEDICAL CENTER
ADDRESS: 1401-1555 W. CONGRESS PARKWAY, 500-532 S. LOOMIS AVENUE, 1400-1554 W. HARRISON STREET, 501-531 S. ASHLAND AVENUE
DATE INTRODUCED: JUNE 27, 2018 PLAN COMMISSION: SEPTEMBER 13, 2018

400′

200,

— <u>5</u>



PROPERTY & PLANNED DEVELOPMENT BOUNDARY MAP

APPLICANT: RUSH UNIVERSITY MEDICAL CENTER ADDRESS: 1401-1555 W. CONGRESS PARKWAY, 500-532 S. LOOMIS AVENUE, 1400-1554 W. HARRISON STREET, 501-531 S. ASHLAND AVENUE DATE INTRODUCED: JUNE 27, 2018 PLAN COMMISSION: SEPTEMBER 13, 2018

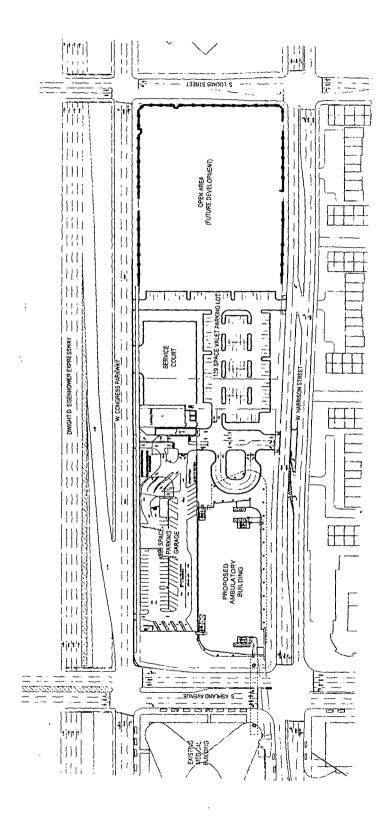
400.

- 500. - 1

100

. 50. 70.

-- 12

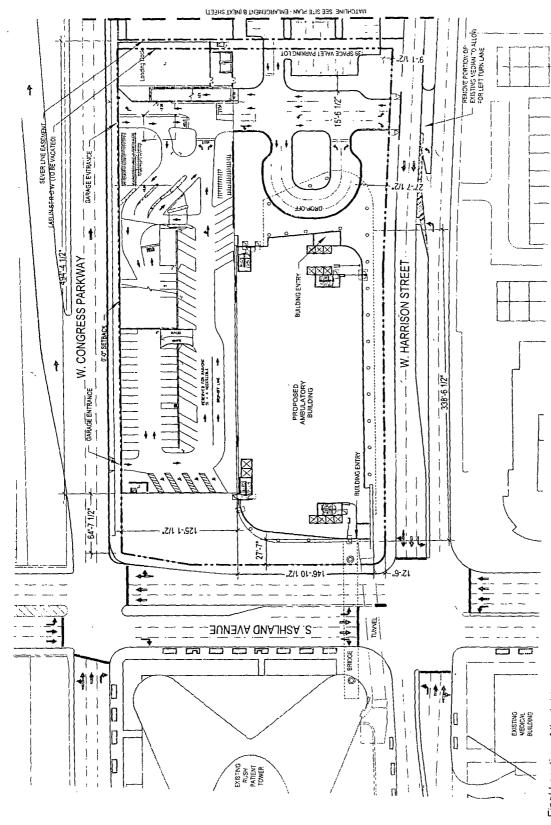


OVERALL SITE PLAN

—<u>°</u>

. 29.—

FINAL FOR PUBLICATION



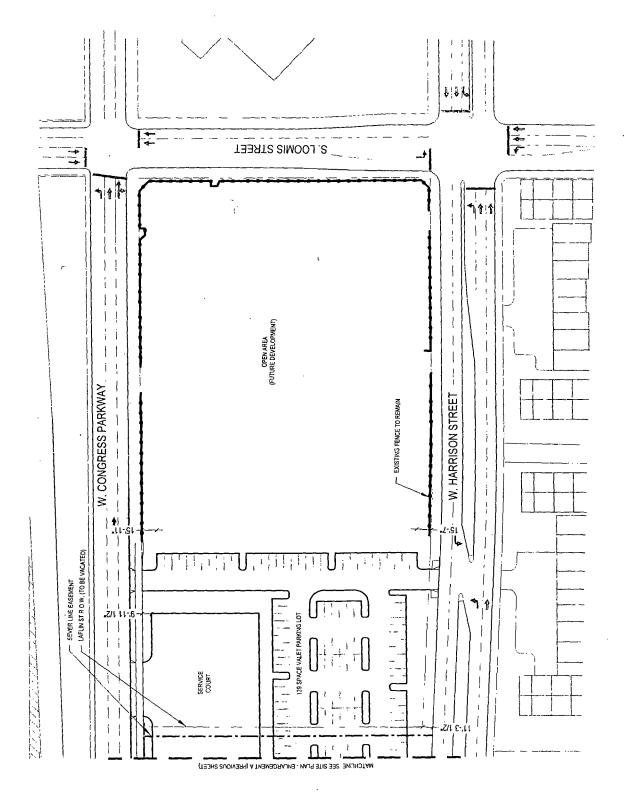
Final Location of the bridge and tunnel subject to the approval of the Chicago Department of Transportation and the Department of Planning and Development.

SITE PLAN - ENLARGEMENT A

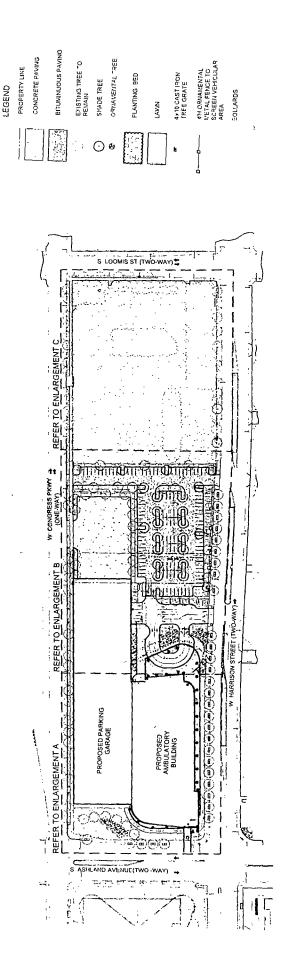
—§

-- 20

- ò



SITE PLAN - ENLARGEMENT B



OVERALL LANDSCAPE PLAN

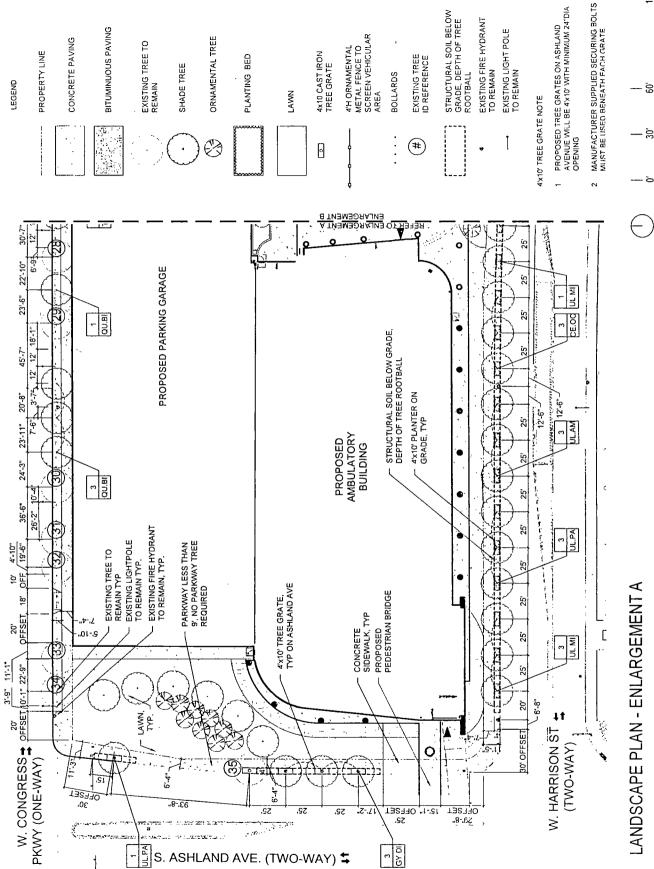
APPLICANT: RUSH UNIVERSITY MEDICAL CENTER ADDRESS: 1401-1555 W. CONGRESS PARKWAY; 500-532 S. LOOMIS AVENIUE; 1400-1554 W. HARRISON STREET; 501-531 S. ASHLAND AVENUE DATE INTRODUCED: JUNE 27, 2018 PLAN COMMISSION: SEPTEMBER 13, 2018

400.

- 200.

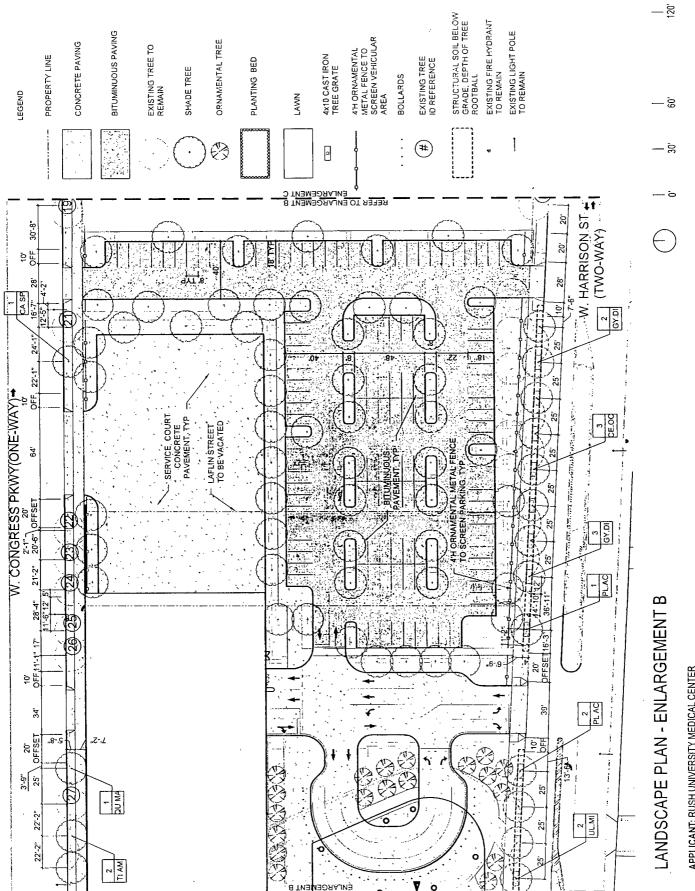
- 20

FINAL FOR PURI ICATION



LANDSCAPE PLAN - ENLARGEMENT A

150.



APPLICANT: RUSH UNIVERSITY MEDICAL CENTER ADDRESS: 1401-1555 W. CONGRESS PARKWAY; 500-532 S. LOOMIS AVENUE; 1400-1554 W. HARRISON STREET; 501-531 S. ASHLAND AVENUE DATE INTRODUCED: JUNE 27, 2018 PLAN COMMISSION: SEPTEMBER 13, 2018

APPLICANT: RUSH UNIVERSITY MEDICAL CENTER ADDRESS: 1401-1555 W. CONGRESS PARKWAY; 500-532 S. LOOMIS AVENUE; 1400-1554 W. HARRISON STREET; 501-531 S. ASHLAND AVENUE DATE INTRODUCED: JUNE 27, 2018 PLAN COMMISSION: SEPTEMBER 13, 2018

Has thorns Has thorns Has thorns

Good

Honeylocust Honeylocust Honeylocust

Gleditsia triacanthos

Gledits:a triacanthos

DBH (INCHES) | BOTANICAL NAME

TREE #

Gleditsia triacanthos Gleditsia triacanthos

Gleditsia triacanthos

12

Good

Fair

Good

Good Fан

American Linden

Honeylocust

Gleditsia friacanthos

Ginkgo biloba

Tilia americana

Ginkgo

Honeylocust

Honeylocust

Gleditsia triacanthos

Gleditsia triacanthos Gleditsia friacanthos

Honeylocust

Poog Good

Honeylocust Honeylocust

Gleditsia triacanthos

5

10

11 5

2 7 5 1 18

6

Gleditsia friacanthos

Gleditsia triacanthos Gleditsia triacanthos

Good

Good

Honeylocust Honeylocust Honeylocus! Honeylocust Honeylocust

Gleditsia triacanthos

9

Gleditsia triacanthos

Gleditsia friacanthos Gleditsia triacanthos

Honeylocust

Good Good Good Sood

Honeylocust

Good

Good

Honeylacust Honeylocust

Gleditsia triacanthos

0

52 23 25

Honeylocust

Gledits:a triacanthos Gleditsia friacanthos Gleditsia triacanthos Gleditsia triacanthos Gleditsia triacanthos Gleditsia triacanthos

2

19 20 5 Good Good

Honeylccust Honeylocust Heneylocust

Bood

Honeylocust

Gleditsia triacanthos

Good

Honeylocust

Quercus muhlenbergii Gleditsia triacanthos

Tilia americana

5

56

27

28 53 Good Good

Geod Far Fair

Kentucky Coffeetree Swamp White Oak Kentucky Coffeetree American Linden

> Gymnocladus dioicus Gymnocladus dioicus

Quercus bicolar

5

30 31 33

32 34

Tilia americana

Honeylocust

Gleditsia triacanthos

36

Hybrid Elm

Good Good

Far

American Linden

White Ash

Fraxinus americana

Pyrus calleryana Tilia americana

Ulmus X

40

38 జ

Callery Pear

Hybrid Elm

Poog Doog

American Linden Chinquapin Oak

REMARKS

CONDITION

COMMON NAME

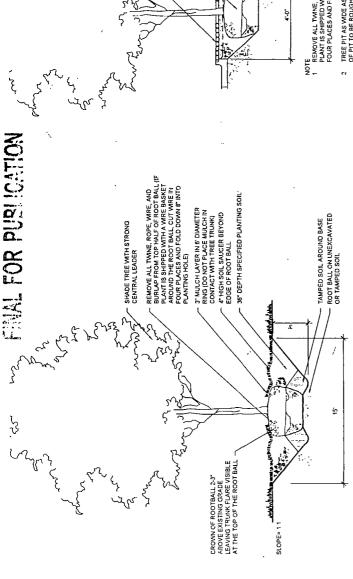
כככי						
SHADE TREES IN R O.W	EES IN	3 O.W				
AE FL	-	Aesculus flava	Yellow Buckeye	B&B	4	Single-stem
CE OC	9	Celtis occidentalis 'Chicagoland'	Hackberry	888		Single-stem
CA SP	-	Catalpa speciosa	Catalpa	B&B	.4 .4	Single-stem
GY 01	8	Gymnocladus dioicus 'Espresso'	Kentucky Coffeetree	B&B	.4	Single-stem
PLAC	3	Platanus acenioka 'Exclamation'	Exclamation Plane Tree	888	.	Single-stem
OU BI	4	Quercus bicolor	Swamp Oak	B&B	-4	Single-stem
QU MA	-	Quercus macrocarpa	Burr Oak	В&В	.4	Single-stem
T! AM	2	Tilia americana 'McKSentry'	Sentry Linden	B&B	4.	Single-stem
ULAM	~	Ulmus americana 'Princeton'	Princeton Elm	B&B	.4	Single-stem
E I	9	Ulmus minor 'New Horizon'	New Horizon Elm	888	4.	Single-stem
UL PA	4	Ulmus 'Patriot'	Patriot Elm	8&B	.4	Single-stem
SHADE TREES IN	EES IN F	PLANTED AREAS WITHIN PROPERTY				
AC FR		Acer x freemanii 'Marmo'	Marmo Maple	B&B	.4	Single-stem
QU BI		Quercus bicolor	Swamp Oak	В&В	. ₄	Single-stem
TA.DI		Taxodium distichum 'Shawnee Brave'	Shawnee Brave Baldcypress	B&B	-4	Single-stem
TI MO		Tilia mongolica 'Harvest Gold'	Harvest Gold Linden	B&B	. ₁ 4	Single-stem
UL NH		Ulmus 'New Horizon'	New Honzon Elm	B&B	, 4	Single-stem
ZE SE		Zelkova serrata 'Village Green'	Japanese Zelkova	888	4	Single-stem
ORNAMENTAL	TAL TREES	ES				
BE PO		Betula populifolia "Whitespire"	Whitespire Birch	B&B	H. 8	3-stem
CR.VI	_	Crataegus viridis 'Winter King'	Winter King Hawthorn	B&B	β. H	Multi-stem
MAPR		Malus 'Prainefire'	Prainefire Crabapple	848	H.	Multi-stem
SHRUBS						
A.R ME		Aronia melanocarpa 'Iroquois Beauty'	Black Chokeberry	bot	£	3.0.0
CO BC						
НҮ РА		Hydrangea paniculata 'SMHPLQF'	Little Quickfire Hydrangea	pod	£	3, o c.
JU CH		Juniperus chinensis 'Bakaurea'	Gold Star Juniper	pod	£	3. o.c.
RHAR	-\	Rhus aromatica 'Gro-Low'	Fragrant Sumac	pot	#3	3' o.c.
RI AL		Ribes alpinum 'Green Mound'	Alpine Currant	pot	£	3' o c.
RO CO		Rosa x 'Noala'	Coral Flower Carpet Rose	pot	# #3	3. o c.
SY ME		Syringa meyeri 'Palibin'	Palibin Lilac	pot	#3	4, o c
TA.CU		Taxus cuspidata 'Emerald Spreader'	Emerald Spreader Yew	pot	#5	3'0 C.
VICA	L	Viburnum carlesii 'Compactum'	Carlesii Viburnum	pot	#3	3,00.
ORNAMENTAL	TAL GR	GRASSES, PERENNIALS, AND GROUNDCOVER				
AL SB	_	Allum 'Summer Beauty'	Summer Beauty Allium	pot	#	15" p.c.
CA AC		Calamagroslis x acutiflora 'Karl Foerster'	Karl Foerster Feather Reed Grass	pot	<u>*</u>	18" o c
		9	Rozanne Geranium	jo	_ *	18"

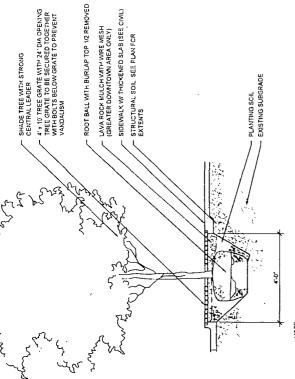
LANDSCAPE PLANT PALETTE

 $\overline{}$

EXISTING TREES TO REMAIN 2

PLANT PALETTE

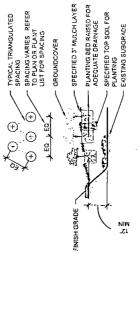




- REMOVE ALL TWINE, ROPE, WIRE, AVD BINLAP. FROM TOP HALF OF ROOT BALL (IF POLNT IS SINPED WITH WINE BASKET AROUND: THE ROOT BALL, CUT WIRE IN POLNT BLACES AND FOLD DOWN B' INTO PLANTING HOLE)
- TREE PIT AS WIDE AS POSSIBLE, GIVEN THE CONSTRAINED CONDITIONS (EDGES OF PIT TO BE ROUGHENED)

2 SHADE TREE PLANTING IN TREE GRATE DETAIL

SHADE TREE PLANTING DETAIL



4 PERENNIAL PLANTING DETAIL

LANDSCAPE DETAILS

EXISTING SUBGRADE/APPROVED ENGINEERING BARRIER

SPECIFIED TOP SOIL FOR PLANTING

CROWN OF ROOTBALL FLUSH WITH EXISTING GRADE ROOT BALL WITH BURLAP 1/2

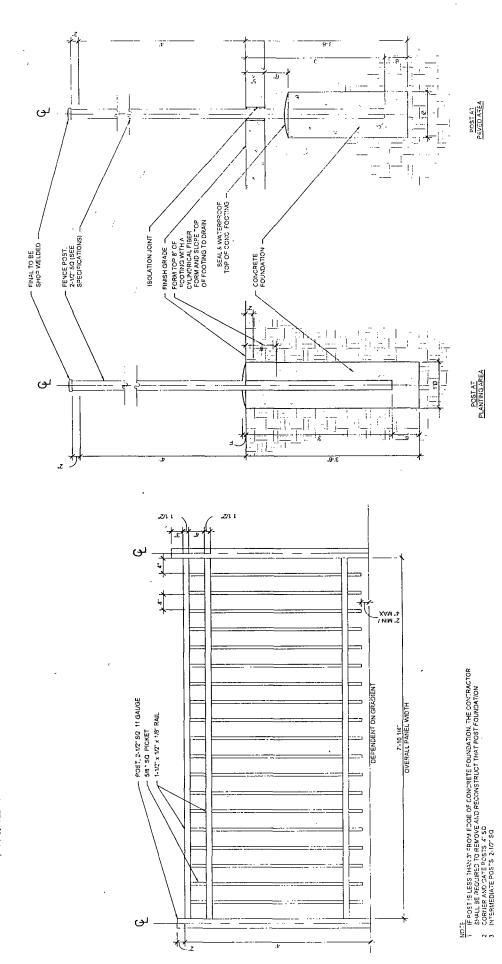
REMOVED SHRUB

3" HARDWOOD MULCH LAYER IN SAUCER SHAPE

FINISH GRADE

SHRUB PLANTING DETAIL

MOTE 1 ADJACENT MULCH IS TO BE 3" HARDWOOD MULCH



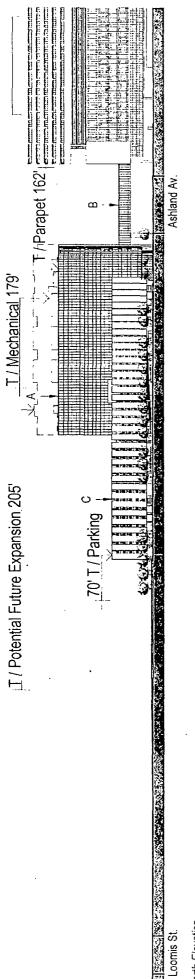
B. POST SECTION

ELEVATION

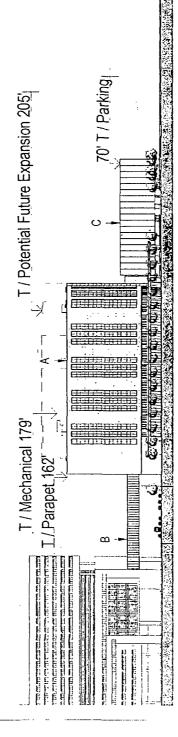
Ċ

FENCE DETAILS

FINE FOR PURI ICATION



North Elevation



Ashland Av.

Loomis St

South Elevation


A. New Ambulatory Building, B. Bridge Over Ashland Avenue, C. Parking Grarage

A-PD0 - NORTH AND SOUTH ELEVATIONS

320.

--- 160'

-- :8



1 Masonry, 2 Glazing, 3 Spandrel Panel, 4. Canopy, 5. Curtain Wall, 6. Metal Louver, 7. Concrete, 8. Bridge Over Ashland Avenue 9. Perforated Screen

A-PD1 - NORTH & SOUTH BUILDING ELEVATIONS

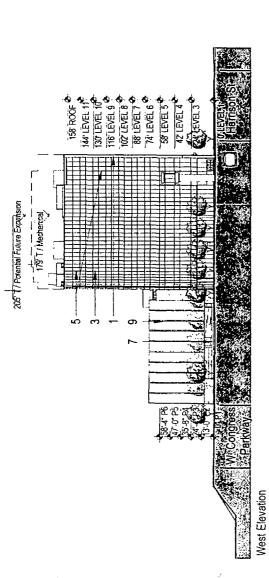
700. 700.

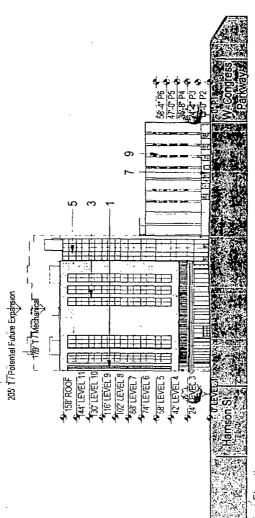
-- jo

--- 25

— <u>;</u>

- is





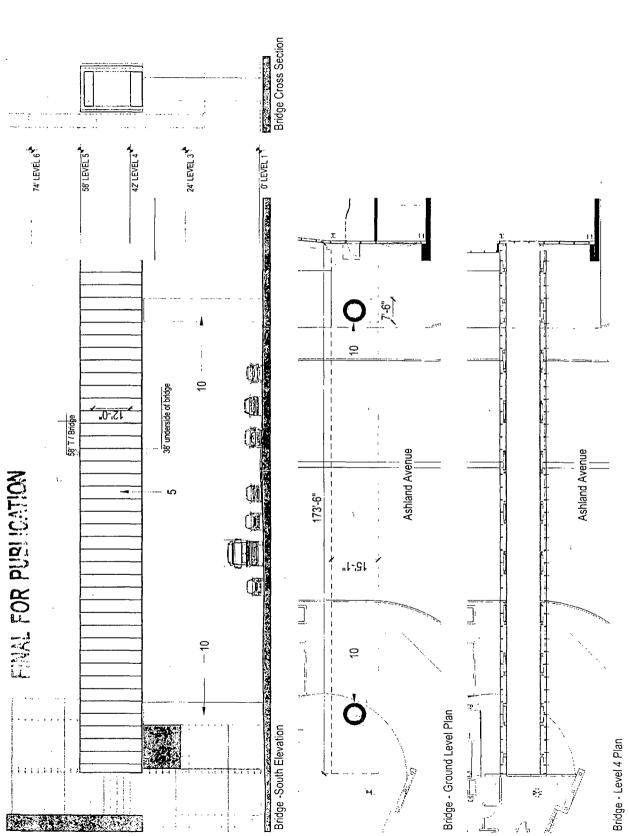
East Elevation

1. Masonry, 2. Glazing, 3. Spandrel Panel, 4. Canopy, 5. Curtain Wall, 6. Metal Louver, 7. Concrete, 8. Bridge Over Ashland Avenue, 9. Perforated Screen

A-PD2 - EAST & WEST BUILDING ELEVATIONS

- 2

- 5



1. Masonry, 2. Glazing, 3. Spandrel Panel, 4. Canopy, 5. Curtain Wall, 6. Metal Louver, 7. Concrete, 8. Bridge Over Ashland Avenue, 9. Perforated Screen, 10. Metal Panel

A-PD3 - BRIDGE



DEPARTMENT OF PLANNING AND DEVELOPMENT CITY OF CHICAGO

MEMORANDUM

To:

Alderman Daniel S. Solis

Chairman, Oity Council Committee on Zoning

From:

David4Reifman

Chicago Plan Commission

Date:

September 13, 2018

Re:

Planned Development No. 168, As Amended

1401-1555 West Congress Parkway; 500-532 S. Loomis Avenue; 1400-1554 W. Harrison Street;

501-531 S. Ashland Avenue,

On September 13, 2018, the Chicago Plan Commission recommended approval of a proposed amendment to Planned Development No. 168 submitted by Rush University Medical Center. A copy of the zoning application and proposal is attached. I would very much appreciate your assistance in having this introduced at the next possible City Council Committee on Zoning.

Also enclosed is a copy of the staff report to the Plan Commission, which includes the Department of Planning and Development, Bureau of Zoning recommendation and a copy of the resolution. If you have any questions in this regard, please do not hesitate to contact me at 744-9476.

Cc:

PD Master File (Original PD, copy of memo)

ANNA ROBLES