

City of Chicago



SO2018-646

Office of the City Clerk Document Tracking Sheet

Meeting Date:

1/17/2018

Sponsor(s):

Misc. Transmittal

Type:

Ordinance

Title:

Zoning Reclassification Map No. 5-H at 1653-1739 W

Webster Ave and 2075-2189 N Elston Ave - App No. 19506

Committee(s) Assignment: Committee on Zoning, Landmarks and Building Standards

19506 TAN. 17, 2018

ORDINANCE

į,

BE IT ORDAINED BY THE CITY COUNCIL OF THE CITY OF CHICAGO:

SECTION 1: That Title 17 of the Municipal Code of Chicago, the Chicago Zoning Ordinance, be amended by changing all M3-3, Heavy Industry District symbols and designations as shown on Map No. 5-H in the area bounded by

West Webster Avenue; Chicago & Northwestern Railroad right-ofway; and North Elston Avenue,

to the designation of C2-3 Motor Vehicle-Related Commercial District and a corresponding use district is hereby established in the area above described.

SECTION 2: 'That Title 17 of the Municipal Code of Chicago, the Chicago Zoning Ordinance, be amended by changing all the C2-3 Motor Vehicle-Related Commercial District symbols and indications as shown on Map No. 5-H in the area bounded by

West Webster Avenue; Chicago & Northwestern Railroad right-ofway; and North Elston Avenue,

to the designation of a Residential Business Planned Development, which is hereby established in the area above described, subject to such use and bulk regulations as are set forth in the Plan of Development herewith attached and made a part thereof and to no others.

SECTION 3: This Ordinance shall be in force and effect from and after its passage and due publication.

Applicant: Triangle Square LLC

Address: 1653-1739 W. Webster Ave., and 2075-2189 N. Elston Ave.

PLANNED DEVELOPMENT STATEMENTS

- 1. The area delineated herein as Residential Business Planned Development Number _____, (Planned Development) consists of approximately 182,024 square feet of property which is depicted on the attached Planned Development Boundary and Property Line Map (Property) and is owned or controlled by the Applicant, Triangle Square LLC.
- 2. The requirements, obligations and conditions contained within this Planned Development shall be binding upon the Applicant, its successors and assigns and, if different than the Applicant, the legal title holders and any ground lessors. All rights granted hereunder to the Applicant shall inure to the benefit of the Applicant's successors and assigns and, if different than the Applicant, the legal title holder and any ground lessors. Furthermore, pursuant to the requirements of Section 17-8-0400 of the Chicago Zoning Ordinance, the Property, at the time of application for amendments, modifications or changes (administrative, legislative or otherwise) to this Planned Development are made, shall be under single ownership or designated control. Single designated control is defined in Section 17-8-0400.
- 3. All applicable official reviews, approvals or permits are required to be obtained by the Applicant or its successors, assignees or grantees. Any dedication or vacation of streets or alleys or grants of easements or any adjustment of the right-of-way shall require a separate submittal to the Department of Transportation on behalf of the Applicant or its successors, assigns or grantees.

Any requests for grants of privilege, or any items encroaching on the public way, shall be in compliance with the Planned Development.

Ingress or egress shall be pursuant to the Planned Development and may be subject to the review and approval of the Departments of Planning and Development and Transportation. Closure of all or any public street or alley during demolition or construction shall be subject to the review and approval of the Department of Transportation.

Pursuant to a negotiated and executed Perimeter Restoration Agreement ("Agreement") by and between the Department of Transportation's Division of Infrastructure Management and the Applicant, the Applicant shall provide improvements and restoration of all public way adjacent to the property, which may include, but not be limited to, the following as shall be reviewed and determined by the Department of Transportation's Division of Infrastructure Management:

- Full width of streets
- Full width of alleys
- Curb and gutter
- Pavement markings
- Sidewalks

- ADA crosswalk ramps
- Parkway & landscaping

scope of work required.

The Perimeter Restoration Agreement must be executed prior to any Department of Transportation and Planned Development Part II review permitting. The Agreement shall reflect that all work must comply with current Rules and Regulations and must be designed and constructed in accordance with the Department of Transportation's Construction Standards for work in the Public Way and in compliance with the Municipal Code of Chicago Chapter 10-20. Design of said improvements should follow the Department of Transportation's Rules and Regulations for Construction in the Public Way as well as The Street and Site Plan Design Guidelines. Any variation in scope or design of public way improvements and restoration must be approved by the Department of Transportation. Per standard procedure if the timing of any other CDOT public way improvement conflicts with or overlaps the requirements of the Planned Development, the Perimeter Restoration Agreement may be amended to postpone construction, waive requirements, or renegotiate the

Prior to the issuance of the Certificate of Occupancy, the Applicant shall modify the traffic signal at Elston Avenue and Webster Avenue to provide actuated left turn arrows on the north and south approaches of Elston. Additionally, the existing traffic signal on Elston at the development's main access drive must be modified to provide vehicular and pedestrian signal indications on all four legs as well as actuated left turn arrows on both approaches of Elston Avenue.

The applicant shall coordinate with CDOT to jointly request that Union Pacific Railroad / Metra to repair or replace their deteriorating retaining wall along the east border of the Property.

All work proposed in the public way must be designed and constructed in accordance with the Department of Transportation Construction Standards for Work in the Public Way and in compliance with the Municipal Code of Chicago. Prior to the issuance of any Part II approval, the submitted plans must be approved by the Department of Transportation.

4. This Plan of Development consists of seventeen (17) Statements: a Bulk Regulations Table; an Existing Zoning Map; an Existing Land-Use Map; a Planned Development Boundary Map; Sub-Area Map; Site Plan; Landscape Plan; Landscape Details; Roof Plan; Typical Green Roof Detail; Southwest Elevation; East Elevation; North Elevation; Site Section; Apartments (Sub Area A) Exterior Façade Detail Section; and Condominiums (Sub Area C) Exterior Façade Detail Section prepared by The Lamar Johnson collaborative and dated September 13, 2018, submitted herein. Full-sized copies of the Site Plan, Landscape Plan and Building Elevations are on file with the Department of Planning and Development. In any instance where a provision of this Planned Development conflicts with the Chicago Building Code, the Building Code shall control. This Planned Development conforms to the intent and purpose of the Chicago Zoning Ordinance, and all requirements thereto, and satisfies the established criteria for approval as a Planned Development. In case of a conflict between the

terms of this Planned Development Ordinance and the Chicago Zoning Ordinance, this Planned Development shall control.

5. In each of the following Sub Areas, the following uses shall be permitted in this Planned Development (PD):

1

Sub-Area A: multi-unit (3+ units) residential, retail sales general, financial services, restaurants, general and limited, liquor sales as an accessory use, food and beverage retail sales with packaged goods and liquor sales as an accessory use, outdoor patio rooftop and accessory parking, of which 25% of the required residential parking (maximum 32 spaces) may be leased out on a daily, weekly or monthly basis to persons who are not residents, tenants, patrons, employees or guests of the principal uses, and accessory and related uses.

Sub-Area B: office, retail sales general, drive-through facility, financial services, restaurants, general and limited, liquor sales as an accessory use, food and beverage retail sales with packaged goods and liquor sales as an accessory use, outdoor patio rooftop, accessory parking, and accessory and related uses.

Sub-Area C: multi-unit (3+ units) residential, outdoor patio rooftop, accessory parking, of which 25% of the required residential parking (maximum 17 spaces) may be leased out on a daily, weekly or monthly basis to persons who are not residents, tenants, patrons, employees or guests of the principal uses, and accessory and related uses.

Sub-Area D: Setback required for potential future CDOT infrastructure improvements.

- 6. On-Premise signs and temporary signs, such as construction and marketing signs, shall be permitted within the Planned Development, subject to the review and approval of the Department of Planning and Development. Off-Premise signs are prohibited within the boundary of the Planned Development.
- 7. For purposes of height measurement, the definitions in the Chicago Zoning Ordinance shall apply. The height of any building shall also be subject to height limitations, if any, established by the Federal Aviation Administration.
- 8. The maximum permitted floor area ratio (FAR) for the Property shall be in accordance with the attached Bulk Regulations and Data Table. For the purpose of FAR calculations and measurements, the definitions in the Zoning Ordinance shall apply. The permitted FAR identified in the Bulk Regulations and Data Table has been determined using a net site area of 182,024 square feet and an overall base FAR of 3.00.
- 9. Upon review and determination, Part II Review, pursuant to Section 17-13-0610, a Part II Review Fee shall be assessed by the Department of Planning and Development. The fee, as determined by staff at the time, is final and binding on the Applicant and must be paid to the Department of Revenue prior to the issuance of any Part II approval.

Applicant. Address Introduced Plan Commission 46365152,1 TRIANGLE SQUARE LLC 1653-1739 W. Webster Ave , & 2075-2189 N. Elston Ave January 17, 2018 September 13, 2018

- 10. The Site and Landscape Plans shall be in substantial conformance with the Landscape Ordinance and any other corresponding regulations and guidelines, including Section 17-13-0800. Final landscape plan review and approval will be by the Department of Planning and Development. Any interim reviews associated with site plan review or Part II reviews, are conditional until final Part II approval.
- 11. The Applicant shall comply with Rules and Regulations for the Maintenance of Stockpiles promulgated by the Commissioners of the Departments of Streets and Sanitation, Fleet and Facility Management and Buildings, under Section 13-32-085, or any other provision of the Municipal Code of Chicago.
- 12. The terms and conditions of development under this Planned Development ordinance may be modified administratively, pursuant to Section 17-13-0611-A, by the Zoning Administrator upon the application for such a modification by the Applicant, its successors and assigns and, if different than the Applicant, the legal title holders and any ground lessors.
- 13. The Applicant acknowledges that it is in the public interest to design, construct and maintain the project in a manner which promotes, enables and maximizes universal access throughout the Property. Plans for all new buildings and improvements on the Property shall be reviewed and approved by the Mayor's Office for People with Disabilities to ensure compliance with all applicable laws and regulations related to access for persons with disabilities and to promote the highest standard of accessibility.
- 14. The Applicant acknowledges that it is in the public interest to design, construct, renovate and maintain all newly constructed buildings in a manner that provides healthier indoor environments, reduces operating costs and conserves energy and natural resources. The Applicant shall obtain the number of points necessary to meet the requirements of the Chicago Sustainable Development Policy, in effect at the time the Part II review process is initiated for each new improvement that is subject to the aforementioned Policy and must provide documentation verifying compliance.
- 15. The Applicant acknowledges that it is the policy of the City to maximize opportunities for Minority and Women-owned Business Enterprises ("M/WBEs") and city residents to compete for contracts and jobs on construction projects approved through the planned development process. To assist the city in promoting and tracking such M/WBE and city resident participation, an applicant for planned development approval shall provide information at three points in the city approval process. First, the applicant must submit to DPD, as part of its application for planned development approval, an M/WBE Participation Proposal. The M/WBE Participation Proposal must identify the applicant's goals for participation of certified M/WBE firms in the design, engineering and construction of the project, and of city residents in the construction work. The city encourages goals of 26% MBE and 6% WBE participation (measured against the total construction budget for the project or any phase thereof), and (ii) 50% city resident hiring (measured against the total construction work hours for the project or any phase thereof). The M/WBE Participation Proposal must include a description of the Applicant's proposed outreach plan designed to inform M/WBEs and city residents of job and contracting opportunities. Second, at the time

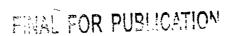
Applicant Address Introduced Plan Commission 46365152,1 TRIANGLE SQUARE LLC 1653-1739 W Webster Ave , & 2075-2189 N Elston Ave

January 17, 2018 September 13, 2018 of the Applicant's submission for Part II permit review for the project or any phase thereof, the Applicant must submit to DPD (a) updates (if any) to the Applicant's preliminary outreach plan, (b) a description of the Applicant's outreach efforts and evidence of such outreach, including, without limitation, copies of certified letters to M/WBE contractor associations and the ward office of the alderman in which the project is located and receipts thereof; (c) responses to the Applicant's outreach efforts, and (d) updates (if any) to the applicant's M/WBE and city resident participation goals. Third, prior to issuance of a Certificate of Occupancy for the project or any phase thereof, the Applicant must provide DPD with the actual level of M/WBE and city resident participation in the project or any phase thereof, and evidence of such participation. In addition to the forgoing, DPD may request such additional information as the department determines may be necessary or useful in evaluating the extent to which M/WBEs and city residents are informed of and utilized in planned development projects. All such information will be provided in a form acceptable to the Zoning Administrator. DPD will report the data it collects regarding projected and actual employment of M/WBEs and city residents in planned development projects twice yearly to the Chicago Plan Commission and annually to the Chicago City Council and the Mayor.

16. The Applicant acknowledges and agrees that the rezoning of the Property from M3-3 to C2-3, and then to this Planned Development (PD), triggers the requirements of Section 245-115 of the Municipal Code of Chicago (Affordable Requirements Ordinance or ARO). Any developer of a residential housing project within the meaning of the ARO must: (i) set aside 10% of the housing units in the residential housing project (the Required Units)as affordable units, or with the Commissioner of the Department of Planning and Development's (DPD) approval, provide the Required Units in an approved off-site location; (ii) pay a fee in lieu of the development of the Required Units; or, (iii) any combination of (i) and (ii); provided, however, that residential housing projects with 20 or more units must provide at least 25% of the Required Units on-site or off-site. If the developer elects to provide affordable units offsite, the off-site affordable units must be located within a two-mile radius from the residential housing project and in the same or a different higher income area or downtown district. The Property is located in a higher income area, within the meaning of the ARO, and the project has a total of 366 units. As a result, the Applicant's affordable housing obligation is 37 affordable units (10% of 366 rounded up), 9 of which are Required Units (25% of 37, rounded down). Applicant has agreed to satisfy its affordable housing obligation by providing 9 affordable units in the rental building to be constructed in the PD and making a cash payment to the Affordable Housing Opportunity Fund in the amount of \$128,469 per unit (Cash Payment) for the remaining 28 affordable units, as set forth in the Affordable Housing Profile Form attached hereto as Exhibit A. The Applicant agrees that the affordable rental units must be affordable to households earning no more than 60% of the Chicago Primary Metropolitan Statistical Area Median Income (AMI), as updated annually by the City of Chicago. If the Applicant subsequently reduces (or increases) the number of housing units in the PD, the Applicant shall update and resubmit the Affordable Housing Profile Form to DPD for review and approval; DPD may adjust the number of required Affordable Units without amending the PD. Prior to the issuance of any building permits for any residential building in the PD, including, without limitation, excavation or foundation permits, the Applicant must make the required Cash Payment and/or execute and record an affordable housing agreement in accordance with Section 2-45-115(L). The terms of the

Applicant Address Introduced Plan Commission 46365152,1

TRIANGLE SOUARE LLC 1653-1739 W Webster Ave, & 2075-2189 N Elston Ave January 17, 2018 September 13, 2018



1

affordable housing agreement and any amendments thereto are incorporated herein by this reference. The Applicant acknowledges and agrees that the affordable housing agreement will be recorded against the PD, or the applicable portion thereof, and will constitute a lien against such property. The Commissioner of DPD may enforce remedies for any breach of this Statement 16, including any breach of any affordable housing agreement, and enter into settlement agreements with respect to any such breach, subject to the approval of the Corporation Counsel, without amending the PD.

17. This Planned Development shall be governed by Section 17-13-0612. Should this Planned Development ordinance lapse, the Commissioner of the Department of Planning and Development shall initiate a Zoning Map Amendment to rezone the property to the C2-3 Motor Vehicle-Related Commercial District.

77. 112.

Residential Business Planned Development Bulk Regulations and Data Table

182,024 square feet (4.18 acres) Net Site Area: 236,088 square feet (5.41 acres) Gross Site Area:

54,064 Area in Right-of-Way Maximum FAR: 3.00

Maximum FAR Buildable Area [1]: 546,072 square feet

Net Site Areas by Sub Area:

Sub Area A 120,812 sf Sub Area B 19,467 sf Sub Area C 33,401 sf Sub Area D 8,344 sf

FAR Building Areas by Sub Area:

Sub Area A 380,500 sf Sub Area B 24,000 sf Sub Area C 141,572 sf Sub Area D 0 sf

FAR by Sub Area [1]:

3.14952157 Sub Area A Sub Area B 1.2328556 Sub Area C 4.23855573 Sub Area D 0.00

Maximum Height by Sub Area:

Sub Area A 95 feet Sub Area B 40 feet 98 feet Sub Area C Sub Area D 0

Maximum Number of Residential Units:

Sub Area A 300 Sub Area B 0 Sub Area C 66 Sub Area D 0

Applicant

TRIANGLE SQUARE LLC

Address

1653-1739 W. Webster Ave, & 2075-2189 N. Elston Ave

Introduced Plan Commission January 17, 2018

September 13, 2018

TMAL FOR PUBLICATION

3

Maximum Accessory Parking Spaces:	338 car spaces
Sub Area A	260
Sub Area B	11
Sub Area C	67
Sub Area D	0
Minimum Bike Parking Spaces:	226 bike spaces
Sub Area A	159
Sub Area B	. 0
Sub Area C	67
Sub Area D	0
Minimum Off-Street Loading Spaces:	5
, Sub Area A	4
Sub Area B	0
Sub Area C	1
Sub Area D	, ; о
Minimum Setbacks:	
Sub Area A	Per Plans
Sub Area B	Per Plans
Sub Area C	Per Plans
Sub Area D	Per Plans

[1] The Maximum FAR Buildable Area as allocated to the Sub-Areas herein may be transferred and shifted among said sub-areas pursuant to a Section 17-13-0611 Minor Change Request

Applicant

TRIANGLE SQUARE LLC

Address

1653-1739 W Webster Ave , & 2075-2189 N Elston Ave

Introduced


January 17, 2018

Plan Commission

September 13, 2018

 C_{i}

MAL FOR PUBLICATION



9 belgravia group

January 17, 2018 September 13, 2018

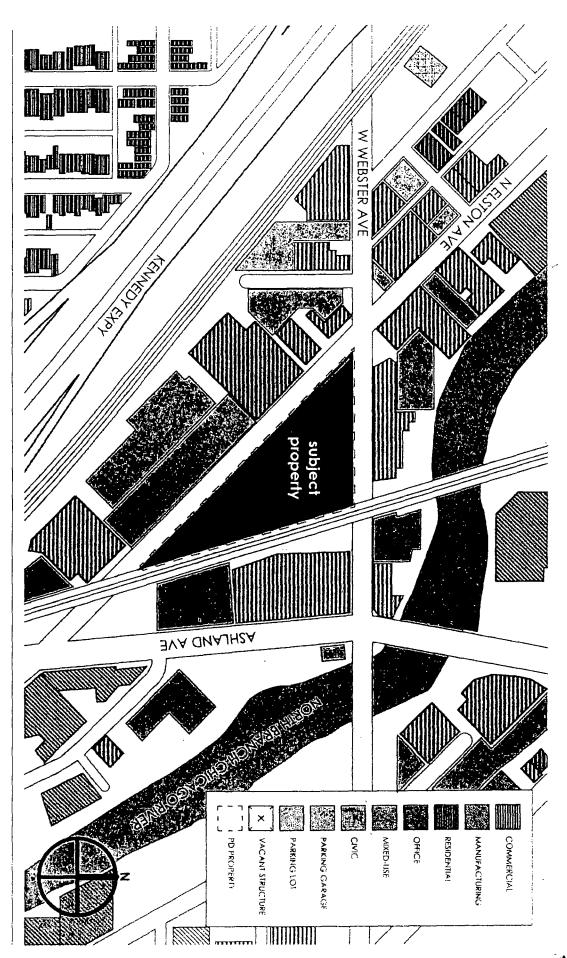




EXISTING LAND USE MAP

FINAL FOR PUBLICATION

, Freeze



Applicant: Address:

Triangle Square LLC 1653-1739 W. Webster & 2075-2189 N. Elston January 17, 2018 September 13, 2018


Introduced: CPC Date:



PD BOUNDARY

FINAL FOR PUBLICATION

(A)



Applicant:
Address:
Introduced.
CPC Date: Triangle Square LLC 1653-1739 W. Webster & 2075-2189 N. Elston January 17, 2018 September 13, 2018



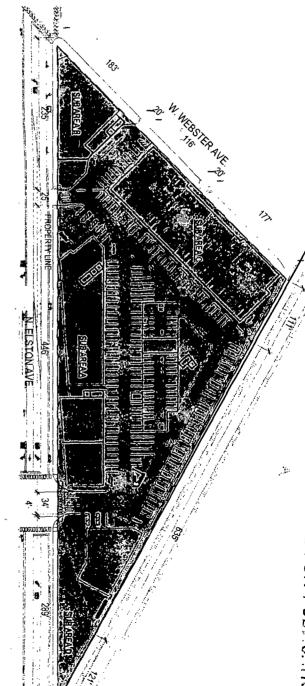
9 belgravia group

The Lamar Johnson Collaborative

SUB AREA DIAGRAM



 $\mathbf{f}_{i} = \mathbf{f}_{i}$



	6-story residential building Sub-Area D setback required for above a 1-story structured potential proposed parking garage infrastructure improvements		6-story residential building 1-story business above a 1- above 1-story retail base story retail base and structured parking	6-story residential building above 1-story retail base and structured parking	Typology
	<u>-</u>	98-0	40-0	95-0	Height
142 spaces			11,9	131 spaces	Parking - Retail
196 spaces	0	67 spaces		129 spaces	Parking - Residential
	0	0	12,000 st	0	Business
	0	0	12,000 st	29,000 sf	Retail
	0	66 units / 141,572 sf	0	300 units / 348,500 sf	Residential
546,072 sf					Built Area (Proposed)
546,072 sf					Built Area (Allowed)
3.00					FAR
182,024 sf	8,344 sf	33,401 sf	19,467 sf	120,812	Lot Area (sf)
10 ml 48 34 3	නතයුර්ල 🔭	👣 🥦 Sub Area Caje,	្សាស្វ្រសាល	Stochood	Property (

b belgravia group Applicant: Triangle Square LLC
Address: 1653-1739 W. Webster & 2075-2189 N. Elston
Introduced: January 17, 2018
CPC Date: September 13, 2018



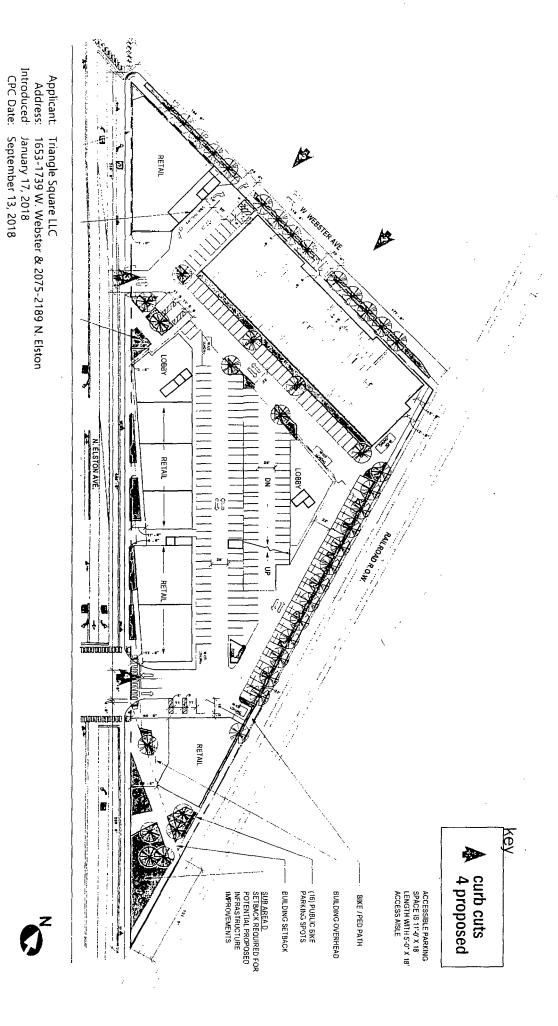


SITE PLAN

HAL FOR PUBLICATION

448 E

2







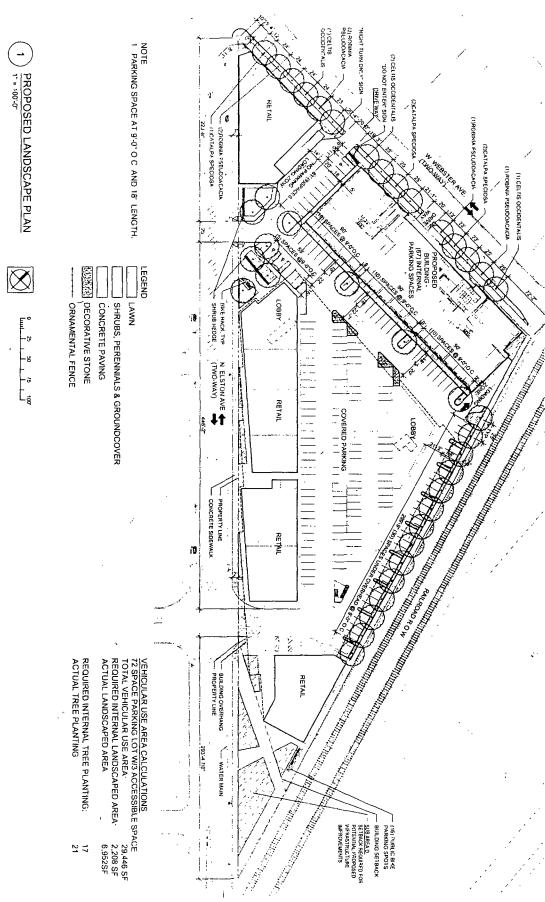
LANDSCAPE PLAN

FINAL FOR PUBLICATION

) ų

N. S. Williams of Principle of the Princ

T. 12



Applicant:

Address: Triangle Square LLC 1653-1739 W. Webster & 2075-2189 N. Elston January 17, 2018

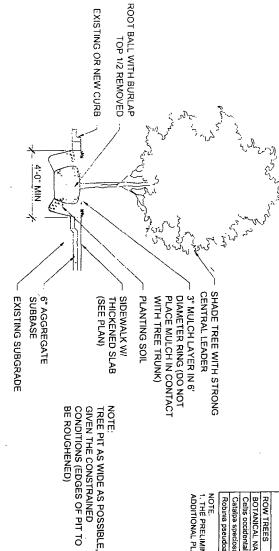
Introduced:

CPC Date: September 13, 2018





LANDSCAPE DETAIL

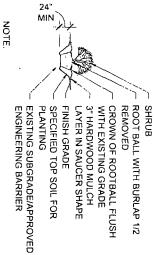


Robinia pseudoacacia 'Chicago Blues Celtis occidentalis ' Chicagoland BOTANICAL NAME **ROW TREES** PRELIMINARY PLANT PALETTE Chicago Blues Black Locust Chicago Hackberry 25' cal. 2.5" cal. 2 5" cal SIZE ROOT 888 888 888 matching heads matching heads matching heads REMARKS

FINAL FOR PUBLICATION

1. THE PRELIMINARY PLANT LIST MAY BE REVISED AS THE PROJECT DEVELOPS. NOT ALL PLANTS MAY BE USED AND ADDITIONAL PLANTS MAY BE ADDED AS THE DESIGN DEVELOPS

SHADE TREE IN PARKWAY SECTION NOT TO SCALE



ADJACENT MULCH IS TO BE 3" HARDWOOD MULCH

FINISH GRADE 12" MIN ***** EQ.EQ PLANTING BED RAISED FOR GROUNDCOVER SPECIFIED 3" MULCH LAYER LIST FOR SPACING SPACING VARIES. REFER TO PLAN OR PLANT SPACING PLANTING EXISTING SUBGRADE SPECIFIED TOP SOIL FOR ADEQUATE DRAINAGE TYPICAL TRIANGULATED

ယ PERENNIAL PLANTING SECTION

NOT TO SCALE

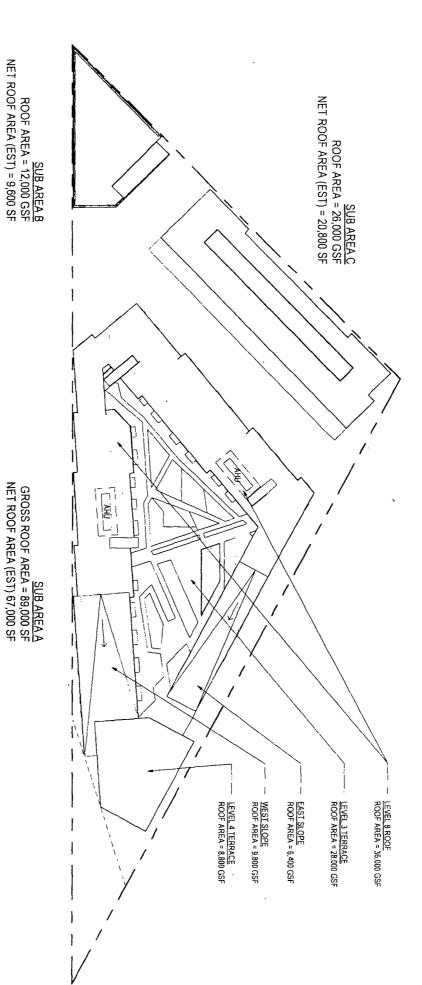
SHRUB PLANTING SECTION NOT TO SCALE

Applicant: Address: 1653-1739 W. Webster & 2075-2189 N. Elston Triangle Square LLC

Introduced: CPC Date: September 13, 2018 January 17, 2018

ROOF PLAN

FINAL FOR PUBLICATION



b belgravia group

Introduced: CPC Date:

Triangle Square LLC 1653-1739 W. Webster & 2075-2189 N. Elston January 17, 2018 September 13, 2018

Applicant: Address:

The Lamar Johnson Collaborative

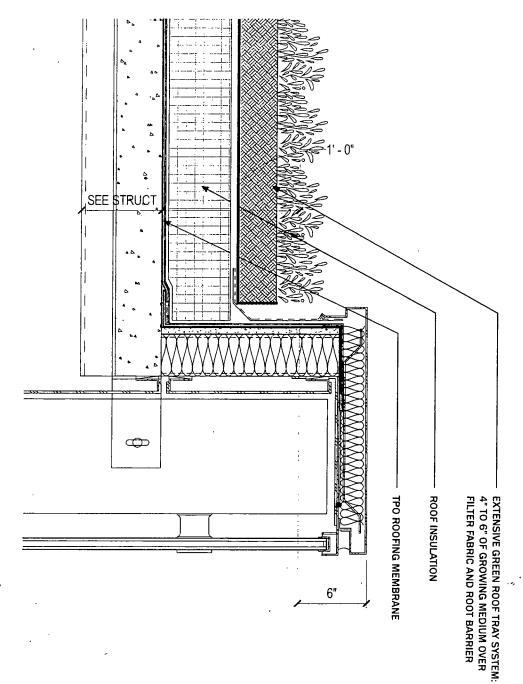


TYPICAL GREEN ROOF DETAIL

WAL FOR PUBLICATION

!! **3**71

486 ·



LEVEL 7

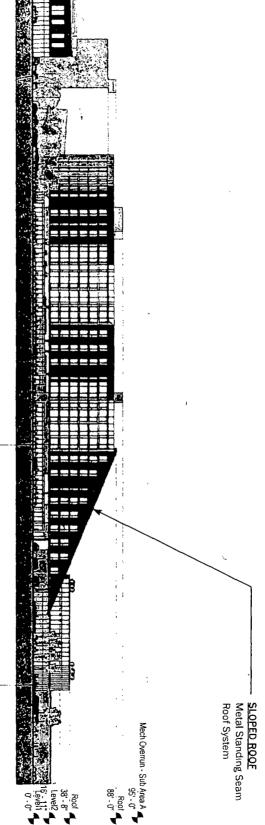
Applicant: Triangle Square LLC
Address 1653-1739 W. Webster & 2075-2189 N. Elston
Introduced: January 17, 2018
CPC Date: September 13, 2018

SOUTHWEST ELEVATION

FINAL FOR PUBLICATION

N.

14 B



1-STORY BUSINESS ABOVE 1-STORY RETAIL Floor 1 (retail): Aluminum and glass storefront

system with brick base Floor 2 (business). Aluminum and glass window system with light and dark toned rainscreen system of metal panel and fiber cement

7-STORY RESIDENTIAL WITH PARKING

Aluminum and glass window system with face brick and metal panel cladding

6-STORY RESIDENTIAL ABOYE 1-STORY RETAIL WITH PARKING

Floor 1 (retail): Aluminum and glass storefront system with brick base

Floors 2-7 (residential): Aluminum and glass window system with light and dark toned rainscreen system of metal panel and fiber cement

Applicant. Triangle Square LLC

Address: 1653-1739 W. Webster & 2075-2189 N. Elston

Introduced: January 17, 2018

CPC Date: September 13, 2018

9 belgravia group

1-STORY RESIDENTIAL ABOVE 1-STORY RETAIL Floor 1 (retail): Aluminum and glass storefront system with brick base




EAST ELEVATION

FINAL FOR PUBLICATION

40

d.\$

f., ,



1-STORY RESIDENTIAL ABOVE 1-STORY RETAIL Floor 1 (retail): Aluminum and glass storefront

system with brick base

6-STORY RESIDENTIAL ABOVE 1-STORY RETAIL WITH PARKING

Floor 1 (retail): Aluminum and glass storefront system with brick base ^{\cdot}

Aluminum and glass window system

7-STORY RESIDENTIAL WITH PARKING

with face brick and metal panel

cladding

Floors 2-7 (residential): Aluminum and glass window system with light and dark toned rainscreen system of metal panel and fiber cement

Applicant. Triangle Square LLC
Address: 1653-1739 W. Webster & 2075-2189 N. Elston
Introduced: January 17, 2018
CPC Date: September 13, 2018

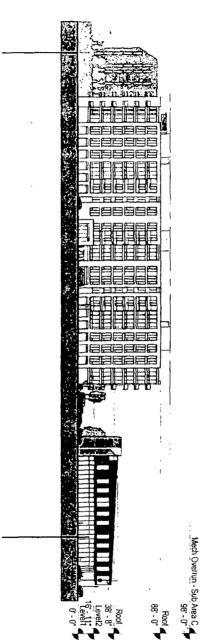




NORTH ELEVATION

FINAL FOR PUBLICATION





6-STORY RESIDENTIAL ABOVE 1-STORY RETAIL WITH PARKING

Floor 1 (retail): Aluminum and glass storefront system with brick base

Floors 2-7 (residential): Aluminum and glass cement rainscreen system of metal panel and fiber window system with light and dark toned

7-STORY RESIDENTIAL WITH PARKING

cladding with face brick and metal panel Aluminum and glass window system

Floor 1 (retail): Aluminum and glass storefront 1-STORY BUSINESS ABOVE 1-STORY RETAIL

system of metal panel and fiber cement system with light and dark toned rainscreen Floor 2 (business): Aluminum and glass window system with brick base

9 belgravia group

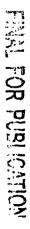
Introduced: January 17, 2018 CPC Date: September 13, 2018

Applicant: Triangle Square LLC
Address: 1653-1739 W. Webster & 2075-2189 N. Elston

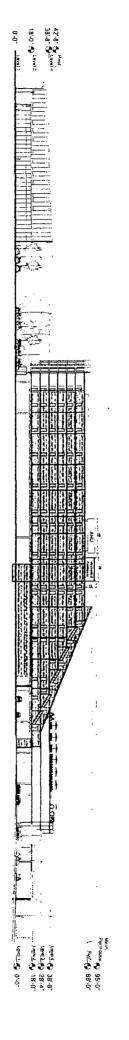




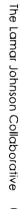
SITE SECTION



· 4.




Applicant: Triangle Square LLC
Address: 1653-1739 W. Webster & 2075-2189 N. Elston
Introduced: January 17, 2018
CPC Date: September 13, 2018



EXTERIOR FACADE DETAIL SECTION





glass window system with light toned Floors 2-7 (residential): Aluminum and fiber cement rainscreen system of metal panel and

, h

45.2

FINAL FOR PUBLICATION

41

Floors 2-7 (residential): Textured contrasting color composite panel rainscreen system in

glass window system with dark toned Floors 2-7 (residential): Aluminum and fiber cement rainscreen system of metal panel and

Floor 1 (retail): Aluminum and glass storefront system with brick base

9 belgravia group

Introduced: CPC Date:

September 13, 2018

January 17, 2018


The Lamar Johnson Collaborative



CONDOMINIUMS (SUB AREA C)

FINAL FOR PUBLICATION

EXTERIOR FACADE DETAIL SECTION



Applicant: Address

Triangle Square LLC 1653-1739 W. Webster & 2075-2189 N. Elston

Introduced: CPC Date. January 17, 2018 September 13, 2018





FOR PUBLICATION

2015 ARO Affordable Housing Profile Form (AHP)

Submit this form for projects that are subject to the 2015 ARO (all projects submitted to City Councillafter October (3, 2015). More information is online at www.cityofchicago.org/ARO

This completed form should be ret (DPD), 121 N. LaSalle Street Chic			
DEVELOPMENT INFORMATION Development Name: Triangle S Development Address: 1653-17 Zoning Application Number, if applif you are working with a Planner	quare /39 W. Webster/2075-21 plicable:	Ward: 32	· · · · · · · · · · · · · · · · · · ·
Type of City Involvement check all that apply	City Land Financial Assistance Zoning increase		elopment (PD) ed Location (TSL) project
REQUIRED ATTACHMENTS: th	e AHP will not be reviewed until	all required docs are received	
ARO Web Form comple	etéd and attached - or subr	mitted online on August 3	0, 2018
ARO "Affordable Unit D	etails and Square Footage	" worksheet completed and	attached (Excel)
If ARO units proposed,	Dimensioned Floor Plans v	vith affordable units highligl	nted are attached (pdf)
If ARO units proposed a	are off-site, required attach	ments are included (see ne	xt page)
☐ If ARO units are CHA/A	uthorized Agency units, sig	ned acceptance letter is at	tached (<i>pdf</i>)
DEVELOPER INFORMATION Developer Name Triangle Squa Developer Contact c/o Belgravia Developer Address 1101 W. Mod Email jon@belgraviagroup.cor Attorney Name Jack George, A	Group, Jon McCulloch nroe Street, Suite 200 n kerman, LLP	Developer Phone 312-8	51-2777 70-8022
TIMING Estimated date marketing will beg Estimated date of building permit* Estimated date ARO units will be of the in-lieu fee and recorded covenant and the in-lieu fee and	November, 2018 in Summer, 2019 complete Spring, 2021 re required prior to the issuance	* PRELIMINA Unit mix oka Floor plans/U, of any building permits, including	RY APPROVAC LYED PENDING MIT details Stread sheet
PROPOSED UNITS MEET REQU	•	ed by Developer & ARO Pro	·
Developer Project Manager	Date		,



ARO Web Form

7

Applicant Contact Information

Name: Triangle Square LLC

Email: david@belgraviagroup.com

Development Information

Are you rezoning to downtown?: No

Is your project subject to the ARO Pilots?: 2015 ARO REQUIREMENTS APPLY

Address

Submitted Date: 08/29/2018

Number From :1653

Number To: 1739 Direction: W

Street Number:Webster Avenue

Postal Code: 60614

Development Name

Triangle Square

Information

Ward:32

ARO Zone: Higher Income

Details

ARO trigger :Zoning change

Total units: 366

Development type: Rent

TSL Project: TSL-or FAR doesn't exceed 3.5.

Submitted date: 08/29/2018

Requirements

Affordable units:37 *On-site aff. Units: 9

How do you intend to meet your required obiligation

On-Site: 9 Off-Site: 0

On-Site to CHA or Authorized agency: 0 Off-Site to CHA or Authorized agency: 0

Total Units: 9 In-Lieu Fee Owed: 3,597,132



DEPARTMENT OF PLANNING AND DEVELOPMENT CITY OF CHICAGO

MEMORANDUM

To:

Alderman Daniel S. Solis

Chairman City Council Committee on Zoning

From:

David Reifman

Commissioner

Department of Planning and Development

Date: September 13, 2018

Re: Proposed Planned Development & Map Amendment within the North Branch Industrial

Corridor (1653-1739 W. Webster Ave. & 2075-2189 N. Elston Ave.)

On September 13, 2018, the Chicago Plan Commission recommended approval of a proposed Planned Development submitted by the Applicant, Triangle Square, LLC. The project involves the construction of a 95' tall building with ground floor commercial space, 300 dwelling units and 260 accessory, vehicular parking spaces; a 40'-tall commercial building with 11 accessory, vehicular parking spaces; and a 98'-tall building with 66 dwelling units and 67 accessory, vehicular parking spaces. A copy of the proposed ordinance, planned development statements, bulk table and exhibits are attached. I would very much appreciate your assistance in having this introduced at the next possible City Council Committee on Zoning.

Also enclosed is a copy of the staff report to the Plan Commission which includes the Department of Planning and Development, Bureau of Zoning and Land Use recommendation and a copy of the resolution. If you have any questions in this regard, please do not hesitate to contact me at 744-0756.

Cc: PD Master File (Original PD, copy of memo)

TO: Clerk