

City of Chicago



SO2017-5525

Office of the City Clerk

Document Tracking Sheet

Meeting Date:

Sponsor(s):

Type:

Title:

Committee(s) Assignment:

7/26/2017

Misc. Transmittal

Ordinance

Zoning Reclassification Map No. 11-H at 4545 N

Ravenswood Ave - App No. 19332T1

Committee on Zoning, Landmarks and Building Standards

SUBSTITUTE ORDINANCE-19332T1

BE IT ORDAINED BY THE CITY COUNCIL OF THE CITY OF CHICAGO:

SECTION 1. Title 17 of the Municipal Code of Chicago, the Chicago Zoning Ordinance, is hereby amended by changing all the M1-2 Limited Manufacturing/Business Park

District symbols and indications as shown on Map No. 11-H in the area bounded by

a line 92 feet south of and parallel to West Wilson Avenue; the alley next east of and parallel to North Ravenswood Avenue; a line 142 feet south of and parallel to West Wilson Avenue; and North Ravenswood Avenue,

to those of a C3-3 Commercial, Manufacturing and Employment District and a corresponding uses district is hereby established in the area above described.

SECTION 2. This ordinance shall be in force and effect from and after its passage and due publication.

Common address of property:

4545 North Ravenswood Avenue

17-13-0303-C (1) Narrative Zoning Analysis – Substitute Ordinance and Narrative 4545 North Ravenswood Avenue, Chicago, Illinois

Proposed Zoning: C3-3 Commercial, Manufacturing and Employment District

Lot Area: 8,190 square feet

Proposed Land Use:

The Applicant is seeking a zoning change in order to permit the location and establishment of an outdoor patio/deck, on the roof of the existing four-story commercial and office building, at the site. The proposed rooftop patio/deck will be for the exclusive use and enjoyment of the commercial and/or office tenants of the building (including, without limitation, a potential brewery/taproom/restaurant). The existing building contains approximately 3,796 square feet of commercial/retail space – at grade level, and three floors of office space – above. There is also an existing rooftop penthouse above the 4th Floor. There is no off-street vehicular parking, available at the site, but there is one (1) loading berth, located within the interior of the 1st Floor. The existing building is masonry in construction and measures 77 feet-0 inches in height.

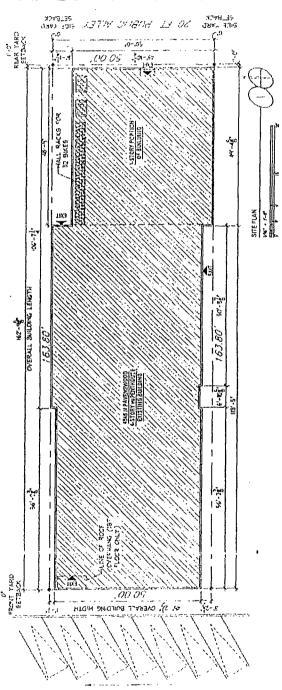
- (A) The Project's Floor Area Ratio: 24,331 square feet (2.97 FAR)
- (B) The Project's Density (Lot Area Per Dwelling Unit):
 No dwelling units proposed
- (C) The amount of off-street parking: 0 vehicle parking spaces; 1 loading berth
- (D) Setbacks:
- a. Front Setback: 0 feet-0 inches
- b. Rear Setback: 0 feet-0 inches (at grade level)
 47 feet-9 inches (above the 1st Floor)
- c. Side Setbacks:

North: 0 feet-0 inches South: 0 feet-0 inches

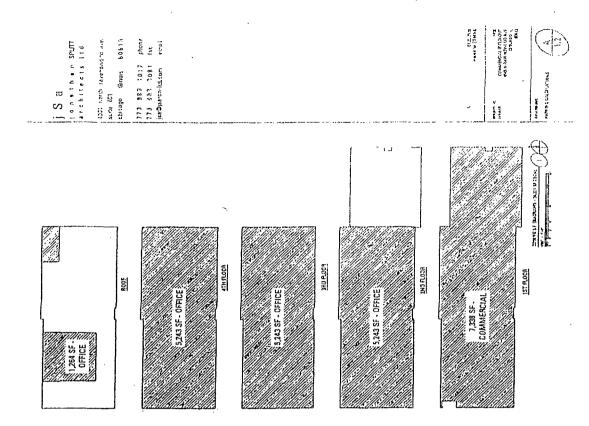
(E) Building Height: 77 feet-0 inches

FINAL FOR FUBLICATION

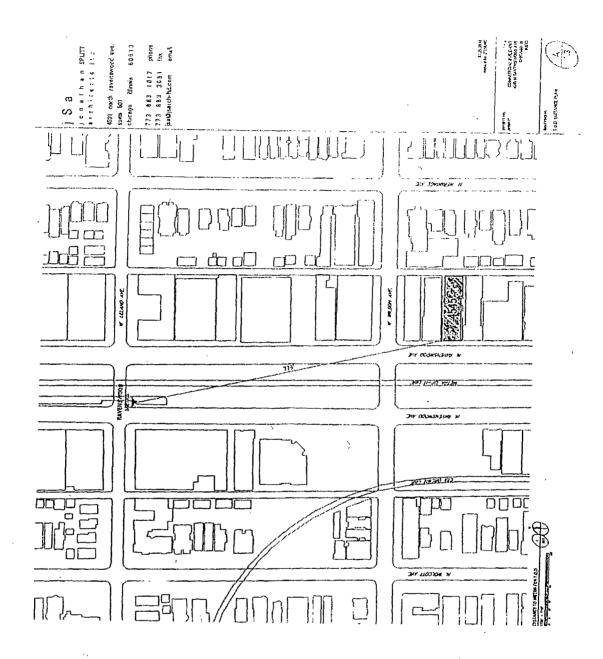
an SPITT 15 114.	10	arthor file and before a file file and before and before and the file file file file file file file fil	CANAL PARK	רואו) או במאינים שמונהאיוני או ממאינים אמונהאיוני או ממאינים או איינים או מאינים או מאינים או מאינים או מאינים	
S a land the contract of the c	hicago Illino	772 883 10	. ,	2 1 1 1 1 1 1	Senterbles 1918 Park



(AWE BNO) BNY GOGMSNBAVY N



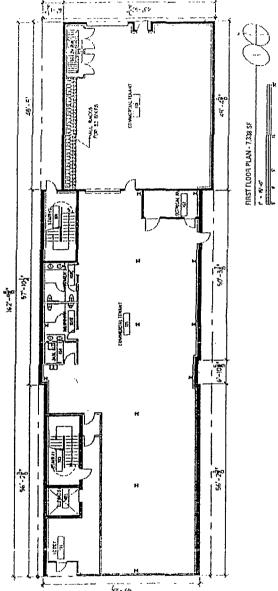
FINAL FOR PUBLICATION



FINAL FOR PUBLICATION

	SPLUT.	restructions and	506'3 Phane	fx Imal
en Co	en ithen rchitects	12.93 13.03	go Ulinois 533 1017	773 883 3081 34Cpsarch@deom
		Sign .	7 / 3 S	2 6

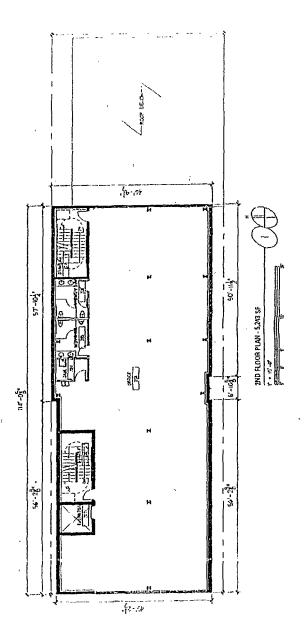




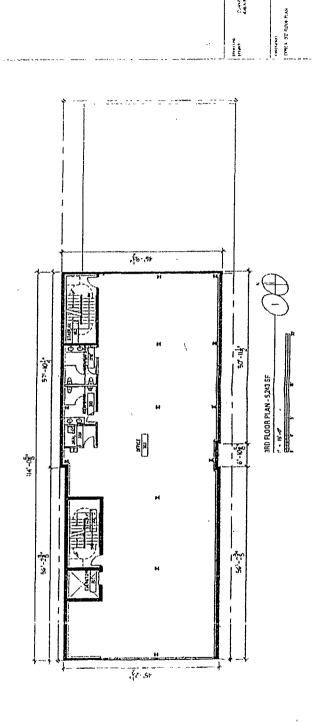
FINAL FOR PUBLICATION

SPUIT Ltd.	2005	Shoot lax smail
Salanchen	dispis flobil	773 683 1017 773 683 308; sa@garch-tit.com
σ, Ξ	8 8 ⁸	8 8 3 E 5 E 5 E 5 E 5 E 5 E 5 E 5 E 5 E 5 E
ດ. ຼໍ່:	sura 60 Sura 60 chicago	173 113
· &	G 10 U	F- F- 12

WK (A) W	DI THE CONTRACTOR AND CONTRACTOR OF CONTRACT	(4 (2))
-	T CHILL	40 400 101 101 KG

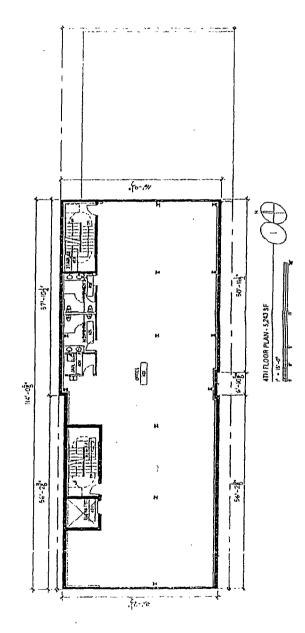


FINAL FOR PUBLICATION



COM NECTODAGINANA POP CONTACT TO VINCO POPE TO CONTACT POPE TO

1420) north teventander the surface the surface surface the surface the surface to the surface term of the surface terms of the surface 773 883 1017 phone 773 883 2081 fax lonathan SPUTT arch: ucts lid



HIGHER BREAKEN STREET

17, 972 h . .

FINAL FOR PUBLICATION

j S a ranethan SPUTT

4351 morus casanosace are, sure Rai chirago illnos 69613

<u>,</u>ξε-,sε 15. IŽ. 21-9-PENTHOUSEROOF PLAN - 1,264 SF (2,716 SF ROOF DECK) (* 15-4) .\$e-,si

DAMES OF STREET MET SEVER FAST ELEVATION י מי י ג' ייסאר אניסאר יבוצעלי WEST ELEVATION

FINAL FOR PUBLICATION

4001 north ravensword aver some 691 chicago slinks 63.613

ISB Jonathan SPUIT Archivate 114.

TEXT 4061 north revensivood ave suite 661 chickoge illinois 69513 773 383 1017 phone 773 883 3081 fax. pa@garch-ftd.com amad POUNBENTUR SOUTH ELEVATION FINAL FOR PUBLICATION

773 883 1017 phinns 773 893 3081 (at jiss@parch!td.com eneil 4001 north ravenswood asia (sutta 60) chicago jinos 50013 METH D.P. A ITON FINAL FOR PURI ICATION ROTTH ELEVATION