

City of Chicago



SO2018-8031

Office of the City Clerk Document Tracking Sheet

Meeting Date:

10/31/2018

Sponsor(s):

Misc. Transmittal

Type:

Ordinance

Title:

Zoning Reclassification Map No. 5-H at 2332-2334 N Elston

Ct - App No. 19838T1

Committee(s) Assignment:

Committee on Zoning, Landmarks and Building Standards

ORDINANCE

BE IT ORDAINED BY THE CITY COUNCIL OF THE CITY OF CHICAGO:

SECTION 1: Title 17 of the Municipal Code of Chicago, Chicago Zoning Ordinance, is amended by changing all the B2-2 Neighborhood Mixed-Use District symbols and indications as shown on Map No. 5-H in the area bounded by:

North Elston Court;

a line 100 feet southeast of and parallel to the southeast line of North Winchester Avenue; the public alley next southwest of and parallel to North Elston Court;

a line 50 feet southeast of and parallel to the southeast line of North Winchester Avenue

to those of B2-2 Neighborhood Mixed-Use District, which is hereby established in the area described.

SECTION 2: This ordinance shall take effect upon its passage and due publication.

FINAL FOR PUBLICATION

Common Address(es): 2332-2334 North Elston Court

SUBSTITUTE NARRATIVE AND PLANS

Re: 2332–2334 North Elston Court

The Applicant seeks a change in zoning from B2-2 Neighborhood Mixed-Use District (Type 1) to B2-2 Neighborhood Mixed-Use District (Type 1), as amended.

The subject property has been a residence since 1889. The proposal is to construct two new multi-unit residential buildings, each with 3 dwelling units and three parking spaces, to replace the existing residential building.

Entire Site 2332–2334 North Elston Court

Entire Site Lot Area: (The 'of record' dimensions are 50 feet x 125 feet; the survey dimensions are also 50 feet x 125 feet)	6,250 square feet
Entire Site Floor Area Ratio: (Total 13,668 square feet building area)	2.2

FINAL FOR PUBLICATION

Zoning Lot 1 (North Zoning Lot) 2334 North Elston Court

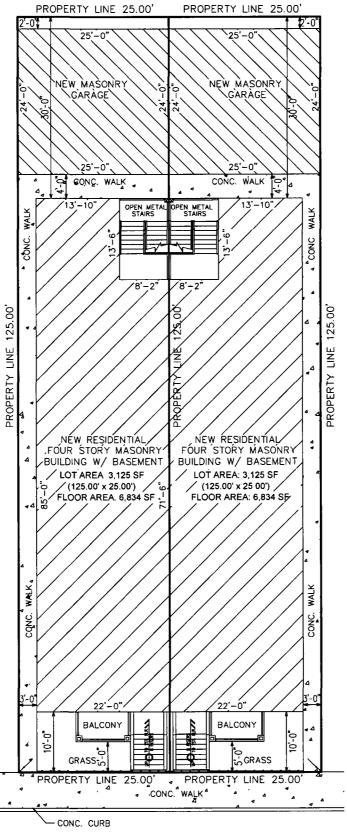
Zoning Lot 1 (North Zoning Lot / 2334 N. Elston Ct.) Lot Area:	3,125 square feet
Zoning Lot 1 (North Zoning Lot / 2334 N. Elston Ct.) Floor Area Ratio: (6,864 square feet building area)	2.2
Zoning Lot 1 (North Zoning Lot / 2334 N. Elston Ct.) Dwelling Units:	3
Zoning Lot 1 (North Zoning Lot / 2334 N. Elston Ct.) Minimum Lot Area Per Dwelling Unit:	1,040
Zoning Lot 1 (North Zoning Lot / 2334 N. Elston Ct.) Off-Street Parking:	3 parking spaces
Zoning Lot 1 (North Zoning Lot / 2334 N. Elston Ct.) Front Setback:	0 feet 0 inches
Zoning Lot 1 (North Zoning Lot / 2334 N. Elston Ct.) Side Setback (northwest side yard):	3 feet 0 inches
Zoning Lot 1 (North Zoning Lot / 2334 N. Elston Ct.) Side Setback (southeast side yard):	0 feet 0 inches
Zoning Lot 1 (North Zoning Lot / 2334 N. Elston Ct.) Rear Setback:	30 feet 0 inches
Zoning Lot 1 (North Zoning Lot / 2334 N. Elston Ct.) Building Height: (Per § 17-17-0311, and excluding allowable rooftop features.)	44 feet 6 inches
	FINAL FOR PUBLICATION

FINAL FOR PUBLICATION

Zoning Lot 2 (South Zoning Lot) 2332 North Elston Court

Zoning Lot 2 (South Zoning Lot / 2332 N. Elston Ct.) Lot Area:	3,125 square feet
Zoning Lot 2 (South Zoning Lot / 2332 N. Elston Ct.) Floor Area Ratio: (6,864 square feet building area)	2.2
Zoning Lot 2 (South Zoning Lot / 2332 N. Elston Ct.) Dwelling Units:	3
Zoning Lot 2 (South Zoning Lot / 2332 N. Elston Ct.) Minimum Lot Area Per Dwelling Unit:	1,040
Zoning Lot 2 (South Zoning Lot / 2332 N. Elston Ct.) Off-Street Parking:	3 parking spaces
Zoning Lot 2 (South Zoning Lot / 2332 N. Elston Ct.) Front Setback:	0 feet 0 inches
Zoning Lot 2 (South Zoning Lot / 2332 N. Elston Ct.) Side Setback (northwest side yard):	0 feet 0 inches
Zoning Lot 2 (South Zoning Lot / 2332 N. Elston Ct.) Side Setback (southeast side yard):	3 feet 0 inches
Zoning Lot 2 (South Zoning Lot / 2332 N. Elston Ct.) Rear Setback:	30 feet 0 inches
Zoning Lot 2 (South Zoning Lot / 2332 N. Elston Ct.) Building Height: (Per § 17-17-0311, and excluding allowable rooftop features.)	44 feet 6 inches

FINAL FOR PUBLICATION

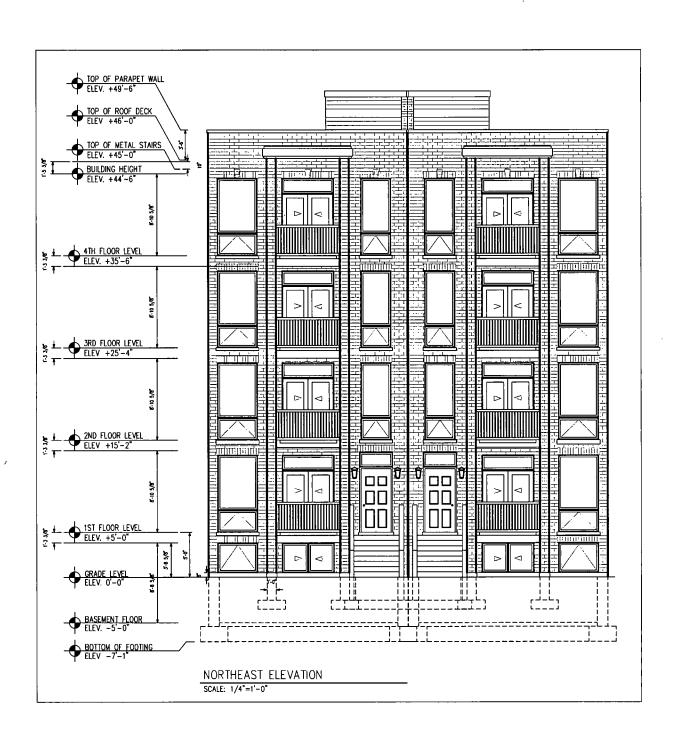


N. ELSTON CT.

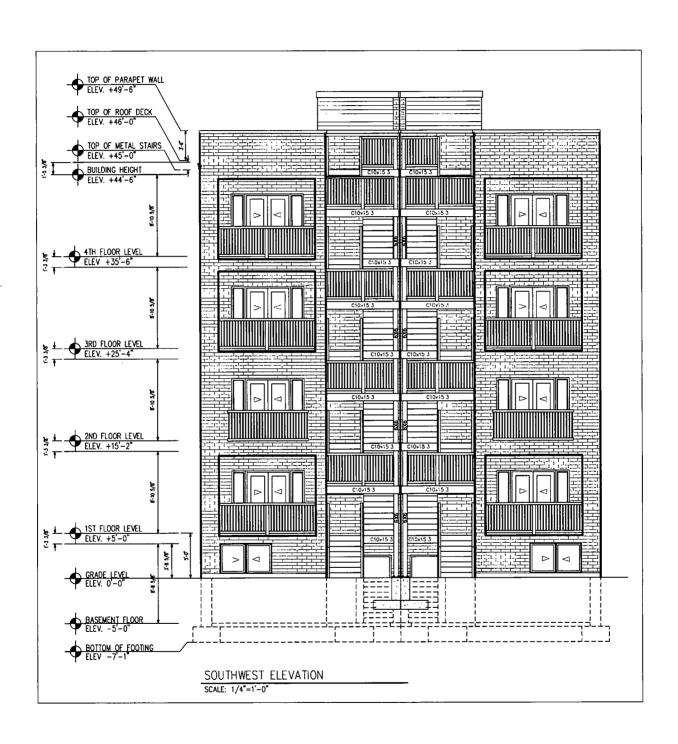


FINAL FOR PUBLICATION

SITE PLAN
SCALE: 1/8" = 1'



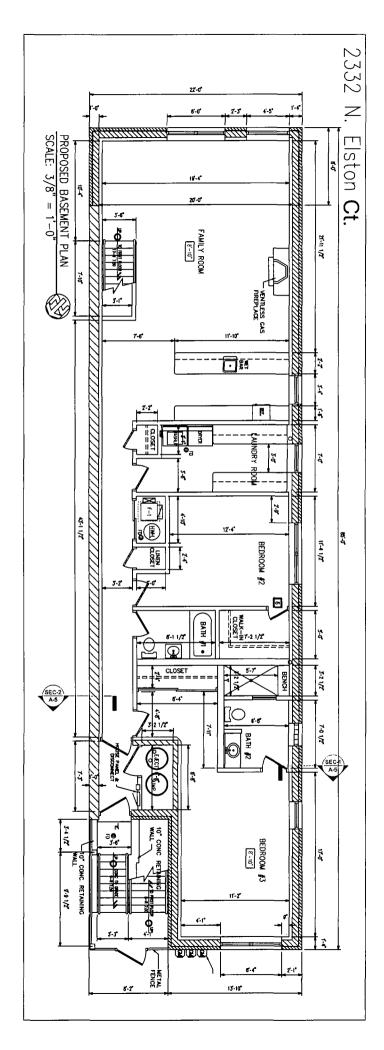
FINAL FOR PUBLICATION



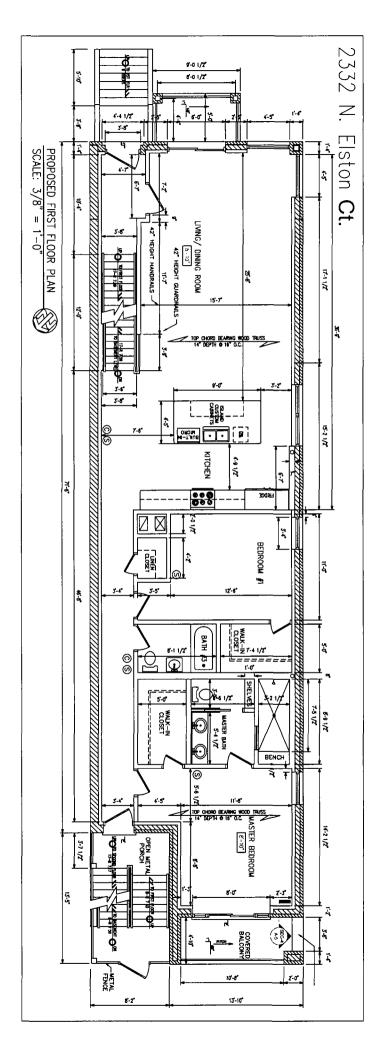
FINAL FOR PUBLICATION

FINAL FOR PUBLICATION

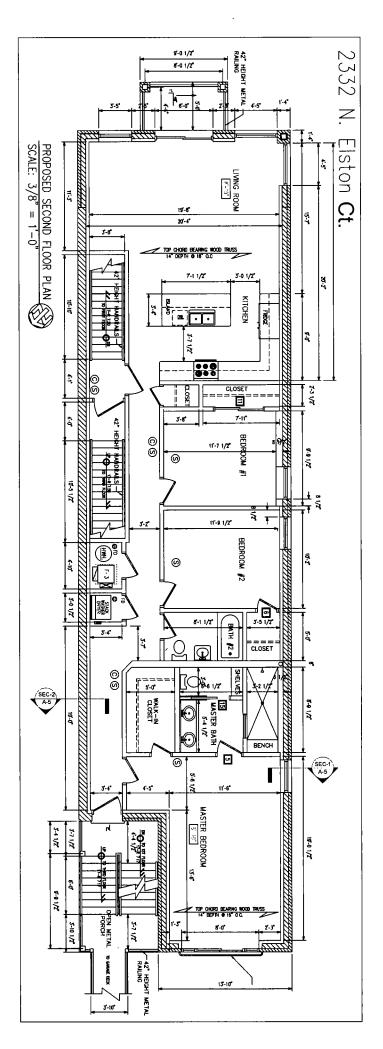
FINAL FOR PUBLICATION



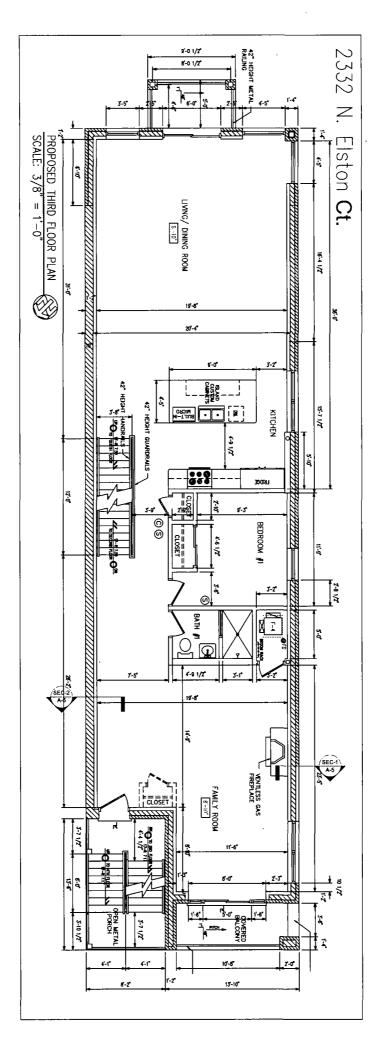
FINAL FOR PUBLICATION



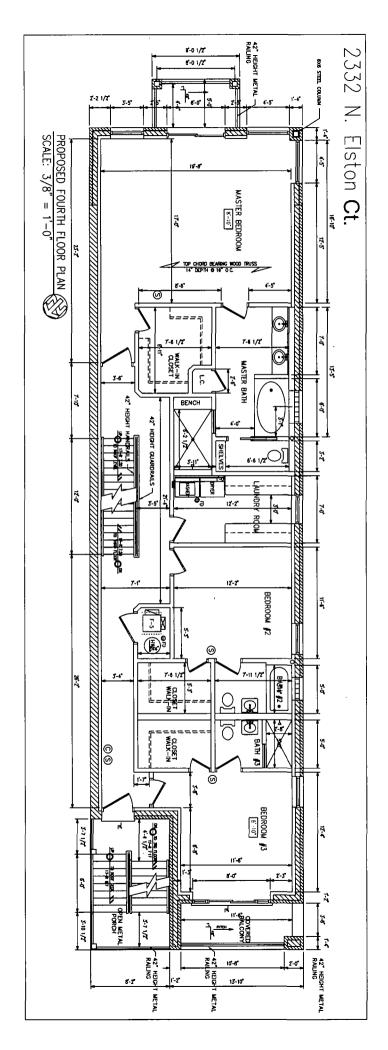
FINAL FOR PUBLICATION



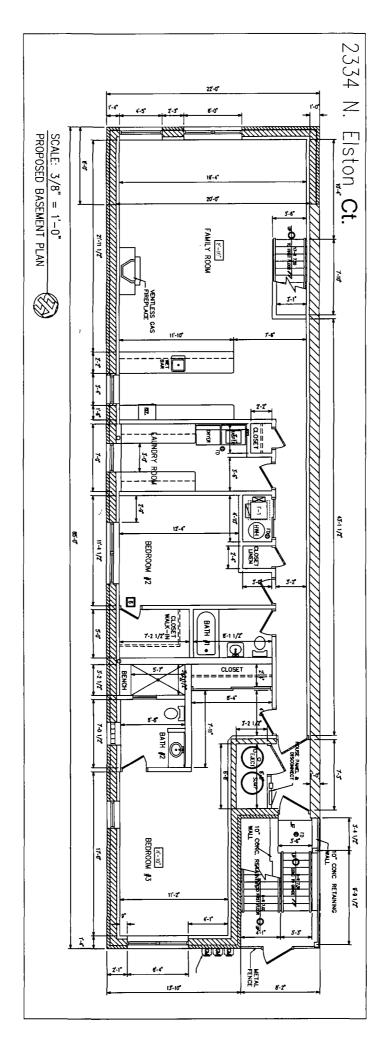
FINAL FOR PUBLICATION



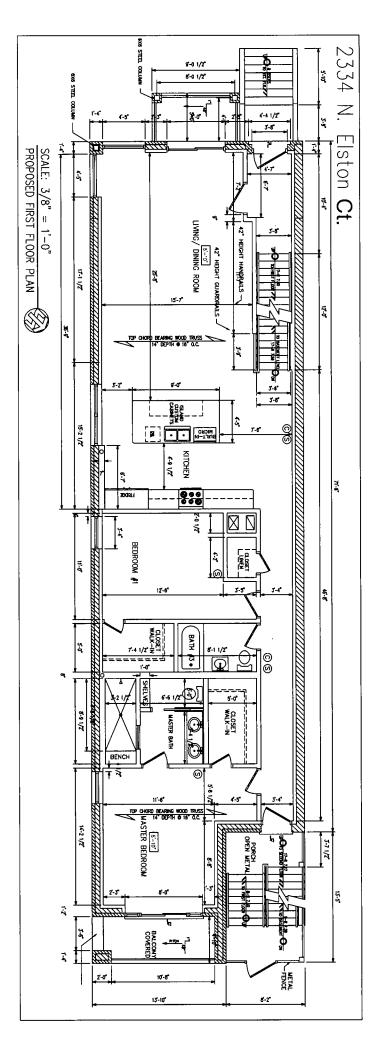
FINAL FOR PUBLICATION



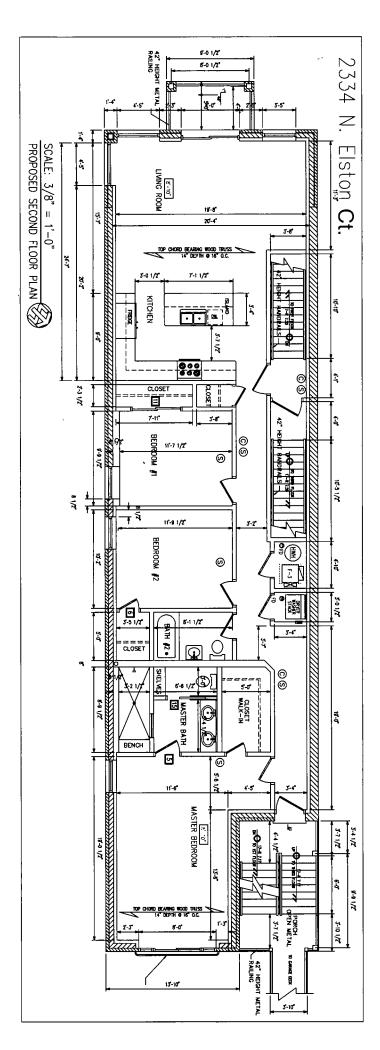
FINAL FOR PUBLICATION



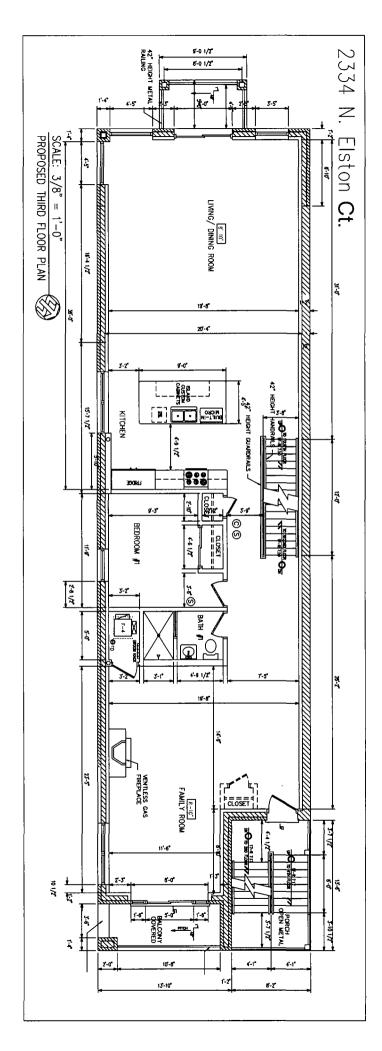
FINAL FOR PUBLICATION



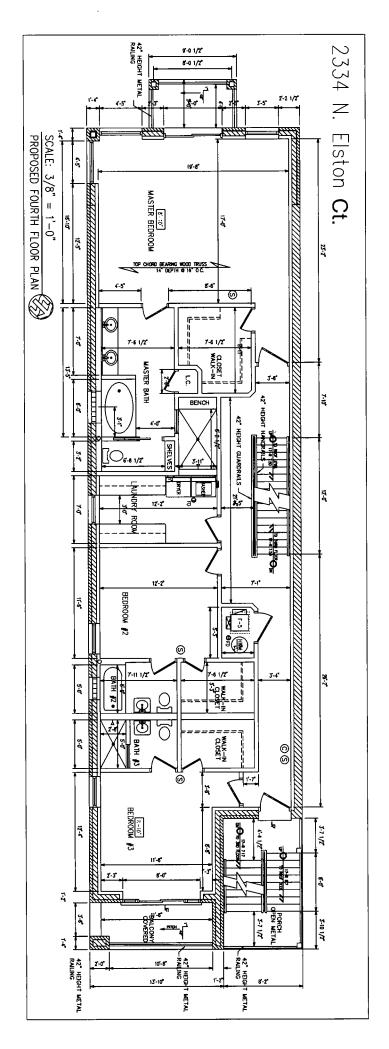
FINAL FOR PUBLICATION



FINAL FOR PUBLICATION



FINAL FOR PUBLICATION



FINAL FOR PUBLICATION