

City of Chicago

Office of the City Clerk

Document Tracking Sheet



O2019-3933

Meeting Date:

Sponsor(s):

Type:

Title:

Committee(s) Assignment:

5/29/2019

Misc. Transmittal

Ordinance

Zoning Reclassification Map No. 6-F at 2373 S Archer Ave -App No. 20043T1 Committee on Zoning, Landmarks and Building Standards

١.

Page 1 of 1

Final for Publication ORDINANCE

BE IT ORDAINED BY THE CITY COUNCIL OF THE CITY OF CHICAGO:

SECTION 1: Title 17 of the Municipal Code of Chicago, Chicago Zoning Ordinance, is amended by changing all the M2-2 Light Industry District symbols and indications as shown on Map No. 6-F in the area bounded by:

South Archer Avenue; South Normal Avenue; West 24th Place; a line 235 feet northeast of and parallel with the northeast right-of-way line of South Wallace Street, as extended where no street exists;

to those of C1-2 Neighborhood Commercial District, which is hereby established in the area above described.

SECTION 2: This ordinance shall take effect upon its passage and due publication.

Common Address(es): 2373 S. Archer Avenue

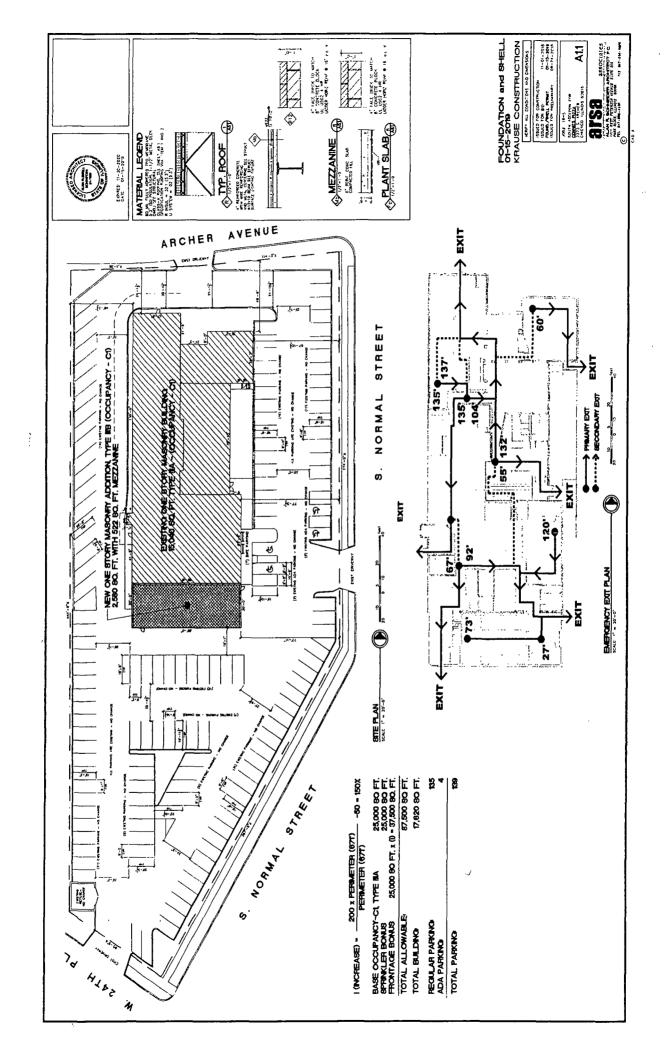
inal for Publication

NARRATIVE AND PLANS

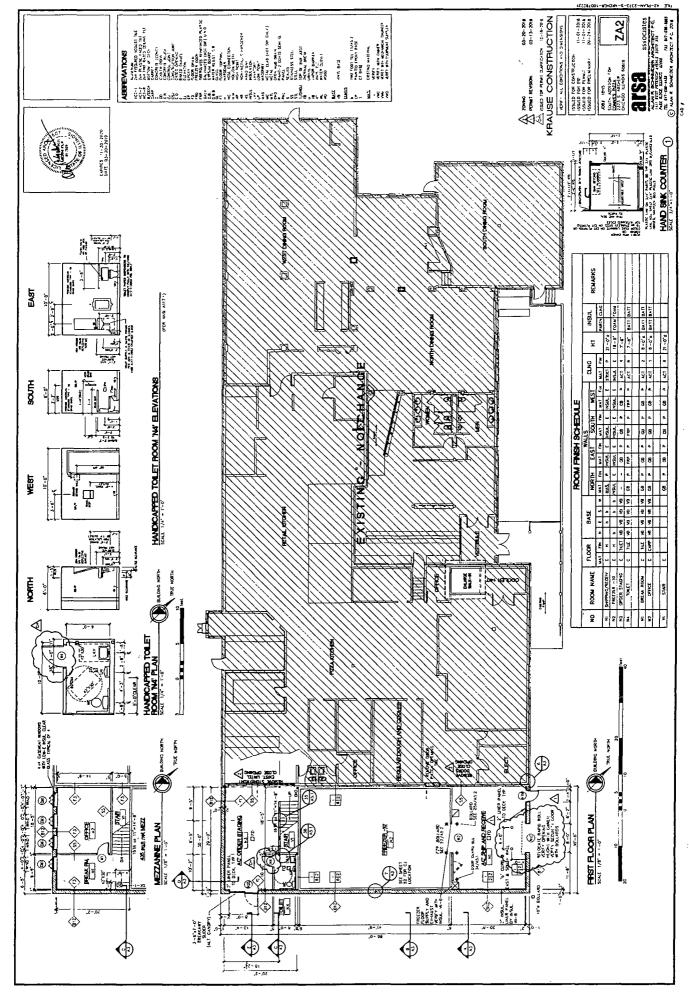
Re: 2373 S. Archer Avenue

The Applicant seeks a change in zoning from M2-2 Light Industry District to C1-2 Neighborhood Commercial District (Type 1) to allow the restaurant use with an expansion for a froze pizza production area.

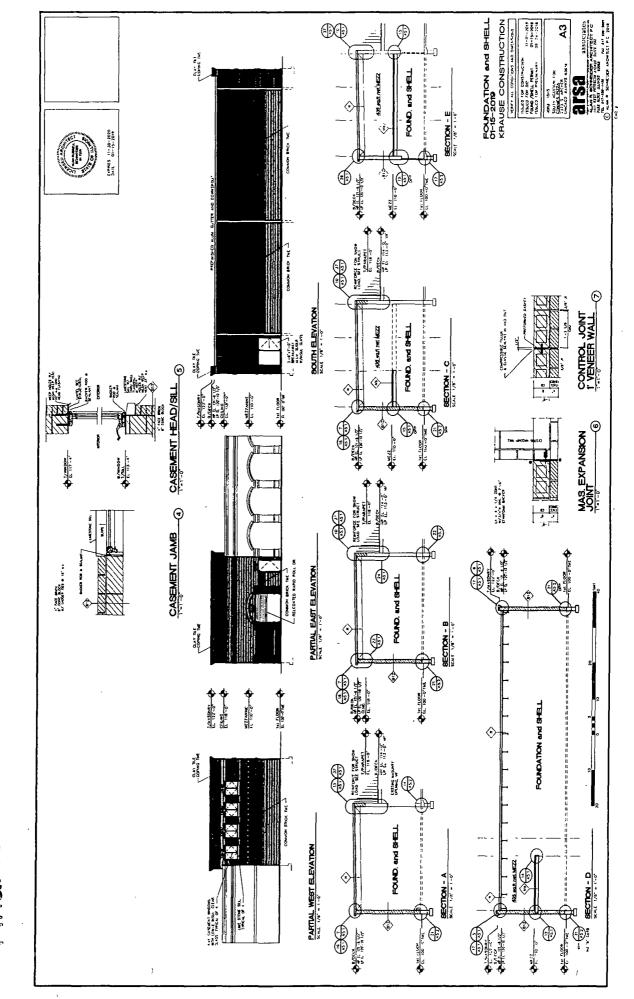
Lot Area:	86,145 square feet
Floor Area Ratio:	.3
Dwelling Units:	0
Off-Street Parking:	120 parking spaces
Front Setback (Archer):	25 feet 0 inches
Side Setback (drive thru):	45 feet 0 inches
Side Setback (Normal):	62 feet 0 inches
Rear Setback (24 th Place):	200 feet 0 inches
Building Height:	22 feet 0 inches



Final for Publication



Final for Publication



Final for Publication