

City of Chicago



O2019-5523

Office of the City Clerk

Document Tracking Sheet

Meeting Date:

7/24/2019

Sponsor(s):

Misc. Transmittal

Type:

Ordinance

Title:

Zoning Reclassification Map No. 3-H at 1248 N Paulina St -

App No. 20076T1

Committee(s) Assignment:

Committee on Zoning, Landmarks and Building Standards

ORDINANCE

BE IT ORDAINED BY THE CITY COUNCIL OF THE CITY OF CHICAGO:

SECTION 1. Title 17 of the Municipal Code of Chicago, the Chicago Zoning Ordinance, is hereby amended by changing all B3-2 Community Shopping District symbols and indications as shown on Map No. 3-H in the area bounded by

The public alley next north and parallel to North Paulina Street; Moorman Street; North Paulina Street; a line 24 feet west of and parallel to Moorman Street

to those of a B2-3 Neighborhood Mixed-Use District

SECTION 2. This ordinance shall be in force and effect from and after its passage and due publication.

Common Address of Property:

1248 North Paulina Street

PROJECT NARRATIVE AND PLANS TYPE 1 ZONING AMENDMENT 1248 NORTH PAULINA STREET

B2-3 Neighborhood Mixed-Use District

The applicant is requesting a zoning amendment from a B3-2 Community Shopping District to a B2-3 Neighborhood Mixed-Use District to allow for ground floor residential in an existing 2 story building with a proposed third story addition. The building will have 3 residential dwelling units and 2 parking spaces. The property is located in a Transit Oriented District. There will be no commercial space. The building height is 40 feet.

EXISTING	PROPOSED
2,400 square feet	2,400 square feet
800 square feet	800 square feet
2 parking spaces*	2 parking spaces*
30 feet	30 feet
0	0
0	0
0	0
1.56	2.16
3,763 square feet	5,161 square feet
28'3" feet	40 feet
	2,400 square feet 800 square feet 2 parking spaces* 30 feet 0 0 1.56 3,763 square feet

^{*}The property is located within 1,320 feet of the Chicago and Bishop Route 66 Bus Stop-TOD



john joyce architects, frc. 7791 with twegner architects, frc. 7791 with twegner architects architects 6,0027 CLOUGH BEUNSON RESIDENCE CHOUGH SHEET CHOUGH DESIGN / BUILD OLZZ 15 CUENT PEVEN 07 1219 2780

- 0 SF (>50% below grade) - 1,749 sf - 1,706 sf - 1,706 sf

BASEMENT FIRST FLOOR SECOND FLOOR THIRD FLOOR

- 5,161 sf

TOTAL

1248 N PAULINA AVENUE PROPOSED AREA

ТЭЭЙТЅ АИЛИАЯ НТЯОИ

HOF-SOUNAL STAL

1248 N. PAULINA STREET RENOVATION / ADDITION

POALE AS NOTED DRAWN BY

9, 07, 04, 19

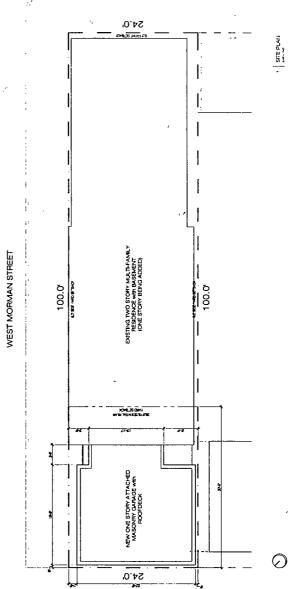
A001

SITE PLAN

\$-CC TIL

Section water





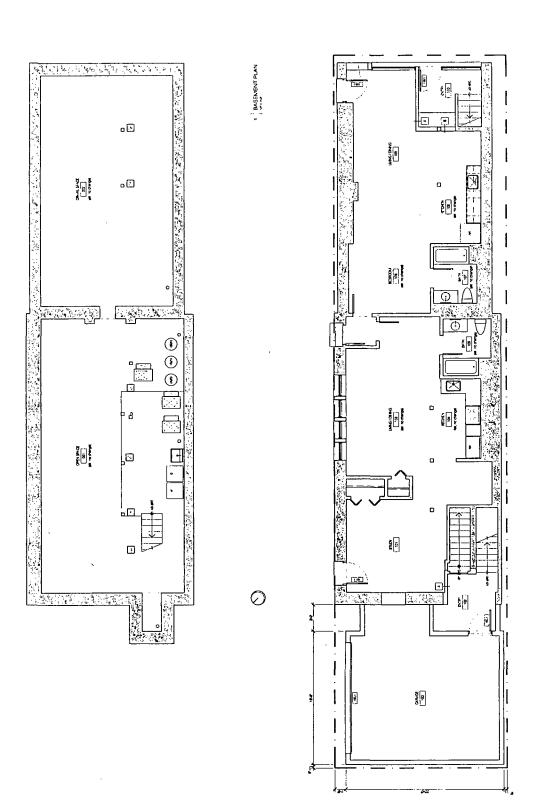
1248 N PAULINA AVENUE EXISTING AREA

Final for Dublication

- 0 SF (>50% below grade) - 1,706 sf - 1,706 sf - 351 sf BASEMENT FIRST FLOOR SECOND FLOOR THIRD FLOOR

- 3,763 sf

TOTAL



85-04. 06.17 19. A. (20-10-04) - 02-10. 07-12-19. 20-10-45.

DESIGN / BUILD

1908 1908 NOAC AS NOTED JOANN 6: JOE DOTE (7 7 2 19

12:8 N PAUL'S SIREET
RENOVATION / ADDTHON
RETTAL
BASENENT AND
FIRST FLOOR PLANS
Sett NAWE

0

0

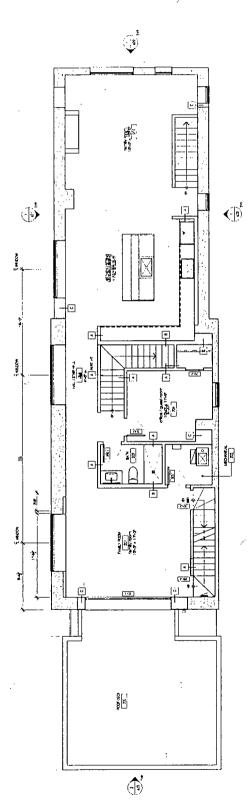
CLOUGH BELINSON RESIDENCE THE NEW THE CONTROL

smarthen toppets

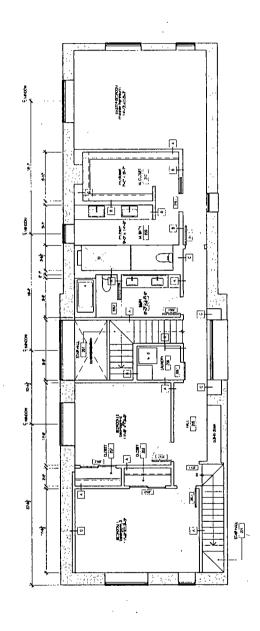
DESIGN / BUILD

SECOLO PLOCA PLAN

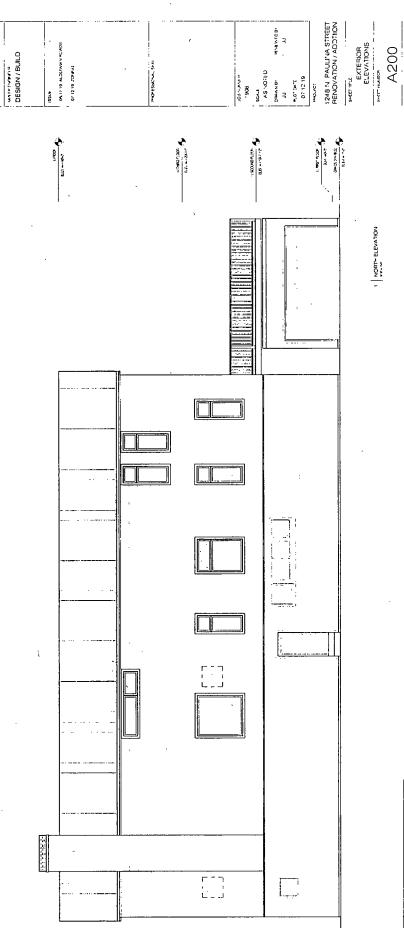
0



Final for Publication

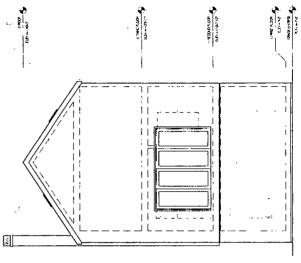


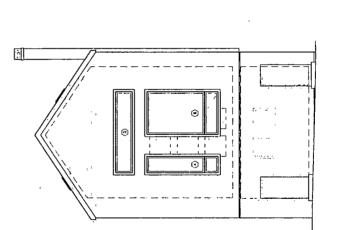
potro joyce archiects, inc version income archiects, inc version income archiects, income cases of the second archiects of



1 NORTH ELEVATION







2 EAST ELEVATION

1248 N PAULINA STREET
RENOVATION / ACDITION
S-CT TT-II
EXTERIOR
ELEVATIONS
S-CT NAMES

07:219

SALE
AS NOTEC

WEST ELEVATION

