

City of Chicago



Or2019-467

Office of the City Clerk

Document Tracking Sheet

Meeting Date:

Sponsor(s):

Type:

Title:

11/13/2019

Reilly (42)

Order

Issuance of permits for sign(s)/signboard(s) at 600 N Michigan Ave -- Permit Number 100834402 Committee on Zoning, Landmarks and Building Standards

Committee(s) Assignment:

CITY COUNCIL COMMITTEE ON ZONING, LANDMARKS AND BUILDING STANDARDS

COUNCIL ORDER

RE: Approval of sign over 100 square feet in area or over 24 feet above grade

ORDERED, that the City Council hereby approves the following sign application submitted by:

Applicant*: CLFP 600 NMA LP (Mid-America Real Estate Group) (* The Applicant is the owner of the real property or the business tenant of the real property. Do not list


the sign contractor, sign erector, sign company or advertising entity in the above space.)

This Order approves the following sign in accordance with Municipal Code of Chicago Section 13-20-680:

Address of Sign: 600 N Michigan Ave Chicago, IL 606 11
Zoning District: PD563
DOB Sign Permit Application #:
Sign Details: 1. On-premise OR Off-premise
2. Static sign X OR Dynamic-image display sign
3. Number of sign faces
4. Projecting over the public way (Yes or No) If yes, Public Way Use #:
5. Dimensions: Length $\frac{21}{21}$ feet $\frac{6}{21}$ inches Height $\frac{4}{2}$ feet $\frac{0}{2}$ inches
Total square feet in area: $\frac{86}{1000}$ feet $\frac{0}{10000000000000000000000000000000000$
6. Height above grade: 57 feet 0 inches
7. Elevation (side of building or lot where the sign will be erected): North (E Ontario St)
8. Name of Sign Contractor/Erector: South Water Signs
To be legal, such sign shall comply with all provisions of Title 17 of the Chicago Municipal Code ("Zoning Ordinance") and all other provisions of the Municipal Code governing the permitting, construction and maintenance and removal of signs and sign structures. Failure of the applicant and the applicant's successors to comply shall be grounds for invalidation or revocation of the sign permit.


Alderman

Ward

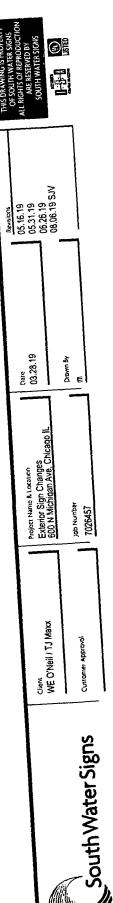


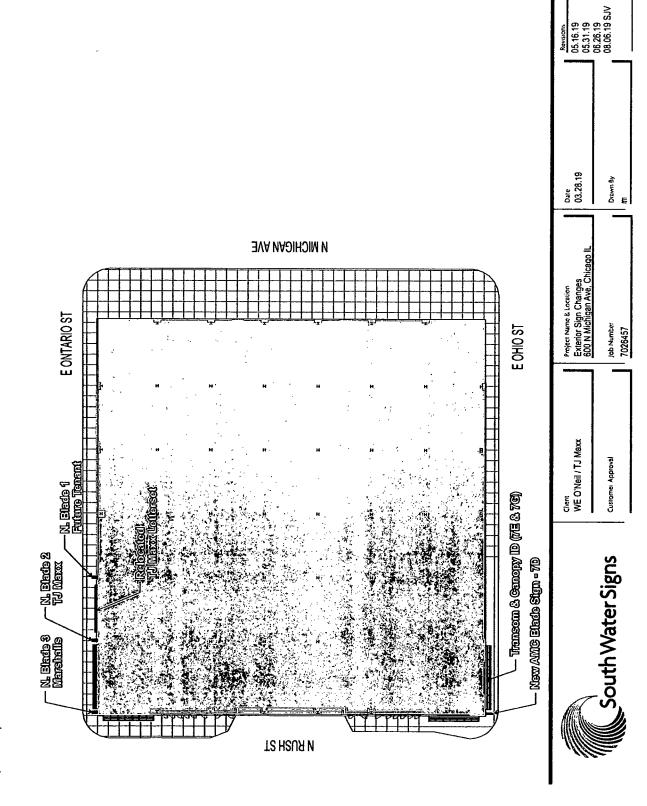
•1 •

. . . 4



<u>North Elevation - E. Ontario St</u> Upper Sign Band Changes





600 North Michigan Site Plan $1/32^n = 1^1$

G

ARE RESERVED SOUTH WATER S

North