

City of Chicago

Office of the City Clerk

Document Tracking Sheet



SO2019-9334

Meeting Date:

Sponsor(s):

Type:

Title:

Committee(s) Assignment:

12/18/2019

Misc. Transmittal

Ordinance

Zoning Reclassification Map No. 7-L at 1758 W 19th St -App No. 20283T1 Committee on Zoning, Landmarks and Building Standards

3

ORDINANCE

BE IT ORDAINED BY THE CITY COUNCIL OF THE CITY OF CHICAGO:

SECTION 1. Title 17 of the Municipal Code of Chicago, the Chicago Zoning Ordinance, is hereby amended by changing all of the RT-4 Residential Two-Flat, Townhouse and Multi-Unit District symbols and indications as shown on Map No. 7-L in the area bounded by

The public alley next north of and parallel to West 19th Street; a line 24 feet east of and parallel to South Wood Street; West 19th Street; and South Wood Street

to those of a B2-3 Neighborhood Mixed-Use District.

SECTION 2. This ordinance shall be in force and effect from and after its passage and due publication.

Common Address of Property: 1758 W. 19th St.

SUBSTITUTE


PROJECT NARRATIVE AND PLANS TYPE 1 ZONING AMENDMENT 1758 W. 19th St.

B2-3 Neighborhood Mixed-Use District

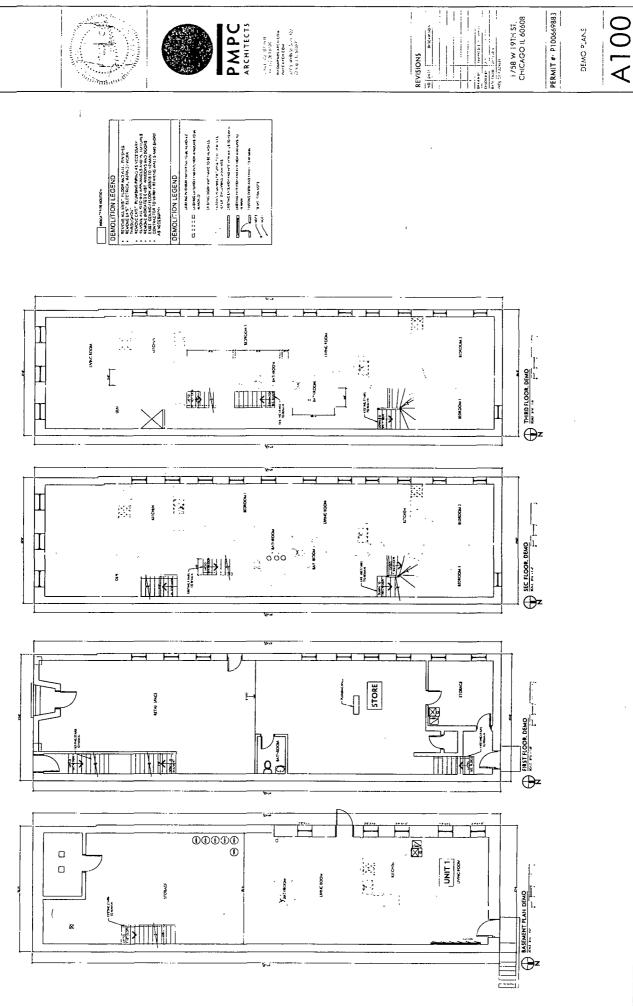
The applicant is requesting a zoning amendment from a RT-4 Residential Two-Flat, Townhouse and Multi-Unit District to a B2-3 Neighborhood Mixed-Use District to allow for the renovation of the interior of an existing mixed-use building to add 3 dwelling units. The building contains 4 existing residential units. After renovation, the building will contain a total of 7 dwelling units, a storefront, and 3 parking spaces. There will be no additional parking provided. Parking relief will be sought through the Transit Served Location Ordinance. The height, size, and exterior of the building will not change.

· · · · · · · · · · · · · · · · · · ·	PROPOSED
Lot Area	3,000 square feet
	(existing)
MLA	428.57 per DU
Parking	3 parking spaces
	(existing)*
Rear Setback	38.43 feet (existing)
West Setback	0 feet (existing)
East Setback	0.56 feet (existing)
Front Setback	0 feet (existing)
FAR	2.33 (existing)*
Building Height	41'0" feet (Existing)

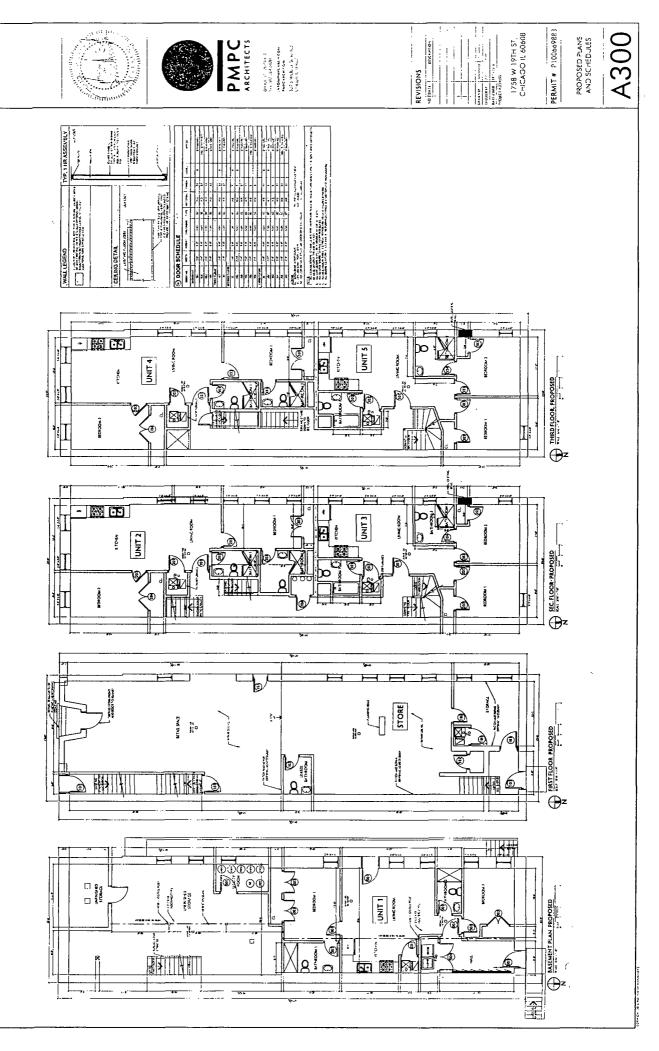
*The property is a transit served location

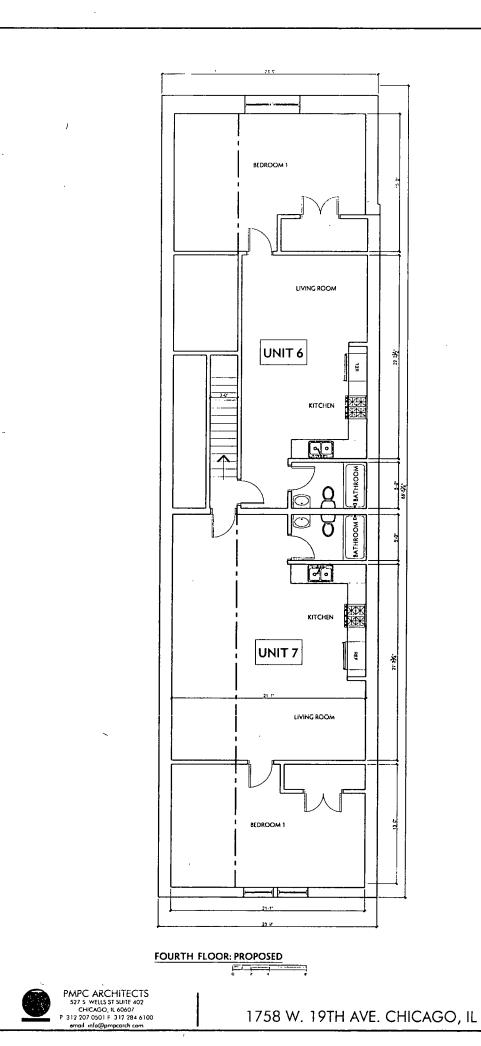












Al

	REVISIONS Origination Origina	こうつく
• • • • • • • • • • • • • • • • • • •	RONT ELIAATION	
45.4 FOURTH FLOOR FEURTH FLOOR 4.6.4.4. 4.6.4.4.4. 4.6.4.4.4. 4.6.4.4.4. 4.6.4.4.4. 4.6.4.4.4. 4.6.4.4.4. 4.6.4.4.4. 4.6.4.4.4.4. 4.6.4.4.4.4.4.4.4.4.4.4.4.4.4.4.4.4.4.4	PASEMENT →	