

### City of Chicago



SO2020-2373

### Office of the City Clerk Document Tracking Sheet

**Meeting Date:** 

5/20/2020

Sponsor(s):

Misc. Transmittal

Type:

Ordinance

Title:

Zoning Reclassification Map No. 4-H at 2025-2027 W 17th

St - App No. 20413T1

Committee(s) Assignment:

Committee on Zoning, Landmarks and Building Standards

### Final for Publication

### **ORDINANCE**

BE IT ORDAINED BY THE CITY COUNCIL OF THE CITY OF CHICAGO:

SECTION 1. Title 17 of the Municipal Code of Chicago, the Chicago Zoning Ordinance, is hereby amended by changing all the current M1-2, Limited Manufacturing/Business Park District symbols and indications as shown on Map No. 4-H in the area bounded by:

West 17<sup>th</sup> Street; a line 240.30 feet west of and parallel to South Damen Avenue; the public alley next south of and parallel to West 17<sup>th</sup> Street; and a line 288.30 feet west of and parallel to South Damen Avenue

to those of a RM-4.5, Residential Multi-Unit District.

SECTION 2. This Ordinance shall be in force and effect from and after its passage and due publication.

Address: 2025-27 West 17th Street

### Final for Publication

### SUBSTITUTE NARRATIVE AND PLANS

2025-27 West 17th Street **TYPE I REGULATIONS** 

Narrative: The subject property measures 6,014.4 square feet and is a vacant lot. The Applicant proposes to rezone the property from M1-2, Limited Manufacturing/Business Park District to a RM-4.5, Residential Multi-Unit District to construct a residential building with six dwelling units and six parking spaces. The proposed height of the building will be 36.0 feet.

Lot Area:

6,014.4 square feet

FAR:

1.28

Floor Area:

7,750 square feet

Residential Dwelling Units: 6

MLA Density:

1002.4 square feet

Height:

36.0 feet

Automobile Parking:

Rear Yard Open Space:

396.0 square feet\*

Setbacks:

Front (West 17th Street):

12 feet 1.5 inches \*\*

East Side:

5 feet 10 inches

West Side:

3 feet 10 inches

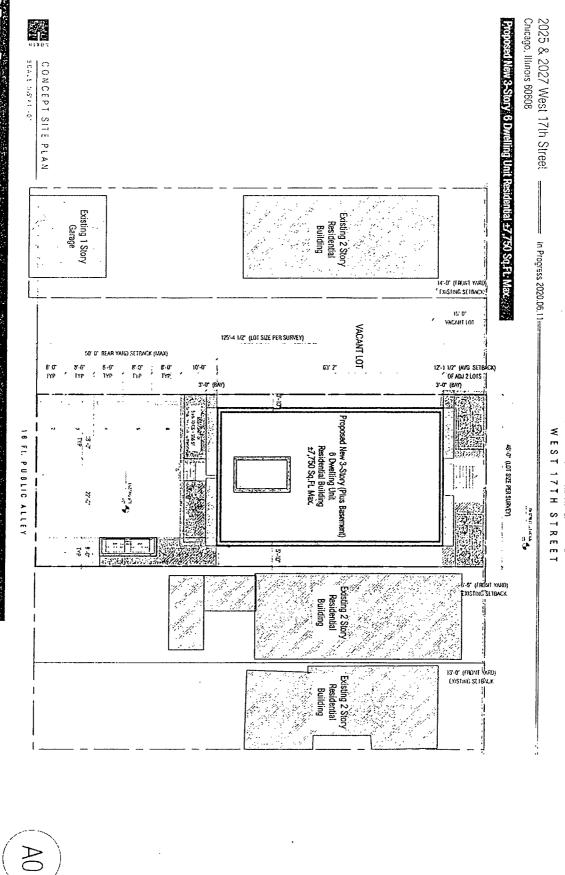
Rear (Alley):

50.0 feet

A set of plans is attached.

- \* The Applicant will seek relief from the required rear yard open space width and length dimensions.
- \*\* The Applicant will seek setback relief if necessary.

## Final for Publication

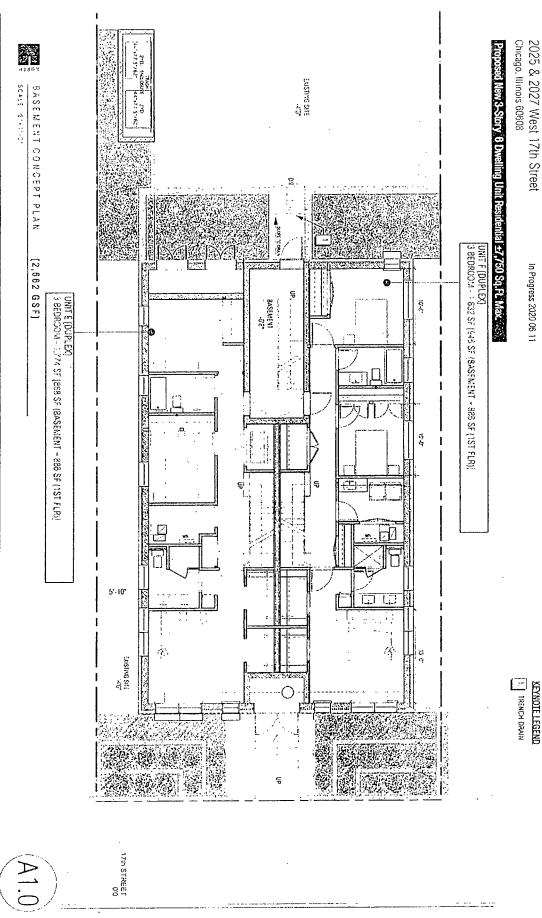


Avenue Chicago, IL 60642 USA

## Final for Fublication

KEYNOTE LEGEND

In Progress 2020 06 11



ARCHITECTURE INTERIOR DESIGN GRAPHIC MEDIA

17TH STREET W E S T

### That or Dublication

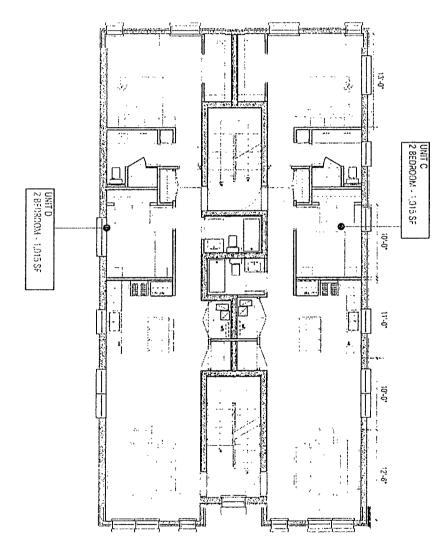
2025 & 2027 West 17th Street Chicago, Illinois 60603 Proposed New 3-Story . 6 Dwelling Unit Residential ±7,750 Sq.Ft. Max. 11.8 CV 18 YE SOLLE VETAL -9" A 100 KG [2,426GSF] In Progress 2020 06.11 UNIT F (DUPLEX)
3 BEDROOM - 1,832 SF (946 SF (BASEMENT - 888 SF (187 FLR)) UNIT E (DUPLEX) 3 BEDROOM - 1,774 SF (358 SF (BASEMENT - 588 SF (1ST FLR)) - 69 m 51 0.0 133415 40.0

DEXIGNBRIDGE (p) 312.421.5885 (web) designbridgelld.com 1415 West Grand Avenue Chicago, IL 6064

2025 & 2027 West 17th Street Chicago, Illinois 60608

In Progress 2020 06.11

# Proposed New 3-Story, 8 Dwelling Unit Residential ±7,750 Sq.Ft. Max. - +/-



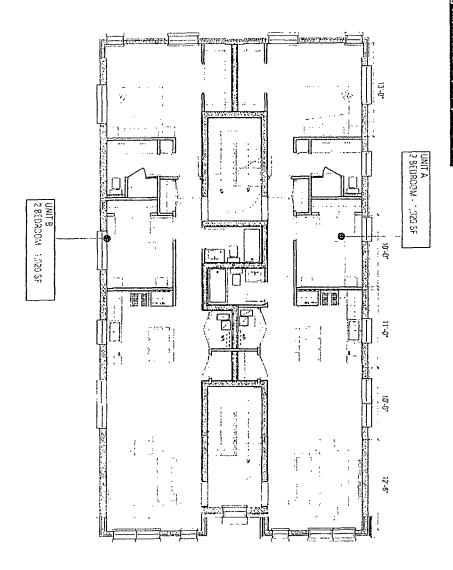


2ND FLOOR CONCEPT PLAN

[2,682 GSF]

Chicago, Illinois 60608 2025 & 2027 West 17th Street

In Progress 2020 05.11





3RD FLOOR CCNCEPT PLAN

[2,682 GSF]

.6 11.84 31v35

# That for Publication

2025 & 2027 West 17th Street Chicago, Illinois 69608 0.00 Extensive to the part of Proposed New 3-Story 6 Dwelling Unit Residential ±7,750 Sq.Ft. Max. 🥕 In Progress 2020 06.11 10.9. (CEITING HEICHII) •V- 8-0. (CEITING HEICHL) BASEMENT - 6'8 SECOND FLOOR IST FLOOR ROOF 36'-0' (38'-0' MAX) THIRD FLOOR D MI - MASONRY I KEYNOTE LEGEND

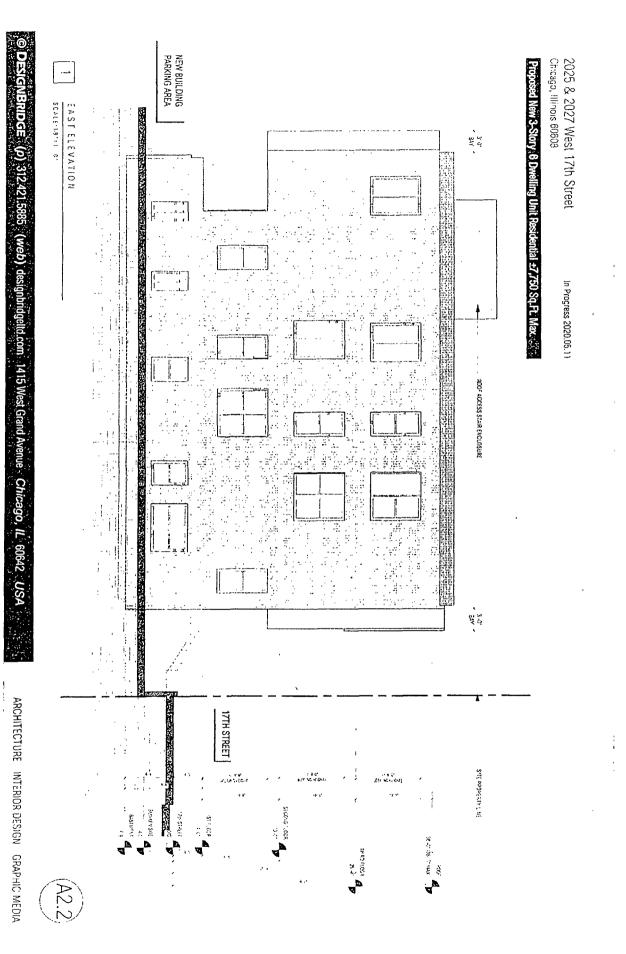
ARCHITECTURE INTERIOR DESIGN GRAPHIC MEDIA

NORTH ELEVATION

2

SCALE RETRICOT

## The of Publication

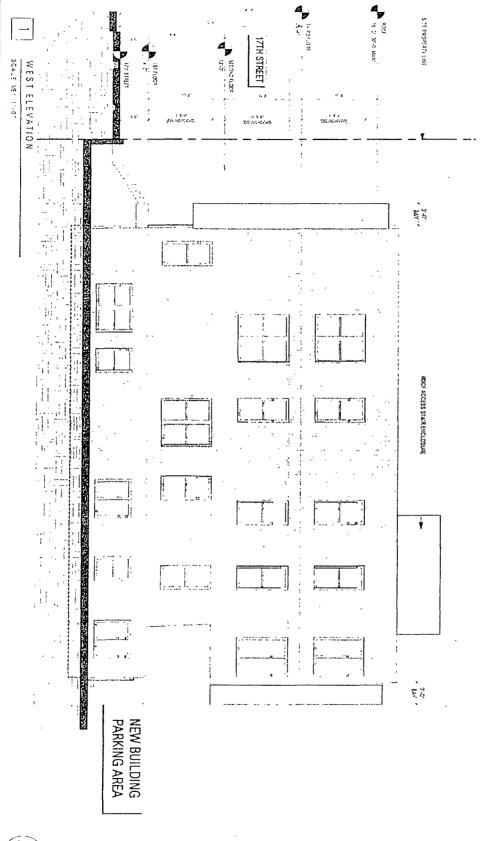


## Tinal for Publication

2025 & 2027 West 17th Street Chicago, Illinois 60608

In Progress 2020 06.11

Proposed New 3-Story, 6 Dwelling Unit Residential ±7,750 Sq.Ft. Max.



NBRIDGE (p) 312,421,5885 (web) designbridgelld.com 1415 West Grand Avenue Chicago, IL 60642 USA

(A2.3)