

City of Chicago



SO2020-1908

 $t_{\mathcal{A}}$

Office of the City Clerk

Document Tracking Sheet

Meeting Date:

4/22/2020

Sponsor(s):

Misc. Transmittal

Type:

Ordinance

Title:

Zoning Reclassification Map No. 30-B at 3000-3148 E

122nd St - App No. 20396

Committee(s) Assignment:

Committee on Zoning, Landmarks and Building Standards

ORDINANCE

BE IT ORDAINED BY THE CITY COUNCIL OF THE CITY OF CHICAGO:

SECTION 1. That the Chicago Zoning Ordinance be amended by changing all of the Planned Manufacturing District Number 6 symbols as shown on Map 30-B in the area bounded by

BEGINNING AT A POINT 33.00 FEET EASTERLY OF THE WEST LINE OF THE SOUTHEAST QUARTER OF SECTION 19, IN TOWNSHIP 37 NORTH, RANGE 15 EAST OF THE THIRD PRINCIPAL MERIDIAN, A LINE ALONG THE SOUTH LINE OF THE SOUTHEAST QUARTER OF SAID SECTION 19 FOR A DISTANCE OF 1160.01 FEET, TO A POINT ON THE WESTERN LINE OF THE SOUTH CHICAGO AND SOUTHERN RAILROAD PROPERTY, THENCE A NORTHERLY LINE ALONG THE WESTERN LINE OF SAID RAILROAD PROPERTY FOR A DISTANCE OF 780.01 FEET; THENCE A WESTERLY LINE FOR A DISTANCE OF 68.00 FEET; THENCE A NORTHERLY LINE 68.00 FEET WEST OF THE WESTERN LINE OF SAID RAILROAD PROPERTY FOR A DISTANCE OF 663.45 FEET; THEN AN EASTERLY LINE FOR A DISTANCE OF 29.01 FEET; THENCE A NORTHERLY LINE ALONG THE NORTHERN EXTENSION OF THE WESTERN LINE OF SAID RAILROAD PROPERTY FOR A DISTANCE OF 410.38 FEET; THENCE A SOUTHWESTERLY LINE FOR A DISTANCE OF 1063.32 FEET, THENCE A NORTHWESTERLY LINE FOR A DISTANCE OF 513.24 FEET: THENCE A SOUTHWESTERLY LINE FOR A DISTANCE OF 382.42 FEET; THENCE AN EASTERLY LINE FOR A DISTANCE OF 287.95 FEET TO THE EASTERN CHANNEL LINE OF THE CALUMET RIVER; THENCE A SOUTHERLY LINE ALONG THE EASTERN-CHANNEL LINE OF THE CALUMET RIVER FOR A DISTANCE OF 1026.16 FEET; THENCE A SOUTHEASTERLY LINE ALONG THE EASTERN CHANNEL LINE OF THE CALUMET RIVER FOR A DISTANCE OF 290.13 FEET TO A POINT ON A LINE LYING 200.00 FEET NORTHERLY OF THE SOUTH LINE OF THE SOUTHWEST QUARTER OF SAID SECTION 19; THENCE AN EASTERLY LINE PARALLEL TO AND 200 FEET NORTHERLY OF THE SOUTH LINE OF THE SOUTHWEST QUARTER OF SAID SECTION 19 FOR A DISTANCE OF 647.20 FEET TO THE WEST LINE OF THE SOUTHEAST QUARTER OF SAID SECTION 19; THENCE AN EASTERLY LINE PARALLEL TO AND 200 FEET NORTHERLY OF THE SOUTH LINE OF THE SOUTHWEST QUARTER OF SAID SECTION 19 FOR A DISTANCE OF 33.01 FEET TO A POINT LYING 33 FEET EASTERLY OF THE WEST LINE OF THE SOUTHEAST QUARTER OF SAID SECTION 19: THENCE A SOUTHERLY LINE PARALLEL TO AND 33 FEET EASTERLY OF THE WEST LINE OF THE SOUTHEAST QUARTER OF SAID SECTION 19 A DISTANCE OF 200.02 FEET TO THE POINT OF BEGINNING

to those of a Waterway Industrial Planned Development which is hereby established in the area above described, subject to such use and bulk regulations as are set forth in the Plan of Development herewith attached and made a part thereof and to no others.

SECTION 2. This Ordinance shall be in force and effect from and after its passage and due publication.

Address.

3000-3148 East 122nd Avenue, Chicago, Illinois

EAST\172458924 T

WATERWAY INDUSTRIAL PLANNED DEVELOPMENT NO. _____ PLANNED DEVELOPMENT STATEMENTS

- 1 The area delineated herein as Waterway Planned Development Number _____ (the "Planned Development") consists of approximately 2,623,201 net square feet of property which is depicted on the attached Planned Development Boundary and Property Line Map (the "Property"). NP Avenue O LLC is the "Applicant" for this Planned Development
- 2. The requirements, obligations and conditions contained within this Planned Development shall be binding upon the Applicant, its successors and assigns and, if different than the Applicant, the legal title holders and any ground lessors. All rights granted hereunder to the Applicant shall innire to the benefit of the Applicant's successors and assigns and, if different than the Applicant, the legal title holder and any ground lessors. Furthermore, pursuant to the requirements of Section 17-8-0400 of the Chicago Zoning Ordinance (the "Zoning Ordinance"), the Property, at the time of application for amendments, modifications or changes (administrative, legislative or otherwise) to this Planned Development, shall be under single ownership or designated control. Single designated control is defined in Section 17-8-0400 of the Zoning Ordinance.
- 3. All applicable official reviews, approvals or permits are required to be obtained by the Applicant or its successors, assignees or grantees. Any dedication or vacation of streets or alleys or grants of easements or any adjustment of the right-of-way shall require a separate submittal to the Department of Transportation on behalf of the Applicant or its successors, assigns or grantees.

Any requests for grants of privilege, or any items encroaching on the public way, shall be in compliance with the Planned Development.

Ingress or egress shall be pursuant to the Planned Development and may be subject to the review and approval of the Departments of Planning and Development and Transportation. Closure of all or any public street or alley during demolition or construction shall be subject to the review and approval of the Department of Transportation.

Pursuant to a negotiated and executed Perimeter Restoration Agreement ("Agreement") by and between the Department of Transportation's Division of Infrastructure Management and the Applicant, the Applicant shall provide improvements and restoration of all public way adjacent to the property, which may include, but not be limited to, the following as shall be reviewed and determined by the Department of Transportation's Division of Infrastructure Management:

- Full width of streets
- · Full width of alleys
- Curb and gutter
- Pavement markings
- Sidewalks
- ADA crosswalk ramps
- Parkway & landscaping

The Perimeter Restoration Agreement must be executed prior to any Department of Transportation and Planned Development Part II review permitting. The Agreement shall reflect that all work must comply

Applicant: NP Avenue O. LLC

Address: 3000-3148 East 122nd Street, Chicago, Illinois

Introduced: April 15, 2020 Plan Commission: June 18, 2020

EAST4747767564

with current Rules and Regulations and must be designed and constructed in accordance with the Department of Transportation's Construction Standards for work in the Public Way and in comphance with the Municipal Code of Chicago Chapter 10-20. Design of said improvements should follow the Department of Transportation's Rules and Regulations for Construction in the Public Way as well as The Street and Site Plan Design Guidelines. Any variation in scope or design of public way improvements and restoration must be approved by the Department of Transportation.

- This Planned Development consists of these 16 Statements, a Bulk Regulations and Data Table and the following exhibits and plans attached (the "Plans"), an Existing Zoning Map; an Existing Land Use Map; an Existing & Future Land Use Map Overall Avenue O Development, a Planned Development Boundary and Property Line Map; a Site Plan; a Landscape Plan, a Landscape Plan South; a Landscape Plan North; a Typical Corner Office Landscape Detail sheet; a Planting Details sheet; a 122nd Street Typical Cross Section; and Building Elevations (Overall West Elevation, Overall East Elevation, Partial West Elevation, Partial East Elevation, North Elevation, South Elevation) prepared by Jacob and Hefner Associates and dated June 18, 2020. In any instance where a provision of this Planned Development conflicts with the Chicago Building Code, the Building Code shall control. This Planned Development conforms to the intent and purpose of the Zoning Ordinance, and all requirements thereof, and satisfies the established criteria for approval as a Planned Development. In case of a conflict between the terms of this Planned Development Ordinance and the Zoning Ordinance, this Planned Development Ordinance shall control.
- 5. The following uses are permitted in the area delineated herein as a Waterway Industrial Planned Development: office, general manufacturing, warehouse and freight movement, container storage, outdoor storage, accessory and non-accessory parking, and accessory and related uses, and all uses permitted in Planned Manufacturing District 6.
- 6. On-Premise signs and temporary signs, such as construction and marketing signs, shall be permitted within the Planned Development, subject to the review and approval of DPD. Off-Premise signs are permitted within the boundary of the Planned Development.
- 7. For purposes of height measurement, the definitions in the Zoning Ordinance shall apply. The height of any building shall also be subject to height limitations, if any, established by the Federal Aviation Administration.
- 8. The maximum permitted Floor Area Ratio ("FAR") for the Property shall be in accordance with the attached Bulk Regulations and Data Table. For the purposes of FAR calculations and measurements, the definitions in the Zoning Ordinance shall apply. The permitted overall FAR identified in the Bulk Regulations Table has been determined using a Net Site Area of 2,623,201 square feet.
- 9. Upon review and determination, "Part II Review", pursuant to Section 17-13-0610 of the Zoning Ordinance, a Part II Review Fee shall be assessed by DPD. The fee, as determined by staff at the time, is final and binding on the Applicant and must be paid to the Department of Revenue prior to the issuance of any Part II approval.
- 10. The Site and Landscape Plans shall be in substantial conformance with the Landscape Ordinance and any other corresponding regulations and guidelines. Final landscape plan review and approval will be by

Applicant. NP Avenue O, LLC

Address: 3000-3148 East 122nd Street, Chicago, Illinois

Introduced: April 15, 2020 Plan Commission: June 18, 2020

DPD. Any interim reviews associated with site plan review or Part II reviews, are conditional until final Part II approval.

The Applicant acknowledges the importance of the Calumet River as a resource for both commerce and recreation. The Applicant also acknowledges the desirability to include wildlife habitat and other natural features in or near the water's edge. To further these goals, the Applicant agrees to provide and maintain a landscaped minimum 30- foot-wide river setback as indicated on the Site Plan and Landscape Plan. All improvements within the river setback must substantially be completed prior to receipt of Certificate of Occupancy for the principal building, provided that planting may be delayed, if consistent with good landscape practice, but not longer than one year following receipt of the occupancy certificate.

- 11. The Applicant shall comply with Rules and Regulations for the Maintenance of Stockpiles promulgated by the Commissioners of the Departments of Streets and Sanitation, Fleet and Facility Management and Buildings, under Section 13-32-125 of the Municipal Code of Chicago, or any other provision of that Code.
- 12. The terms and conditions of development under this Planned Development ordinance may be modified administratively, pursuant to section 17-13-0611-A of the Zoning Ordinance, by the Zoning Administrator upon the application for such a modification by the Applicant, its successors and assigns and, if different than the Applicant, the legal title holders and any ground lessors.
- 13. The Applicant acknowledges that it is in the public interest to design, construct and maintain the project in a manner which promotes, enables and maximizes universal access throughout the Property. Plans for all buildings and improvements on the Property shall be reviewed and approved by the Mayor's Office for People with Disabilities to ensure compliance with all applicable laws and regulations related to access for persons with disabilities and to promote the highest standard of accessibility.
- 14. The Applicant acknowledges that it is in the public interest to design, construct, renovate and maintain all buildings in a manner that provides healthier indoor environments, reduces operating costs and conserves energy and natural resources. The Applicant shall obtain the number of points necessary to meet the requirements of the Chicago Sustainable Development Policy in effect at the time the Part II review process is initiated for each improvement that is subject to the aforement policy, and must provide documentation verifying compliance.
- 15. The Applicant acknowledges that it is the policy of the City to maximize opportunities for Minority and Women-owned Business Enterprises ("M/WBEs") and city residents to compete for contracts and jobs on construction projects approved through the planned development process. To assist the city in promoting and tracking such M/WBE and city resident participation, an applicant for planned development approval shall provide information at three points in the City approval process. First, the applicant must submit to DPD, as part of its application for planned development approval, an M/WBE Participation Proposal. The M/WBE Participation Proposal must identify the applicant's goals for participation of certified M/WBE firms in the design, engineering and construction of the project, and of city residents in the construction work. The City encourages goals of (i) 26% MBE and 6% WBE participation (measured against the total construction budget for the project or any phase thereof), and (ii) 50% City resident hiring (measured against the total construction work hours for the project or any phase thereof). The M/WBE Participation Proposal must include a description of the Applicant's proposed outreach plan designed to inform M/WBEs and City residents of job and contracting

Applicant: NP Avenue O, LLC

Address: 3000-3148 East 122nd Street, Chicago, Illinois

Introduced April 15, 2020 Plan Commission: June 18, 2020

EAST/1747767564

opportunities. Second, at the time of the Applicant's submission for Part II permit review for the project or any phase thereof, the Applicant must submit to DPD (a) updates (if any) to the Applicant's preliminary outreach plan, (b) a description of the Applicant's outreach efforts and evidence of such outreach, including, without limitation, copies of certified letters to M/WBE contractor associations and the ward office of the alderman in which the project is located and receipts thereof, (c) responses to the Applicant's outreach efforts, and (d) updates (if any) to the applicant's M/WBE and city resident participation goals. Third, prior to issuance of a Certificate of Occupancy for the project or any phase thereof, the Applicant must provide DPD with the actual level of M/WBE and city resident participation in the project or any phase thereof, and evidence of such participation. In addition to the forgoing, DPD may request such additional information as the department determines may be necessary or useful in evaluating the extent to which M/WBEs and City residents are informed of and utilized in planned development projects. All such information will be provided in a form acceptable to the Zoning Administrator. DPD will report the data it collects regarding projected and actual employment of M/WBEs and city residents in planned development projects twice yearly to the Chicago Plan Commission and annually to the Chicago City Council and the Mayor

16. This Planned Development shall be governed by Section 17-13-0612 of the Zoning Ordinance. Should this Planned Development ordinance lapse, the Commissioner of DPD shall initiate a Zoning Map Amendment to rezone the property to the Planned Manufacturing District Number 6.

Applicant: NP Avenue O, LLC

Address. 3000-3148 East 122nd Street, Chicago, Illinois

Introduced: April 15, 2020 Plan Commission June 18, 2020

EAST/174776756.4

WATERWAY INDUSTRIAL PLANNED DEVELOPMENT NO. ______BULK REGULATIONS AND DATA TABLE

386

Gross Site Area (sf): 2,661,488

Area of Public Rights-of-Way (sf). 38.287

Net Site Area (sf): 2,623,201

Maximum Floor Area Ratio. 3 0

Minimum Accessory Off-Street Parking

Spaces:

Minimum Off-Street Loading Spaces: 60 (10ft x 25ft)

Maximum Building Height. 51'

Minimum Setbacks: In conformance with the Plans

Dwelling Units:

Applicant.

NP Avenue O. LLC

Address.


3000-3148 East 122nd Street, Chicago, Illinois


Introduced:

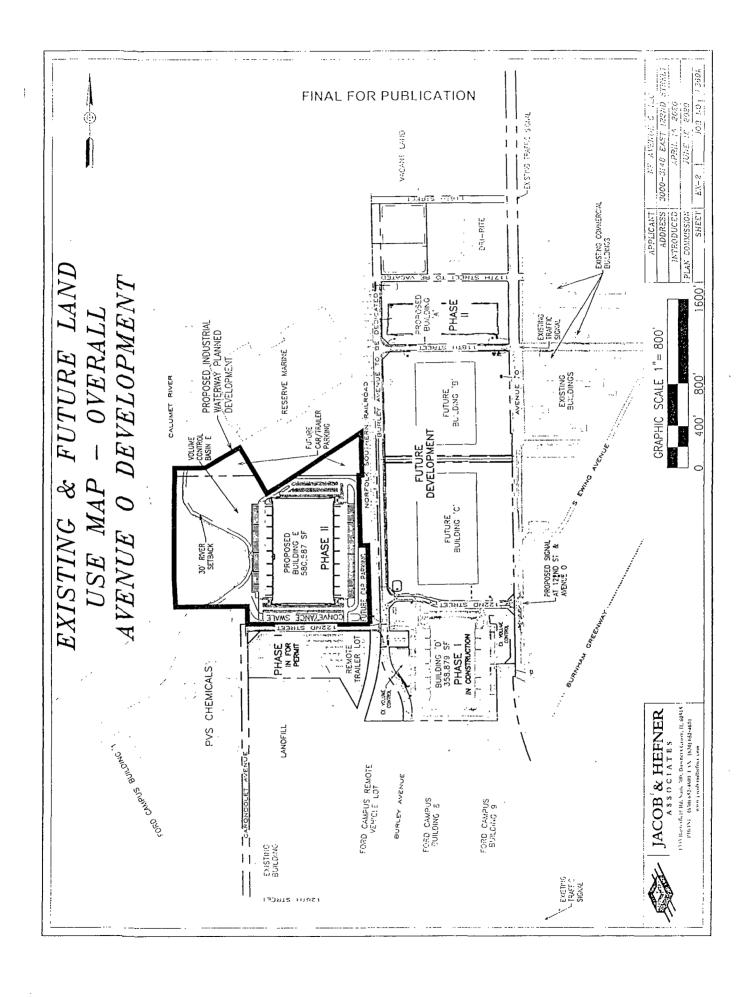
April 15, 2020

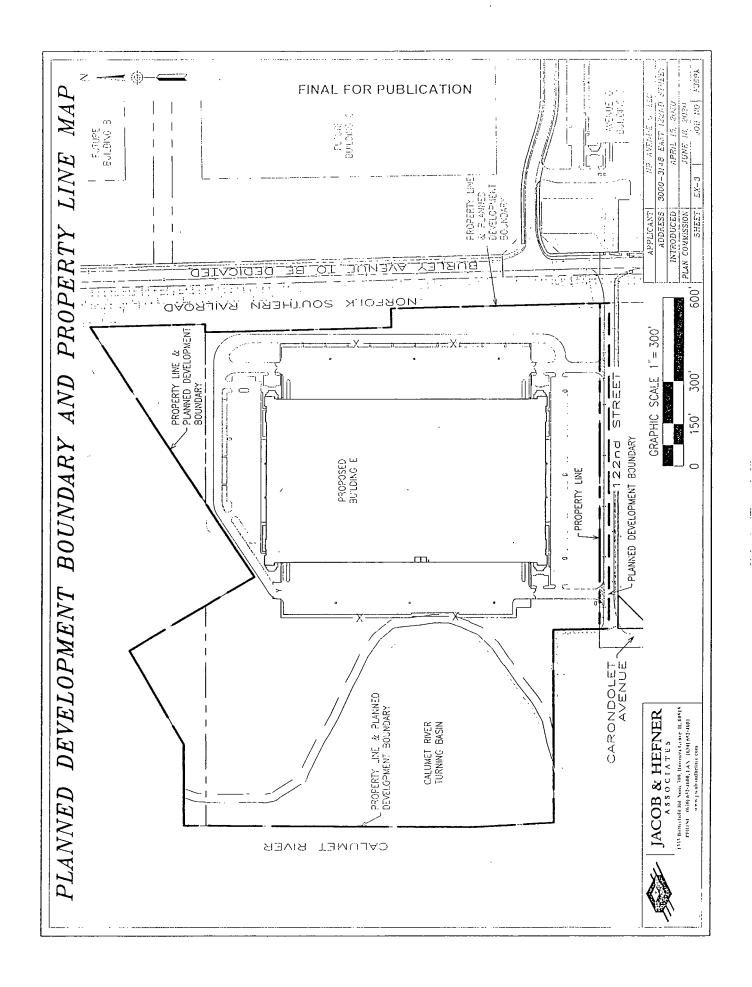
Plan Commission: June 18, 2020

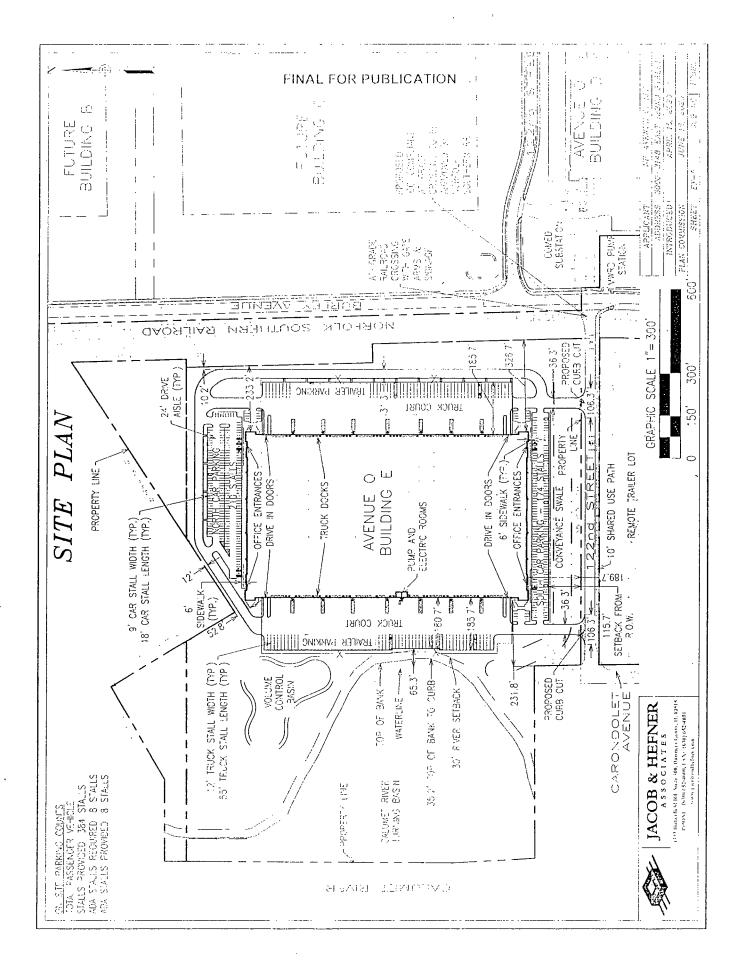
EAST/174776756/4

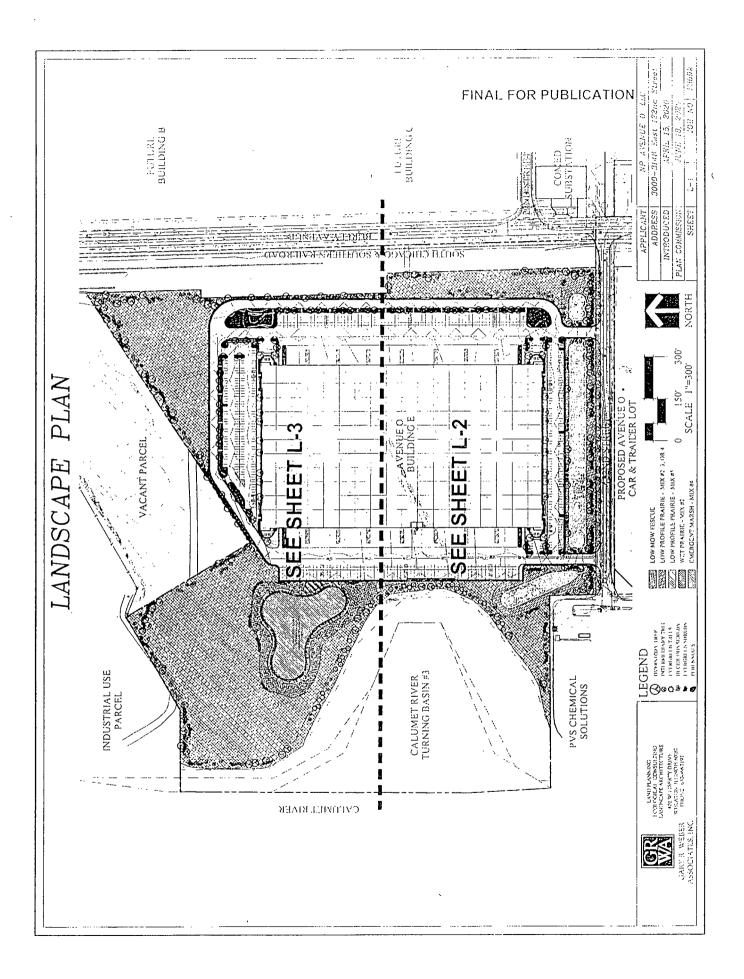





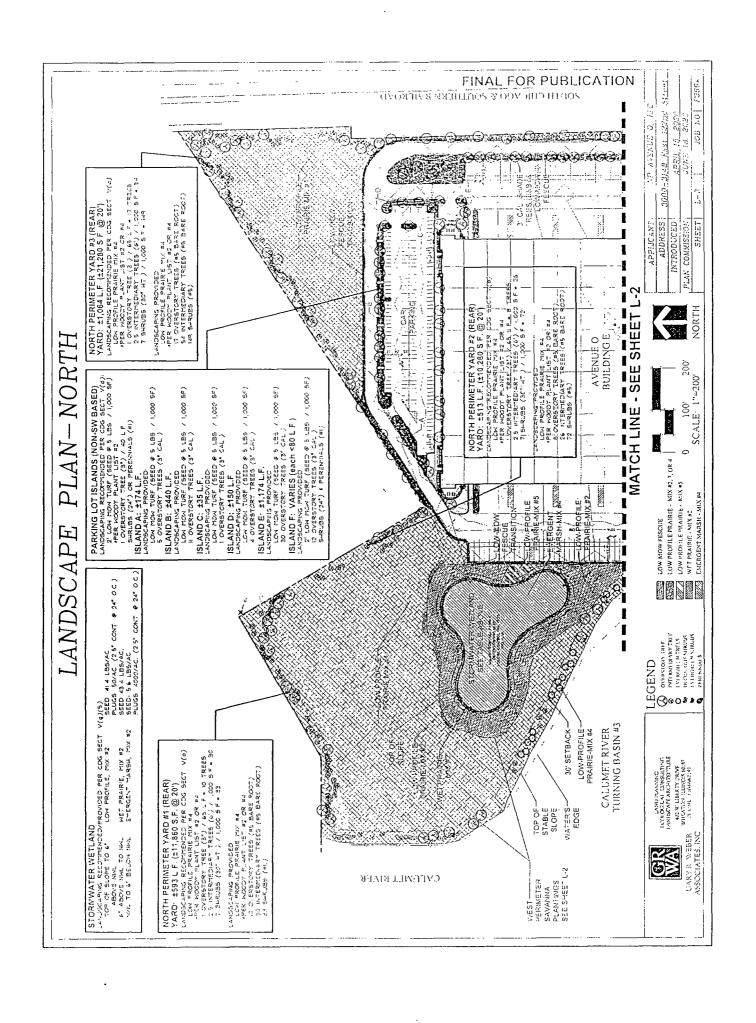




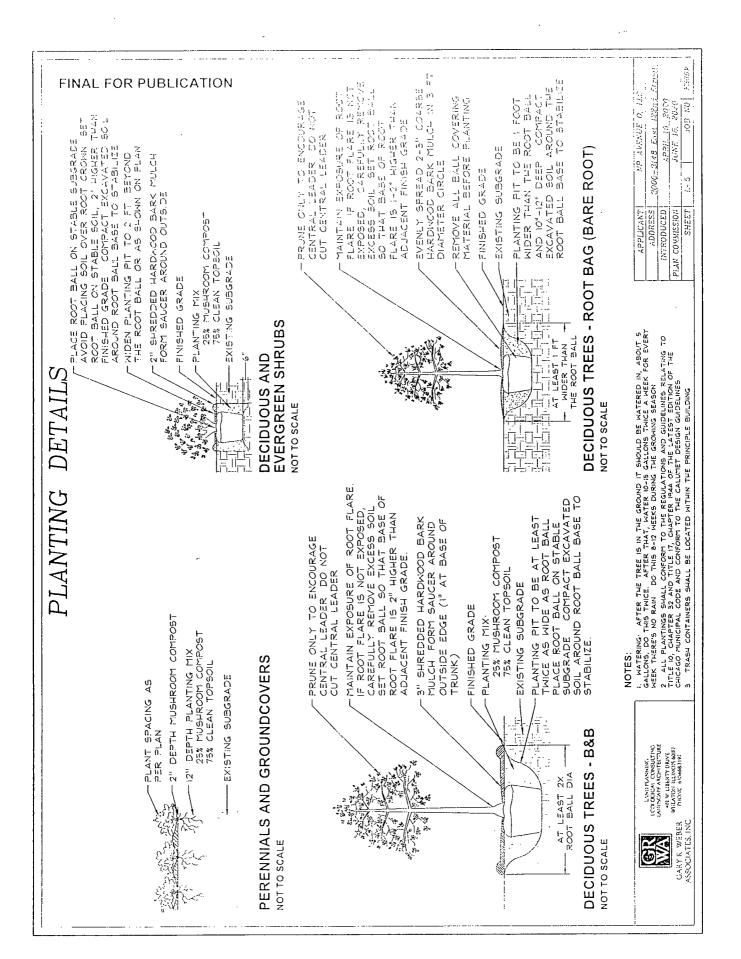


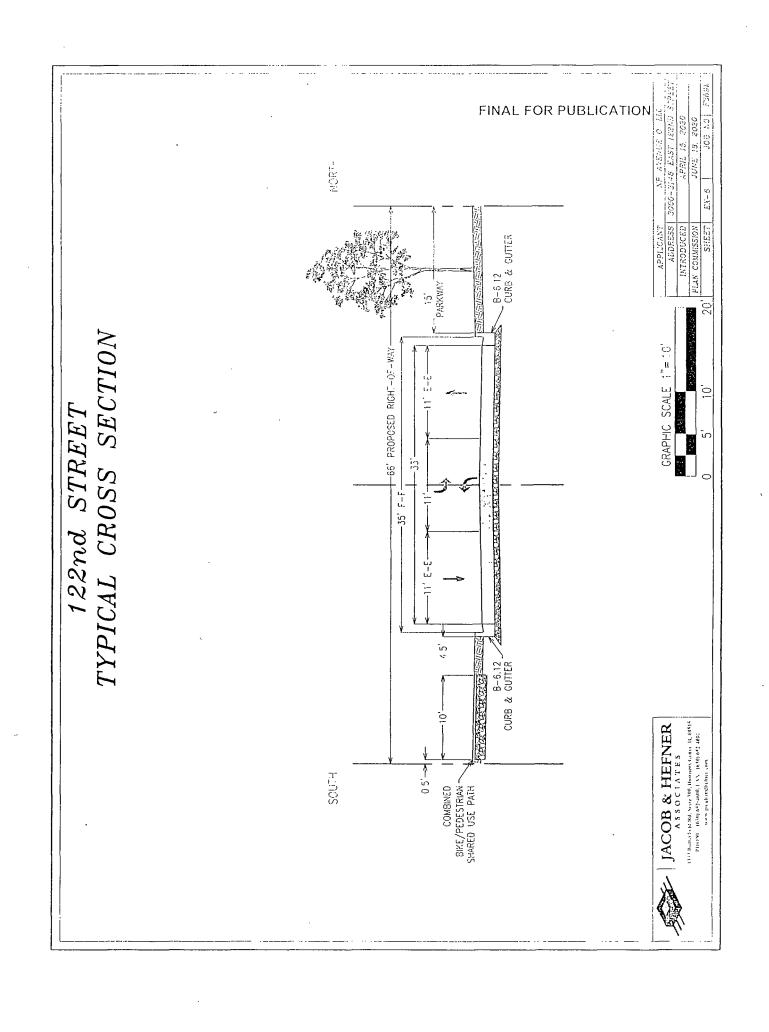






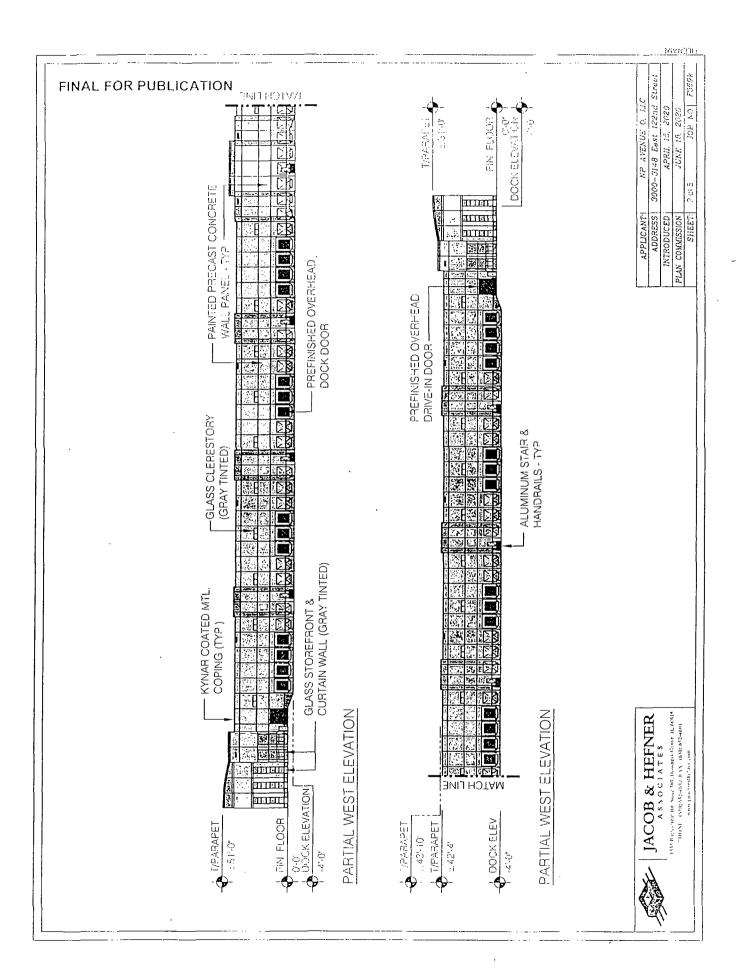
FOSSA FINAL FOR PUBLICATION NE AVENUE O, LLC 30E NO TYPICAL CORNER OFFICE LANDSCAPE DETAIL -0VERSTORY TREE STEINKENE. -DECIDUOUS SHRUBS -2' MIN LOW MON FESCUE EDGE NORTH 0,7 -DECIDUOUS SHRUBS 20' SCALE 1"=40' PERENNIALS ESSES LOW MON TERCUT ESSES LOW PROPILE PAJRIE. MIX #3, 1, 0R 4 ESSES LOW PROPILE PAJRIE. MIX #3 ESSES WIT PRAIRIE. MIX #3 ESSES PAJRICE MARSH - MIX #4 ESSES PAJRICEMT MARSH - MIX #4 GROUNDCCVER -EVERGREEN SPRUBS OFFICE TENTRANCE OUTDOOR-TERRACE OVERSTORN THEE INTERNATION THE TREET INTERNATION THE TREET INTERITY LEGEND OURSIGN S OURSIGN S OURSIGN S PRINCED IN S PRINCED IN S AVENUE O BUILDING E -OVERSTORY TREE CARY R WEBER THOSE CHARACTER AND CHARACTER THREE CHARACTER THREE CHARACTER C

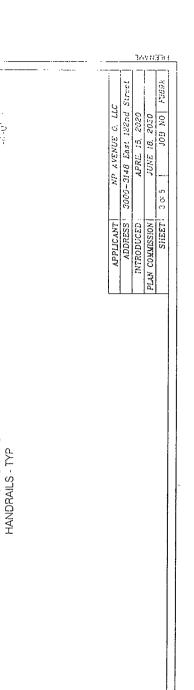


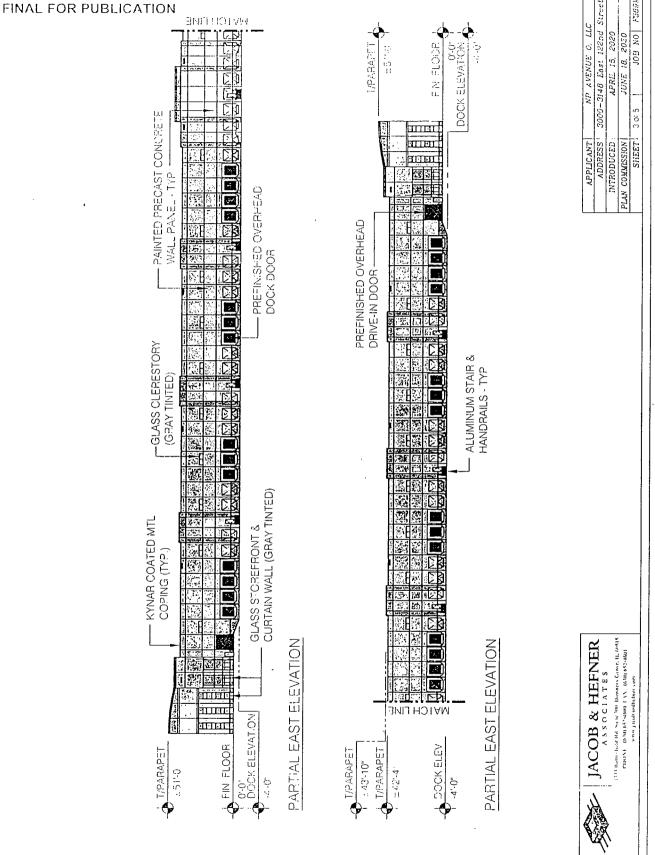



344413 <u>511</u>

3000-3148 East 122nd Street
APRIL 15, 2020
1015 JUNE 18, 2020 1100 FINAL FOR PUBLICATION APPLICANT
ADDRESS
INTRODICED
PLAN CONMISSION
SHEET PERSONAL SOLVANDA SOLVANDERA GLANGER, BRITTA PROSE TRADIAS SAGER LAY (630) 643-4603 www.prodendictner.com JACOB & HEFNER OVERALL WEST ELEVATION ELEVATION EAST OVERALL шш 11111











To: Clerk Application: 20396

DEPARTMENT OF PLANNING AND DEVELOPMENT CITY OF CHICAGO

MEMORANDUM

To: Alderman Tom Tunney

Chairman, City Council Committee on Zoning

From:

Maurice D. Cox

Chicago Plan Commission

Date: June 18, 2020

Re: Proposed Waterway Industrial Planned Development (3044 E 122nd Street)

On June 18, 2020, the Chicago Plan Commission recommended approval of a proposed Planned Development submitted by NP Avenue O, LLC. The applicant proposes to rezone the site from Planned Manufacturing District #6 (PMD #6) to a Waterway Industrial Planned Development to allow for the construction of an industrial building containing approximately 580,587 square feet of floor area, as well as 384 vehicular parking spaces, 136 trailer parking spaces and 56 loading spaces within 100° of the Calumet River in the Calumet Industrial Corridor. A copy of the proposed ordinance, planned development statements, bulk table and exhibits are attached. I would very much appreciate your assistance in having this introduced at the next possible City Council Committee on Zoning.

Also enclosed is a copy of the staff report to the Plan Commission which includes the Department of Planning and Development, Bureau of Zoning recommendation and a copy of the resolution. If you have any questions in this regard, please do not hesitate to contact Erika Sellke at Erika.sellke@cityofchicago.org.

Cc: PD Master File (Original PD. copy of memo)