

City of Chicago



47.15

SO2019-9350

Office of the City Clerk Document Tracking Sheet

Meeting Date:

12/18/2019

Sponsor(s):

Misc. Transmittal

Type:

Ordinance

Title:

Zoning Reclassification Map No. 1-G at 1140 W Erie St -

App No. 20296

Committee(s) Assignment:

Committee on Zoning, Landmarks and Building Standards

ORDINANCE

BE IT ORDAINED BY THE CITY COUNCIL OF THE CITY OF CHICAGO:

SECTION 1. That the Chicago Zoning Ordinance be amended by changing all of the M1-2 Limited Manufacturing/Business Park District symbols and indications as shown on Map 1-G in the area bounded by:

West Eric Street; North Ogden Avenue and North May Street:

to those of a B3-5 Community Shopping District.

SECTION 2. That the Chicago Zoning Ordinance be amended by changing all of the B3-5 Community Shopping District symbols and indications as shown on Map 1-G in the area bounded by:

West Eric Street; North Ogden Avenue and North May Street;

to those of a Residential-Business Planned Development which is hereby established in the area above described, subject to such use and bulk regulations as are set forth in the Plan of Development herewith attached and made a part thereof and to no others.

SECTION 3. This Ordinance shall be in force and effect from and after its passage and due publication.

Address: 1140 West Erie Street, Chicago, Illinois

RESIDENTIAL-BUSINESS PLANNED DEVELOPMENT NO. ______ PLANNED DEVELOPMENT STATEMENTS

- The area delineated herein as Planned Development Number TBD (Planned Development) consists of approximately 20,450 square feet of property which is depicted on the attached Planned Development Boundary and Property Line Map (Property). 1140 W Eric LLC is the owner of a portion of the Property and the "Applicant" for this Planned Development pursuant to authorization from the other property owner.
- 2. The requirements, obligations and conditions contained within this Planned Development shall be binding upon the Applicant, its successors and assigns and, if different than the Applicant, the legal title holders and any ground lessors. All rights granted hereunder to the Applicant shall inure to the benefit of the Applicant's successors and assigns and, if different than the Applicant, the legal title holder and any ground lessors. Furthermore, pursuant to the requirements of Section 17-8-0400 of the Chicago Zoning Ordinance, the Property, at the time of application for amendments, modifications or changes (administrative, legislative or otherwise) to this Planned Development are made, shall be under single ownership or designated control. Single designated control is defined in Section 17-8-0400.
- 3. All applicable official reviews, approvals or permits are required to be obtained by the Applicant or its successors, assignees or grantees. Any dedication or vacation of streets or alleys or grants of easements or any adjustment of the right-of-way shall require a separate submittal to the Department of Transportation (CDOT) on behalf of the Applicant or its successors, assigns or grantees.

Any requests for grants of privilege, or any items encroaching on the public way, shall be in compliance with the Planned Development.

Ingress or egress shall be pursuant to the Planned Development and may be subject to the review and approval of the Departments of Planning and Development and Transportation. Closure of all or any public street or alley during demolition or construction shall be subject to the review and approval of the Department of Transportation.

Pursuant to a negotiated and executed Perimeter Restoration Agreement ("Agreement") by and between the Department of Transportation's Division of Infrastructure Management and the Applicant, the Applicant shall provide improvements and restoration of all public way adjacent to the property, which may include, but not be limited to, the following as shall be reviewed and determined by the Department of Transportation's Division of Infrastructure Management:

- · Full width of streets
- Full width of alleys
- Curb and gutter
- Pavement markings
- Sidewalks
- ADA crosswalk ramps
- Parkway & landscaping

The Perimeter Restoration Agreement must be executed prior to any Department of Transportation and Planned Development Part II review permitting. The Agreement shall reflect that all work must

Applicant 1140 W Eng LLC

Address 1140 West Eric Street, Chicago, Illinois

Introduced December 18, 2019 Plan Commission August 20, 2020

comply with current Rules and Regulations and must be designed and constructed in accordance with the Department of Transportation's Construction Standards for work in the Public Way and in compliance with the Municipal Code of Chicago Chapter 10-20. Design of said improvements should follow the Department of Transportation's Rules and Regulations for Construction in the Public Way as well as The Street and Site Plan Design Guidelines. Any variation in scope or design of public way improvements and restoration must be approved by the Department of Transportation.

- 4. This Plan of Development consists of 18 Statements; a Bulk Regulations Table; an Existing Land Use Map; an Existing Zoning Map; a Planned Development Property Line Boundary Map; a Site Plan; a Landscape Plan; and Building Elevations (North-West, South, North-East); Masonry Podium Façade Details; and Metal Panel Façade Detail prepared by FitzGerald Associates and dated August 20, 2020, submitted herein. In any instance where a provision of this Planned Development conflicts with the Chicago Building Code, the Building Code shall control. This Planned Development conforms to the intent and purpose of the Chicago Zoning Ordinance, and all requirements thereto, and satisfies the established criteria for approval as a Planned Development. In case of a conflict between the terms of this Planned Development Ordinance and the Chicago Zoning Ordinance, this Planned Development shall control.
- 5. The following uses are permitted in the area delineated herein as a Planned Development: Dwelling Units Above the Ground Floor, Lodging (including Hotel subject to future site plan approval (see Statement 17), Vacation Rental, and Shared Housing Unit), General and Limited Restaurant, Tavern, Outdoor Patio (at grade), General Retail, Food and Beverage Retail Sales, Liquor Sales, Medical Service, Office, Personal Service, incidental and accessory uses and accessory parking.
- 6. On-Premise signs and temporary signs, such as construction and marketing signs, shall be permitted within the Planned Development, subject to the review and approval of the Department of Planning and Development. Off-Premise signs are prohibited within the boundary of the Planned Development.
- 7. For purposes of height measurement, the definitions in the Chicago Zoning Ordinance shall apply. The height of any building shall also be subject to height limitations, if any, established by the Federal Aviation Administration.
- 8. The maximum permitted floor area ratio (FAR) for the Property shall be in accordance with the attached Bulk Regulations and Data Table. For the purpose of FAR calculations and measurements, the definitions in the Zoning Ordinance shall apply. The permitted FAR identified in the Bulk Regulations and Data Table has been determined using a net site area of 20,450 square feet and an FAR of 5.0.
- 9. Upon review and determination, Part II Review, pursuant to Section 17-13-0610, a Part II Review Fee shall be assessed by the Department of Planning and Development. The fee, as determined by staff at the time, is final and binding on the Applicant and must be paid to the Department of Revenue prior to the issuance of any Part II approval.
- 10. The Site and Landscape Plans shall be in substantial conformance with the Landscape Ordinance and any other corresponding regulations and guidelines, including Section 17-13-0800. Final landscape plan review and approval will be by the Department of Planning and Development. Any interim reviews associated with site plan review or Part II reviews, are conditional until final Part II approval.

Applicant 1140 W Ene LLC

1140 West Eric Street, Chicago Himois

Introduced December 18, 2019

Plan Commission — August 20, 2020

Address

- 11. The Applicant shall comply with Rules and Regulations for the Maintenance of Stockpiles promulgated by the Commissioners of the Departments of Streets and Sanitation, Assets, Information and Services, and Buildings, under Section 13-32-085, or any other provision of the Municipal Code of Chicago.
- 12. The terms and conditions of development under this Planned Development ordinance may be modified administratively, pursuant to Section 17-13-0611-A, by the Zoning Administrator upon the application for such a modification by the Applicant, its successors and assigns and, if different than the Applicant, the legal title holders and any ground lessors.
- 13. The Applicant acknowledges that it is in the public interest to design, construct and maintain the project in a manner which promotes, enables and maximizes universal access throughout the Property. Plans for all buildings and improvements on the Property shall be reviewed and approved by the Mayor's Office for People with Disabilities (MOPD) to ensure compliance with all applicable laws and regulations related to access for persons with disabilities and to promote the highest standard of accessibility.
- 14. The Applicant acknowledges that it is in the public interest to design, construct, renovate and maintain all buildings in a manner that provides healthier indoor environments, reduces operating costs and conserves energy and natural resources. The Applicant shall obtain the number of points necessary to meet the requirements of the Chicago Sustainable Development Policy, in effect at the time the Part II review process is initiated for each improvement that is subject to the aforementioned Policy and must provide documentation verifying compliance.
- 15. The Applicant acknowledges that it is the policy of the City to maximize opportunities for Minority and Women-owned Business Enterprises ("M/WBEs") and city residents to compete for contracts and jobs on construction projects approved through the planned development process. To assist the city in promoting and tracking such M/WBE and city resident participation, an applicant for planned development approval shall provide information at three points in the city approval process. First, the applicant must submit to DPD, as part of its application for planned development approval, an M/WBE Participation Proposal. The M/WBE Participation Proposal must identify the applicant's goals for participation of certified M/WBE firms in the design, engineering and construction of the project, and of city residents in the construction work. The city encourages goals of (i) 26% MBE and 6% WBE participation (measured against the total construction budget for the project or any phase thereof), and (ii) 50% city resident hiring (measured against the total construction work hours for the project or any phase thereof). The M/WBE Participation Proposal must include a description of the Applicant's proposed outreach plan designed to inform M/WBEs and city residents of job and contracting opportunities. Second, at the time of the Applicant's submission for Part II permit review for the project or any phase thereof, the Applicant must submit to DPD (a) updates (if any) to the Applicant's preliminary outreach plan, (b) a description of the Applicant's outreach efforts and evidence of such outreach, including, without limitation, copies of certified letters to M/WBE contractor associations and the ward office of the alderman in which the project is located and receipts thereof; (c) responses to the Applicant's outreach efforts, and (d) updates (if any) to the applicant's M/WBE and city resident participation goals. Third, prior to issuance of a Certificate of Occupancy for the project or any phase thereof, the Applicant must provide DPD with the actual level of M/WBE and city resident participation in the project or any phase thereof, and evidence of such participation. In addition to the forgoing, DPD may request such additional information as the department determines may be necessary or useful in evaluating the extent to which M/WBEs and

Applicant 1140 W. Ene LLC

1140 West Eric Street Chicago Illinois Additions

Introduced December 18, 2019 August 20, 2020.

Plan Commussion

city residents are informed of and utilized in planned development projects. All such information will be provided in a form acceptable to the Zoning Administrator. DPD will report the data it collects regarding projected and actual employment of M/WBEs and city residents in planned development projects twice yearly to the Chicago Plan Commission and annually to the Chicago City Council and the Mayor.

16. The Applicant acknowledges and agrees that the rezoning of the Property from B3-5 Community Shopping District to a Residential-Business Planned Development for construction of the Project triggers the requirements of Section 2-44-080 of the Municipal Code (the "Affordable Requirements Ordinance" or the "ARO"). The Applicant further acknowledges and agrees that the Property is located in the Near North/Near West Pilot Area, pursuant to Section 2-44-090 of the Municipal Code (the "Near North/Near West ARO Pilot Area Ordinance" or the "Pilot"). The Near North/Near West Pilot Area is divided into two zones: the Near North Zone and the Near West Zone. The Property is located in the Near North Zone. In the Near North Zone, pursuant to the ARO, the percentage of units in a residential housing project required to be affordable for a period of 30 years, whether rental or for-sale, is increased from 10% to 20%. Any developer of a residential housing project in the Near North Zone must provide the first 10% of units required to be affordable (the "First Units") either: (i) in the residential housing project, or (ii) with the approval of the commissioner of the Department of Housing ("DOH"), subject to the transition provisions of Section 2-44-040(c), in consultation with the commissioner of the Department of Planning and Development ("DPD") as appropriate, in an offsite location within two miles of the Property and in the same or a different higher income area or downtown district, or (iii) any combination of (i) and (ii). In addition, the developer must provide the second 10% of units required to be affordable (the "Additional Units") either: (i) in the residential housing project, or (ii with the approval of the commissioner of DOH (subject to the transition provisions of Section 2-44-040(c)), in consultation with the commissioner of DPD as appropriate, in an off-site location anywhere within the Near North/Near West Pilot Area, regardless of distance from the project or income area, or (iii) any combination of (i) and (ii). The project has a total of 113 housing units. As a result, the Applicant's affordable housing obligation is 23 affordable units (20% of 113, rounded up), consisting of 11 First Units and 12 Additional Units. Applicant has agreed to satisfy its affordable housing obligation by providing 6 (six) First Units in the rental building to be constructed in the Planned Development, and 5 (five) First Units and the Additional Units off-site or in the rental building to be constructed in the Planned Development, to be approved by the DOH in consultation with DPD as appropriate, as set forth in the Affordable Housing Profile Form attached hereto. In accordance with the ARO Pilot, the Applicant is required to lease the First Units to households earning up to 60% of the Chicago Primary Metropolitan Statistical Area median income ("AMI") at prices affordable to households at such income level, and the Additional Units to households earning up to 80% or 100% of AMI, as determined by rule and approved by the Commissioner at prices affordable to households at such income level. If the Applicant subsequently reduces (or increases) the number of housing units in the project, or elects to build a for-sale project instead of a rental project, or (with the Commissioner's approval) elects to construct off-site units instead of on-site units, the Applicant shall update and resubmit the Affordable Housing Profile Form to DOH for review and approval. DOH may adjust the requirements to reflect any such change without amending the Planned Development. Prior to the issuance of any building permits for any residential building in the Planned Development, including, without limitation, excavation or foundation permits, the Applicant must execute and record an affordable housing agreement in accordance with Section 2-44-080(L). The terms of the affordable housing agreement and any amendments thereto are incorporated herein by this reference. The Applicant acknowledges and agrees that the affordable housing agreement will be recorded against the Planned Development, or

Applicant 1140 W. Erie LLC

Address 1140 West Erie Street, Chicago, Illinois

Introduced December 18, 2019 Plan Commission August 20, 2020

the applicable portion thereof, and will constitute a lien against such property. The Commissioner may enforce remedies for any breach of this Statement 16, including any breach of any affordable housing agreement, and enter into settlement agreements with respect to any such breach, subject to the approval of the Corporation Counsel, without amending the Planned Development.

17. Prior to the Part II Approval (Section 17-13-0610 of the Chicago Zoning Ordinance) for the "Hotel Use" the Applicant shall submit a site plan and floor plans identifying which units will be converted to hotel use for review and approval by the Department of Planning and Development (DPD). Review and approval by DPD is intended to assure that specific development components substantially conform with the Planned Development (PD) and to assist the City in monitoring ongoing development.

No Part II Approval for the Hotel Use shall be granted until Site Plan approval has been granted. Following approval by DPD, the approved Site Plan Approval Submittals, supporting data and materials shall be made part of the main file and shall be deemed to be an integral part of the PD.

After approval of the Site Plan, changes or modifications to the plans may be made pursuant to the provisions of Statement 12. In the event of any inconsistency between approved plans and the terms of the PD, the terms of the PD shall govern. Any Site Plan Approval Submittals shall, at a minimum, provide the following information:

- fully-dimensioned site plan (including a footprint of the proposed improvements);
- fully-dimensioned floor plans indicating which units will be dedicated as a hotel use;
- fully-dimensioned building elevations;
- fully-dimensioned landscape plan(s);
- statistical information applicable to the site, including floor area, the applicable floor area ratio, uses to be established, building heights and setbacks;
- An updated traffic study; and,
- Approvals from CDOT, MOPD, and Fire.

Site Plan Approval Submittals shall include all other information necessary to illustrate substantial conformance to the PD.

18. This Planned Development shall be governed by Section 17-13-0612. Should this Planned Development ordinance lapse, the Zoning Administrator shall initiate a Zoning Map Amendment to rezone the property to the B3-5 Community Shopping District.

RESIDENTIAL-BUSINESS PLANNED DEVELOPMENT NO. ______BULK REGULATIONS AND DATA TABLE

Gross Site Area (st): 57,820

Area of Public Rights-of-Way (sf): 37,370

Net Site Area (sf): 20,450

Maximum Floor Area Ratio: 5.0

Maximum Permitted Dwelling Units: 113

Maximum Permitted Dwelling Units and

Hotel Keys: 113*

Minimum Off-Street Parking Spaces: 29

Minimum Off-Street Loading Spaces: 1 (10'x25')

· Minimum Number of Bicycle Parking

Spaces:

93

Maximum Building Height:

108

Minimum Setbacks:

In accordance with plans

Applicant 1140 W Fire LLC

Address 1140 West Frie Street Chicago Himois

Introduced December 18, 2019 Plan Commission August 20, 2020

^{*} Hotel Use must be approved through Site Plan Approval (see Statements 5 & 17) The total number of combined Dwelling Units and Hotel Keys shall not exceed 113

2015 Affordable Housing Profile Form (AHP)

Submit_this form for projects that are subject to the 2015 ARO (all projects submitted to City Council after October 13, 2015). More information is online at www.cityofchicago.org/ARO.

This completed form should be returned to: Kara Breems, Department of Planning & Development (DPD), 121 N. LaSalle Street, Chicago, IL 60602. E-mail: kara-breems@cityofchicago.org Date: 6/15/2020 FINAL FOR **DEVELOPMENT INFORMATION PUBLICATION** Development Name: Inspire West Town Development Address: 1140 W Erie St Zoning Application Number, if applicable: Ward: 27 If you are working with a Planner at the City, what is his/her name? Planned Development (PD) City Land Type of City Involvement check all that apply Financial Assistance Transit Served Location (TSL) project Zoning increase REQUIRED ATTACHMENTS: the AHP will not be reviewed until all required docs are received V ARO Web Form completed and attached - or submitted online on ARO "Affordable Unit Details and Square Footage" worksheet completed and attached (Excel) If ARO units proposed, Dimensioned Floor Plans with affordable units highlighted are attached (pdf) If ARO units proposed are off-site, required attachments are included (see next page) If ARO units are CHA/Authorized Agency units, signed acceptance letter is attached (pdf) **DEVELOPER INFORMATION** Developer Name 1140 W Erie LLC **Developer Contact Damon Dance** Developer Address 350 W Hubbard St., Unit 450 312-229-5929 Email ddance@bondcompanies.com Developer Phone Attorney Name Katie Jahnke Dale Attorney Phone 312-368-2153 **TIMING** **this is a Preliminary AHP. 11/1/2020 Estimated date marketing will begin See page 3 on the web form 8/1/2020 Estimated date of building permit* for more information. Estimated date ARO units will be complete 10/1/2020 *note that the in-lieu fee and recorded covenant are required prior to the issuance of any building permits, including the foundation permit PROPOSED UNITS MEET REQUIREMENTS (to be executed by Developer & ARO Project Manager) Justin Roc 6/29/2020 Justin Root Date Revised 8/5/2020 6/29/2020 Date Developer/Project Manager





ARO Web Form

FINAL FOR PUBLICATION

Applicant Contact Information

Name: Damon Dance

Email: ddance@bondcompanies.com

Development Information

Address Submitted Date: 08/04/2020

Number From: 1140

Number To: N/A Direction: W

Street Name: Erie Postal Code: 60642

Development Name

Inspire West Town

Are you rezoning to downtown?: No

Is your project subject to the ARO Pilots?: PILOTS APPLY

Information

Ward: 27 ARO Zone: Higher Income Pilot Area: Near North

Details

ARO trigger: Zoning change and planned development

Total units: 113

Development type Rent Date submitted: 08/04/2020

Requirements

First ARO Units: 11 Additional ARO Units: 12

How do you intend to meet your ARO obligation for the First ARO Units?

On-Site: 6 Off-Site: 5

On-Site to CHA or Authorized agency 0 Off-Site to CHA or Authorized agency 0

Total Units 11

Off-Site Unit Information for First ARO Units

Address

FINAL FOR **PUBLICATION**

Will the Off-Site Units be for Rental or For-Sale? Rent

Number: 2213

Direction: W

Street Name: Washington

Postal Code: 60612

Information

Zone of Off-site Units: Higher Income

Pilot Area: Near West

Ward of Off-site Units: 27

Distance to Primary Development: 1.5 Miles Off-site Administrative Fee: 25000

How do you intend to meet your ARO obligation for the Additional ARO Units?

Will the Units be 80% AMI or 100% AMI: 100% AMI

On-Site: 0

Off-Site: 4

On-Site to CHA or Authorized agency: 0

Off-Site to CHA or Authorized agency: 0

Total Units: 4

Off Site Unit Information for Additional ARO Units

Will the Off-Site Units be for Rental or For-Sale? Rent

Address

Number: 3639

Direction: W

Street Name: Iowa

Postal Code: 60651

Information

Zone of Off-site Units: Low / Moderate Income

Pilot Area: Near West

Ward of Off-site Units:

27

Distance to Primary Development: 3.2 Miles

Off-site Administrative Fee: 20000

Addresses provided above are preliminary and incomplete in nature and may not reflect the final location(s) of some/all Off-site units. All Off-site units are to be approved by DOH prior to the execution of the Affordable Housing Agreement, which precedes construction at either the Triggering Project or any Off-site project.

THIS IS A PRELIMINARILY APPROVED AHP, WHICH WILL BE REVISED WHEN FURTHER PROJECT DETAILS ARE DETERMINED.



ARO Web Form

FINAL FOR PUBLICATION

Applicant Contact Information

Name: Damon Dance

Email: ddance@bondcompanies.com

Development Information

Address Submitted Date: 08/04/2020

Number From: 1140

Number To: N/A Direction: W

Street Name: Erie Postal Code: 60642

Development Name

Inspire West Town

Are you rezoning to downtown?: No

Is your project subject to the ARO Pilots?: PILOTS APPLY

Information

Ward: 27 ARO Zone: Higher Income

Pilot Area: Near North

Details

ARO trigger: Zoning change and planned development

Total units: 113

Development type: Rent Date submitted: 08/04/2020

Requirements

First ARO Units: 11 Additional ARO Units: 12

How do you intend to meet your ARO obligation for the First ARO Units?

On-Site: 6 Off-Site: 5

On-Site to CHA or Authorized agency: 0 Off-Site to CHA or Authorized agency. 0

Total Units 11

Off-Site Unit Information for First ARO Units

Address

Will the Off-Site Units be for Rental or For-Sale? NONE

Number: 2213

Direction: W

Street Name: Washington

Postal Code: 60612

Information

Zone of Off-site Units: Higher Income

Pilot Area: Near West

Ward of Off-site Units: 27

FINAL FOR

PUBLICATION

Distance to Primary Development: 1.5 Miles Off-site Administrative Fee: 25000

How do you intend to meet your ARO obligation for the Additional ARO Units?

Will the Units be 80% AMI or 100% AMI: 100% AMI

On-Site: 0

Off-Site: 6

On-Site to CHA or Authorized agency: 0

Off-Site to CHA or Authorized agency: 0

Total Units: 6

Off Site Unit Information for Additional ARO Units

Will the Off-Site Units be for Rental or For-Sale? Rent

Address

Number: 3121

Direction: W

Street Name: Monroe

Postal Code: 60612

Information

Zone of Off-site Units: Low / Moderate Income

Pilot Area: Near West

Ward of Off-site Units:

27

Distance to Primary Development: 2.6 Miles

Off-site Administrative Fee: 30000

Addresses provided above are preliminary and incomplete in nature and may not reflect the final location(s) of some/all Off-site units. All Off-site units are to be approved by DOH prior to the execution of the Affordable Housing Agreement, which precedes construction at either the Triggering Project or any Off-site project.

THIS IS A PRELIMINARILY APPROVED AHP, WHICH WILL BE REVISED WHEN FURTHER PROJECT DETAILS ARE DETERMINED.



ARO Web Form

FINAL FOR PUBLICATION

Applicant Contact Information

Name: Damon Dance

Email: ddance@bondcompanies.com

Development Information

Address Submitted Date: 08/04/2020

Number From: 1140

Number To: N/A Direction: W

Street Name: Erie Postal Code: 60642

Development Name
Inspire West Town

Are you rezoning to downtown?: No

Is your project subject to the ARO Pilots?: PILOTS APPLY

Information

Ward: 27 ARO Zone: Higher Income ` Pilot Area: Near North

Details

ARO trigger: Zoning change and planned development

Total units: 113

Development type. Rent Date submitted: 08/04/2020

Requirements

First ARO Units, 11 Additional ARO Units, 12

How do you intend to meet your ARO obligation for the First ARO Units?

On-Site: 6 Off-Site: 5

On-Site to CHA or Authorized agency: 0 Off-Site to CHA or Authorized agency: 0

Total Units: 11

Off-Site Unit Information for First ARO Units

Address

FINAL FOR **PUBLICATION**

Will the Off-Site Units be for Rental or For-Sale? Rent

Number: 2213

Direction: W

Street Name: Washington

Postal Code: 60612

Information

Zone of Off-site Units: Higher Income

Pilot Area: Near West

Ward of Off-site Units: 27

Distance to Primary Development: 1.5 Miles Off-site Administrative Fee: 25000

How do you intend to meet your ARO obligation for the Additional ARO Units?

Will the Units be 80% AMI or 100% AMI: 100% AMI

On-Site: 0 Off-Site: 4

On-Site to CHA or Authorized agency: 0

Off-Site to CHA or Authorized agency: 0

Total Units: 4

Off Site Unit Information for Additional ARO Units

Will the Off-Site Units be for Rental or For-Sale? Rent

Address

Number: 634

Direction: N

Street Name: Sawyer

Postal Code: 60624

Information

Zone of Off-site Units: Low / Moderate Income

Pilot Area: Near West

Ward of Off-site Units:

27

Distance to Primary Development: 2.7 Miles

Off-site Administrative Fee: 20000

Addresses provided above are preliminary and incomplete in nature and may not reflect the final location(s) of some/all Off-site units. All Off-site units are to be approved by DOH prior to the execution of the Affordable Housing Agreement, which precedes construction at either the

Triggering Project or any Off-site project.

THIS IS A PRELIMINARILY APPROVED AHP, WHICH WILL BE REVISED WHEN

FURTHER

PROJECT DETAILS ARE DETERMINED.

FINAL FOR PUBLICATION Zoning Application rumber, if applicable

4	
- 1	Ų
1	
-	ä
4	
-	•
- 2	=
- 2	Ľ
	٥
- 1	۴
- 7	ñ
- 6	ú
- 3	۹
- 1	_
	4
- 3	Ξ
	5
- 3	•
C)
c	5
•	ζ
٦	o
- 5	Ļ
- 7	ï
- 7	Ď
- 6	٥
- 1	5
	•
4	5
- 3	5
- 2	•
	4
- 7	5
- 5	Ψ
- 6	3
- 3	=
- 0	•
5	į
•	4

	(C)	***************************************			Indrie Still 102	County Application House, II application				i
	ket Kate Units	First Affordable Units		Additional Affordable Units	· · · · · · · · · · · · · · · · · · ·	Address		::		
Parking	Yes The Yes				. e.s. Is this a	Is this a Fer Sa'e or Rental Project?	Rental			_
Laundry	Yes *** Yes	Yes 🌋 💸 💸	Yes	18 1 1 1 1 1 1 1 1 1 1 1 1 1 1 1 1 1 1	If a For Sale Proj	If a For Sale Project, will you offer ARO units				
Appliances 🎇 🚿 🎇	* : * * : * * : * * : * * : * * : * * : * * : * * : * * : * * : * : * : * : * : * : * : * : * : * : * : * : * * :		1. 新 3. 198 克克	\$ 155M 33 33	& Ant-cipate	Anticipated average psfireht/phiceP+	53.50			
Refrigerator age/EnergyStar/make/model/color	new/yes/GE/TBD/SS	new/yes/GE/TBD/SS	new	new/yes/GE/TBD/SS		Total Units in Project	113			
Dishwasher						First Units (10% of	::	Will First Units be on-site or off-site? noth	If off-site, what is section?	2215 W Wa
age/EnergyStar/make/model/color	new/yes/GE/TBD/SS	new/yes/GE/TBD/SS	new	//es/GE/TBD/SS		Additional Units (20% of total, less number of "First Units")	, 21	Additional Units be On-sire or off-site?	If off-suc,	
Stove/Oven		li]	
age/EnergyStar/make/model/color	new/yes/GE/TBD/SS	new/yes/GE/TBD/SS	🌞 🔅 🐇	new/yes/GE/TBD/SS						
Microwave					·					
age/EnergyStar/make/model/color	new/yes/GE/TBD/SS	new/yes/GE/TBD/SS	wau 💮 💮 new	new/yes/GE/T8D/SS						
Bathroom(s) how many?	1:2 full baths	I full bath	1,60	(full bath)	* .					
Half bath rull bath?				60s v.1						
Kitchen countertops molenal	Quartz	Granite	Granite	111e						
Flooring material	IVI	Wood	роо/Л	po						
HVAC	Yes	Yes 125	Yes		Γ					
Other				4 1 1 1 1 1 1 1 1 1 1 1 1 1 1 1 1 1 1 1	П					
			Summary							
	2. \$300 C	の tex tayretu.	.91	AE		First ARO Units		Additional ARO Units	343	
unitype	how many?	% Ofto:al		o ave square focuse	how % citotal	avg affordable		3ve letat to %	affordable	
	発展で				meny>•	footage	many?•			
studio	6 1111	10%		434 % %	. 4 . 36%	623	0	#VALUE! #DIV/01	+	
pec-euo	1.5° 14.2° 1.3	· 47% : 47% ::	(B)		. 2 18%		7	33% 522	-	
ped-owt	d 54	(2) 5609 1 1 1 1 1 1 1 1 1 1 1 1 1 1 1 1 1 1 1	**************************************	ÿ	5 45%	\perp			L	
three-bed	d 2	380	¥,	A 0, 1,232	0 #אארחבי	E1 #DIV/01 #DIV/01	9	50% 1,173	9536	

Erie an	d Ogde	n Buildir	ng Sum	mary - (Erie and Ogden Building Summary - (06/16/20)												Į	-
Gross		Net		ž		ĭ				Dwelling Unit	ŧ					Parking	Other	
Areas		Rentable		Support		Non FAR				Counts						Counts	Statistics	
		Areas		Areas		Areas.			-									
Gross	FAR-	Dwelling	Retail		Amanity Common												Floci	155
Area	Area	Area.	Area	Area	Area	Parking	Roof	Balcony	Outdoor Amenity	Studio	Conv	1 Bed	2 Bed	3 Beg	Total		Misself	Height Average
255					255		12.590								1		18.55	_
12,802	12.802	9,434		1,316	2.052			53	786	C	62	2	ń	~	1,2		10 33	3.86
13.535	13,535	11,624			1,911			180		2	0	4	œ	c	1.		11.33	2
13,535	13 535	11,624			1,911			180		2	3	*3	αn	Ö	1.5		10.23	Agd
13.535	13,535	11,624			1,911			180		2	ç	7	ac)	9	1.5		10.33	634
13.535	13.535	11,624			1,911			180		2	3	-7	60	6	1.		10.33	i-eq
13,535	13,535	11,624			1,911			180		7	3	*1	ю	ວ	:3		EE 01	Ã
13,535	13,535	11,373			2,162			1,193	4.293	3	2	2	6	0	3;		10 33	5.
17,942	8 035		1 375	1,802	.4,855	206'6								-		20	18 90	
											-							
112,209	102,047	78,927	1,375	3,118	18,882	5,907			5,079	13	20	24	54	2	113	29	106.31	869
	5.0	5 0 FAR based or	on 20,450 sf site area	Site area						12%	18%	21%	48%	2%2				
	102,250	MAX FA	AR Allowed			•		Ţ	TOTAL BED COUNT	13	20	24	108	9	171			
1																		

Figor Floor

Measured from

Extenor face of exterior wall

Corrudor face of corrudor wall

Center of demising wall (maximum of 12 inches)

Shalf face of shalf wall (maximum of 12 inches)

1140 W Tre . LC

FitzGerald

0000

ERIE & OGDEN Section 1 Acres 6


BUILDING SUMVA IN

ERIE & OGDEN A RESTANDA PROPERTY OF SERVICE SERVICES

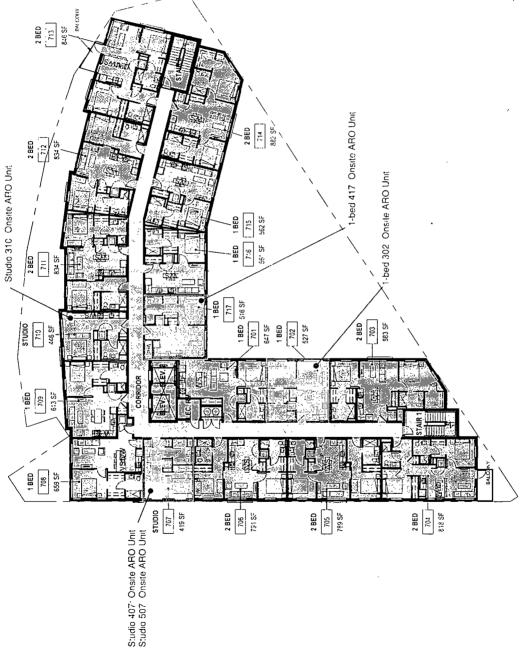
FitzGerald

1'40 WineliC

FitzGerald



ERIE & OGDEN



FitzGerald

1.40 W (::e (!C

1140 W. Fne L.C

FitzGerald

Planned Development No. - FINAL FOR PUBLICATION



Applicant

1140 W Erie LLC

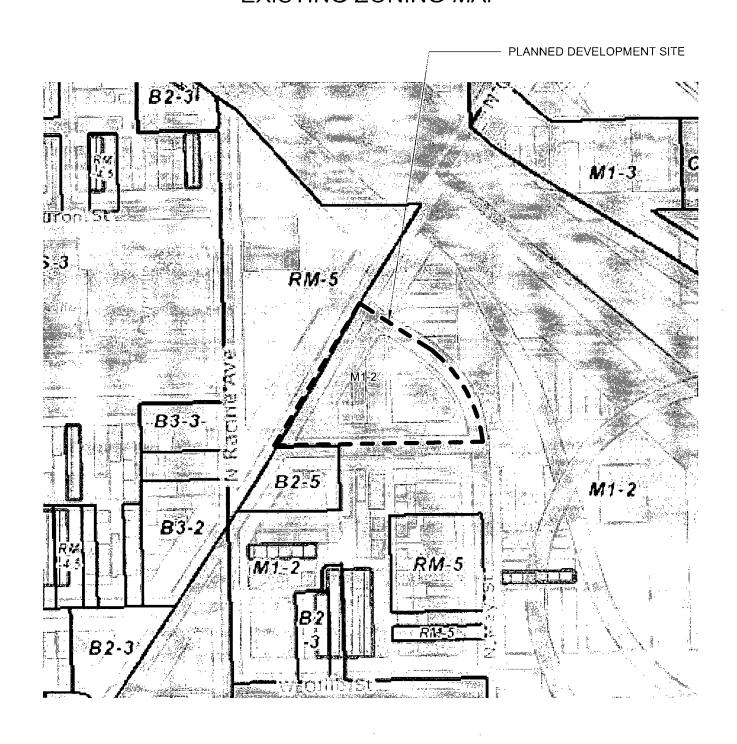
Address:

1140 W. Erie Street

Introduced CPC Date



Planned Development No. - FINAL FOR PUBLICATION EXISTING ZONING MAP

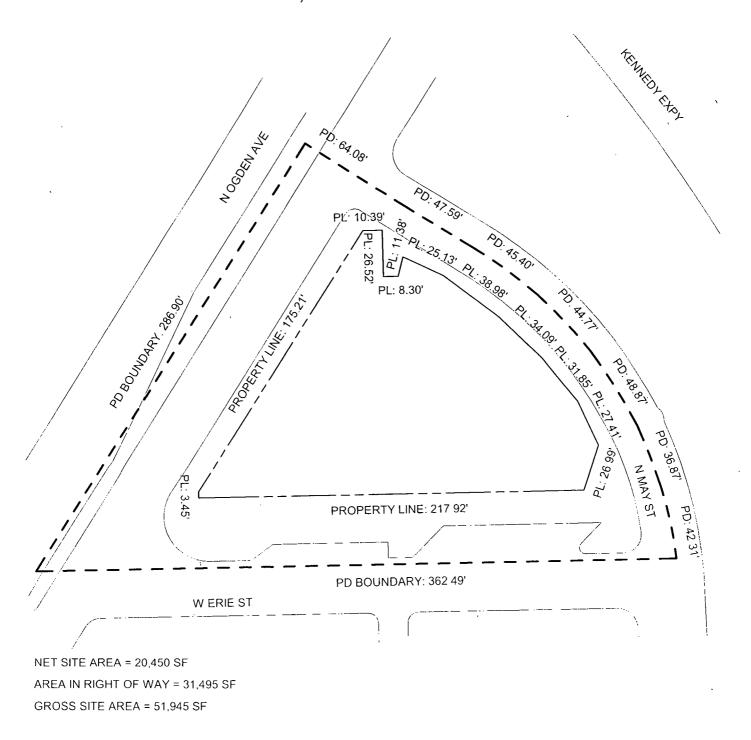


Applicant Address.

1140 W Erie LLC 1140 W Erie Street

Introduced CPC Date

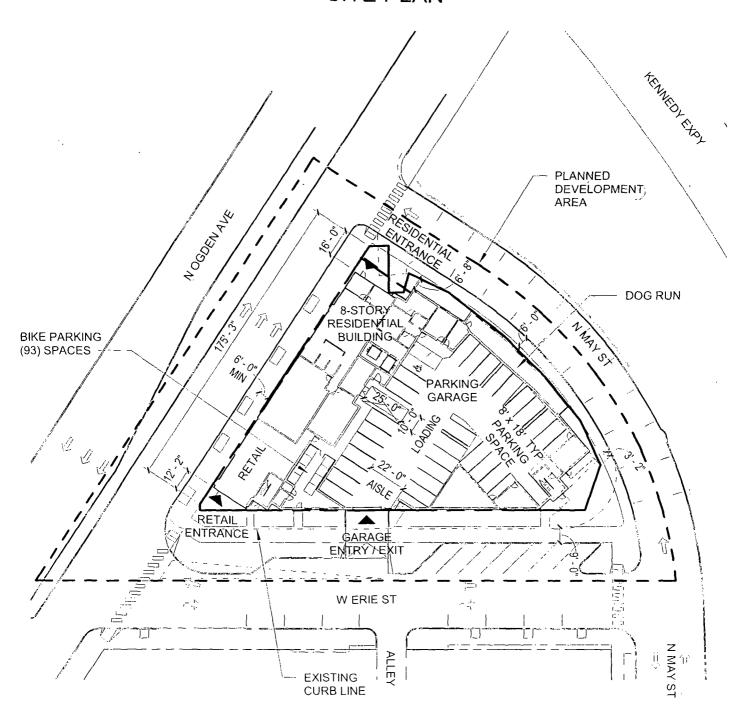
Planned Development No. - FINAL FOR PLANNED DEVELOPMENT PROPERTY PUBLICATION LINE, BOUNDARY MAP



Applicant Address 1140 W Erie LLC 1140 W Erie Street

Introduced CPC Date.

Planned Development No. - FINAL FOR PUBLICATION

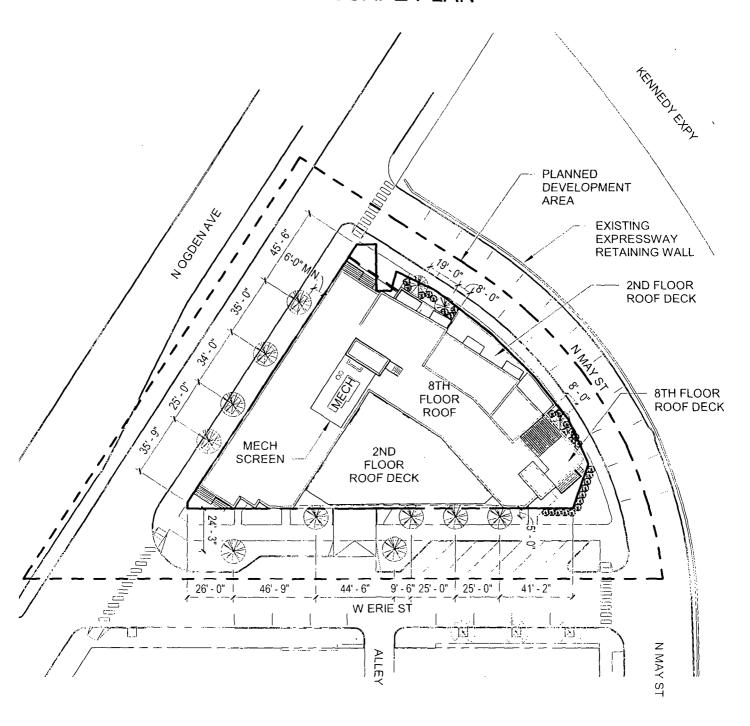


Applicant Address 1140 W Erie LLC 1140 W Erie Street

Introduced CPC Date:



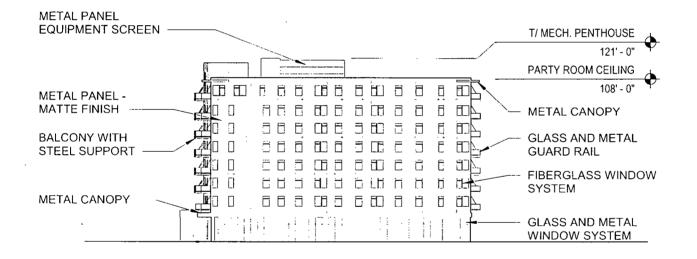
Planned Development No. - FINAL FOR PUBLICATION



Applicant Address 1140 W Erie LLC 1140 W. Erie Street

Introduced CPC Date

Planned Development No. - FINAL FOR PUBLICATION NORTH-WEST ELEVATION



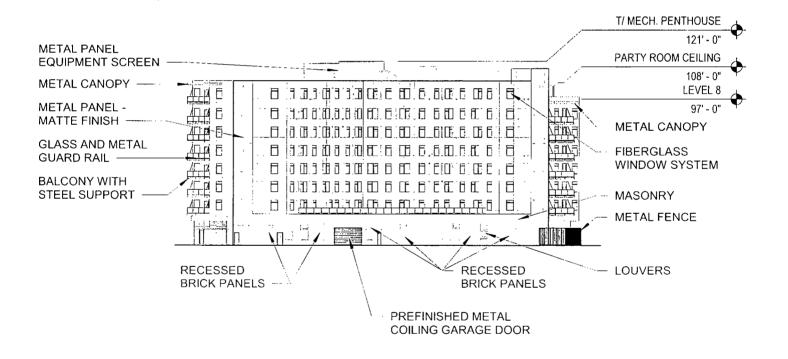
Applicant Address:

1140 W Erie LLC 1140 W. Erie Street

Introduced CPC Date



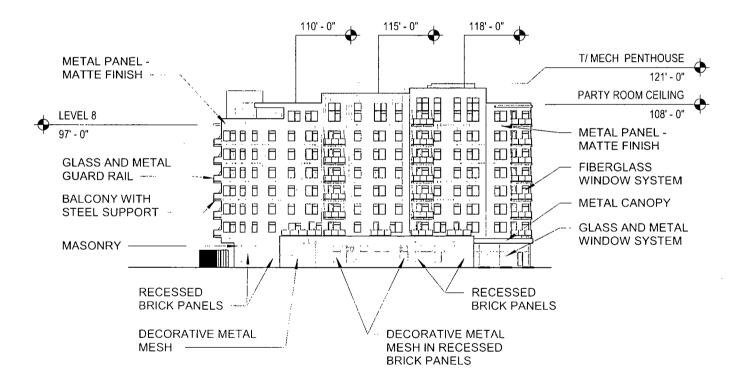
Planned Development No. - FINAL FOR PUBLICATION



Applicant. Address 1140 W Erie LLC 1140 W. Erie Street

Introduced CPC Date

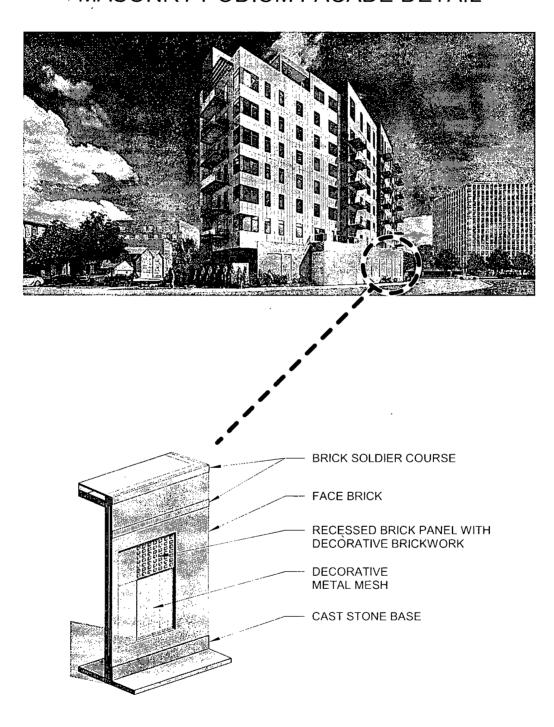
Planned Development No. - FINAL FOR PUBLICATION



Applicant. Address 1140 W Erie I.LC 1140 W Erie Street

Introduced CPC Date

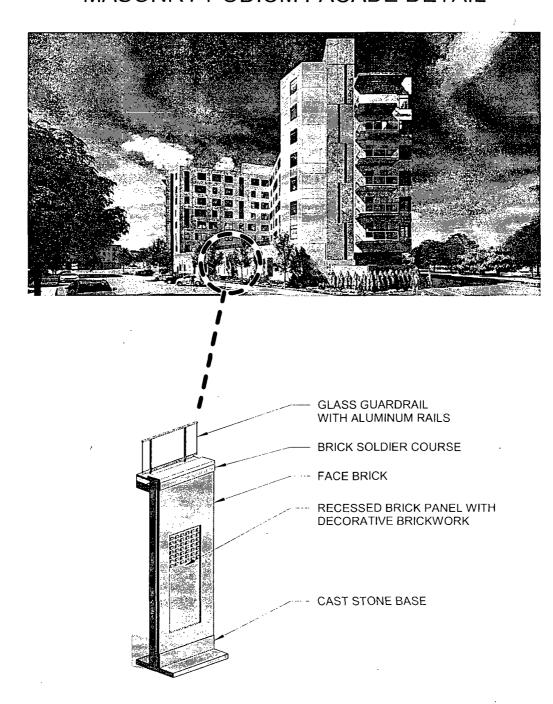
Planned Development No. - FINAL FOR PUBLICATION MASONRY PODIUM FACADE DETAIL



Applicant Address 1140 W Erie LLC 1140 W Erie Street

Introduced CPC Date

Planned Development No. - FINAL FOR PUBLICATION MASONRY PODIUM FACADE DETAIL




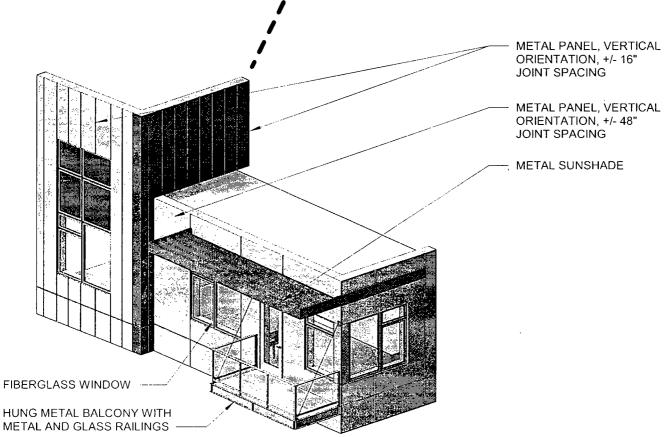
Applicant Address:

1140 W Erie LLC 1140 W Erie Street

Introduced CPC Date

Planned Development No. - FINAL FOR PUBLICATION METAL PANEL FACADE DETAIL





Applicant Address 1140 W Erie LLC 1140 W Erie Street

Introduced CPC Date

TO: Clerk



Application Number: 20296

DEPARTMENT OF PLANNING AND DEVELOPMENT CITY OF CHICAGO

MEMORANDUM

To: Alderman Tom Tunney

Chairman, City Council Committee on Zoning

From:

Maurice D. Cox

Chicago Plan Commission

Date: August 20, 2020

Re: Proposed Residential-Business Planned Development – 1140 W. Eric St.

On August 20, 2020, the Chicago Plan Commission recommended approval of the proposed Residential-Business Planned Development, submitted by 1140 W. Erie LLC. The Applicant proposes to rezone the property from M1-2 (Limited Manufacturing/Business Park District) to B3-5 (Community Shopping District) prior to establishing a planned development to construct a 108'-tall building containing 113 residential units, ground floor retail and commercial uses, hotel use, and 29 accessory parking spaces. A copy of the proposed ordinance, planned development statements, bulk table and exhibits are attached. I would very much appreciate your assistance in having this introduced at the next possible City Council Committee on Zoning.

Also enclosed is a copy of the staff report to the Plan Commission which includes the Department of Planning and Development, Bureau of Zoning recommendation and a copy of the resolution. If you have any questions in this regard, please do not hesitate to contact Emily Thrun at 312-744-0756.

Cc: PD Master File (Original PD, copy of memo)