

## City of Chicago



O2020-4582

# Office of the City Clerk

**Document Tracking Sheet** 

**Meeting Date:** 

9/9/2020

Sponsor(s):

Misc. Transmittal

Type:

Ordinance

Title:

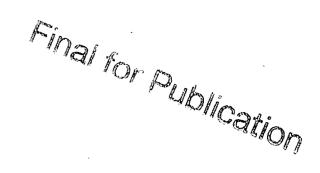
Zoning Reclassification Map No. 5-K at 4437 W Armitage

Ave - App No. 20487T1

**Committee(s) Assignment:** 

Committee on Zoning, Landmarks and Building Standards

#### **ORDINANCE**



Be It Ordained by the City Council of the City of Chicago:

SECTION 1. Title 17 of the Municipal Code of Chicago, the Chicago Zoning Ordinance, Is hereby amended by changing all of the C1-1 Neighborhood Commercial District symbols and indications as shown on Map Number 5-k in the area bounded by:

West Armitage Avenue: North Kenneth Avenue: a public alley next south of and parallel to West Armitage Avenue, and a line 49.5 feet west of and parallel to North Kenneth Avenue,

to those of a C1-1 Neighborhood Commercial District

Section 2. This ordinance takes effect after its passage and approval.

Common Property Address: 4437 W Armitage Avenue, Chicago, IL 60639

#### TYPE 1 ZONING AMENDMENT APPLICATION

### 4437 WEST ARMITAGE CHICAGO, ILLINOIS 60639

1. APPLICANT REQUESTS TO CHANGE FROM C1-1 TO C1-1 TO REMODEL AND CONVERT A VACANT COMMERICAL 1 STORY BUILDING TO A RETAIL LIQUOR STORE WITH INTERIOR TAVERN SPACE. THIS ZONING AMENDMENT IS A MANDATORY TYPE 1 IN ORDER TO ALLOW AN ARCHITECTUAL REDESIGN TO CONTRUCT A NEW 1 STORY COMMERICAL BUILDING.

Final for Fublication

(a) F.A.R. = 0.59

LOT AREA 6187.5/ Building Size 3641 SQ. FT.

(b) DENSITY

Not Applicable-No Residential

(c) OFF STREET PARKING

5 Parking Spaces

(d) SETBACKS:

Front: 19 Feet 7 Inches

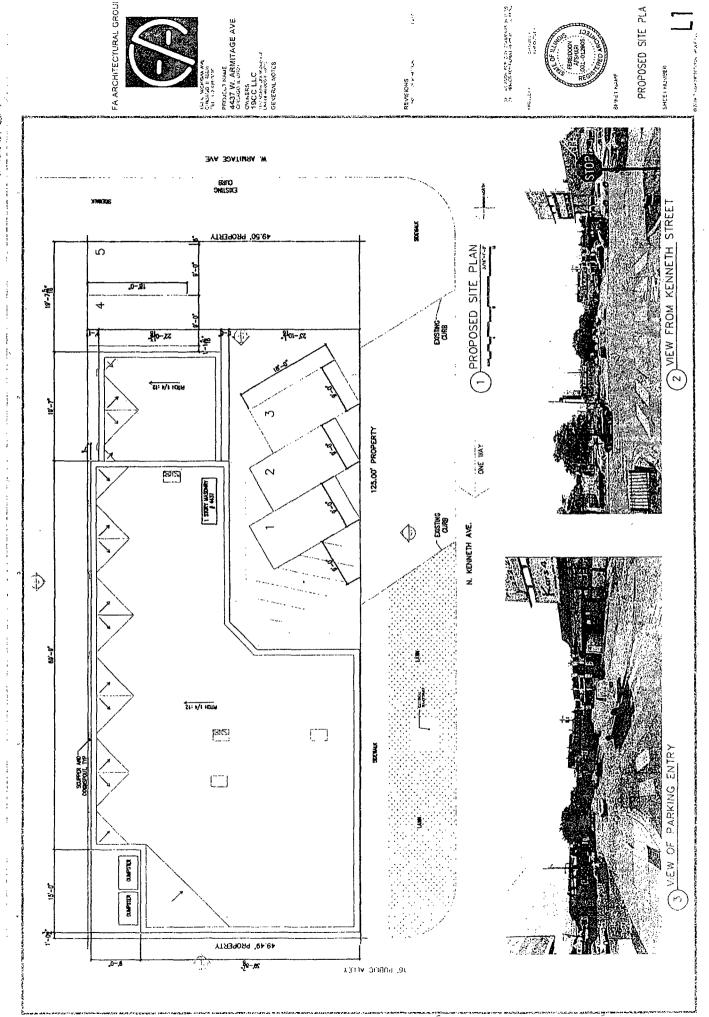
Rear: Zero

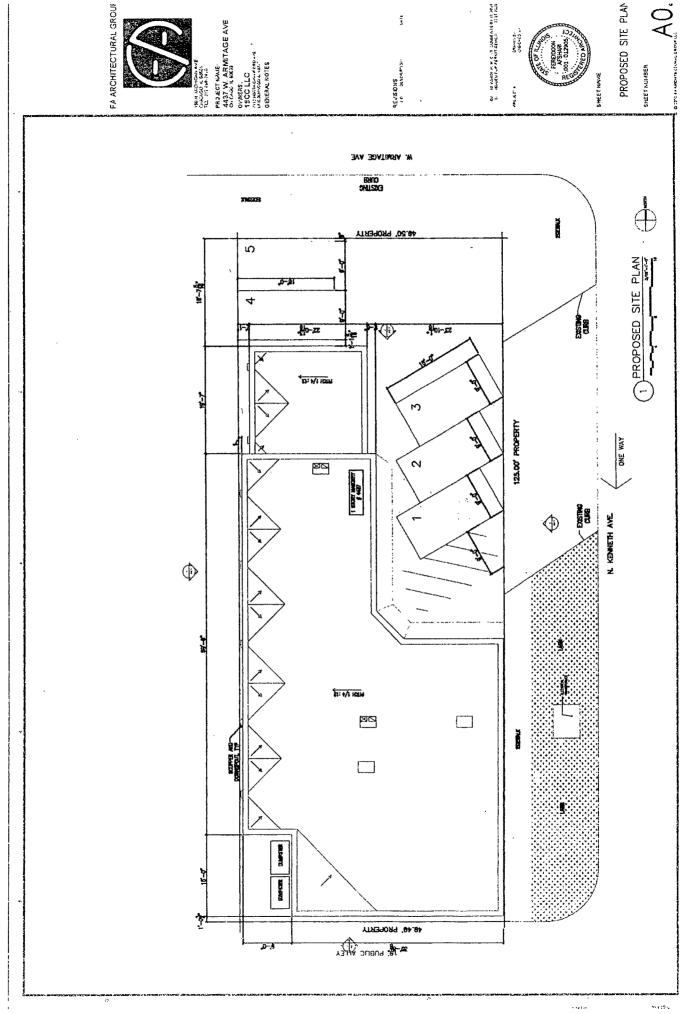
Side: West Zero

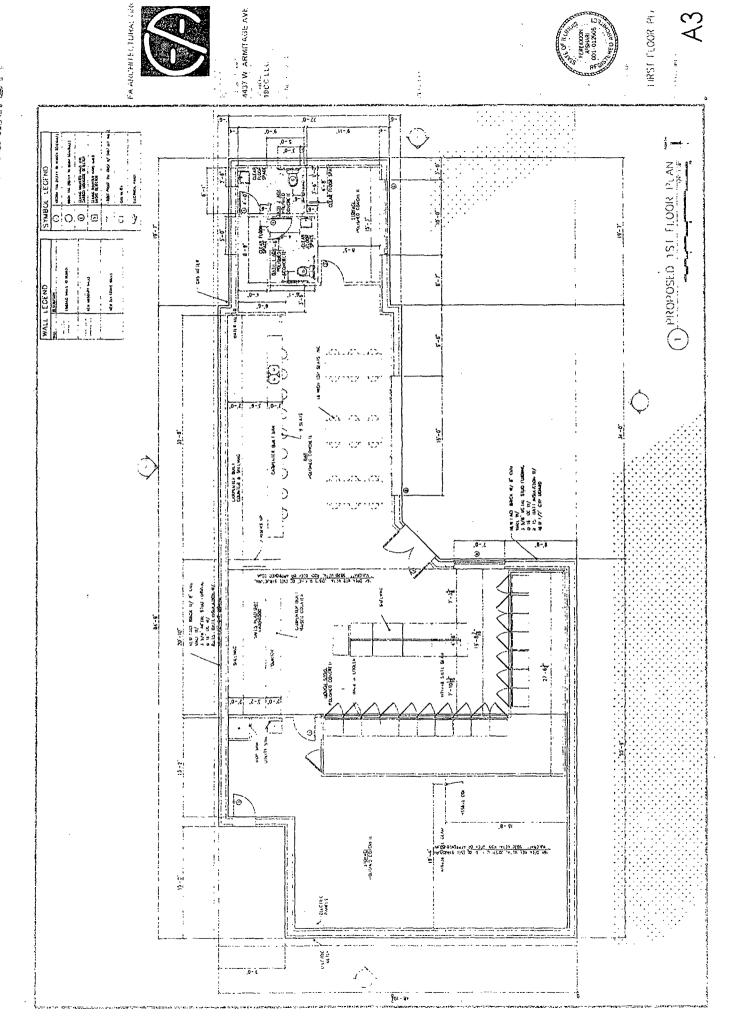
East Zero

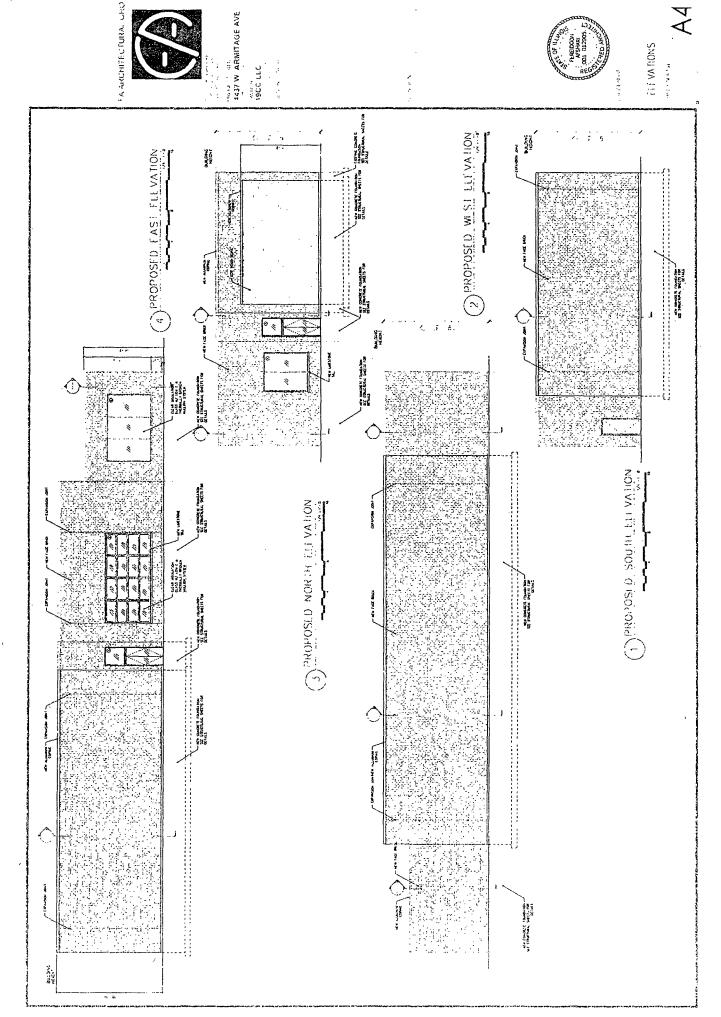
(e) BUILDING HEIGHT:

 $19' - 3 \frac{1}{2}"$ 









FA ARCHITECTURAL GROS

437 W. ARMITAGE AVE

Ž2 · 6.



WALL SITCHONS

() TYP MASONRY WALL SECTION

(2) WALL SECTION @ FROM

では世帯