

# City of Chicago

# Office of the City Clerk

## **Document Tracking Sheet**



O2021-1211

Meeting Date:

Sponsor(s):

Type:

Title:

Committee(s) Assignment:

3/24/2021

Misc. Transmittal

Ordinance

Zoning Reclassification Map No. 1-G at 1358 W Ohio St -App No. 20664T1 Committee on Zoning, Landmarks and Building Standards

## $\underline{O \ R \ D \ I \ N \ A \ N \ C \ E}$

### BE IT ORDAINED BY THE CITY COUNCIL OF THE CITY OF CHICAGO:

SECTION 1. Title 17 of the Municipal Code, the Chicago Zoning Ordinance,

be amended by changing all the RS-3 Residential Single-Unit (Detached House) District

symbols and indications as shown on Map No.1-G in the area bounded by

a line 72 feet north of and parallel to West Ohio Street; the Public Alley next east of and parallel to North Noble Street; West Ohio Street; and a line 83 feet east of and parallel to North Noble Street;

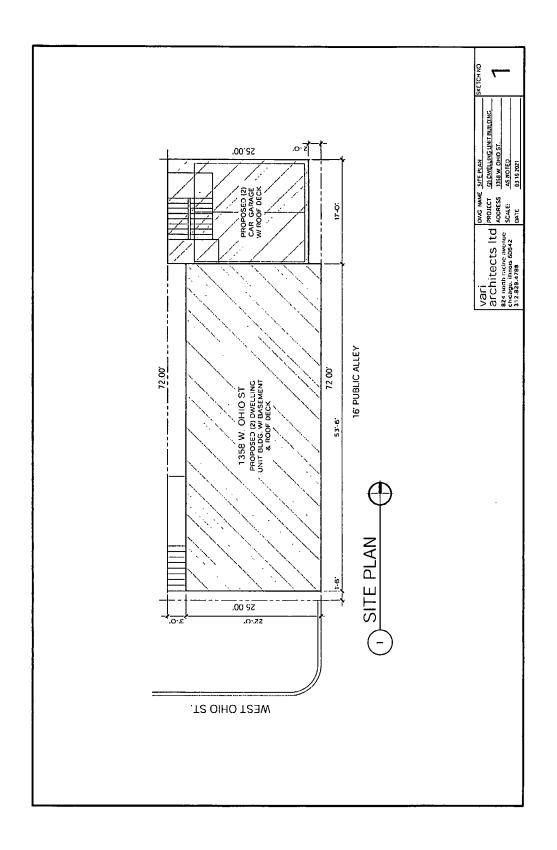
to those of an RM5 Residential Multi-Unit District is hereby established in the area above described.

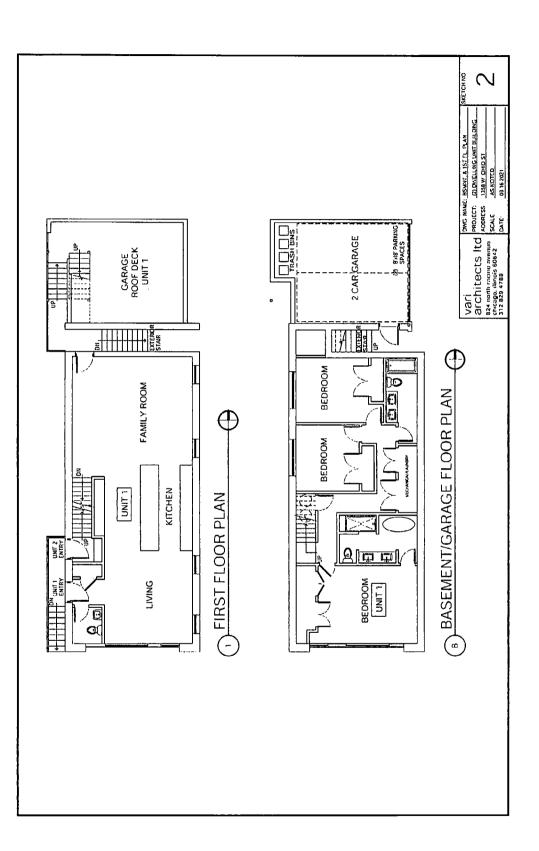
**SECTION 2.** This ordinance shall be in force and effect from and after its passage and due publication.

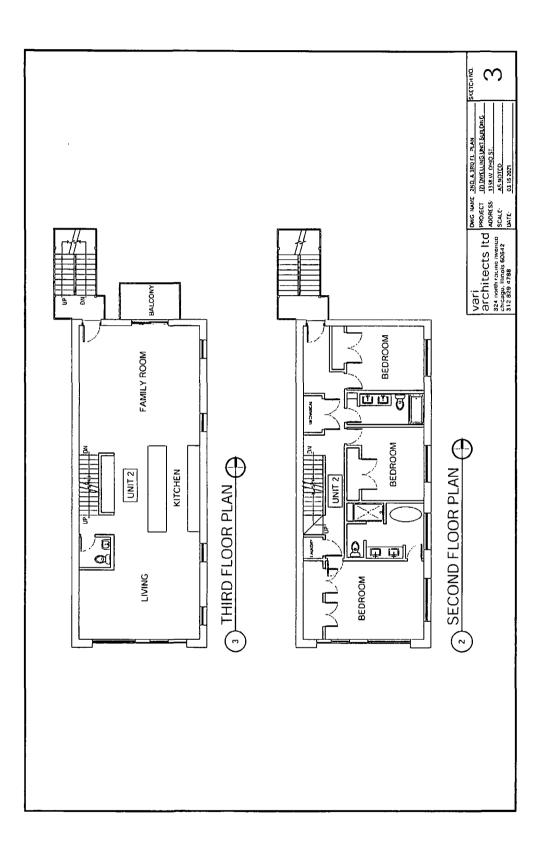
Common Address of Property: 1358 W. Ohio Street

### ZONING NARRATIVE FOR 1358 W. OHIO STREET, CHICAGO, IL 60642 TYPE 1 NARRATIVE AND PLANS

Use:	Proposed three-story residential building with a penthouse containing two (2) dwelling units and on-site parking for two (2) cars.
Project's Floor Area:	1.99
Project's Density:	2 Dwelling Units, 900 SF.
Parking:	Proposed two-car garage.
Setbacks:	Front: 1'-6" (average front setback)
	Rear: 17'-0"
	Side Setbacks:
	<ul> <li>East Side Setback: 0'</li> <li>West Side Setback: 3'-0"</li> </ul>
Building Height:	45'-0"







ï١

