

### City of Chicago



SO2021-317

### Office of the City Clerk

**Document Tracking Sheet** 

**Meeting Date:** 1/27/2021

Sponsor(s): Misc. Transmittal

Type: Ordinance

Title: Zoning Reclassification Map No. 1-F at 640 W Washington

Blvd - App No. 20594

Committee(s) Assignment: Committee on Zoning, Landmarks and Building Standards

### BE IT ORDAINED BY THE CITY COUNCIL OF THE CITY OF CHICAGO:

**SECTION 1.** That the Chicago Zoning Ordinance be amended by changing all of the DX-7 Mixed-Use District symbols and indications as shown on Map 1-F in the area bounded by:

West Court Place, North Desplaines Street, West Washington Boulevard, the east right of way line of the John F. Kennedy Expressway,

to those of a Business-Residential Planned Development which is hereby established in the area above described, subject to such use and bulk regulations as are set forth in the Plan of Development herewith attached and made a part thereof and to no others.

**SECTION 2.** This Ordinance shall be in force and effect from and after its passage and due publication.

Address:

640-664 W. Washington Blvd.

100-114 N. Desplaines St. 641-661 W. Court Pl.

### BUSINESS-RESIDENTIAL PLANNED DEVELOPMENT NO. PLANNED DEVELOPMENT STATEMENTS

- 1. The area delineated herein as Business-Residential Planned Development Number (the "Planned Development") consists of approximately 35,667 square feet of net site area which is depicted on the attached Planned Development Boundary and Property Line Map (Property) and is owned or controlled by the Applicant, 640 West Washington, LLC.
- 2. The requirements, obligations and conditions contained within this Planned Development shall be binding upon the Applicant, its successors and assigns and, if different than the Applicant, the legal title holders and any ground lessors. All rights granted hereunder to the Applicant shall inure to the benefit of the Applicant's successors and assigns and, if different than the Applicant, the legal title holder and any ground lessors. Furthermore, pursuant to the requirements of Section 17-8-0400 of the Chicago Zoning Ordinance, the Property, at the time of application for amendments, modifications or changes (administrative, legislative or otherwise) to this Planned Development are made, shall be under single ownership or designated control. Single designated control is defined in Section 17-8-0400.
- 3. All applicable official reviews, approvals or permits are required to be obtained by the Applicant or its successors, assignees or grantees. Any dedication or vacation of streets or alleys or grants of easements or any adjustment of the right-of-way shall require a separate submittal to the Department of Transportation on behalf of the Applicant or its successors, assigns or grantees.

Any requests for grants of privilege, or any items encroaching on the public way, shall be in compliance with the Planned Development.

Ingress or egress shall be pursuant to the Planned Development and may be subject to the review and approval of the Departments of Planning and Development and Transportation. Closure of all or any public street or alley during demolition or construction shall be subject to the review and approval of the Department of Transportation.

Pursuant to a negotiated and executed Perimeter Restoration Agreement ("Agreement") by and between the Department of Transportation's Division of Infrastructure Management and the Applicant, the Applicant shall provide improvements and restoration of all public way adjacent to the property, which may include, but not be limited to, the following as shall be reviewed and determined by the Department of Transportation's Division of Infrastructure Management:

- Full width of streets
- Full width of alleys
- Curb and gutter
- Pavement markings
- Sidewalks
- ADA crosswalk ramps
- Parkway & landscaping

The Perimeter Restoration Agreement must be executed prior to any Department of Transportation and Planned Development Part II review permitting. The Agreement shall reflect that all work must comply with current Rules and Regulations and must be designed and constructed in accordance with the

Applicant. Address Introduced Plan Commission

640 West Washington, LLC 640 W. Washington Blvd. January 27, 2021

May 20, 2021

Department of Transportation's Construction Standards for work in the Public Way and in compliance with the Municipal Code of Chicago Chapter 10-20. Design of said improvements should follow the Department of Transportation's Rules and Regulations for Construction in the Public Way as well as The Street and Site Plan Design Guidelines. Any variation in scope or design of public way improvements and restoration must be approved by the Department of Transportation.

- 4. This Plan of Development consists of 17 Statements and a Bulk Regulations Table; an Existing Zoning Map, Existing Land Use Map; a Property and Planned Development Boundary Map; a Site Plan; and Building Elevations (North, South, East, West) prepared by HPA and dated May 20, 2021, 2021, submitted herein. In any instance where a provision of this Planned Development conflicts with the Chicago Building Code, the Building Code shall control. This Planned Development conforms to the intent and purpose of the Chicago Zoning Ordinance, and all requirements thereto, and satisfies the established criteria for approval as a Planned Development. In case of a conflict between the terms of this Planned Development Ordinance and the Chicago Zoning Ordinance, this Planned Development shall control.
- 5. The following uses are permitted in the area delineated herein as a Planned Development: Dwelling Units Above the Ground Floor, Indoor Participant Sports and Recreation, Eating and Drinking Establishments (all, including Taverns), General Retail Sales, Food and Beverage Retail Sales, Liquor Sales, Medical Service, Office, Personal Service, Day Care, Private Club; Co-located Wireless Communication Facilities, incidental and accessory uses and accessory parking.
- 6. On-Premise signs and temporary signs, such as construction and marketing signs, shall be permitted within the Planned Development, subject to the review and approval of the Department of Planning and Development. Off-Premise signs are prohibited within the boundary of the Planned Development.
- 7. For purposes of height measurement, the definitions in the Chicago Zoning Ordinance shall apply. The height of any building shall also be subject to height limitations, if any, established by the Federal Aviation Administration.
- 8. The maximum permitted floor area ratio (FAR) for the Property shall be in accordance with the attached Bulk Regulations and Data Table. For the purpose of FAR calculations and measurements, the definitions in the Zoning Ordinance shall apply. The permitted FAR identified in the Bulk Regulations and Data Table has been determined using a net site area of 35,667 square feet and a base FAR of 7.0.

The Applicant acknowledges that the project has received a bonus FAR of 4.5, pursuant to Sec. 17-4-1000 of the Zoning Ordinance. With this bonus FAR, the total FAR for the Planned Development is 11.5. In exchange for the bonus FAR, the Applicant is required to make a corresponding payment, pursuant to Sections 17-4-1003-B & C, prior to the issuance of the first building permit for any building in the Planned Development; provided, however, if the Planned Development is constructed in phases, the bonus payment may be paid on a pro rata basis as the first building permit for each subsequent new building or phase of construction is issued. The bonus payment will be recalculated at the time of payment (including partial payments for phased developments) and may be adjusted based on changes in median land values in accordance with Section 17-4-1003-C.3

The bonus payment will be split between three separate funds, as follows: 80% to the Neighborhoods Opportunity Fund, 10% to the Citywide Adopt-a-Landmark Fund and 10% to the Local Impact Fund.

Applicant Address Introduced Plan Commission 640 West Washington, LLC 640 W. Washington Blvd, January 27, 2021 May 20, 2021

In lieu of paying the City directly, the Department may: (a) direct developers to deposit a portion of the funds with a sister agency to finance specific local improvement projects; (b) direct developers to deposit a portion of the funds with a landmark property owner to finance specific landmark restoration projects; or, (c) approve proposals for in-kind improvements to satisfy the Local Impact portion of the payment

- 9. Upon review and determination. Part II Review, pursuant to Section 17-13-0610, a Part II Review Fee shall be assessed by the Department of Planning and Development. The fee, as determined by staff at the time, is final and binding on the Applicant and must be paid to the Department of Revenue prior to the issuance of any Part II approval.
- 10. The Site and Landscape Plans shall be in substantial conformance with the Landscape Ordinance and any other corresponding regulations and guidelines, including Section 17-13-0800. Final landscape plan review and approval will be by the Department of Planning and Development. Any interim reviews associated with site plan review or Part II reviews, are conditional until final Part II approval.
- 11. The Applicant shall comply with Rules and Regulations for the Maintenance of Stockpiles promulgated by the Commissioners of the Departments of Streets and Sanitation, Fleet and Facility Management and Buildings, under Section 13-32-085, or any other provision of the Municipal Code of Chicago.
- 12. The terms and conditions of development under this Planned Development ordinance may be modified administratively, pursuant to Section 17-13-0611-A, by the Zoning Administrator upon the application for such a modification by the Applicant, its successors and assigns and, if different than the Applicant, the legal title holders and any ground lessors.
- 13. The Applicant acknowledges that it is in the public interest to design, construct and maintain the project in a manner which promotes, enables and maximizes universal access throughout the Property. Plans for all buildings and improvements on the Property shall be reviewed and approved by the Mayor's Office for People with Disabilities to ensure compliance with all applicable laws and regulations related to access for persons with disabilities and to promote the highest standard of accessibility.
- 14. The Applicant acknowledges that it is in the public interest to design, construct, renovate and maintain all buildings in a manner that provides healthier indoor environments, reduces operating costs and conserves energy and natural resources. The Applicant shall obtain the number of points necessary to meet the requirements of the Chicago Sustainable Development Policy, in effect at the time the Part II review process is initiated for each improvement that is subject to the aforementioned Policy and must provide documentation verifying compliance.
- 15. The Applicant acknowledges that it is the policy of the City to maximize opportunities for Minority and Women-owned Business Enterprises ("M/WBEs") and city residents to compete for contracts and jobs on construction projects approved through the planned development process. To assist the city in promoting and tracking such M/WBE and city resident participation, an applicant for planned development approval shall provide information at three points in the city approval process. First, the applicant must submit to DPD, as part of its application for planned development approval, an M/WBE Participation Proposal. The M/WBE Participation Proposal must identify the applicant's goals for participation of certified M/WBE firms in the design, engineering and construction of the project, and of city residents in the construction work. The city encourages goals of 26% MBE and 6% WBE

Applicant
Address:
Introduced
Plan Commission

640 West Washington, LLC 640 W. Washington Blvd, January 27, 2021 May 20, 2021

participation (measured against the total construction budget for the project or any phase thereof), and (ii) 50% city resident hiring (measured against the total construction work hours for the project or any phase thereof). The M/WBE Participation Proposal must include a description of the Applicant's proposed outreach plan designed to inform M/WBEs and city residents of job and contracting opportunities. Second, at the time of the Applicant's submission for Part II permit review for the project or any phase thereof, the Applicant must submit to DPD (a) updates (if any) to the Applicant's preliminary outreach plan, (b) a description of the Applicant's outreach efforts and evidence of such outreach, including, without limitation, copies of certified letters to M/WBE contractor associations and the ward office of the alderman in which the project is located and receipts thereof; (c) responses to the Applicant's outreach efforts, and (d) updates (if any) to the applicant's M/WBE and city resident participation goals. Third, prior to issuance of a Certificate of Occupancy for the project or any phase thereof, the Applicant must provide DPD with the actual level of M/WBE and city resident participation in the project or any phase thereof, and evidence of such participation. In addition to the forgoing, DPD may request such additional information as the department determines may be necessary or useful in evaluating the extent to which M/WBEs and city residents are informed of and utilized in planned development projects. All such information will be provided in a form acceptable to the Zoning Administrator. DPD will report the data it collects regarding projected and actual employment of M/WBEs and city residents in planned development projects twice yearly to the Chicago Plan Commission and annually to the Chicago City Council and the Mayor.

16. The Applicant acknowledges and agrees that the rezoning of the Property from DX-7 to this Planned Development, triggers the requirements of Section 2-44-080 of the Municipal Code (the "Affordable Requirements Ordinance" or "ARO"). Any developer of a "residential housing project" within the meaning of the ARO must: (i) set aside 10% of the housing units in the residential housing project (ARO Units) as affordable units, or with the approval of the commissioner of the Department of Housing ("DOH") (subject to the transition provisions of Section 2-44-040(c)), in consultation with the commissioner of the Department of Planning and Development ("DPD") as appropriate; (ii) pay a fee in lieu of the development of the ARO Units (Cash Payment); or (iii) any combination of (i) and (ii); provided, however, that residential housing projects with 20 or more units must provide at least 25% of the ARO Units on-site or off-site (Required Units). If the developer elects to provide ARO Units off-site, the off-site ARO Units must be located within a two-mile radius from the residential housing project and in the same or a different higher income area or downtown district. The Property is located in a "downtown district" within the meaning of the ARO, and the project has a total of 413 units. As a result, the Applicant's affordable housing obligation is 41 ARO units (10% of 413 rounded down), 10 of which are Required Units (25% of 41, rounded down). Applicant has agreed to satisfy its affordable housing obligation by making a cash payment to the Affordable Housing Opportunity Fund in the amount of \$5,826,109 ("Cash Payment") and providing 10 ARO Units in the rental building to be constructed in the Planned Development, to be approved by the Department of Housing in consultation with DPD as appropriate, as set forth in the Affordable Housing Profile Form attached hereto as Exhibit . The Applicant agrees that the ARO Units must be affordable to households earning no more than 60% of the Chicago Primary Metropolitan Statistical Area Median Income (AMI), as updated annually by the City of Chicago. If the Applicant subsequently reduces (or increases) the number of housing units in the Planned Development, or elects to build a for-sale project instead, the Applicant shall update and resubmit the Affordable Housing Profile Form to the Department of Housing for review and approval, and DOH may adjust the requirements and number of required ARO Units without amending the Planned Development. Prior to the issuance of any building permits for any residential building in the Planned Development, including, without limitation, excavation or

Applicant Address Introduced Plan Commission 640 West Washington, LLC 640 W. Washington Blvd, January 27, 2021 May 20, 2021

foundation permits, the Applicant must make the required Cash Payment and, with respect to the Required Units, execute and record an affordable housing agreement in accordance with Section 2-44-080(L). The cash payment will be recalculated at the time of payment (including partial payments for phased developments) and may be adjusted based on changes in the consumer price index in accordance with Section 2-44-080. The terms of the affordable housing agreement and any amendments thereto are incorporated herein by this reference. The Applicant acknowledges and agrees that the affordable housing agreement will be recorded against the Planned Development, or the applicable portion thereof, and will constitute a lien against such property. The Commissioner of DOH may enforce remedies for any breach of this Statement 16, including any breach of any affordable housing agreement, and enter into settlement agreements with respect to any such breach, subject to the approval of the Corporation Counsel, without amending the Planned Development.

17. This Planned Development shall be governed by Section 17-13-0612. Should this Planned Development ordinance lapse, the Zoning Administrator shall initiate a Zoning Map Amendment to rezone the property to the DX-7 Downtown Mixed-Use District.

### RESIDENTIAL-BUSINESS PLANNED DEVELOPMENT NO. **BULK REGULATIONS AND DATA TABLE**

Gross Site Area (sf): 58,268

Area of Public Rights-of-Way (sf): 22,601

Net Site Area (sf): 35,667

Maximum Floor Area Ratio: 11.5

Maximum Number of Dwelling Units: 413

137 Parking Spaces:

221 Bicycle Parking:

Loading Berth: 2 (10'x25')

Maximum Building Height: 529`

Minimum Setbacks: Per plans

Applicant: Address

640 West Washington, LLC 640 W. Washington Blvd.

Introduced:

January 27, 2021 Plan Commission. May 20, 2021

## BULK REGULATIONS AND DATA TABLE

## FINAL FOR PUBLICATION

TOTAL GROSS SITE AREA: 58,268 SF

TOTAL NET SITE AREA: 35,667 SF

MAX SITE FAR (WITH BONUS): 410,170 SF / 35,667 SF = 11.5

NUMBER OF DWELLING UNITS: 413

NUMBER OF OFF STREET PARKING SPACES: 137

LOADING BERTHS: (2) RESIDENTIAL, 10' WIDE X 25' LONG X 14' TALL

SETBACKS: PER SITE PLAN EXHIBIT

SITE COVERAGE = 96%


SUSTAINABILITY: IN CONFORMANCE WITH DEPT. OF PLANNING & DEVELOPMENT CHICAGO SUSTAINABLE DEVELOPMENT POLICY REQUIREMENTS DATED JANUARY 2017.

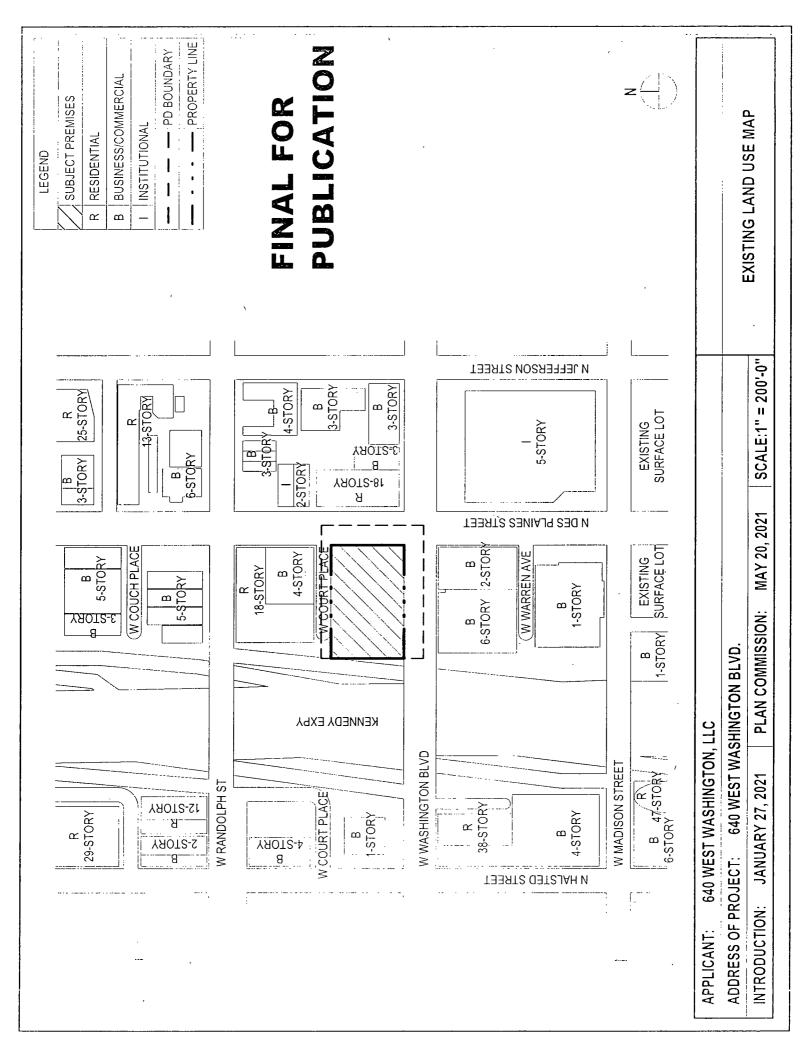
BUILDING HEIGHT:


515'-0" TO TOP OF MAIN TOWER PARAPET 512'-0" TO UNDERSIDE OF MAIN ROOF STRUCTURE 529'-0" TO TOP OF ELEVATOR OVERRUN

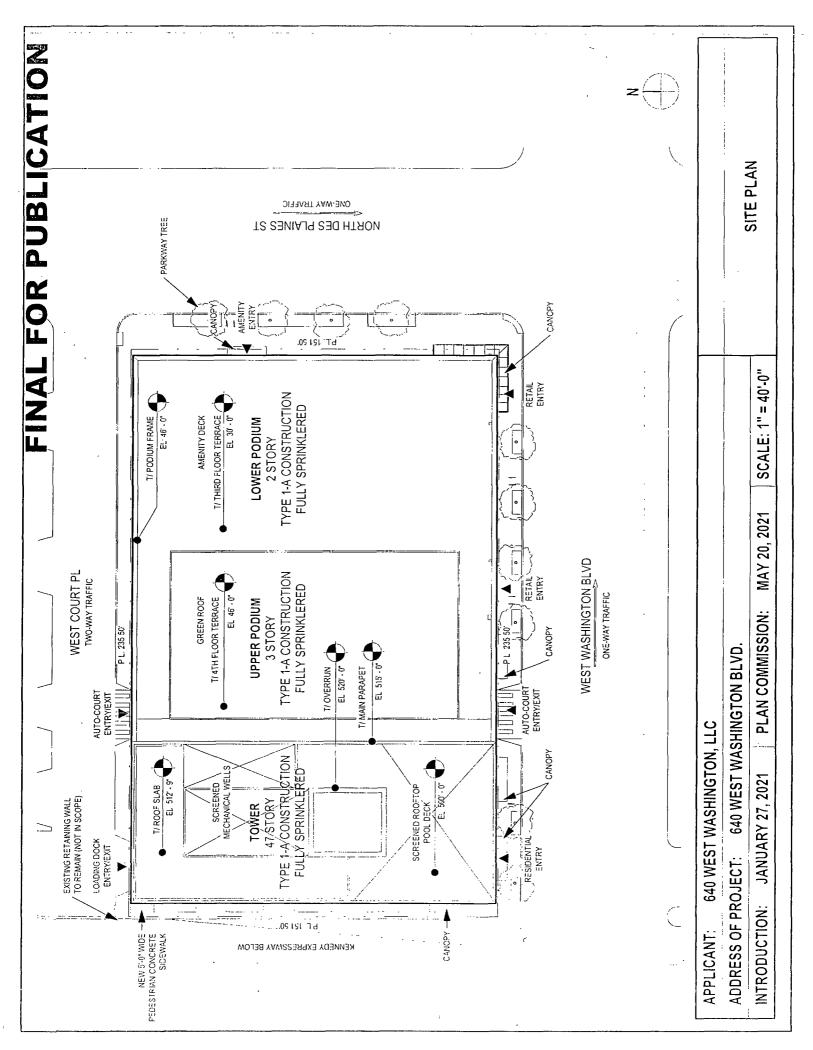
COMMERCIAL AREA: 7,000 SF GROUND FLOOR RETAIL

**BULK REGULATIONS AND DATA TABLE** SCALE: MAY 20, 2021 PLAN COMMISSION: 640 WEST WASHINGTON BLVD. 640 WEST WASHINGTON, LLC **JANUARY 27, 2021** ADDRESS OF PROJECT: INTRODUCTION: APPLICANT:









### FINAL FOR PUBLICATION 3KD FLOOR 15 EF +10. - 0... 81H FLOOR 640 WEST WASHINGTON BLVD. 640 WEST WASHINGTON, LLC GLASS & METAL SLAB EDGE INFIL. 10WER - PRECAST PANELS WV FACTORY FINISH AND INTEGRAL COLOR GLASS W/METAL FRAME ACCENTS PODIUM - CHARCOAL GREY CONCRETE FRAME W/ MASONRY VENEER 1)ARK METAL TRANSITION BETWEEN PODIUM & TOWER CARK STONE AT BASE OF BRICK PIERS RETALL STOREFRONT GLASS WITH DARK METAL FINS @ DOUBLE HEIGHT RESIDENTAL LOBBY EF +455.-0. SPANDREL GLASS W/ DARK METAL FINS @ PARKING RETAL STOREFRONT GLASS DARK METAL TRIM AND PERIODIC CANOPIES PAINTED CMU @ BACK-OF-HOUSE ON ALLEY METAL MECHANICAL SCREEN ENCLOSURE ADDRESS OF PROJECT: MATERIAL LEGEND OVERHEAD COILING DOOR GLASS & METAL RAILINGS EL +512' - 9" 477H FLOOR 40 +512' - 9" MECHANICAL LOUVER APPLICANT: VSET GLASS EF +250, - 0. 1\ ONEBBON

SOUTH ELEVATION

SCALE:1" = 60' -0"

MAY 20, 2021

PLAN COMMISSION:

**JANUARY 27, 2021** 

INTRODUCTION:

### FINAL FOR PUBLICATION **EAST ELEVATION** EF +30. 0. 3BD EFOOR 15 8 13 EF +88. - 0. 81H EFOOB SCALE:1" = 60' -0" MAY 20, 2021 PLAN COMMISSION: 640 WEST WASHINGTON BLVD. 640 WEST WASHINGTON, LLC SKASS & METAL SLAB EDGE INFIL. • OWER - PRECAST PANELS WI FACTORY FINISH AND INTEGRAL COLOR (ILASS W! METAL FRAME ACCENTS FODIUM - CHARCOAL GREY CONCRETE FRAME W/ MASONRY VENEER DARK METAL TRANSITION BETWEEN PODIUM & TOWER UARK STONE AT BASE OF BRICK PIERS RETALL STOREFRONT CLASS WITH DARK METAL FINS @ DOUBLE HEIGHT RESIDENTIAL LOSBY **JANUARY 27, 2021** SPANDREL GLASS W/DARK METAL FINS @ PARKING 13 CARK METAL TRIM AND PERIODIC CANOPIES PAINTED CMU @ BACK-OF-HOUSE ON ALLEY METAL MECHANICAL SCREEN ENCLOSURE ADDRESS OF PROJECT: ε RETAIL STOREFRONT GLASS MATERIAL LEGEND CVERHEAD COLLING DOOR CLASS & METAL RAILINGS INTRODUCTION: NIECHANICAL LOUVER APPLICANT: INSET GLASS -250 - 0 T/ OVERRUN

### FINAL FOR PUBLICATION **NORTH ELEVATION** 0١ FF +46. - 0... SI ς EF +88. - 0... SCALE:1" = 60' - 0"MAY 20, 2021 PLAN COMMISSION: 640 WEST WASHINGTON BLVD. 640 WEST WASHINGTON, LLC GLASS & METAL SLAB EDGE INFILL TOWER - PRECAST PANELS W/ FACTORY FINISH AND INTEGRAL COLOR GLASS W/ METAL FRAME ACCENTS FODIUM - CHARGOAL GREY CONCRETE FRAME W/ MASONRY VENEER UARK STONE AT BASE OF BRICK PIERS RETAL FINS @ DOUBLE RETAL STOREFRONT GLASS WITH DARK METAL FINS @ DOUBLE **JANUARY 27, 2021** EF +\$55.-0. DARK METAL TRANSITION BETWEEN PODIUM & TOWER SEANDREL GLASS WI DARK METAL FINS @ PARKING 21 RETAL STOREFRONT GLASS FARK METAL TRIM AND PERIODIC CANOPIES FAINTED CMU @ BACK-OF-HOUSE ON ALLEY METAL MECHANICAL SCREEN ENCLOSURE ADDRESS OF PROJECT: ε HEIGHT RESIDENTIAL LOBBY MATERIAL LEGEND OVERHEAD COLUNG DOOR CLASS & METAL RAILINGS INTRODUCTION: EF +200. - 0... RECHANICAL L'OUVER APPLICANT: EF +215. - 6. GLASS THONERRUN

GLASS & METAL SLAB EDGE INFILL TOWER - PRECAST PANELS W/ FACTORY FINISH AND INTEGRAL COLOR CLASS W/ METAL FRAME ACCENTS PODIUM - CHARCOAL GREY CONCRETE FRAME W/ MASONRY VENEER

MATERIAL LEGEND

CARK METAL TRANSITION BETWEEN PODIUM & TOWER (VARK STONE AT BASE OF BRICK PIERS HETAL STORE FRONT CLASS WITH DARK METAL FINS @ DOUBLE PEICHT RESIDENTIAL LOBBY

SPANDREL GLASS W/ DARK METAL FINS @ PARKING

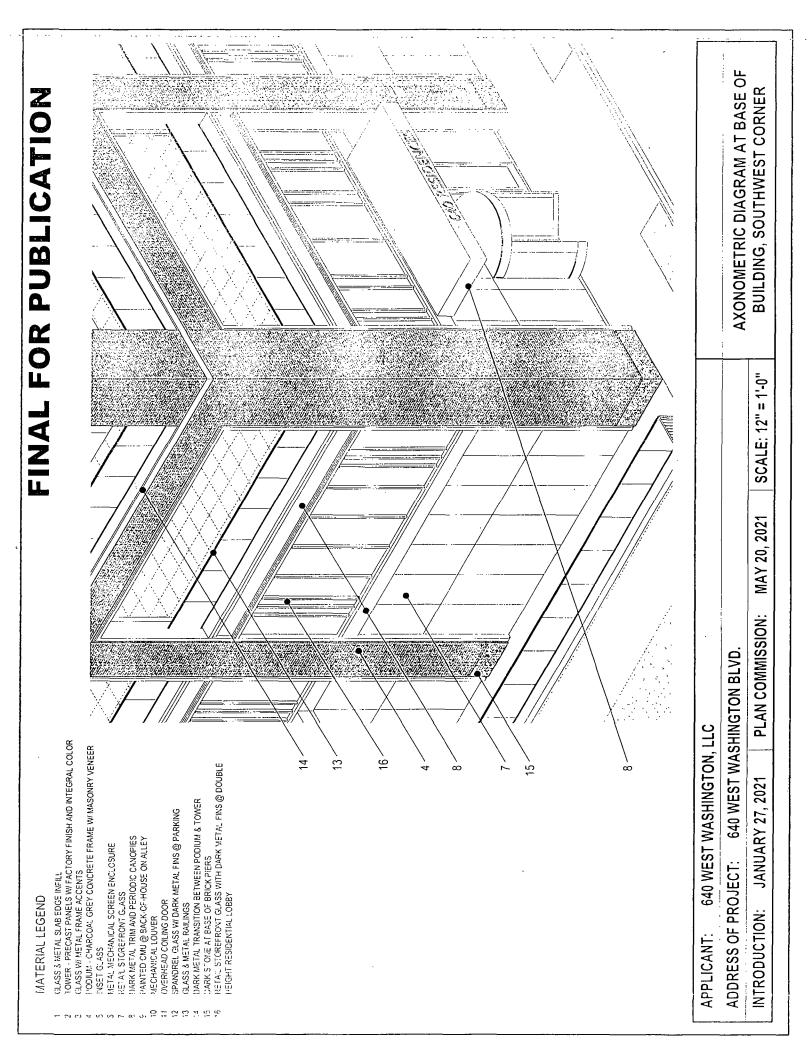
CIVERHEAD COILING DOOR GLASS & METAL RAILINGS

NECHANICAL LOUVER

GETAL STOREFRONT GLASS
LARK NETAL TRIM AND PERIODIC CANOPIES
FARTED CMU @ BACK-OF-HOUSE ON ALLEY METAL MECHANICAL SCREEN ENCLOSURE

TISET GLASS

**WEST ELEVATION** EF +30. - 0... 15 L 9١ ٤١ 13 81H FLOOR ٠ ς SCALE:1" = 60' -0" MAY 20, 2021 PLAN COMMISSION: 640 WEST WASHINGTON BLVD. 640 WEST WASHINGTON, LLC JANUARY 27, 2021 EF" +455. - 0. ADDRESS OF PROJECT: INTRODUCTION: EF +200. - 0. 1\III FFOOK EF +215. - 6. 1\BOOK APPLICANT:



640 WEST WASHINGTON BLVD. 640 WEST WASHINGTON, LLC ADDRESS OF PROJECT:

PLAN COMMISSION: **JANUARY 27, 2021** 

INTRODUCTION:

APPLICANT:

MAY 20, 2021

SCALE: 12" = 1'-0"

**AXONOMETRIC DIAGRAM AT MIDDLE OF BUILDING, SOUTHWEST CORNER** 

HETALL STOREFRONT GLASS WITH DARK METAL FINS @ DOUBLE

MATERIAL LEGEND

OWER - PRECAST PANELS WIFACTORY FINISH AND INTEGRAL COLOR REASS W. METAL PRAME ACCENTS CLASS & METAL SLAB EDGE INFILL

FODUM - CHARCOAL GREY CONCRETE FRAME WI MASONRY VENEER METAL MECHANICAL SCREEN ENCLOSURE IISET GLASS

DARK METAL TRIM AND PERIODIC CANOPIES FAINTED CMU @ BACK-OF-HOUSE ON ALLEY RETAIL STOREFRONT GLASS

DARK METAL TRANSITION BETWEEN PODIUM & TOWER SPANDREL CLASS W/ DARK METAL FINS @ PARKING EVERHEAD COLLING DOOR CLASS & METAL RAILINGS PECHANICAL LOUVER

DARK STONE AT BASE OF BRICK PIERS

HEIGHT RESIDENTIAL LOSBY

TOWER - PRECAST PANELS WIFACTORY FINISH AND INTEGRAL COLOR GLASS WI METAL FRAME ACCENTS
FODIUM - CHARCOAL GREY CONCRETE FRAME WI MASONRY VENEER

CLASS & METAL SLAB EDGE INFILL

MATERIAL LEGEND

VETAL MECHANICAL SCREEN ENCLOSURE

NSET GLASS

RETAIL STOREFRONT GLASS

**AXONOMETRIC DIAGRAM AT TOP OF BUILDING, SOUTHWEST CORNER** SCALE: 12" = 1'-0" MAY 20, 2021 PLAN COMMISSION: 640 WEST WASHINGTON BLVD. 640 WEST WASHINGTON, LLC 13, AETAIL STOREFRONT GLASS WITH DARK METAL FINS @ DOUBLE HEIGHT RESIDENTIAL LOBBY **JANUARY 27, 2021** PARK METAL TRANSITION BETWEEN PODIUM & TOWER SPANDREL GLASS WIDARK METAL FINS @ PARKING CARK METAL TRIM AND PERIODIC CANOPIES FAINTED CMU @ BACK-OF-HOUSE ON ALLEY ADDRESS OF PROJECT: TARK STONE AT BASE OF BRICK PIERS CVERHEAD COILING DOOR GLASS & METAL RAILINGS INTRODUCTION VIECHANICAL LOUVER APPLICANT:

### FINAL FOR PUBLICATION ARO Affordable Housing Profile Form (AHP) Submit this form for projects that are subject to the 2015 ARO (all projects submitted to City Council after October 13, 2015). More information is online at www.cityofchicago.org/ARO. This completed form should be returned to the Department of Housing (DOH), 121 N LaSalle Street. 10th Floor, Chicago, IL 60602, E-mail: ARO@cityofchicago.org Date: 03/08/2021 **DEVELOPMENT INFORMATION** Development Name: 640 W Washington Development Address: 640 W Washington Zoning Application Number, if applicable: Ward:42 If you are working with a Planner at the City, what is his/her name? Heidi Sperry Planned Development (PD) City Land Type of City Involvement check all that apply Financial Assistance Transit Served Location (TSL) projection Zoning increase REQUIRED ATTACHMENTS: the AHP will not be reviewed until all required docs are received ARO Web Form completed and attached - or submitted online on ARO "Affordable Unit Details and Square Footage" worksheet completed and attached (Excel) If ARO units proposed, Dimensioned Floor Plans with affordable units highlighted are attached (pdf) If ARO units proposed are off-site, required attachments are included (see next page) If ARO units are CHA/Authorized Agency units, signed acceptance letter is attached (pdf)

### **DEVELOPER INFORMATION**

**Developer Name** 

Crescent Heights

**Developer Contact** 

Jason Buchberg

Developer Address

655 West Irving Park Road; suite 208

Email jbuchberg@crescentheights.com

Developer Phone 773-289-1577

Attorney Name Mariah DiGrino; DLA Piper

Attorney Phone 312 368 7261

### **TIMING**

TBD Estimated date marketing will begin

Estimated date of building permit\*

TBD

Estimated date ARO units will be complete TBD

\*the in-lieu fee, recorded covenant and \$5,000 per unit administration fee (for off-site units) are required prior to the issuance of any building permits, including the foundation permit.

PROPOSED UNITS MEET REQUIREMENTS (to be executed by Developer & ARO Project Manager)

March 23 2021 Developer or their agent March 19 2021 Justin Root or Denise Roman, DOH Date



### ACCORDABLE REQUIREMENTS ORDINANCE

### FINAL FOR PUBLICATION

### ARO Web Form

### **Applicant Contact Information**

Name: Jason Buchberg

Email: jbuchberg@crescentheights.com

### **Development Information**

**Address** 

Printed Date: 03/01/2021

Number From: 632

Number To: 658 Direction: W

Street Name: Washington Blvd

Postal Code: 60661

### **Development Name**

640 W Washington

Are you rezoning to downtown?: No

Is your project subject to the ARO Pilots?: 2015 ARO REQUIREMENTS APPLY

### Information

Ward: 42

ARO Zone: Downtown

### Details

ARO trigger: DP Total units 413

Development type: Rent

TSL project: TSL-or FAR doesn't exceed 3.5

Date submitted: 01/27/2021

### Requirements

Affordable units, 41 \*On-site aff, Units, 10

How do you intend to meet your required obiligation

On-Site: 10 Off-Site: 0

On-Site to CHA or Authorized agency: 0 Off-Site to CHA or Authorized agency: 0

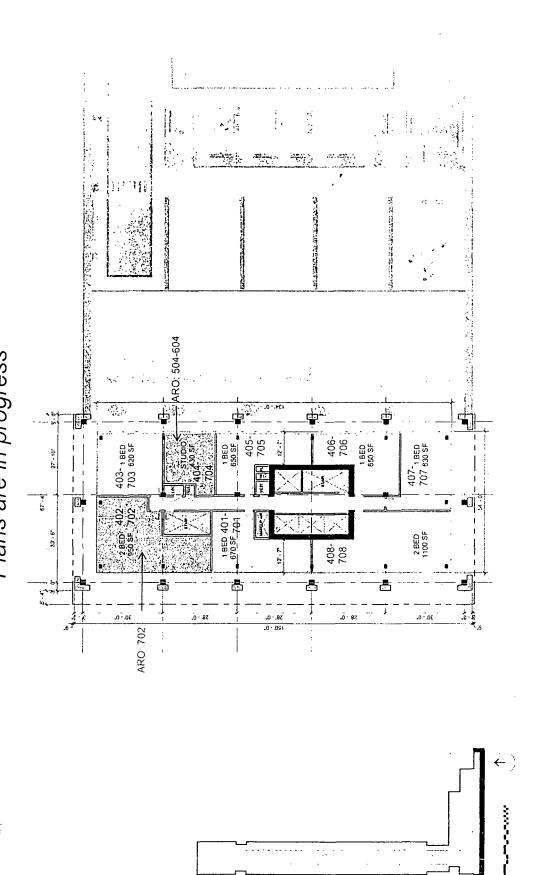
Total Units: 10 In-Lieu Fee Owed: 5,826,109

All projects with proposed ARO units must complete this ta	I ARO units must comple	te this tab		;		Sum	Summary			
				u	market rate			ARO		
				,,,Oq		avg.	400		avg.	affordable vs market
	Market Rate Units	Affordable Units	unit type	2000 2000	% of total	square	*6/046	% of total	square	sauare
						footage			footage	footage
Parking	TBD.	Same as Market Rate	studio	177	44%	554	4	40%	200	%06
Laundry	TBD	Same as Market Rate	one-ped	. 127.	32%	678	æ	30%	627	95%
Appliances			two-bed	95	24%	1,055	3	%08	026	95%
Refrigerator	COL		`.'							
age/EnergyStar/make/model/color		Same as ivial ket rate	three-bed	14	3%	1,772	0	%0	#DIN/0i	#DIV/0!
Dishwasher	COL									
age/EnergyStar/make/model/color		Same as Market hate								
Stove/Oven	LD C	Camping Market Date								
age/EnergyStar/make/model/color		Sallie daily al net nate								
Microwave	, COL									
age/EnergyStar/make/model/color		Salife do ividence i nate:								
Bathroom(s)										
how many?	TBD	Same as Market Rate								
Half bath? Full bath?										
Kitchen countertops	COL	Campachday Date								
material	I DU	Same de la								
Flooring	LOT	Camp as Market Date								
material	Section 1						:			
HVAC	TBD	Same as Market Rate								
Other	TBD :: (是是)	Same as Warket Rate								

Project Name 640 W Washington		Address 640 W Washington	Rental	ВD
Project Name	Zoning Application number, if applicable	Address	Is this a For Sale or Rental Project? Rental	Anticipated average psf rent/price?* TBD

413	10
Total Units in Project	Total Affordable units

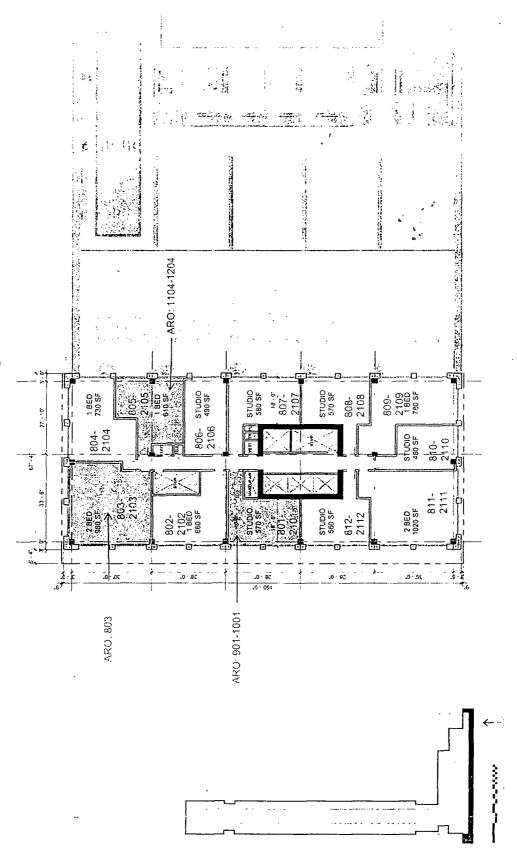
FINAL FOR PUBLICATION ATH FLOOR TO 7TH FLOOR - RESIDENTIAL ZONE "A" Plans are in progress





FINAL FOR PUBLICATION 8TH FLOOR TO 21st FLOOR - RESIDENTIAL ZONE "B"

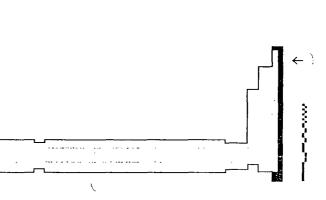
### Plans are in progress





22nd FLOOR TO 37TH FLOOR - RESIDENTIAL ZONE "C" FINAL FOR PUBLICATION

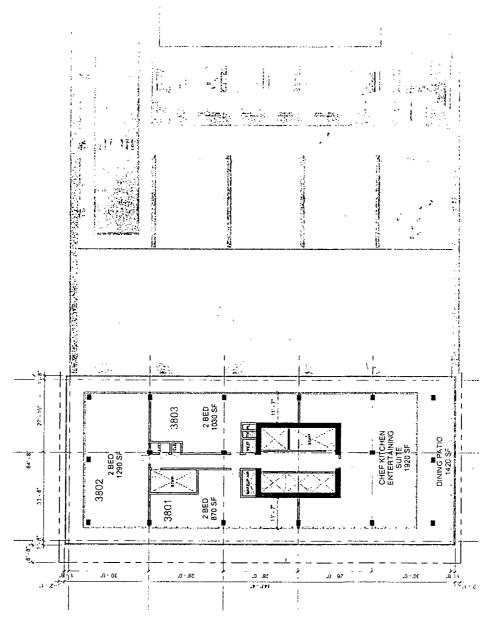
### Plans are in progress 2209-3709 2210-3710 ARO 2303 ARO, 2202

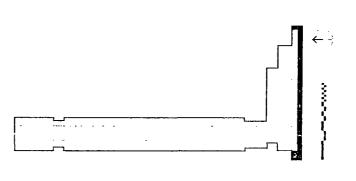




FINAL FOR PUBLICATION 38TH FLOOR - SKY AMENITY & RESIDENTIAL

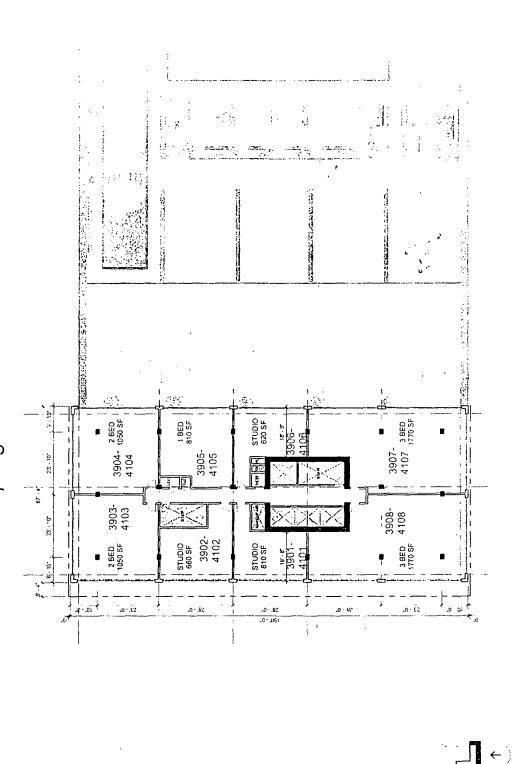
### Plans are in progress





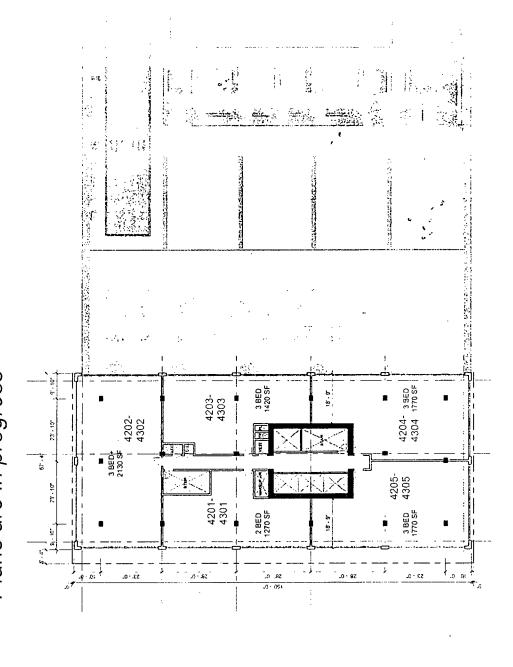


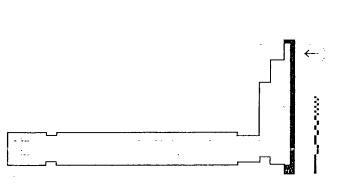
FINAL FOR PUBLICATION 39ND TO 41ST FLOOR - RESIDENTIAL ZONE "D" Plans are in progress





FINAL FOR PUBLICATION 42ND & 43RD FLOOR - RESIDENTIAL ZONF "F" Plans are in progress



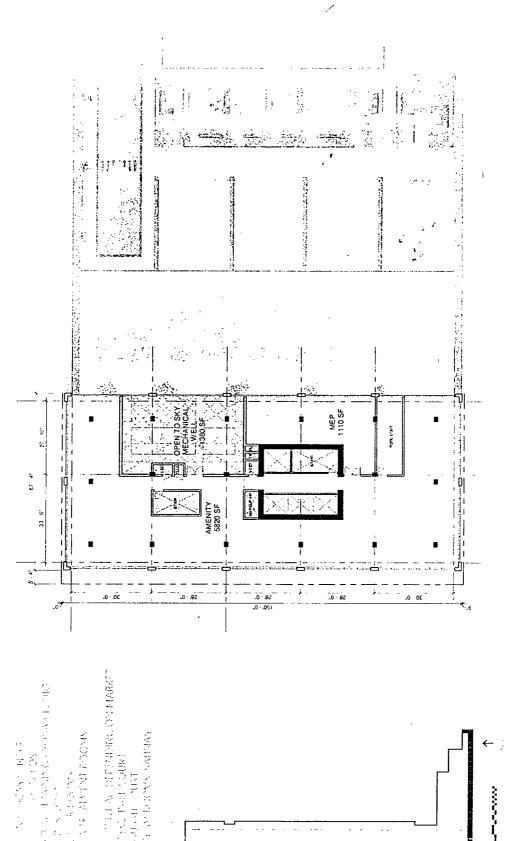


www



44th FLOOR - SKY AMENITY

Plans are in progress

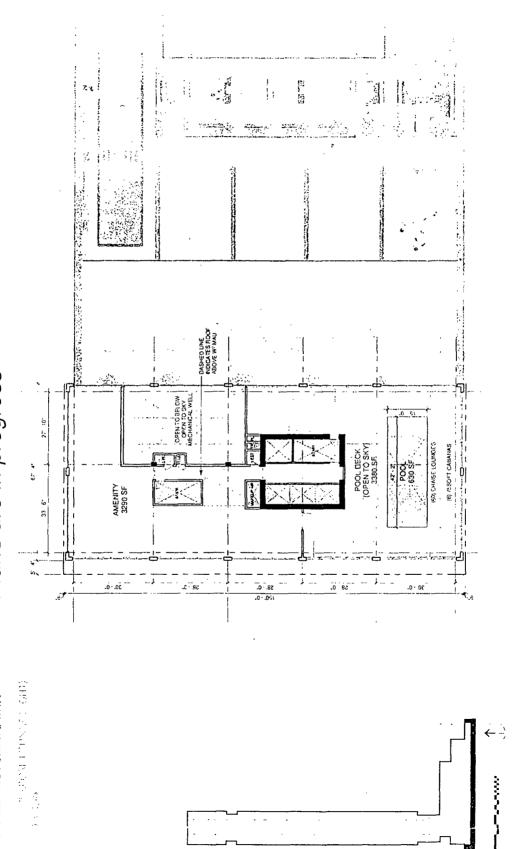




# 45th FLOOR - PENTHOUSE & POOL AMENITY

PROTOVED BUTEROR AIVENITIES

Plans are in progress







### DEPARTMENT OF PLANNING AND DEVELOPMENT CITY OF CHICAGO

### **MEMORANDUM**

To:

Alderman Thomas Tunney

Chairman, City Council Committee on Zoning

From:

Maurice D. Cox

Chicago Plan Commission

Date: May 20, 2021

Re:

Proposed Planned Development, 640 W. Washington Boulevard (Application #20594)

On May 20, 2021, the Chicago Plan Commission recommended approval of a Residential Business Planned Development submitted by 640 W. Washington LLC. A copy of the proposed ordinance, planned development statements, bulk table and exhibits is attached. I would very much appreciate your assistance in having this introduced at the next possible City Council Committee on Zoning.

Also enclosed is a copy of the staff report to the Plan Commission which includes the Department of Planning and Development, Bureau of Zoning and Land Use recommendation and a copy of the resolution. If you have any questions in this regard, please do not hesitate to contact me at 744-9476.

Cc:

Steve Valenziano

PD Master File (Original PD, copy of memo)