

City of Chicago



O2021-2608

Office of the City Clerk Document Tracking Sheet

Meeting Date:

6/25/2021

Sponsor(s):

Misc. Transmittal

Type:

Ordinance

Title:

Zoning Reclassification Map No. 7-F at 3160-3162 N

Broadway - App No. 20759T1

Committee(s) Assignment:

Committee on Zoning, Landmarks and Building Standards

ORDINANCE

Be it Ordained by the City Council of the City of Chicago:

SECTION 1. That the Chicago Zoning Ordinance be amended by changing all of the current B3-2 Neighborhood Mixed-Use District symbols and indications as shown on Map Number 7-F in the area bounded by:

A line 150 feet south of and parallel to West Belmont Avenue; North Broadway; a line 200 feet south of and parallel to West Belmont Avenue; the public alley next west of and parallel to North Broadway

to those of a B3-3 Neighborhood Mixed-Use District.

SECTION 2. This ordinance shall be in full force and effect from and after its passage and due publication.

Common Address: 3160-3162 North Broadway Avenue

PROJECT NARRATIVE AND PLANS FOR TYPE-1 ZONING MAP AMENDMENT AT 3160-62 NORTH BROADWAY

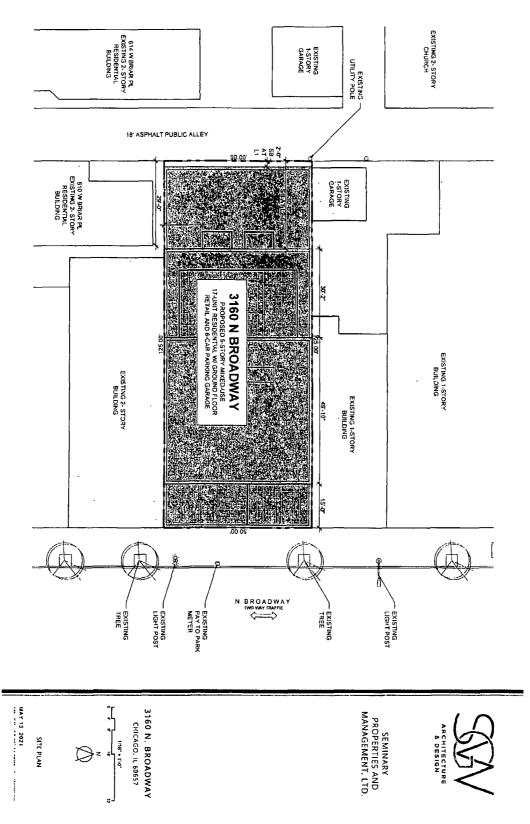
The Applicant requests a zoning change for the property located at 3160-62 N. Broadway from the B3-2 Neighborhood Mixed Use District to the B3-3 Neighborhood Mixed-Use District in order to construct a five (5) story, 61'-8" tall, transit-oriented, mixed use building. The proposed building will have seventeen (17) dwelling units located on the second through fifth floors. The ground floor will be improved with 1,770 square feet of commercial/retail space, a residential lobby, six (6) parking spaces and seventeen (17) bicycle parking spaces. North Broadway is a Pedestrian Retail Street. The proposed building is approximately 1,320 feet from Sheridan Road (bus TOD) and approximately 2,200 feet from the Belmont CTA station and, accordingly, is a Transit Served Location eligible for a reduction of the minimum lot area from 400 square feet per unit to a minimum of 300 square feet per unit, and a parking reduction of up to fifty (50) percent from the required seventeen (17) parking spaces. Based on this, the applicant seeks a reduction of eleven (11) parking spaces to the proposed six (6) parking spaces.

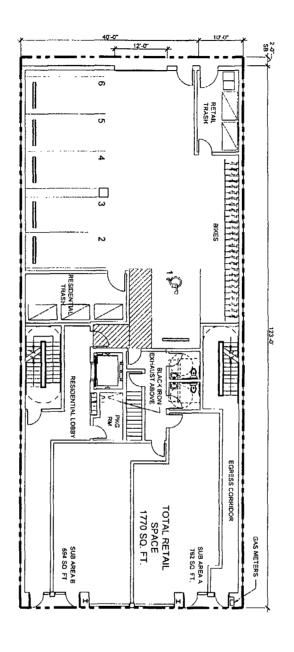
| Lot Area | 6,250 square feet |
|------------------------------------|---|
| Floor Area Ratio | 3.3 |
| Building Area (for FAR calculation | 20,625 square feet* |
| only) | |
| Density (Lot Area per Dwelling | 368 square feet per unit** |
| Unit) | |
| Number of Dwelling Units | 17 |
| Commercial Space | 1,770 square feet |
| Off-Street Parking | 6 parking spaces*** |
| Bicycle Parking | 17 spaces |
| Setbacks: | |
| Front (cast) | 0.0 feet |
| Side (north) | 0.0 feet |
| Side (south) | 0.0 feet |
| Rear (west) | ➤ 2.0 feet at ground floor |
| | > 30 feet at floors 2 to 4 |
| Building Height | 61'-8"(to underside of top floor ceiling) |

^{*}Additional 0.5 FAR based on 17-3-0403-B

^{**}Reduction from the required 400 square feet per unit per Section 17-3-0402-B.

^{***}Reduction per 17-10-0102-B and compliance with Section 17-13-0905-F.1 (a-e), Parking Reduction for Transit Served Locations.





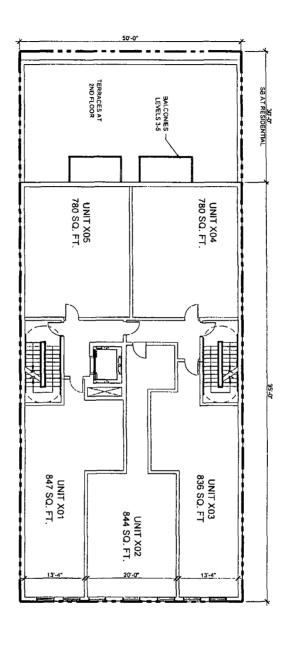
SEMINARY PROPERTIES AND MANAGEMENT, LTD

ARCHITECTURE & DESIGN

3160 N. BROADWAY CHICAGO, IL 60657

GROUND FLOOR PLAN

MAY 13 2021

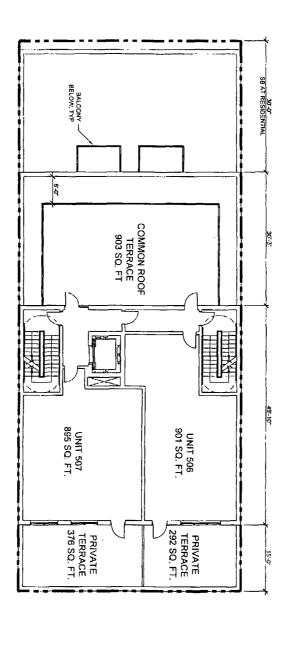


SEMINARY PROPERTIES AND MANAGEMENT, LTD ARCHITECTURE & DESIGN

3160 N. BROADWAY CHICAGO, IL 60657 7 75.

2nd-4th FLOOR PLAN

MAY 13 2021



SEMINARY
PROPERTIES AND
MANAGEMENT, LTD

ARCHITECTURE & DESIGN

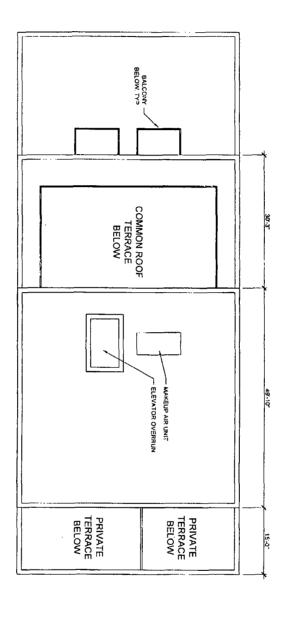
3160 N. BROADWAY
CHICAGO. IL 69657

2027 - 1-20

N

Sth FLOOR PLAN

MAY 13. 2021



SEMINARY PROPERTIES AND MANAGEMENT, LTD.

ARCHITECTURE & DESIGN

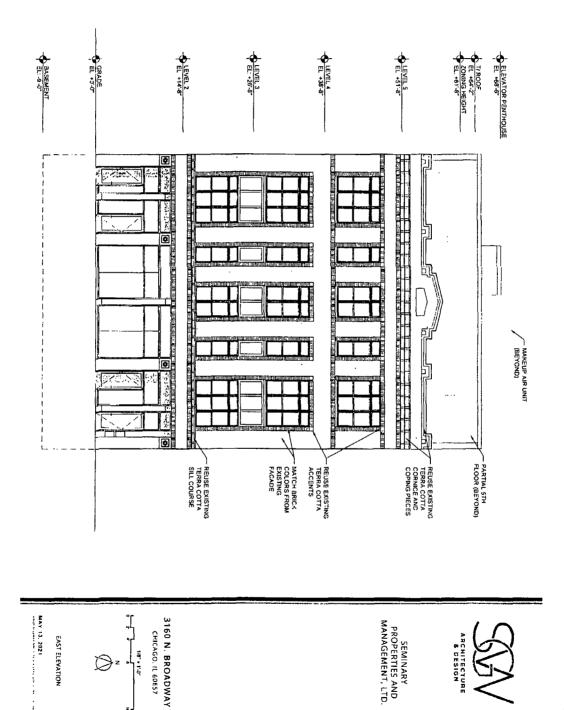
3160 N. BROADWAY

CHICAGO. IL 60657

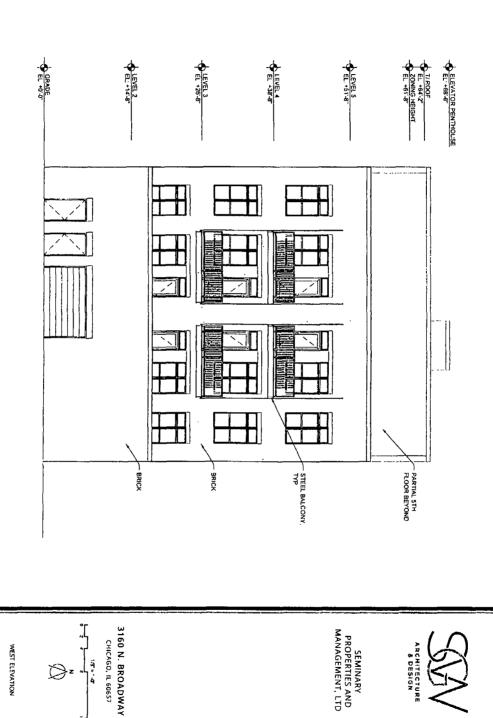
332-1-0-

ROOF PLAN 7 13 2021

MAY 13 2021



Final for Publication



MAY 13, 2021

<u>ن</u> نام