

City of Chicago

Office of the City Clerk

Document Tracking Sheet



SO2021-2144

Meeting Date:

Sponsor(s):

Type:

Title:

Committee(s) Assignment:

5/26/2021

Misc. Transmittal

Ordinance

Zoning Reclassification Map No. 3-F at 1120-1130 N State St - App No. 20728 Committee on Zoning, Landmarks and Building Standards

ORDINANCE

BE IT ORDAINED BY THE CITY COUNCIL OF THE CITY OF CHICAGO:

SECTION 1. That the Chicago Zoning Ordinance be amended by changing all of the DX-7 Downtown Mixed-Use District symbols and indications as shown on Map 3-F in the area bounded by:

West Elm Street; North State Street; a line 200 feet south of and parallel to West Elm Street; and the 18.5 foot public alley next west of and parallel to N. State Street

to those of a Residential-Business Planned Development, which is hereby established in the area above described, subject to such use and bulk regulations as are set forth in the Plan of Development herewith attached and made a part thereof and to no others.

SECTION 2. This Ordinance shall be in force and effect from and after its passage and due publication.

Address: 1120-1130 N. State, Chicago, Illinois

RESIDENTIAL-BUSINESS PLANNED DEVELOPMENT NO. _ <u>PLANNED DEVELOPMENT STATEMENTS</u>

- 1. The area delineated herein as Planned Development Number _____, (Planned Development) consists of approximately 30,747 square feet of property which is depicted on the attached Planned Development Property Line and Boundary Map (the "Property") and is owned or controlled by the "Applicant," Quick's LLC.
- 2. The requirements, obligations and conditions contained within this Planned Development shall be binding upon the Applicant, its successors and assigns and, if different than the Applicant, the legal title holders and any ground lessors. All rights granted hereunder to the Applicant shall inure to the benefit of the Applicant's successors and assigns and, if different than the Applicant, the legal title holder and any ground lessors. Furthermore, pursuant to the requirements of Section 17-8-0400 of the Chicago Zoning Ordinance, the Property, at the time of application for amendments, modifications or changes (administrative, legislative or otherwise) to this Planned Development are made, shall be under single ownership or designated control. Single designated control is defined in Section 17-8-0400.
- 3. All applicable official reviews, approvals or permits are required to be obtained by the Applicant or its successors, assignees or grantees. Any dedication or vacation of streets or alleys or grants of easements or any adjustment of the right-of-way shall require a separate submittal to the Department of Transportation ("CDOT") on behalf of the Applicant or its successors, assigns or grantees.

Any requests for grants of privilege, or any items encroaching on the public way, shall be in compliance with the Planned Development.

Ingress or egress shall be pursuant to the Planned Development and may be subject to the review and approval of the Department of Planning and Development ("DPD") and CDOT. Closure of all or any public street or alley during demolition or construction shall be subject to the review and approval of CDOT.

Pursuant to a negotiated and executed Perimeter Restoration Agreement ("Agreement") by and between CDOT's Division of Infrastructure Management and the Applicant, the Applicant shall provide improvements and restoration of all public way adjacent to the property, which may include, but not be limited to, the following as shall be reviewed and determined by CDOT's Division of Infrastructure Management:

- Full width of streets
- Full width of alleys
- Curb and gutter
- Pavement markings
- Sidewalks
- ADA crosswalk ramps
- Parkway & landscaping

The Agreement must be executed prior to any CDOT and Planned Development Part II review permitting. The Agreement shall reflect that all work must comply with current Rules and Regulations and must be designed and constructed in accordance with the Department of Transportation's

Applicant:	Quick's LLC
Address:	1120-1130 N State, Chicago, Illinois
Introduced	May 26, 2021
Plan Commission	August 26, 2021

Construction Standards for work in the Public Way and in compliance with the Municipal Code of Chicago Chapter 10-20. Design of said improvements should follow CDOT's Rules and Regulations for Construction in the Public Way as well as The Street and Site Plan Design Guidelines. Any variation in scope or design of public way improvements and restoration must be approved by CDOT.

In addition, owing to the unique infrastructure challenges in the adjacent area, the Applicant has agreed to establish and fund an escrow in the amount of \$500,000 (the "Escrow Amount") prior to the issuance of any building permits (the "Gold Coast Pedestrian Improvement Fund"). The Gold Coast Pedestrian Improvement Fund"). The Gold Coast Pedestrian Improvement Fund will fund work to be performed by or at the direction of, and with the approval of, CDOT within ¼ mile of the Property including, but not limited to, sidewalk paving, landscaping and landscaping related fencing or raised islands, lighting, street paving changes to facilitate sidewalk widening or landscaping, and installation of bike racks and/or seating amenities located in the Public Way. The Applicant's responsibility shall be limited to the Escrow Amount and any sums remaining in the Gold Coast Pedestrian Improvement Fund sixty (60) months following the issuance of a certificate of occupancy shall be remitted to the Applicant.

- 4. This Plan of Development consists of 17 Statements: a Bulk Regulations Table; PD Boundary and Property Line Map; Sub Area Map; an Existing Zoning Map; an Existing Land Use Map; a Landscape and Site Plan (Sub Area A and Subarea A + B); Site, Landscape, and Ground Floor Plan (Sub Area A and Subarea A + B); a Roof Plan; Building Elevations (North, South, East and West; Sub Area A and Subarea A + B) and Axons (Top, Middle, and Base): prepared by Solomon Cordwell Buenz and dated August 26, 2021 and an Affordable Housing Profile Form submitted herein. In any instance where a provision of this Planned Development conflicts with the Chicago Building Code, the Building Code shall control. This Planned Development to the intent and purpose of the Chicago Zoning Ordinance, and all requirements thereto, and satisfies the established criteria for approval as a Planned Development. In case of a conflict between the terms of this Planned Development Ordinance and the Chicago Zoning Ordinance, this Planned Development shall control.
- 5. The following uses are permitted in the area delineated herein as a Planned Dévelopment ____: Dwelling Units located above the ground floor; Animal Services (excluding Shelter and Boarding Kennels and Stables); Artist Work or Sales Space; Business Support Services; Eating and Drinking Establishments; Financial Services; Food and Beverage Retail Sales; Vacation Rental; Office; Personal Service; General Retail Sales; Indoor Participant Sports and Recreation; Co-located Wireless Communication Facilities and related, incidental and accessory uses and accessory parking.
- 6. On-Premise signs and temporary signs, such as construction and marketing signs, shall be permitted within the Planned Development, subject to the review and approval of the DPD. Off-Premise signs are prohibited within the boundary of the Planned Development.
- 7. For purposes of height measurement, the definitions in the Chicago Zoning Ordinance shall apply. The height of any building shall also be subject to height limitations, if any, established by the Federal Aviation Administration.
- 8. The maximum permitted floor area ratio (FAR) for the Property shall be in accordance with the attached Bulk Regulations and Data Table. For the purpose of FAR calculations and measurements, the definitions in the Zoning Ordinance shall apply. The permitted FAR identified in the Bulk Regulations and Data Table has been determined using a net site area of 30,747 square feet and a base FAR of 7.0.

Applicant	Quick's LLC
Address	1120-1130 N. State, Chicago, Illinois
Introduced	May 26, 2021
Plan Commission.	August 26, 2021

The Applicant acknowledges that the project has received a bonus FAR of 4.5 FAR, pursuant to Sec. 17-4-1000 of the Zoning Ordinance With this bonus FAR, the total overall FAR for the Planned Development is 11.5. In exchange for the bonus FAR, the Applicant is required to make a corresponding payment, pursuant to Sections 17-4-1003-B & C, prior to the issuance of the first building permit for any building; provided, however, if the Planned Development is constructed in phases, the bonus payment may be paid on a pro rata basis as the first building permit for each subsequent new building or phase of construction is issued. The bonus payment will be recalculated at the time of payment (including partial payments for phased developments) and may be adjusted based on changes in median land values in accordance with Section 17-4-1003-C.3

The bonus payment will be split between three separate funds, as follows: 80% to the Neighborhoods Opportunity Fund, 10% to the Citywide Adopt-a-Landmark Fund and 10% to the Local Impact Fund. In lieu of paying the City directly, the Department may: (a) direct developers to deposit a portion of the funds with a sister agency to finance specific local improvement projects; (b) direct developers to deposit a portion of the funds with a landmark property owner to finance specific landmark restoration projects; or, (c) approve proposals for in-kind improvements to satisfy the Local Impact portion of the payment.

- 9. Upon review and determination, Part II Review, pursuant to Section 17-13-0610, a Part II Review Fee shall be assessed by DPD. The fee, as determined by staff at the time, is final and binding on the Applicant and must be paid to the Department of Revenue prior to the issuance of any Part II approval.
- 10. The Site and Landscape Plans shall be in substantial conformance with the Landscape Ordinance and any other corresponding regulations and guidelines, including Section 17-13-0800. Final landscape plan review and approval will be by DPD. Any interim reviews associated with site plan review or Part II reviews, are conditional until final Part II approval.
- The Applicant shall comply with Rules and Regulations for the Maintenance of Stockpiles promulgated by the Commissioners of the Departments of Streets and Sanitation, Fleet and Facility Management and Buildings, under Section 13-32-085, or any other provision of the Municipal Code of Chicago.
- 12. The terms and conditions of development under this Planned Development ordinance may be modified administratively, pursuant to Section 17-13-0611-A, by the Zoning Administrator upon the application for such a modification by the Applicant, its successors and assigns and, if different than the Applicant, the legal title holders and any ground lessors.
- 13. The Applicant acknowledges that it is in the public interest to design, construct and maintain the project in a manner which promotes, enables and maximizes universal access throughout the Property. Plans for all buildings and improvements on the Property shall be reviewed and approved by the Mayor's Office for People with Disabilities to ensure compliance with all applicable laws and regulations related to access for persons with disabilities and to promote the highest standard of accessibility.
- 14. The Applicant acknowledges that it is in the public interest to design, construct, renovate and maintain all buildings in a manner that provides healthier indoor environments, reduces operating costs and conserves energy and natural resources. The Applicant shall obtain the number of points necessary to meet the requirements of the Chicago Sustainable Development Policy, in effect at the time the Part II

Applicant:	Quick's LLC
Address	1120-1130 N State, Chicago, Illinois
Introduced	May 26, 2021
Plan Commission	August 26, 2021

review process is initiated for each improvement that is subject to the aforementioned Policy and must provide documentation verifying compliance.

- 15. The Applicant acknowledges that it is the policy of the City to maximize opportunities for Minority and Women-owned Business Enterprises ("M/WBEs") and city residents to compete for contracts and jobs on construction projects approved through the planned development process. To assist the city in promoting and tracking such M/WBE and city resident participation, an applicant for planned development approval shall provide information at three points in the city approval process. First, the applicant must submit to DPD, as part of its application for planned development approval, an M/WBE Participation Proposal The M/WBE Participation Proposal must identify the applicant's goals for participation of certified M/WBE firms in the design, engineering and construction of the project, and of city residents in the construction work. The city encourages goals of (i) 26% MBE and 6% WBE participation (measured against the total construction budget for the project or any phase thereof), and (ii) 50% city resident hiring (measured against the total construction work hours for the project or any phase thereof). The M/WBE Participation Proposal must include a description of the Applicant's proposed outreach plan designed to inform M/WBEs and city residents of job and contracting opportunities. Second, at the time of the Applicant's submission for Part II permit review for the project or any phase thereof, the Applicant must submit to DPD (a) updates (if any) to the Applicant's preliminary outreach plan, (b) a description of the Applicant's outreach efforts and evidence of such outreach, including, without limitation, copies of certified letters to M/WBE contractor associations and the ward office of the alderman in which the project is located and receipts thereof; (c) responses to the Applicant's outreach efforts, and (d) updates (if any) to the applicant's M/WBE and city resident participation goals. Third, prior to issuance of a Certificate of Occupancy for the project or any phase thereof, the Applicant must provide DPD with the actual level of M/WBE and city resident participation in the project or any phase thereof, and evidence of such participation. In addition to the forgoing, DPD may request such additional information as the department determines may be necessary or useful in evaluating the extent to which M/WBEs and city residents are informed of and utilized in planned development projects. All such information will be provided in a form acceptable to the Zoning Administrator. DPD will report the data it collects regarding projected and actual employment of M/WBEs and city residents in planned development projects twice yearly to the Chicago Plan Commission and annually to the Chicago City Council and the Mayor.
- 16. The Applicant acknowledges and agrees that the rezoning of the Property from DX-7 Downtown Mixed-Use District to this Planned Development (PD), triggers the requirements of Section 2-44-080 of the Municipal Code (the "Affordable Requirements Ordinance" or "ARO"). Any developer of a "residential housing project" within the meaning of the ARO must: (i) set aside 10% of the housing units in the residential housing project (ARO Units) as affordable units, or with the approval of the commissioner of the Department of Housing ("DOH"), subject to the transition provisions of Section 2-44-040(c), in consultation with the commissioner of the Department of Planning and Development ("DPD") as appropriate (here, the "Commissioner"); (ii) pay a fee in lieu of the development of the Required Units ("Cash Payment"); or, (iii) any combination of (i) and (ii); provided, however, that residential housing projects with 20 or more units must provide at least 25% of the Required Units onsite or off-site. If the developer clects to provide affordable units off-site, the off-site affordable units must be located within a two-mile radius from the residential housing project and in the same or a different higher income area or downtown district. The Property is located in a downtown district within the meaning of the ARO, and the project has a total of 304 units. As a result, the Applicant's affordable housing obligation is 30 ARO Units (10% of 304 rounded down), 8 of which are Required Units (25%).

Applicant. Address.	Quick's LLC 1120-1130 N State, Chicago, Illinois
Introduced	May 26, 2021
Plan Commission:	August 26, 2021

of 30, rounded up). Applicant has agreed to satisfy its affordable housing obligation by making a cash payment to the Affordable Housing Opportunity Fund in the amount of \$187,939 per unit ("Cash Payment") and providing 8 affordable units in the rental building to be constructed in the PD, as set forth in the Affordable Housing Profile Form attached hereto as an Exhibit The Applicant agrees that the affordable units must be affordable to households earning no more than 60% of the Chicago Primary Metropolitan Statistical Area Median Income (AMI), as updated annually by the City of Chicago. If the Applicant subsequently reduces (or increases) the number of housing units in the PD, or elects to build a for-sale project instead, the Applicant shall update and resubmit the Affordable Housing Profile Form to DPD for review and approval; DPD may adjust the requirements and number of required Affordable Units without amending the PD. Prior to the issuance of any building permits for any residential building in the PD, including, without limitation, excavation or foundation permits, the Applicant must make the required Cash Payment and/or execute and record an affordable housing agreement in accordance with Section 2-45-115(L) The terms of the affordable housing agreement and any amendments thereto are incorporated herein by this reference. The Applicant acknowledges and agrees that the affordable housing agreement will be recorded against the PD, or the applicable portion thereof, and will constitute a lien against such property. The Commissioner of DPD may enforce remedies for any breach of this Statement 16, including any breach of any affordable housing agreement, and enter into settlement agreements with respect to any such breach, subject to the approval of the Corporation Counsel, without amending the PD.

17. This Planned Development shall be governed by Section 17-13-0612. Should this Planned Development ordinance lapse, the Zoning Administrator shall initiate a Zoning Map Amendment to rezone the property to the DX-7 Downtown Mixed-Use District.

5

Ouck's LLC Applicant: Address: May 26, 2021 Introduced. Plan Commission August 26, 2021

1120-1130 N. State, Chicago, Illinois

RESIDENTIAL-BUSINESS PLANNED DEVELOPMENT NO. _____ BULK REGULATIONS AND DATA TABLE

Gross Site Area (sf):	44,935
Area of Public Rights-of-Way (sf):	14,188
Net Site Area (sf)	30,747
Subarca A:	19,720
Subarea B:	11,027
Maximum Floor Area Ratio:	11.5
Subarea A:	16.8
Subarea B:	2.0
Maximum Permitted Dwelling Units:	
Subarea A:	304
Subarea B	0
Minimum Off-Street Parking Spaces:	132
Subarca A:	111 in Phase 1; 132 total in Phase 2
Subarea B	21 in Phase 1; 0 in Phase 2
Bicycle Parking Spaces:	180
Subarca A:	180
Subarca B	0
Minimum Off-Street Loading Spaces:	2 (10'x25') in Phase 1; 1 (10'x25') in Phase 2
Maximum Building Height:	
Subarea A:	345'
Subarea B:	57'
Minimum Setbacks:	In accordance with plans

EAST\181145083.7

				1	DUDUCATION	1
ARO Affor	dable Ho	using Profile F	[;] orm (A	AHP)	PUBLICATION	
Submit this form for projects City Council after October 13, 2	that are s 015). More i	ubject to the 20 information is online	15 ARO eat www.	(all proje w.cityofc	ects submitted to hicago.org/ARO.	
This completed form should be 10th Floor, Chicago, IL 60602.	E-mail: ARO	@cityofchicago.d	org		1 N LaSalle Street,	
Date: 6-21-21 DEVELOPMENT INFORMATIO Development Name: State and Development Address. 1120-30 Zoning Application Number, if ap	d Elm N. State		Ward	· 2		
If you are working with a Planner		what is his/her nam		. 2		
Type of City Involvement	City L	and	•	Planned	Development (PD)	
check all that apply	🗌 Finan	icial Assistance	~	Transit S	Served Location (TSL) pr	ojec
	🔲 Zonin	ig increase				
REQUIRED ATTACHMENTS:	the AHP will	not be reviewed u	ntil all re	quired do	cs are received	
ARO Web Form compl	eted and atta	ached - or submitte	d online o	on		
ARO "Affordable Unit [and attached (Excel)	
				•	hlighted are attached (p	df)
If ARO units proposed				-	e	,
If ARO units are CHA/	-					
	λατησηζεά Αξ	gency units, signed	acceptat		is allached (pur)	
DEVELOPER INFORMATION Developer Name Developer Contact Developer Address		150 N. Michigan	i suite 27	700 Chic	ago 60601	
Email kpairitz@newcastlelimite	ed.com	De	veloper F	hone 3	12 252 1401	
Attorney Name DLA Piper		Ą	Attorney F	Phone 3	312 368 7243	
TIMING Estimated date marketing will beg Estimated date of building permit* Estimated date ARO units will be	9/1/22	/1/23				
				<i></i>		

*the in-lieu fee, recorded covenant and \$5,000 per unit administration fee (for off-site units) are required prior to the issuance of any building permits, including the foundation permit.

PROPOSED UNITS MEET REQUIREMENTS (to be executed by Developer & ARO Project Manager)

Add	6-21-21	
Developer britheir agent	Date	_
$\partial \partial $	July 8, 2021	
Justin Root or Denise Roman, DOH	Date	_
	ARO	
AFFORDABLE R	EQUIREMENTS ORDINANCE	L

,

Last updated January 11, 2019

FINAL FUR



ARO Web Form

FINAL FOR PUBLICATION

Ŋ

Applicant Contact Information

Name: Kurt R Pairitz Email: kpairitz@newcastlelimited com

Development Inforn	lation
Address	Printed Date: 06/21/2021
Number From [.] 1120	Number To: 1130 Direction: N
Street Name: State	Postal Code: 60610
Development Name	
State and Elm	
Are you rezoning to do	vntown?: No
ls your project subject t	o the ARO Pilots?: 2015 ARO REQUIREMENTS APPLY
Information	
Ward: 2	ARO Zone: Downtown
Details	
ARO Ttrigger: DP	
Total Units 304	
Development Type: Re	nt
TSL Project: TSL-or FA	R doesn't exceed 3.5
Date Submitted: 06/21/	2021

Affordable Units 30 *On-site aff. Units 8

How do you intend to meet your required obiligation

On-Site: 8 Off-Site: 0

.

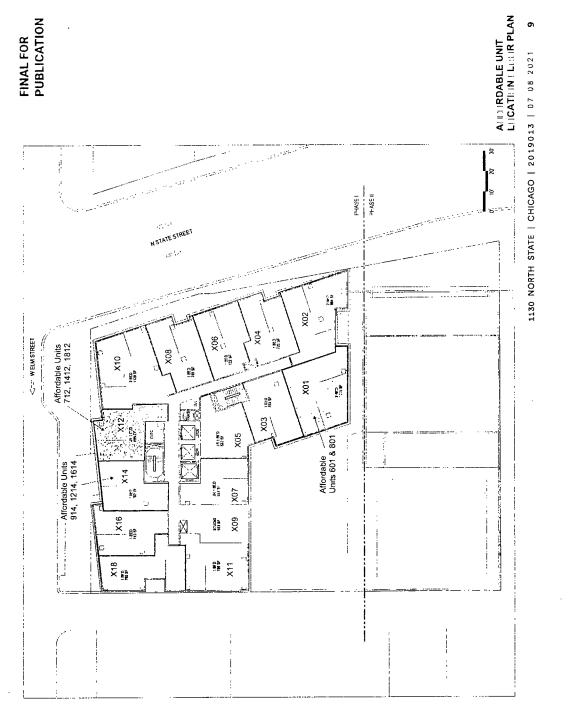
Requirements

On-Site to CHA or Authorized Agency: 0 Off-Site to CHA or Authorized agency: 0

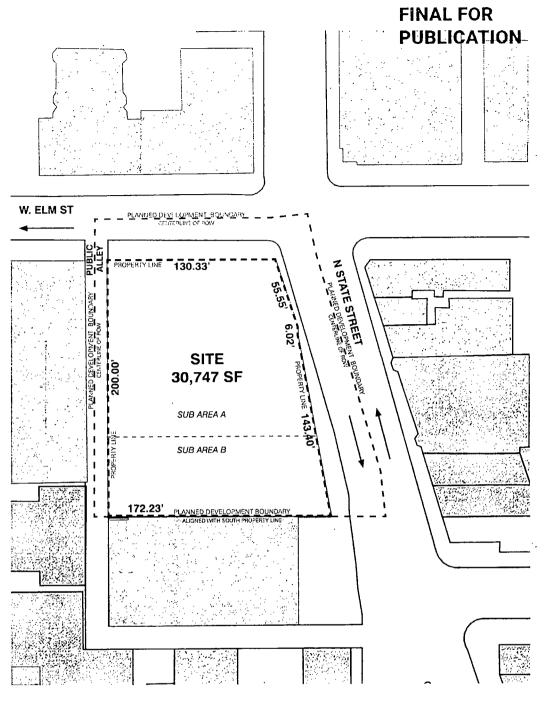
Total Units: 8 In-Lieu Fee Owed: 4,134,658

All projects with proposed ARO units must complete this tab

	Market Rate Units 🐇	Affordable Units				Summary	mary			
Parking	àvailable separatly 🐖	available separatly		ew -	market rate			ARO		
Laundry		Sex	unit type	how many?	% of total	avg. square footage	hów màny?*	% of total	.avg. square footage	affordable vs market square footage
Appliances			· studio	15	5%	553	0	%0	0	0%
Refrigerator age/EnergyStar/make/model/color	yes TBD	same as market rate	-one-bed	205	%69	735.	, u	75%	669	95%
Dishwasher	ves TBD	same as market rate	· two-bed	76	26%	1,129	. 2	25%	1,010	89%
age/EnergyStar/make/mode/color Stove/Oven age/EnergyStar/make/model/color	yes TBD	same as market rate								
Microwave age/EnergyStar/make/model/color	yes TBD	same as market rate								
Bathroom(s) how many? Half bath? Full bath?	1 Bedrm: 1 Bath 2 Bedrm: 2 Baths	1 Bedrm: 1 Bath 2 Bedrm: 2 Baths								
Kitchen countertops material	quartz	dņauts								
Flooring material	Luxury Vinyl Tile	ruxury Vinyl Tile								
HVAC	centrál heat pump	central heat pump								
Other										
	Zoning Annlic	Project Name State and Elm Zoning Annication number if annicable	State and E	E						
		Address		1120-30 N. State Street						
	ls this a	is this a For Sale or Rental Project?	Rental							
	Anticipate	Anticipated average psf rent/price?*	\$4/sf							
		Total Units in Project Total Affordable units	304 8							



see Newcastle



1

60'

0

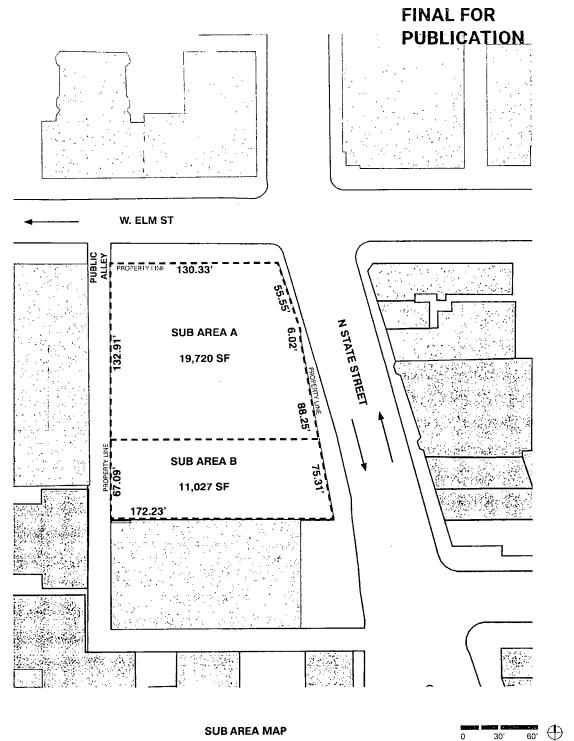
30'

PD BOUNDARY AND PROPERTY LINE MAP

Applicant: Quick's LLC Address: 1120-1130 N. State Introduced: May 26, 2021 Plan Commission: August 26, 2021

© 2021 Solomon Cordwell Buenz

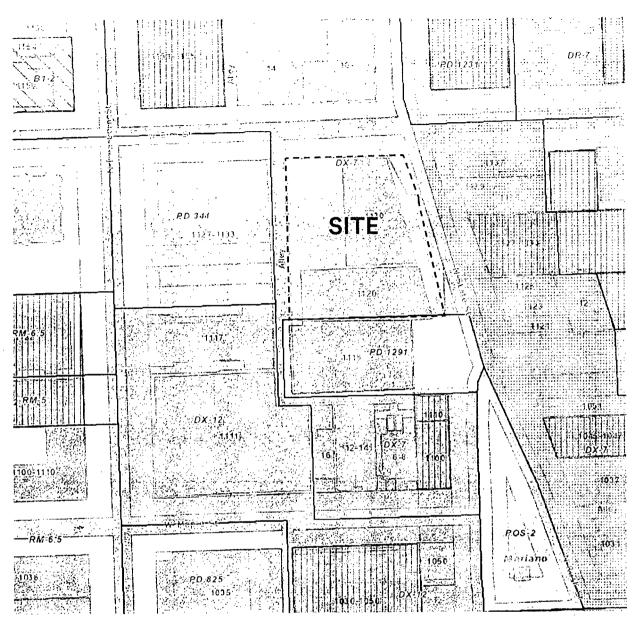
:Te



SUB AREA MAP

30: © 2021 Solomon Cordwell Buenz Applicant: Quick's LLC Address: 1120-1130 N. State Introduced: May 26, 2021 Plan Commission: August 26, 2021 30'

ł



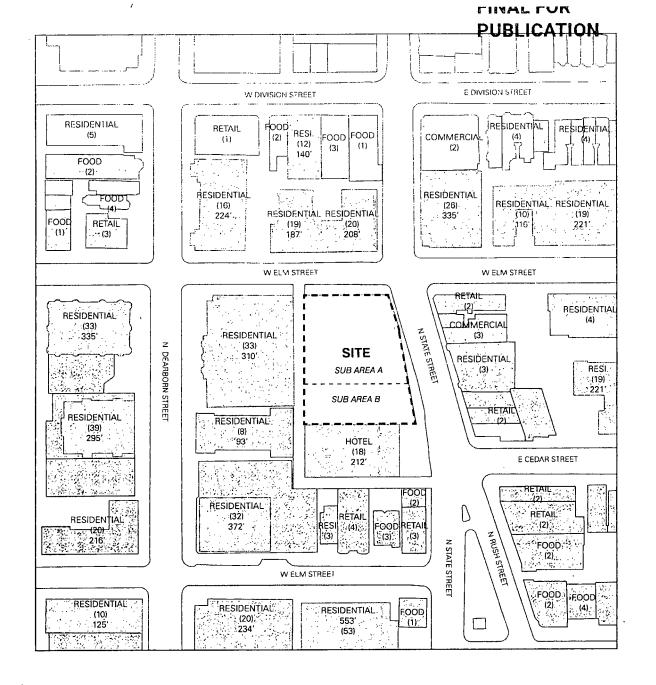
0 46' 96' (

SCB

Applicant: Quick's LLC Address: 1120-1130 N. State Introduced: May 26, 2021 Plan Commission: August 26, 2021

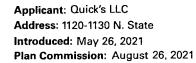
EXISTING ZONING MAP

© 2021 Solomon Corawell Buenz



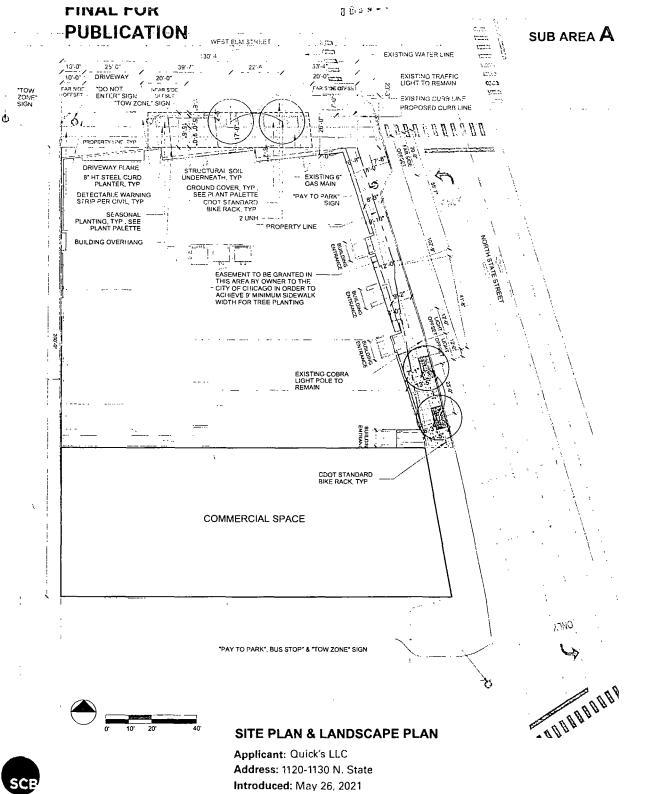
EXISTING LAND USE MAP

0 60' 120'



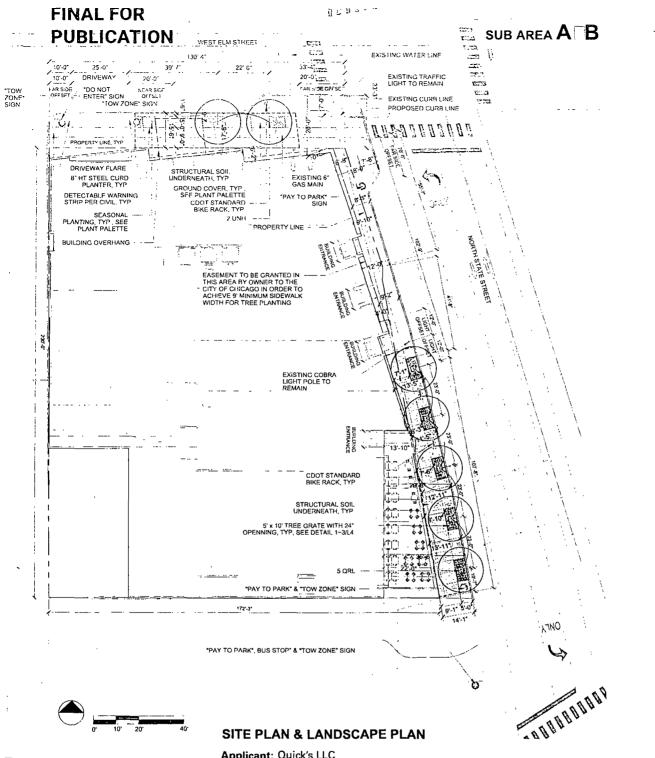


© 2021 Solomon Cordwell Buenz



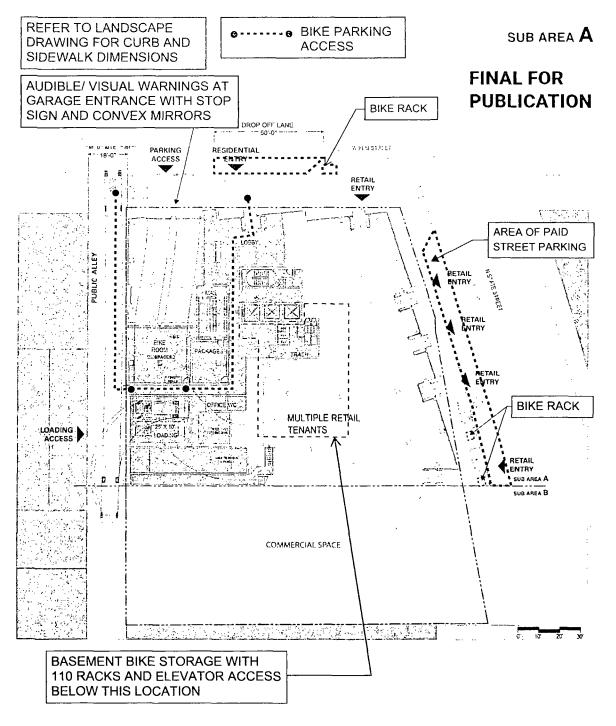
© 2021 Solomon Corowell Bucha

Plan Commission: August 26, 2021



© 2021 Solomon Cordwell Buenz

Ċ



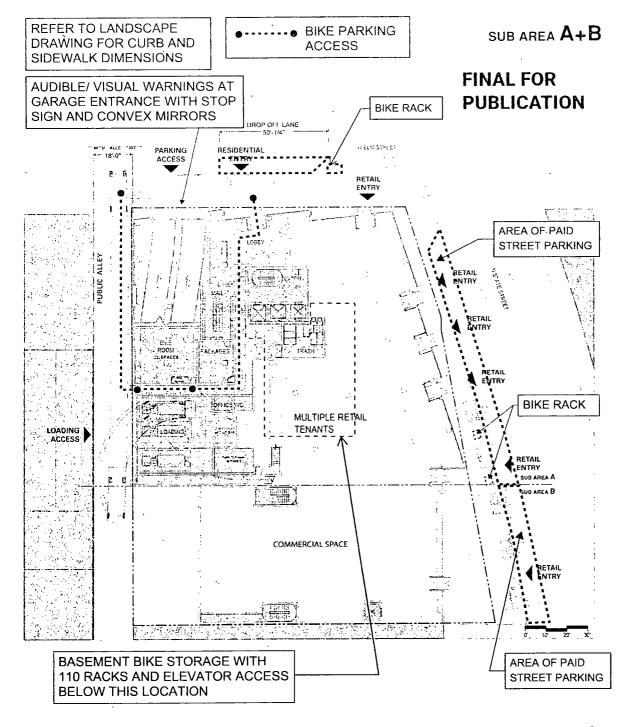
□R□UND PLAN



Applicant: Quick's LLC Address: 1120-1130 N. State Introduced: May 26, 2021 Plan Commission: August 26, 2021

© 2021 Solomon Cordwell Buerra

 \oplus



CROUND PLAN

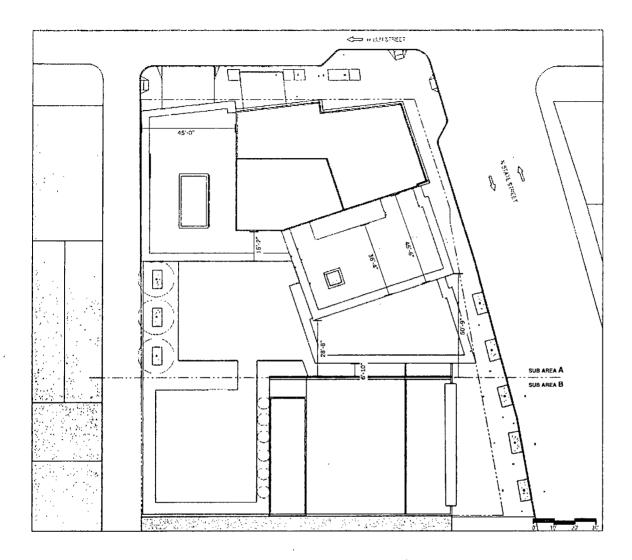
SCB

@ 2023 Solonion Cordwell Buenz

Applicant: Quick's LLC Address: 1120-1130 N. State Introduced: May 26, 2021 Plan Commission: August 26, 2021 \oplus

SUB AREA A+B

FINAL FOR PUBLICATION



ROOF PLAN

© 2021 Solomon Cordwell Buenz

Applicant: Quick's LLC Address: 1120-1130 N. State Introduced: May 26, 2021 Plan Commission: August 26, 2021 \oplus

.

BUILDING HEIGHT 345	SUB AREA	1
	FINAL FOR	
LEVEL 30 319'		~
· · · · · · · · · · · · · · · · · · ·	PUBLICATI	U
LEVEL 29 306'		
GLASS AND METAL HANDRAIL SYSTEM, TYP		
HGH PERFORMANCE GLAZING		
NINDOW WALL SYSTEM W/		
ALUMINUM MULLIONS, TYP METAL SLAB		
NCLOSURE, TYP		
-EVEL 21 223'		
ROJECTED ALUMINUM WIN- OW FRAME AT		
PPERABLE WINDOWS, TYP		
TONE EXPRESSED		
MENITY 57'		
T RETAIL STORE FROM		
T RETAIL STORE FROM		
TONE EXPRESSED FRAME IT RETAIL STORE FROM SLAZING, TYP METAL AND GLASS ANOPY SYSTEM, TYP		

NORTH ELEVATION

Introduced: May 26, 2021 Plan Commission: August 26, 2021

.

Applicant: Quick's LLC Address: 1120-1130 N. State 0 20' 40'

,

.

..

SCP

© 2021 Solomon Cordwell Buenz

.

BUILDING HEIGHT 345	SUB AREA 🖊
	FINAL FOR PUBLICATION
GLASS AND MFTAL HANDRAILSYSTEM, TYP	
HIGH PERFORMANCE GLAZING WINDOW WALL SYSTEM W/ ALUMINUM MULLIONS, TYP	
ENCLOSURE, TYP	
LEVEL 21 223'	
PROJECTED ALUMINUM WIN- DOW FRAME AT OPERABLE WINDOWS, TYP	
STONE EXPRESSED CLAD WING WALL, TYP AMENITY 57'	
STONE EXPRESSED FRAME AT RETAIL STORE FROM GLAZING, TYP METAL AND GLASS CANOPY SYSTEM, TYP GROUND 0'	
SU - Carlos	BAREA B SUB AREA A

EAST ELEVATION

0 20' 40'

.

c

© 2021 Sciemon Cordwell Buerz

BUILDING HEIGHT 345'	··		SUB AREA 🗚
SLASS AND METAL HANDRAIL			FINAL FOR
EVEL 30 319'			PUBLICATION
,			PUBLICATION
EVEL 29 306'			
HIGH PERFORMANCE GLAZING WINDOW WALL SYSTEM W/ ALUMINUM MULLIONS, TYP			
METAL SLAB			
PROJECTED ALUMINUM WIN- DOW FRAME AT			
EVEL 21 223'			<u>3. v.</u>
SLASS AND METAL HANDRAIL YSTEM, TYP			
AMENITY 57'			
DPENINGS IN PRECAST FOR DOG			
COLORED AND TEXTURED RECAST ENCLOSURE SYSTEM, TYP			
GROUND 0'			
		- Min	

SCP

© 2021 Solomon Cordwell Buenz

SOUTH ELEVATION

0 20' 40'

BUILDING HEIGHT 345		SUB AREA 🗛
LEVEL 30 319'		FINAL FOR
GLASS AND METAL HANDRAIL		PUBLICATION
SYSTEM, TYP		
HIGH PERFORMANCE GLAZING WINDOW WALL SYSTEM W/		
ALUMINUM MULLIONS, TYP		
METAL SLAB		
ENCLOSURE, TYP		
PROJECTED ALUMINUM WIN-		
DOW FRAME AT		
OPERABLE WINDOWS, TYP		
LEVEL 21 223'		
CLAD WING WALL, TYP		
GLASS AND METAL HANDRAIL		
SYSTEM, TYP		
1		
	· · · · · · · · · · · · · · · · · · ·	
· · · · · · · · · · · · · · · · · · ·		
AMENITY 57'		
OPENINGS IN PRECAST		
COLORED PRECAST		
ENCLOSURE SYSTEM, TYP		
÷		aurananananan maranan karanan karan
(2)11. 第1年 第1年		
ېې GROUND 0'		
and the second state of th	and the second	RUB AREA B
	WEST ELEVATION	
		0 201 401

SCE © 2021 Sclernon Cordwell Buenz

.

.

	SUB AREA A+
EVEL 30 319	
	PUBLICATION PUBLICATION
EVEL 29 306'	
GLASS AND METAL HANDRAIL	
YSTEM, TYP	
	The provide state of the second state of the second state of the second state of the second state of the second The second state of the second s
VINDOW WALL SYSTEM W/	
ENCLOSURE, TYP	
EVEL 91 007'	
LEVEL 21 223'	
	网络德国铁铜铁 化粘液制作相关酶 化化盐酸化物乙酸 化树树脂 使使用
PROJECTED ALUMINUM WIN-	
OPERABLE WINDOWS, TYP	
	· · · · · · · · · · · · · · · · · · ·
TONE EXPRESSED	
AMENITY 57'	
TONE EXPRESSED FRAME	
AT RETAIL STORE FROM	
METAL AND GLASS	
CANOPY SYSTEM, TYP	

NORTH ELEVATION

0 20'

40'

© 2021 Sciemon Cordwell Buenz

BUILDING HEIGHT 345		SUB AREA A+D
BOILDING ITERGITY 545		FINAL FOR
GLASS AND METAL HANDRAP SYSTEM, TYP		
HIGH PERFORMANCE GLAZING WINDOW WALL SYSTEM W/ ALUMINUM MULLIONS TYP		
METAL SLAB ENCLOSURE, TYP		
LEVEL 21 223'		
PROJECTED ALUMINUM WIN- DOW FRAME AT OPERABLE WINDOWS, TYP		The Distance of the Design of the
STONE EXPRESSED		
AMENITY 57'		
STONE EXPRESSED FRAME AT RETAIL STORE FROM GLAZING, TYP METAL AND GLASS CANOPY SYSTEM, TYP GROUND 0'		
	UNITED AT A SUBAREA BY SUBAREA A	
	EAST ELEVATION	0 20 46

EAST ELEVATION

0 20 46'

Applicant Quick's LLC Address: 1120-1130 N. State Introduced: May 26, 2021 Plan Commission: August 26, 2021

© 2021 Solomon Cordwell Buenz

SCB

GLASS AND METAL HANDRAIL	
SYSTEM, TYP	FINAL
LEVEL 30 319'	
LEVEL 29 306'	
HIGH PERFORMANCE GLAZING	
WINDOW WALL SYSTEM W/ ALUMINUM MULLIONS, TYP	
METAL SLAB	
ENCLOSURE, TYP	
PROJECTED ALUMINUM WIN-	
DOW FRAME AT OPERABLE WINDOWS, TYP	
LEVEL 21 223'	
• <u>-</u>	
GLASS AND METAL HANDRAIL	
SYSTEM, TYP	
AMENITY 57'	
COLORED PRECAST ENCLOSURE	
SYSTEM, TYP	
0 LOT LINE SOLID MASONRY WALL	
	이상은 것같은 것 것 것 같은 것 같은 것 같은 것 같이 같이 같이 같다.
	에 가는 것이 있었는데, 사가가 있었다. 가지 가지가 않았다. 같은 것은 사람들은 것이 있는 것 같은 것은 것은 것은 것이 같다.
GROUND 0'	12、2004的支持的第一组合用的主要。在1993年14日

AA+B

FOR CATION

56

SOUTH ELEVATION

0 20' 40'

Applicant: Quick's LLC Address: 1120-1130 N. State Introduced: May 26, 2021 Plan Commission: August 26, 2021

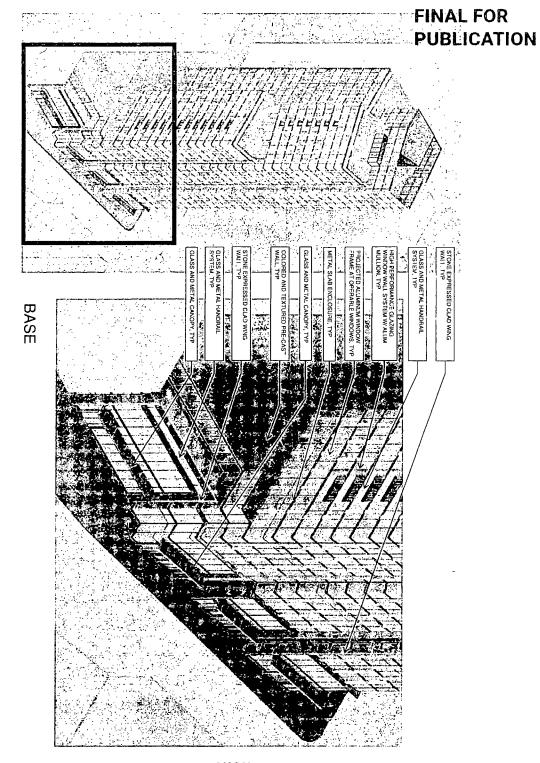
© 2021 Solomon Cordwell Buenz

		SUB AREA 🗛 🗄
LEVEL 30 319'		FINAL FOR
GLASS AND METAL HANDRAIL		PUBLICATION
SYSTEM, TYP		
HIGH PERFORMANCE GLAZING WINDOW WALL SYSTEM W/		
ALUMINUM MULLIONS, TYP		
METAL SLAB		
PROJECTED ALUMINUM WIN-		
DOW FRAME AT DPERABLE WINDOWS, TYP		
LEVEL 21 223'		
STONE EXPRESSED		
GLASS AND METAL HANDRAIL		
SYSTEM, TYP		
MENITY 57'		
OPENINGS IN PRECAST		
OLORED PRECAST		
ENCLOSURE SYSTEM, TYP		
GROUND O'		
	SUB AREA A	SUB AREA B
	WEST ELEVATION	

Applicant: Quick's LLC Address: 1120-1130 N. State Introduced: May 26, 2021 Plan Commission: August 26, 2021

© 2021 Salomon Cordwell Buenz

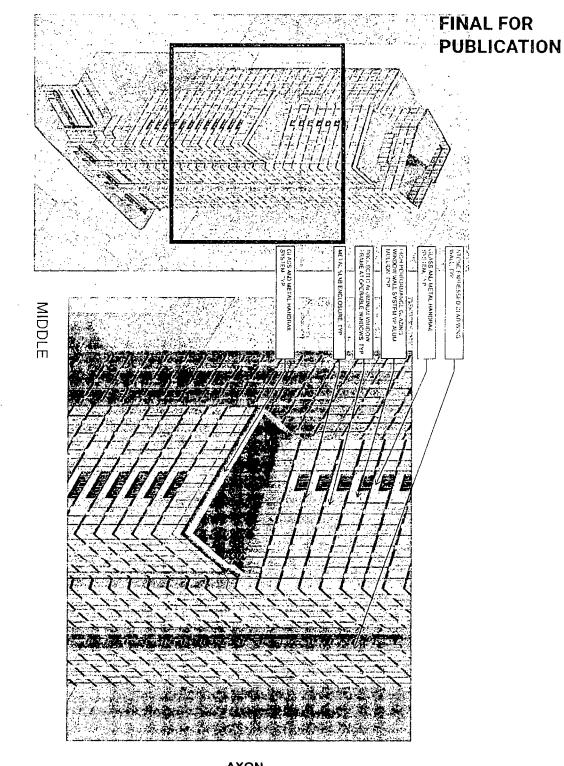
SCB





AXON Applicant: Quick's LLC Address: 1120-1130 N. State Introduced: May 26, 2021 Plan Commission: August 26, 2021

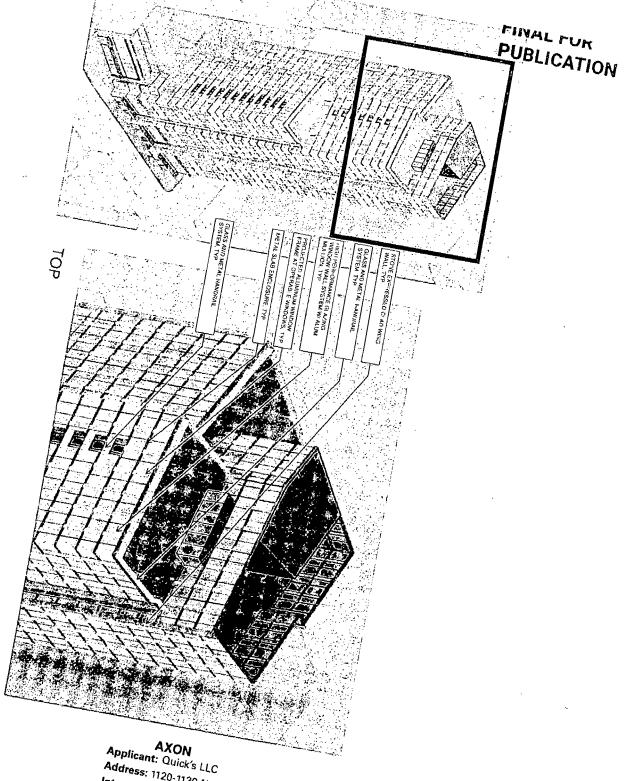
© 2021 Solomon Cordwell Suenz





AXON Applicant: Quick's LLC Address: 1120-1130 N. State Introduced: May 26, 2021 Plan Commission: August 26, 2021

© 2021 Solomon Cordwell Buenz



Solomon Cordwell Buonz

P

Address: 1120-1130 N. State

Auguress, 1720-1730 IV. State Introduced: May 26, 2021 Plan Commission: August 26, 2021



DEPARTMENT OF PLANNING AND DEVELOPMENT CITY OF CHICAGO

MEMORANDUM

To: Alderman Tom Tunney Chairman, City Council Committee on Zoning

From: Maurice D. Cox

Chicago Plan Commission

Date: August 26, 2021

Re: Proposed Residential-Business Planned Development (1120-30 North State Street)

On August 26, 2021, the Chicago Plan Commission recommended approval of the proposed Residential-Business Planned Development, submitted by Quick's LLC. The applicant is proposing to rezone the site from DX-7 (Downtown Mixed-Use) to a Residential-Business Planned Development to construct a 345'-tall mixed-use, two-phased development, containing a total of 304 residential units, 132 accessory parking spaces, and commercial space. The first phase (Subarea A) is proposed to include all 304 residential units, approximately 10,000 square feet of commercial space, with a total FAR (Floor Area Ratio) of 16.8. The second phase (Subarea B) is proposed to include approximately 21,700 square feet of commercial space with a total FAR of 2.0. A 4.5 FAR (Floor Area Ratio) bonus will be taken and the overall FAR of the planned development will be 11.5. A copy of the proposed ordinance, planned development statements, bulk table and exhibits are attached. I would very much appreciate your assistance in having this introduced at the next possible City Council Committee on Zoning.

Also enclosed is a copy of the staff report to the Plan Commission which includes the Department of Planning and Development, Bureau of Zoning recommendation and a copy of the resolution. If you have any questions in this regard, please do not hesitate to contact Emily Thrun at 312-744-0756.

Cc: PD Master File (Original PD, copy of memo)

121 NORTH LASALLE STREET, ROOM 1000, CHICAGO, ILLINOIS 60602