

City of Chicago

Office of the City Clerk

Document Tracking Sheet



SO2021-2456

Meeting Date:

Sponsor(s):

Type:

Title:

Committee(s) Assignment:

6/25/2021

Misc. Transmittal

Ordinance

Zoning Reclassification Map No. 1-G at 1201-1235 W Washington Blvd/22-42 N Racine Ave - App No. 20742 Committee on Zoning, Landmarks and Building Standards

#20742

ORDINANCE

FINAL FOR PUBLICATION

BE IT ORDAINED BY THE CITY COUNCIL OF THE CITY OF CHICAGO:

SECTION 1. Title 17 of the Municipal Code of Chicago, the Chicago Zoning Ordinance, is hereby amended by changing all of the C1-3 Neighborhood Commercial District symbols and indications as shown on Map No. 1-G in the area bounded by:

West Washington Boulevard; North Racine Avenue; the alley next south of West Washington Boulevard; and a line 333.91 feet west of North Racine Avenue

to those of a DX-5 Downtown Mixed-Use District which is hereby established in the area described above.

SECTION 2. Title 17 of the Municipal Code of Chicago, the Chicago Zoning Ordinance, is hereby amended by changing all the current DX-5 Downtown Mixed-Use District symbols and indications as shown on Map No. 1-G in the area bounded by:

West Washington Boulevard; North Racine Avenue; the alley next south of West Washington Boulevard; and a line 333.91 feet west of North Racine Avenue

to those of a Residential Business Planned Development which is hereby established in the area described above.

SECTION 3. This Ordinance shall be in force and effect from and after its passage and due publication.

Property Address:

1201-35 West Washington Boulevard/22-42 North Racine Avenue

BUSINESS PLANNED DEVELOPMENT STATEMENTS

FINAL FOR PUBLICATION

1. The area delineated herein as Business Planned Development Number _____, ("Planned Development") consists of approximately 66,856 square feet of property which is depicted on the attached Planned Development Boundary, Property Line and Sub-Area Map ("Property") and is owned or controlled by the Applicant. DAC Developments, LLC.

2. The requirements, obligations and conditions contained within this Planned Development shall be binding upon the Applicant, its successors and assigns and, if different than the Applicant, the legal title holders and any ground lessors. All rights granted hereunder to the Applicant shall inure to the benefit of the Applicant's successors and assigns and, if different than the Applicant, the legal titleholder and any ground lessors. Furthermore, pursuant to the requirements of Section 17-8-0400 of the Chicago Zoning Ordinance, the Property, at the time of application for amendments, modifications or changes (administrative, legislative or otherwise) to this Planned Development are made, shall be under single ownership or designated control. Single designated control is defined in Section 17-8-0400 of the Zoning Ordinance.

3. All applicable official reviews, approvals or permits are required to be obtained by the Applicant or its successors, assignces or grantees. Any dedication or vacation of streets or alleys or grants of easements or any adjustment of the right-of-way shall require a separate submittal to the Department of Transportation on behalf of the Applicant or its successors, assigns or grantees. Any requests for grants of privilege, or any items encroaching on the public way, shall be in compliance with the Planned Development.

Ingress or egress shall be pursuant to the Planned Development and may be subject to the review and approval of the Departments of Planning and Development and Transportation. Closure of all or any public street or alley during demolition or construction shall be subject to the review and approval of the Department of Transportation.

Pursuant to a negotiated and executed Perimeter Restoration Agreement ("Agreement") by and between the Department of Transportation's Division of Infrastructure Management and the Applicant, the Applicant shall provide improvements and restoration of all public way adjacent to the property, which may include, but not be limited to, the following as shall be reviewed and determined by the Department of Transportation's Division of Infrastructure Management:

- Full width of streets
- Full width of alleys
- Curb and gutter
- Pavement markings
- Sidewalks
- ADA crosswalk ramps
- Parkway & landscaping

The Perimeter Restoration Agreement must be executed prior to any Department of Transportation and Planned Development Part II review permitting. The Agreement shall reflect that all work must

comply with current Rules and Regulations and must be designed and constructed in accordance with the Department of Transportation's Construction Standards for work in the Public Way and in compliance with the Municipal Code of Chicago Chapter 10-20. Design of said improvements should follow the Department of Transportation's Rules and Regulations for Construction in the Public Way as well as The Street and Site Plan Design Guidelines. Any variation in scope or design of public way improvements and restoration must be approved by the Department of Transportation.

4. This Plan of Development consists of seventeen (17) Statements: a Bulk Regulations Table; an Existing Zoning Map; an Existing Land-Use Map; a Planned Development Boundary, Property Line and Sub-Area Map; a Site Plan; a Right of Way Adjustment Plan; a Ground Floor Plan: Building Elevations; and Axonometric Views submitted herein. In any instance where a provision of this Planned Development conflicts with the Chicago Building Code, the Building Code shall control. This Planned Development conforms to the intent and purpose of the Zoning Ordinance, and all requirements thereto, and satisfies the established criteria for approval as a Planned Development. In case of a conflict between the terms of this Planned Development Ordinance and the Zoning Ordinance, this Planned Development Ordinance shall control.

5. The following uses are permitted in the area delineated herein as a Business Planned Development:

Sub-Area A: Cultural Exhibits and Libraries; Day Care; Animal Services; Artist Work or Sales Space; Business Equipment Sales and Service; Business Support Services (except as more specifically regulated); Urban Farm, Rooftop Operation; Communication Service Establishments; Eating and Drinking Establishments (all and including Taverns and Outdoor Patio if located on a rooftop or if located at-grade level); Food and Beverage Retail Sales (including liquor sales as an accessory use); Entertainment and Spectator Sports (excluding Inter-Track Wagering Facility); Indoor Special Event including incidental liquor sales; Financial Services (excluding payday loan stores, pawn shops and drive-thru facilities); Medical Service; Office; Personal Service; Repair or Laundry Service, Consumer; Retail Sales; Participant Sports and Recreation; Artisan Manufacturing, Production and Industrial Services; Co-located Wireless Communications Facilities; accessory parking and accessory uses.

Sub-Arca B: Cultural Exhibits and Libraries; Day Care; Animal Services; Artist Work or Sales Space; Business Equipment Sales and Service; Business Support Services (except as more specifically regulated); Urban Farm, Rooftop Operation; Communication Service Establishments; Eating and Drinking Establishments (all and including Taverns and Outdoor Patio if located on a rooftop or if located at-grade level); Food and Beverage Retail Sales (including liquor sales as an accessory use); Entertainment and Spectator Sports (excluding Inter-Track Wagering Facility); Indoor Special Event including incidental liquor sales; Financial Service; (excluding payday loan stores, pawn shops and drive-thru facilities); Hotel; Medical Service; Office; Personal Service; Repair or Laundry Service, Consumer; Retail Sales; Participant Sports and Recreation; Co-located Wireless Communications Facilities; Residential units; accessory parking and accessory uses.

Sub-Area C: Cultural Exhibits and Libraries; Day Care; Animal Services; Artist Work or Sales Space; Business Equipment Sales and Service; Business Support Services (except as more

specifically regulated); Urban Farm, Rooftop Operation; Communication Service Establishments; Eating and Drinking Establishments (all and including Taverns and Outdoor Patio if located on a rooftop or if located at-grade level); Food and Beverage Retail Sales (including liquor sales as an accessory use); Entertainment and Spectator Sports (excluding Inter-Track Wagering Facility); Indoor Special Event including incidental liquor sales; Financial Services (excluding payday loan stores, pawn shops and drive-thru facilities); Medical Service; Office; Personal Service; Repair or Laundry Service, Consumer; Retail Sales; Participant Sports and Recreation; Artisan Manufacturing, Production and Industrial Services; Co-located Wireless Communications Facilities; accessory parking and accessory uses.

6. On-Premise signs and temporary signs, such as construction and marketing signs, shall be permitted within the Planned Development, subject to the review and approval of the Department of Planning and Development. Off-Premise signs are prohibited within the boundary of the Planned Development. Such approval will not be unreasonably withheld.

7. For purposes of height measurement, the definitions in the Zoning Ordinance shall apply. The height of any building shall also be subject to height limitations, if any, established by the Federal Aviation Administration.

8. Upon review and determination, "Part II Review", pursuant to Section 17-13-0610 of the Zoning Ordinance, a Part II Review Fee shall be assessed by the Department of Planning and Development. The fee, as determined by staff at the time, is final and binding on the Applicant and must be paid to the Department of Revenue prior to the issuance of any Part II approval.

9. The Applicant acknowledges and agrees that the rezoning of the Property from C1 -3 to DX-5. and then to this Residential Business Planned Development, for construction of the Project triggers the requirements of Section 2-44-080 of the Municipal Code of Chicago (the "Affordable Requirements Ordinance" or the "ARO"). The Applicant further acknowledges and agrees that the Property is located in the Near North/Near West Pilot Area, pursuant to Section 2-44-090 of the Municipal Code of Chicago (the "Near North/Near West ARO Pilot Area Ordinance" or the "Pilot"). The Near North/Near West Pilot Area is divided into two zones: the Near North Zone and the Near West Zone. The Property is located in the Near North Zone. In the Near North Zone, pursuant to the ARO, the percentage of units in a residential housing project required to be affordable for a period of 30 years, whether rental or for-sale, is increased from 10% to 20%. Any developer of a residential housing project in the Near North Zone must provide the first 10% of units required to be affordable (the "First Units") either: (i) in the residential housing project, or (ii) with the approval of the Commissioner of the Department of Housing ("DOH"), subject to the transition provisions of Section 2-44-040(c), in consultation with the Commissioner of the Department of Planning and Development ("DPD") as appropriate, in an off-site location within two miles of the Property and in the same or a different higher income area or downtown district, or (iii) any combination of (i) and (ii). In addition, the developer must provide the second 10% of units required to be affordable (the "Additional Units") either: (i) in the residential housing project, or (ii) with the approval of the Commissioner of DOH (subject to the transition provisions of Section 2-44-040(c)), in consultation with the Commissioner of DPD as appropriate, in an off-site location anywhere within the Near North/Near West Pilot Area, regardless of distance from the project or income area, or (iii) any combination of (i) and (ii).

The project has a total of 288 housing units. As a result, the Applicant's affordable housing obligation is 58 affordable units (20% of 288, rounded up), consisting of 29 First Units and 29 Additional Units. The Applicant has agreed to satisfy its affordable housing obligation by providing the First Units and the Additional Units in the rental building to be constructed in the Planned Development, as set forth in the Affordable Housing Profile attached hereto. In accordance with the ARO Pilot, the Applicant is required to lease the First Units to households earning up to 60% of the Chicago Primary Metropolitan Statistical Area median income ("AMI") at prices affordable to households at such income level, and the Additional Units to households earning up to 80% or 100% of AMI, as determined by rule and approved by the Commissioner of DOH at prices affordable to households at such income level. If the Applicant subsequently reduces (or increases) the number of housing units in the project, or elects to build a for-sale project instead of a rental project, or (with the DOH Commissioner's approval) elects to construct off-site units instead of onsite units, the Applicant shall update and resubmit the Affordable Housing Profile to DOH for review and approval. DOH may adjust the requirements to reflect any such change without amending the Planned Development.

Prior to the issuance of any building permits for any residential building in the Planned Development, including, without limitation, excavation or foundation permits, the Applicant must execute and record an Affordable Housing Agreement (AHA) in accordance with Section 2-44-080(L). The terms of the AHA and any amendments thereto are incorporated herein by this reference. The Applicant acknowledges and agrees that the AHA will be recorded against the Planned Development, or the applicable portion thereof, and will constitute a lien against such property. The Commissioner of DOH may enforce remedies for any breach of this Statement 9, including any breach of any AHA, and enter into settlement agreements with respect to any such breach, subject to the approval of the Corporation Counsel, without amending the Planned Development.

10. The Site and Landscape Plans shall be in substantial conformance with the Landscape Ordinance and any other corresponding regulations and guidelines, including Section 17-13-0800. Final landscape plan review and approval will be by the Department of Planning and Development. Any interim reviews associated with site plan review or Part II reviews, are conditional until final Part II approval.

11. The Applicant shall comply with Rules and Regulations for the Maintenance of Stockpiles promulgated by the Commissioners of the Departments of Streets and Sanitation, Fleet and Facility Management and Buildings, under Section 13-32-085, or any other provision of the Municipal Code of Chicago.

12. The terms and conditions of development under this Planned Development ordinance may be modified administratively, pursuant to section 17-13-0611-A of the Zoning Ordinance, by the Zoning Administrator upon the application for such a modification by the Applicant, its successors and assigns and, if different than the Applicant, the legal title holders and any ground lessors.

13. The Applicant acknowledges that it is in the public interest to design, construct and maintain the project in a manner which promotes, enables and maximizes universal access throughout the Property. Plans for all buildings and improvements on the Property shall be reviewed and approved

by the Mayor's Office for People with Disabilities to ensure compliance with all applicable laws and regulations related to access for persons with disabilities and to promote the highest standard of accessibility.

14. The Applicant acknowledges that it is in the public interest to design, construct, renovate and maintain all buildings in a manner that provides healthier indoor environments, reduces operating costs and conserves energy and natural resources. For improvements within Sub-Area A of the Planned Development, the Applicant shall obtain the number of points necessary to meet the requirements of the Chicago Sustainable Development Policy, in effect at the time the Part II review process is initiated for each improvement that is subject to the aforementioned Policy and must provide documentation verifying compliance.

15. The Applicant acknowledges that it is the policy of the City to maximize opportunities for Minority and Women-owned Business Enterprises ("M/WBEs") and city residents to compete for contracts and jobs on construction projects approved through the planned development process. As the improvements within Sub-Areas A and C of the Planned Development have been previously constructed, the obligations contained within this Statement only shall apply to any improvements in Sub-Arca B of the Planned Development. To assist the city in promoting and tracking such M/WBE and city resident participation, an applicant for planned development approval shall provide information at three points in the city approval process. First, the applicant must submit to DPD, as part of its application for planned development approval, an M/WBE Participation Proposal. The M/WBE Participation Proposal must identify the applicant's goals for participation of certified M/WBE firms in the design, engineering and construction of the project, and of city residents in the construction work. The city encourages goals of 26% MBE and 6% WBE participation (measured against the total construction budget for the project or any phase thereof), and (ii) 50% city resident hiring (measured against the total construction work hours for the Sub-Arca B improvements or any phase thereof). The M/WBE Participation Proposal must include a description of the Applicant's proposed outreach plan designed to inform M/WBEs and city residents of job and contracting opportunities. Second, at the time of the Applicant's submission for Part II permit review for Sub-Area B improvements or any phase thereof, the Applicant must submit to DPD (a) updates (if any) to the Applicant's preliminary outreach plan, (b) a description of the Applicant's outreach efforts and evidence of such outreach, including, without limitation, copies of certified letters to M/WBE contractor associations and the ward office of the alderman in which the project is located and receipts thereof; (c) responses to the Applicant's outreach efforts, and (d) updates (if any) to the applicant's M/WBE and city resident participation goals. Third, prior to issuance of a Certificate of Occupancy for the Sub-Area B improvements or any phase thereof, the Applicant must provide DPD with the actual level of M/WBE and city resident participation in the project or any phase thereof, and evidence of such participation. In addition to the forgoing, DPD may request such additional information as the department determines may be necessary or useful in evaluating the extent to which M/WBEs and city residents are informed of and utilized in planned development projects. All such information will be provided in a form acceptable to the Zoning Administrator. DPD will report the data it collects regarding projected and actual employment of M/WBEs and city residents in planned development projects twice yearly to the Chicago Plan Commission and annually to the Chicago City Council and the Mayor.

16. This Planned Development shall be governed by Section 17-13-0612 of the Zoning Ordinance. Should this Planned Development ordinance lapse, the Commissioner of the Department of Planning and Development shall initiate a Zoning Map Amendment to rezone the property to a DX-5 Downtown Mixed-Use District.

17. The Applicant is retaining the existing buildings at 1201 and 1229 W. Washington Boulevard. In general, the masonry and stone features of their street-facing facades should be retained and preserved as much as reasonably possible, while any changes should be compatible with the building's historic character. Future work proposed to the street-facing facades shall be subject to the review and approval of the Department of Planning and Development as a part of the Part II Review. Such approval will not be unreasonably withheld.

Applicant:DAC Developments, LLCAddress:1201-35 West Washington Boulevard/22-42 North Racine AvenueIntroduction Date:June 23, 2021Plan Commission Date: August 26, 2021

.

. .

PLAN OF DEVELOPMENT BULK REGULATIONS AND DATA TABLE	FINAL FOR PUBLICATION
GROSS SITE AREA:	91,161.62 sq. ft.
AREA REMAINING IN THE PUBLIC RIGHT-OF-WAY:	24,388.62 sq. ft.
NET SITE AREA:	66.856.00 sq. ft.
Sub Area A:	27,893.00 sq. ft.
Sub Area B:	20,051.00 sq. ft.
Sub Area C:	18,912.00 sq. ft.
MAXIMUM FLOOR AREA RATIO:	5.00
Sub-Area A:	2.69
Sub-Area B:	11.25
Sub-Area C:	1.80
MAXIMUM NUMBER OF DWELLING UNITS:	
Sub-Area A:	0
Sub-Area B:	288
Sub-Area C:	0
MAXIMUM HOTEL KEY COUNT:	154
MAXIMUM BUILDING HEIGHT:	
Sub-Area A:	108 feet
Sub-Area B:	213 fect
Sub-Area C:	57 feet
MINIMUM NUMBER OF OFF-STREET PARKING SPACES:	183
Sub-Area A:	50
Sub-Area B:	110
Sub-Area C:	23
MINIMUM NUMBER OF OFF-STREET LOADING BERTHS:	
Sub-Area A:	3
Sub-Area B:	1
Sub-Area C:	1
MINIMUM BICYCLE PARKING SPACES:	185
MINIMUM SETBACKS FROM PROPERTY LINE:	In accordance with Plans

RESIDENTIAL BUSINESS PLANNED DEVELOPMENT

.

•

*For each hotel key added to the project, the dwelling unit count will be reduced accordingly in a 1 to 1 ratio

Milwauke October 1 to the Dep denise.ro	e Pilot or Pilsen/Li 3, 2015). More info artment of Housing	ttle Village Pilot mation is online a (DOH), 121 N LaS go.org or justin.r	Ordinances (all t www.cityofch Salle Street, 10th oot@cityofchic	5 ARO, Near North/Near West Pilot, I projects submitted to City Council after icago.gov/ARO: Submit the completed Floor, Chicago, IL 60602. E-mail: iago.org. Applications that include
Developme Developme Zoning App	-21 MENT INFORMATI nt Name: Washing nt Address: 1201-3 lication Number, if a vorking with a Plann	ton Place 35 W. Washingto pplicable: 20742		FINAL FOR PUBLICATION Ward: 27
Type of Cit	ty Involvement	City Land	1	Planned Development (PD)
check all th		Financial	Assistance crease	Transit Served Location (TSL) project
REQUIRE	D ATTACHMENTS	: the AHP will not	be reviewed un	til all required docs are received
K] A	RO Web Form com	pleted and attache	ed - or submitted	online on
				sheet completed and attached (Excel)
	ARO units propose	d, Dimensioned Flo	oor Plans with af	fordable units highlighted are attached (<i>pdf</i>)
If	ARO units propose	d are off-site, requi	ired attachments	are included (see next page)
If	ARO units are CHA	/Authorized Agend	cy units, signed a	acceptance letter is attached (pdf)
Developer N Developer C Developer A Email nme	ontact Nick Melro	Salle Dr. apital.com		reloper Phone 641-330-4019 ttorney Phone 312-617-8900
Estimated da	ate marketing will be ate of building perm ate ARO units will b	it* 4-1-22		
*the in-lieu f		ant and \$5,000 p	er unit administr	ration fee (for off-site units) are required prior

X

.

J.J.	7/26/21	
Developer or their agent	Date	
Print My	7/26/2021	
Ricardo Lopez, ARO Project Manager	Date	



ARO Web Form

FINAL FOR PUBLICATION

.

Applicant Contact Information Name. Michael Ezgur Email. mezgur@gmail.com

Development Infor	mation	
Address	Submitted	Date: 07/26/2021
Number From: 1201 Street Name: washing	Number To: 12	35 Direction: W Postal Code. 60607
Development Name Washington Place		
Are you rezoning to do Is your project subject	owntown?: Yes to the ARO Pilots?: PILOTS APP	ΡĹΥ
Information		
Ward: 27	ARO Zone: Downtown	Pilot Area: Near North
Details		
	wn Planned Development	
Total Units: 288		
Development Type: Re Date Submitted: 07/23		
	₩ZUZ I	

Requirements

First ARO Units: 29 Additional ARO Units: 29

How do you intend to meet your ARO obligation for the First ARO Units?

On-Site: 29 Off-Site: 0 On-Site to CHA or Authorized agency: 0 Off-Site to CHA or Authorized agency: 0 Total Units: 29

.

How do you intend to meet your ARO obligation for the Additional ARO Units?

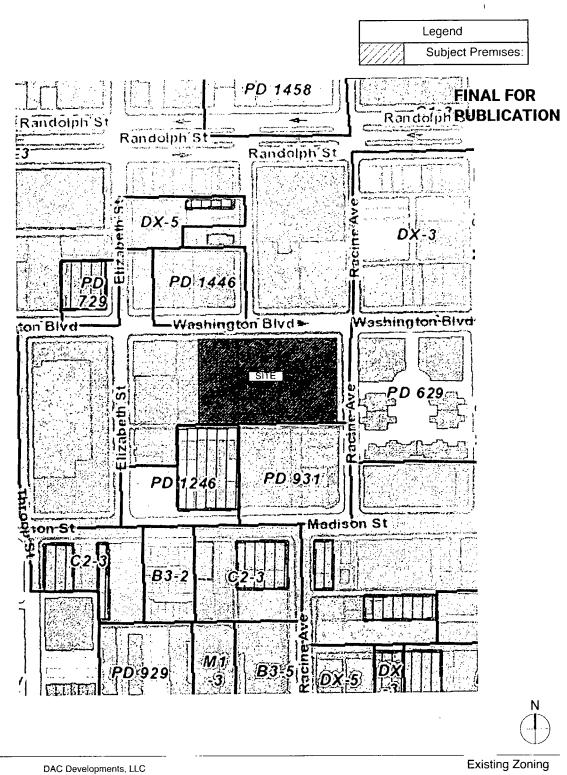
Will the Units be 80% AMI or 100% AMI 100% AMI On-Site: 29 Off-Site: 0 On-Site to CHA or Authorized agency: 0 Off-Site to C Total Units. 29

Off-Site to CHA or Authorized agency 0

THIS IS A PRELIMINARILY APPROVED AHP, WHICH WILL BE REVISED WHEN FURTHER PROJECT DETAILS ARE DETERMINED. The revised AHP must comply and meet the requirements set in the ARO Rules and Regulations - RL, 7/26/2021

		Market Rate Units 1997		First Affordat	ile Units	Addit	onal Afford	able Units	.	Project Nar	Project Name Washington Place	on Place		
Parking		110 spaces in the building r_{z}	ullidnĝ 🖂	110 Spaces in Building	Building	110 SF	110 Spaces In Building	Iding	Zoning	Zoning Application number, if applicable 20742	ole 20742			
Laundry		lin Unit: 🔧 👘		In Unit		In Unit			1					
Appliances					$X \in \mathbb{R}^{n}$				20					
Refrigerator oge/EnergyStor/moke/model/color	e/model/color	Ves, Manufacturer, TBD V	TBD/	Same as market rate	tet rate	Same	Same as market rate	ate	1.14		Addrord 1301 35 W Workhood	Machinettee		
Dishwasher		Yes, Manufacturer TBD 😳 😳	TBD .	Same as market rate	ket rate	Same	Same as market rate	ate		is this a For Sale or Rental Project?	t? Rental			
age/EnergyStar/make/model/calor	e/model/calor	1999 (1999) - 1999 (1999) - 1999 (1999) - 1999 (1999) - 1999 (1999) - 1999 (1999) - 1999 (1999) - 1999 (1999) -	10.00	Same`as market rate: 🖉	ket rate: 🖉	Same	Säme äs market räte	ate	E Far	If a For Sale Project, will you offer ARO				Ł
Stove/Oven		Yes, Manufacturer (180 - 5 - 5 -	TBD	Same as market rate	ket rate	Same	Same as market rate	ate	- 	units as rentals (Near North only)? N/A	V/N 2(/			
age/EnergyStar/make/model/color	e/model/color			Same äs market rate	ket rate	Same	Same as market rate.	ate.	Ant	Anticipated average psf rent/price 2+	71 53 00			Ì.
Microwave		Yes, Manufacturer TBD	TBD	Same as market rate.	cet rate	Same	Same as market rate	ate		Total Units in Project	ect 288			
age/EnergyStar/make/model/color	e/model/color											Will First		
Bathroom(s)			N 0. 88	44.5					12.			Units be		
how many?		Yes, Minimum 1 per uni	er unit	Yes, Minimum 1 per unit	n 1 per unit		Yes, Minimum 1 per unit	ber unit				on-site or		
Half bath 2 Full bath 2									5.	First Units (10% of total)	al) 29	off-site	off-site? on-site	
Kitchen countertops material		TBD	1997 - 1997 -	Same as market rate	ket rate	Same	Same as market rate	ate		, 2000-1,		Additional	<u></u>	
Flooring		TBD			11.11.11.11.11.11.11.11.11.11.11.11.11.		Como as marked and		Ŀ.	total. less number of		Units be		
material			1. N. S.						5.2	"First Units")	52	0.1	off-cure on-site	
HVAC		TBD	1.24	Same as market rate	ket rate	Same	Same as market rate	ate				;		
Other		TBD	1. Sec. 1.	Same as market rate	ket rate.	Same	Same as market rate	ate:	::					
:			1.1						ہ י : ا					
	market rate		1	First ARO Units		Α.	Additional ARO Units	PO Units	•					
how		hòw	84 A P	10		how	0,126,224,1	- C.	affordabl e v.					
many?		fic many?		footage foo		many?	5	footage	square footage					
studio 106	14.0% (#C	#DIV/01	45%	0# i0//i0#	#DIV/0I	1 - 13 - 1 - C	45%	i0/ntd#	#DIV/01					
one-bed 84	0# %4E	#DiV/0i	1 9696	0# 10//id#	#DIV/01	π	34%	# i0//10#	io/via#					
two-bed 41	18% . 4D	#DIV/01	1796	G# . I0/AIG#	 i0/AID# 	· · · · ·	17%	.io/via#	i0///IC#					

ŕ



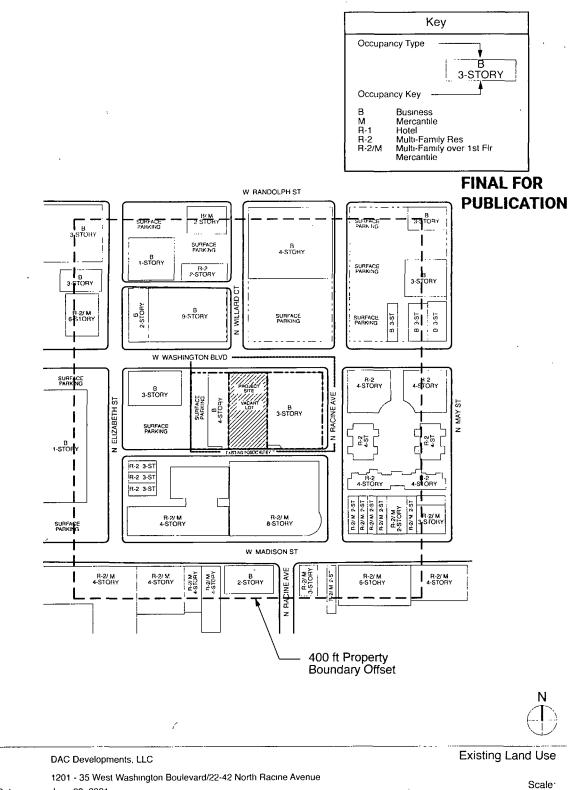
Applicant Address Introduction Date: Plan Commission Date

1201 - 35 West Washington Boulevard/22-42 North Racine Avenue June 23, 2021

August 26, 2021

Existing Zoning

Not To Scale Pappageorge Haymes Partners



Introduction Date June 23, 2021 Plan Commission Date August 26, 2021

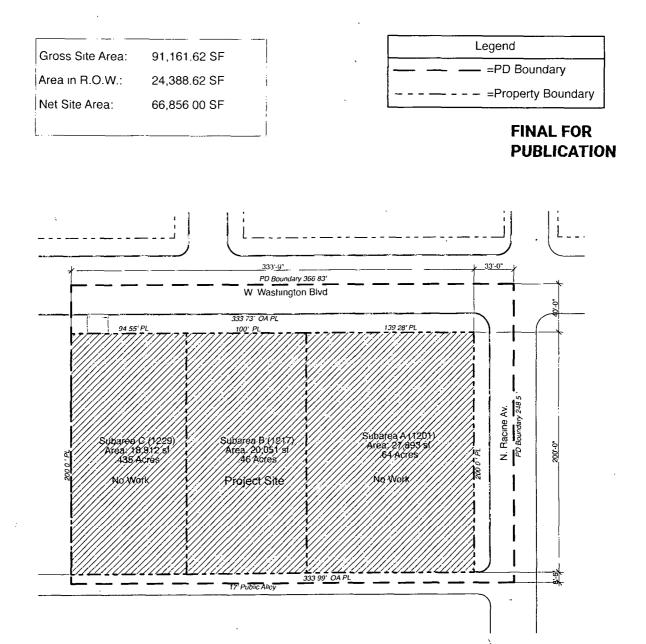
Applicant[.]

Address

· .,

June 23, 2021 e August 26, 2021

Pappageorge Haymes Partners



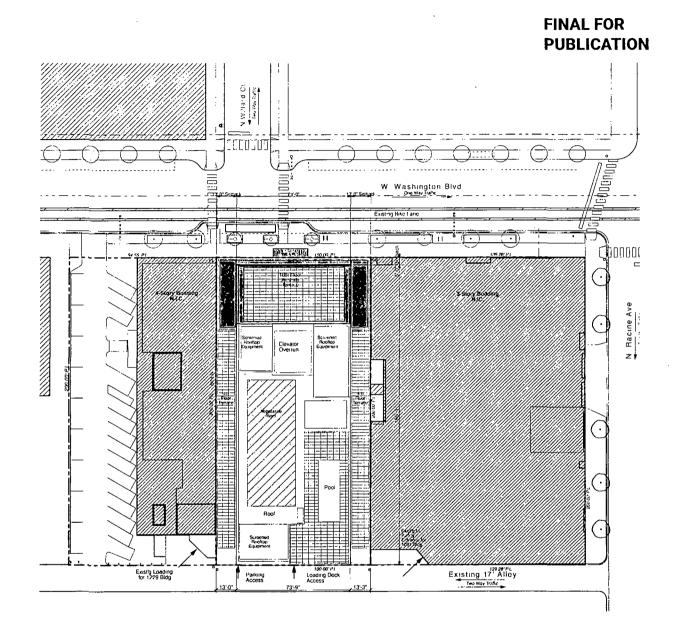
 Applicant.
 DAC Developments, LLC
 Property Line, Planned Development Boundary, and Sub-Area Map

 Address.
 1201 - 35 West Washington Boulevard/22-42 North Racine Avenue
 and Sub-Area Map

 Introduction Date.
 June 23, 2021
 Scale:1/64" = 1'-0"

 Plan Commission Date:
 August 26, 2021
 Pappageorge Haymes Partners

N



Ν

DAC Developments, LLC

Applicant

Address.

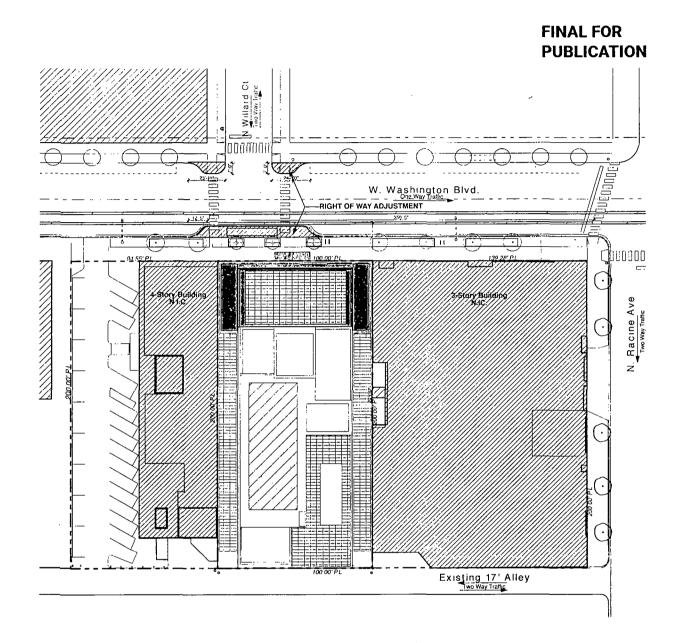
Introduction Date.

1201 - 35 West Washington Boulevard/22-42 North Racine Avenue June 23, 2021 Plan Commission Date: August 26, 2021

Site Plan

Scale:1" = 50'

Pappageorge Haymes Partners



Ν

DAC Developments, LLC

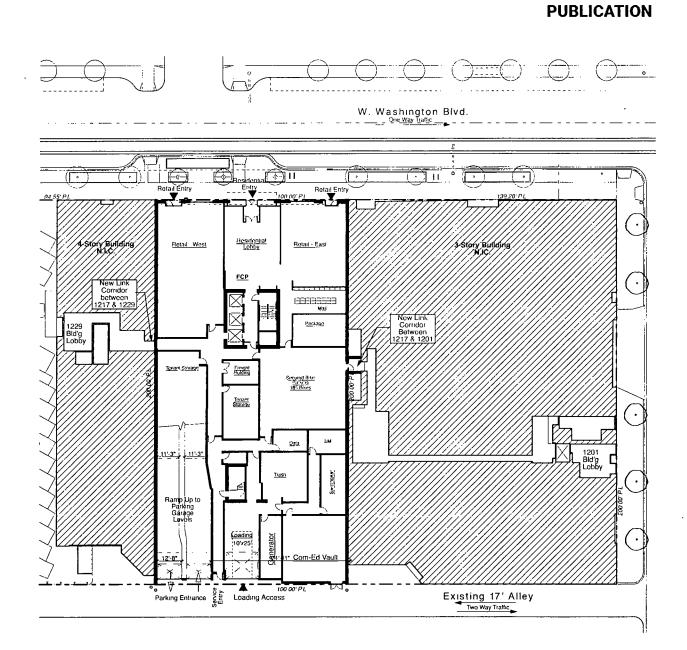
Applicant[.] Address

Introduction Date:

1201 - 35 West Washington Boulevard/22-42 North Racine Avenue June 23, 2021 Plan Commission Date: August 26, 2021

Right of Way Adjustment

Scale:1" = 50' **Pappageorge Haymes Partners**





Applicant Address.

Introduction Date

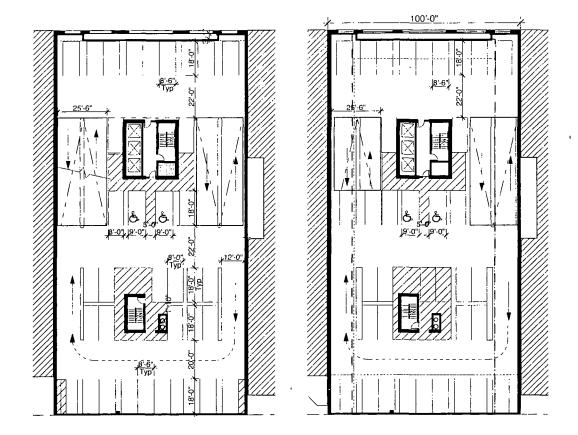
DAC Developments, LLC

1201 - 35 West Washington Boulevard/22-42 North Racine Avenue June 23, 2021 Plan Commission Date August 26, 2021

Ground Floor Plan

FINAL FOR

Scale.1" = 40' Pappageorge Haymes Partners



2nd -3rd Floor Parking

4th Floor Parking Plan



2

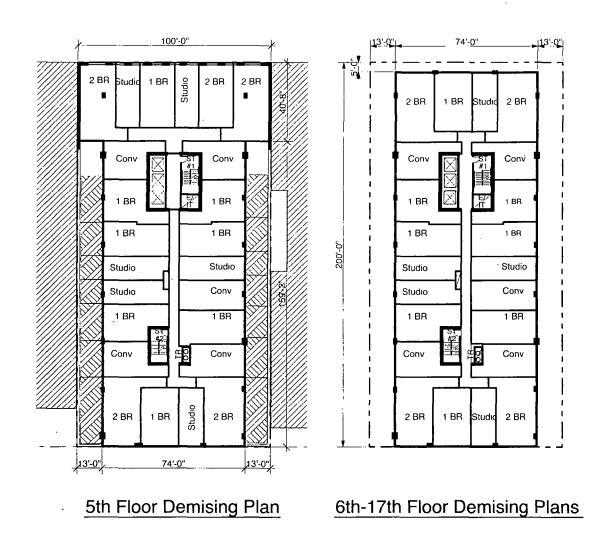
Applicant Address. Introduction Date:

1

DAC Developments, LLC 1201 - 35 West Washington Boulevard/22-42 North Racine Avenue June 23, 2021 Plan Commission Date. August 26, 2021

2nd -4th Floor Parking Plans

Scale:1" = 40' Pappageorge Haymes Partners





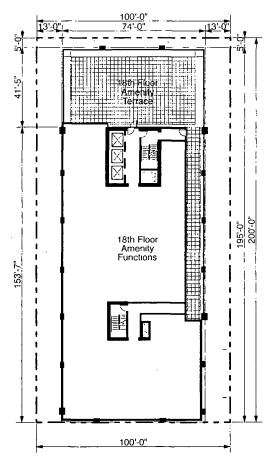
Applicant.

DAC Developments, LLC

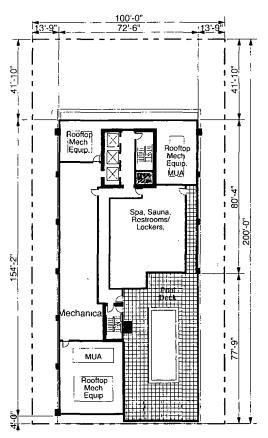
Address1201 - 35 West VIntroduction DateJune 23, 2021Plan Commission DateAugust 26, 2021

1201 - 35 West Washington Boulevard/22-42 North Racine Avenue June 23, 2021 August 26, 2021 5th-17th Residential Floor Plans

Scale:1" = 40' Pappageorge Haymes Partners



18th Floor Amenities



19th Floor Amenities & Mechanical

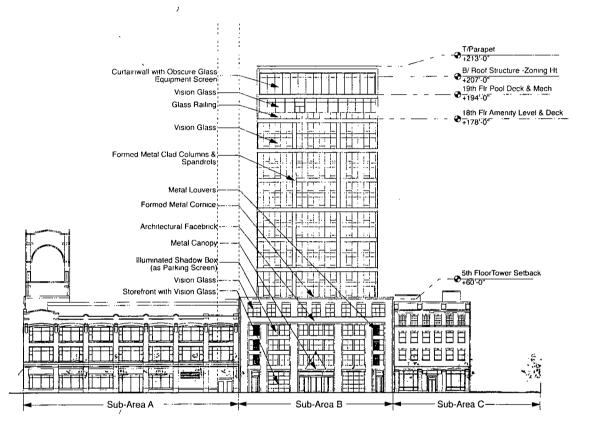
N

Applicant Address: Introduction Date DAC Developments, LLC

1201 - 35 West Washington Boulevard/22-42 North Racine Avenue June 23, 2021 Plan Commission Date August 26, 2021

18th-19th Floor Amenity Levels

Scale:1" = 40' **Pappageorge Haymes Partners**



Applicant.

Introduction Date

Address:

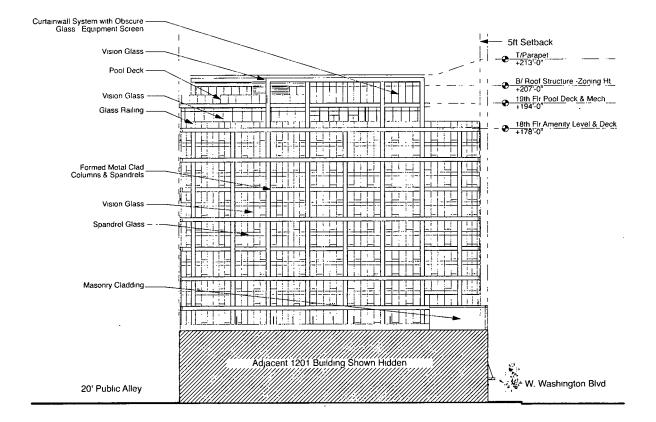
DAC Developments, LLC

1201 - 35 West Washington Boulevard/22-42 North Racine Avenue June 23, 2021 Plan Commission Date August 26, 2021

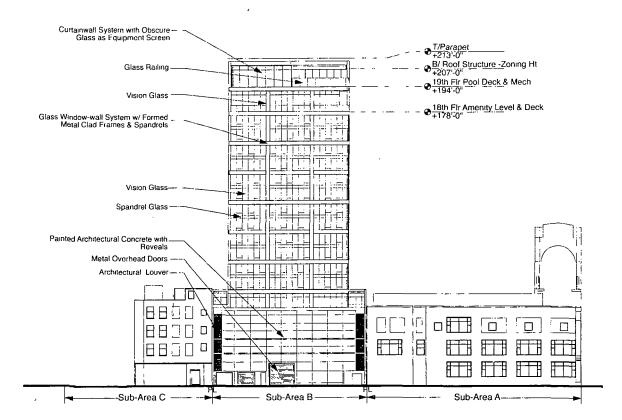
North Elevation - Washington Blvd

Scale:1" = 50'

Pappageorge Haymes Partners



Applicant:DAC Developments, LLCEast ElevationAddress:1201 - 35 West Washington Boulevard/22-42 North Racine AvenueScale:1" = 50'Introduction Date:June 23, 2021Pappageorge Haymes PartnersPlan Commission Date.August 26, 2021Pappageorge Haymes Partners

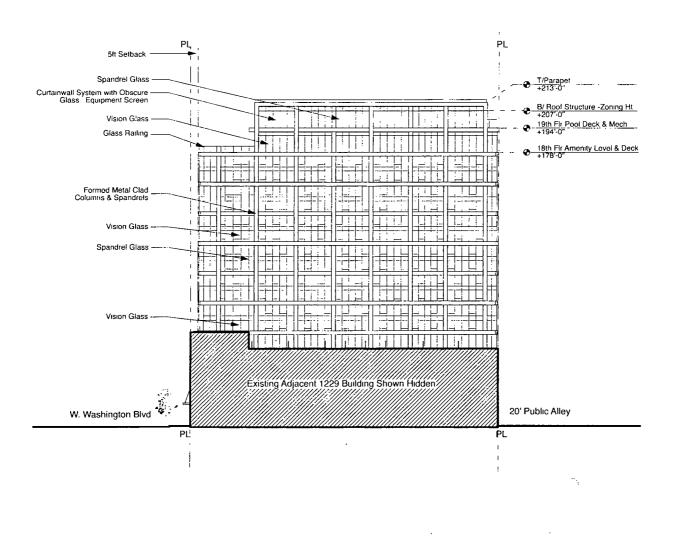


 Applicant.
 DAC Developments, LLC
 South Elevation - Alley

 Address:
 1201 - 35 West Washington Boulevard/22-42 North Racine Avenue
 Scale:1" = 50'

 Introduction Date:
 June 23, 2021
 Scale:1" = 50'

 Plan Commission Date:
 August 26, 2021
 Pappageorge Haymes Partners

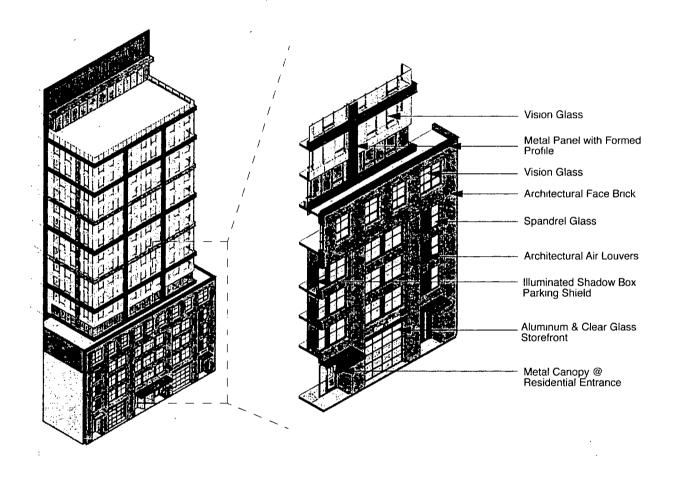


 Applicant
 DAC Developments, LLC
 West Elevation

 Address
 1201 - 35 West Washington Boulevard/22-42 North Racine Avenue
 Scale.1" = 50'

 Introduction Date:
 June 23, 2021
 Pappageorge Haymes Partners

.



Applicant⁻ Address:

Introduction Date.

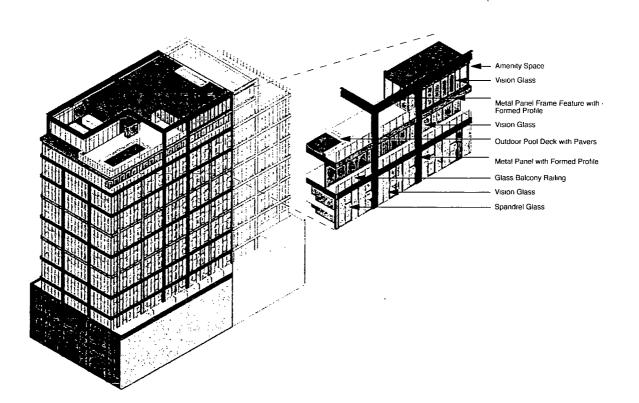
DAC Developments, LLC

1201 - 35 West Washington Boulevard/22-42 North Racine Avenue June 23, 2021 Plan Commission Date August 26, 2021

Podium Axonometric View - NW Corner

NTS

Pappageorge Haymes Partners



Applicant Address[.]

Introduction Date

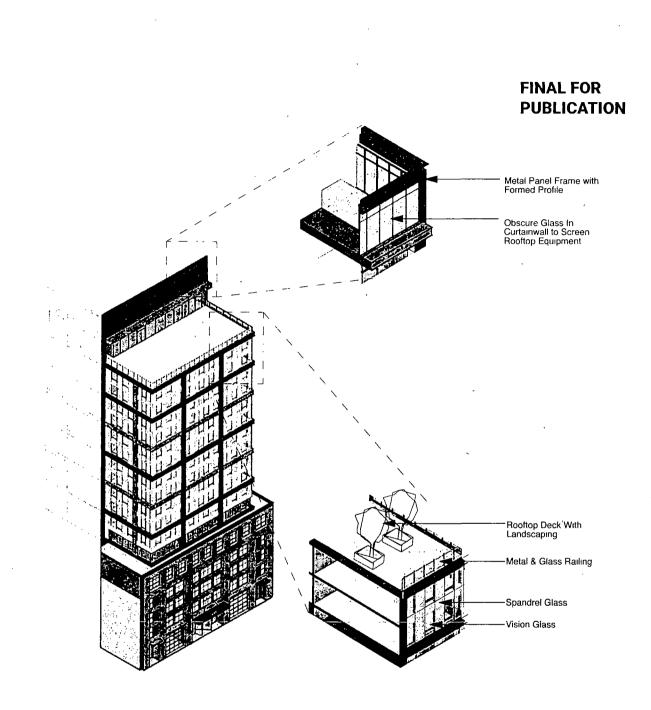
DAC Developments, LLC

1201 - 35 West Washington Boulevard/22-42 North Racine Avenue June 23, 2021 Plan Commission Date. August 26, 2021

Tower Axononmetric View - Pool deck

NTS

Pappageorge Haymes Partners

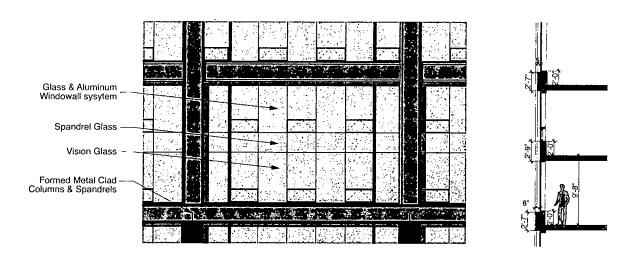


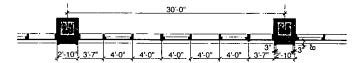
Applicant[.] Address DAC Developments, LLC

1201 - 35 West Washington Boulevard/22-42 North Racine Avenue June 23, 2021

Tower Axonometric View - Amenity Rooftop & Equipment Screen NTS Pappageorge Haymes Partners

Introduction Date June 23, 2021 Plan Commission Date. August 26, 2021





ApplicantDAC Developments, LLCTower Elevation Detail - Typical Glazing SystemAddress1201 - 35 West Washington Boulevard/22-42 North Racine AvenueNTSIntroduction DateJune 23, 2021NTSPlan Commission Date:August 26, 2021Pappageorge Haymes Partners



DEPARTMENT OF PLANNING AND DEVELOPMENT CITY OF CHICAGO

MEMORANDUM

To: Alderman Tom Tunney Chairman, City Council Committee on Zoning

STAN P wije i From: --Maurice D. Cox

Chicago Plan Commission

Date: August 26, 2021

Re: Proposed Residential-Business Planned Development - 1201 W. Washington Blvd.

On August 26, 2021, the Chicago Plan Commission recommended approval of the proposed Planned Development, submitted by DAC Developments, LLC. A copy of the proposed ordinance, planned development statements, bulk table and exhibits are attached. I would very much appreciate your assistance in having this introduced at the next possible City Council Committee on Zoning.

Also enclosed is a copy of the staff report to the Plan Commission which includes the Department of Planning and Development, Bureau of Zoning recommendation and a copy of the resolution. If you have any questions in this regard, please do not hesitate to contact Joshua Son at 312-744-2780.

Cc: PD Master File (Original PD, copy of memo)

121 NORTH LASALLE STREET, ROOM 1000, CHICAGO, ILLINOIS 60602