

## City of Chicago



SO2021-3076

## Office of the City Clerk

**Document Tracking Sheet** 

**Meeting Date:** 

7/21/2021

Sponsor(s):

Misc. Transmittal

Type:

Ordinance

Title:

Zoning Reclassification Map No. 13-L at 5120 N Elston Ave -

App No. 20776T1

**Committee(s) Assignment:** 

Committee on Zoning, Landmarks and Building Standards

Final for Publication

#### **ORDINANCE**

BE IT ORDAINED BY THE CITY COUNCIL OF THE CITY OF CHICAGO: SECTION 1. Title 17 of the Municipal Code of Chicago, the Chicago Zoning Ordinance is hereby amended by changing all of the B3-1 Community Shopping District symbols as shown on Map No. 13-L in the area bounded by:

North Elston Street; a line 200 feet northwesterly of and parallel to West Carmen

Avenue; the public alley southwesterly of and parallel to North Elston Avenue; and a

line 225 feet northwesterly and parallel to West Carmen Avenue.

To those of a B2-2 Neighborhood Mixed-Use District

SECTION 2. This Ordinance takes effect after its passage and due publication.

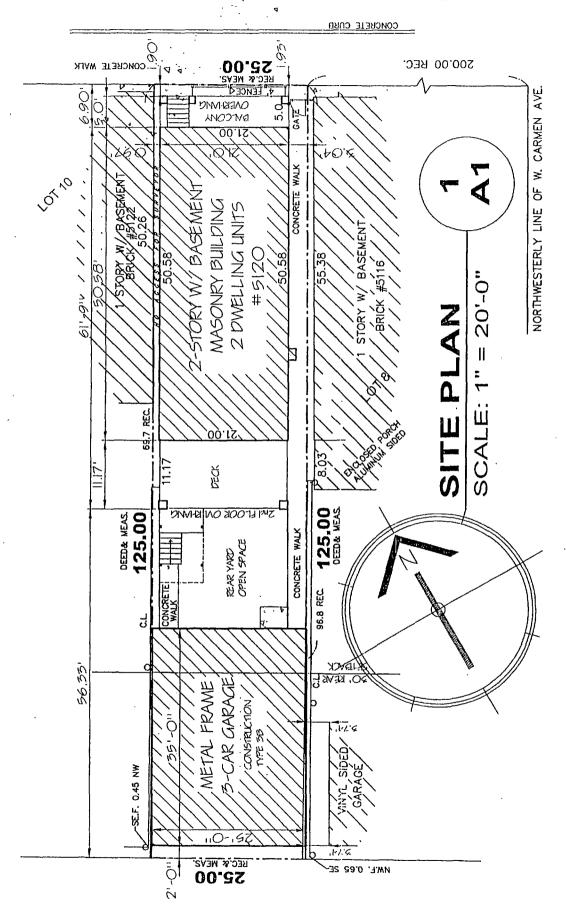
Common address of property: 5120 North Elston Avenue, Chicago

### NARRATIVE AND PLANS AMENDED TO BE A TYPE 1 ZONING MAP AMENDMENT FOR 5120 NORTH ELSTON AVE FROM B3-1 TO B2-2

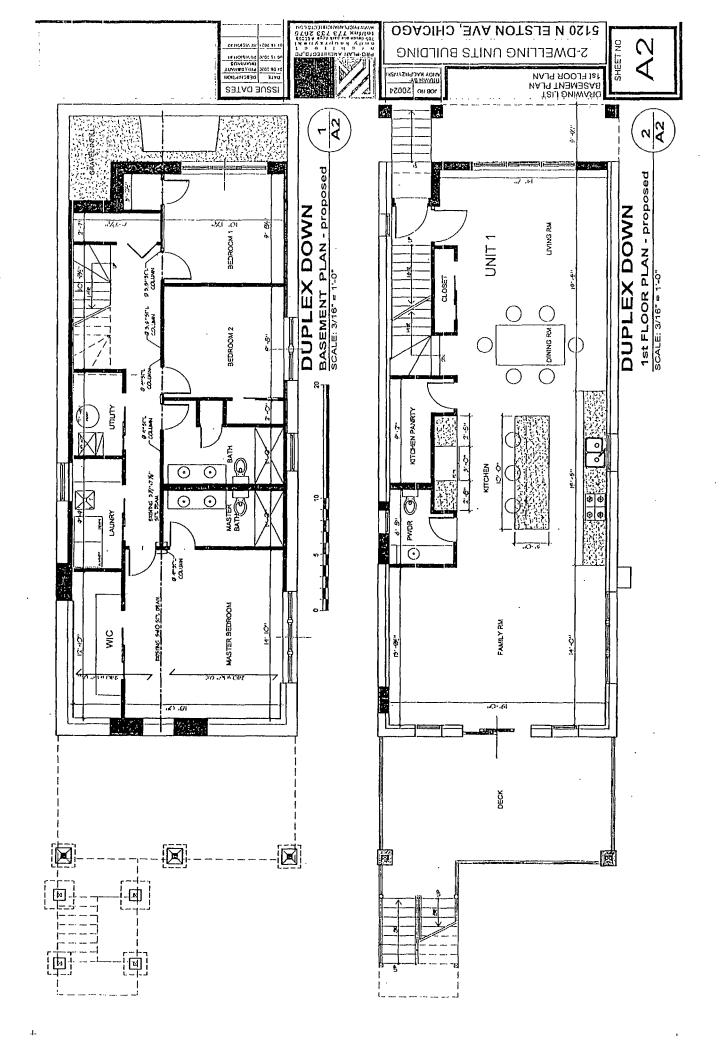
The subject property is currently improved with an older one-story commercial building. The Applicant intends to build a second story addition to the existing building and establish 2 dwelling units within the building, with the ground floor unit duplexed to the basement level. The Applicant needs a zoning change to comply with the minimum lot area per unit requirements of the Ordinance.

Project Description:	Zoning Change from a B3-1 Community Shopping District to a B2-2 Neighborhood Mixed-Use District
Use:	Residential building with 2 dwelling units
Floor Area Ratio:	.8
Lot Area:	3,125 Square Feet
Building Floor Area:	2,320 Square Feet
Density:	1,562 Square Feet per Dwelling Unit
Off- Street parking:	3 car garage
Set Backs:	Front Setback: 1.90' Side Setbacks: North: 0.97' / South: 3.04' Rear Setback: 56.33'
Building height:	27'-10"

# N. ELSTON AVE.



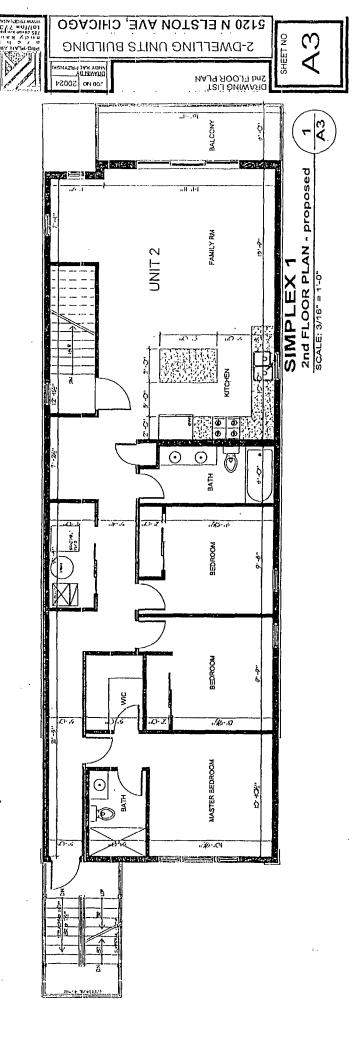
16 FT. PUBLIC ALLEY (CONCRETE)

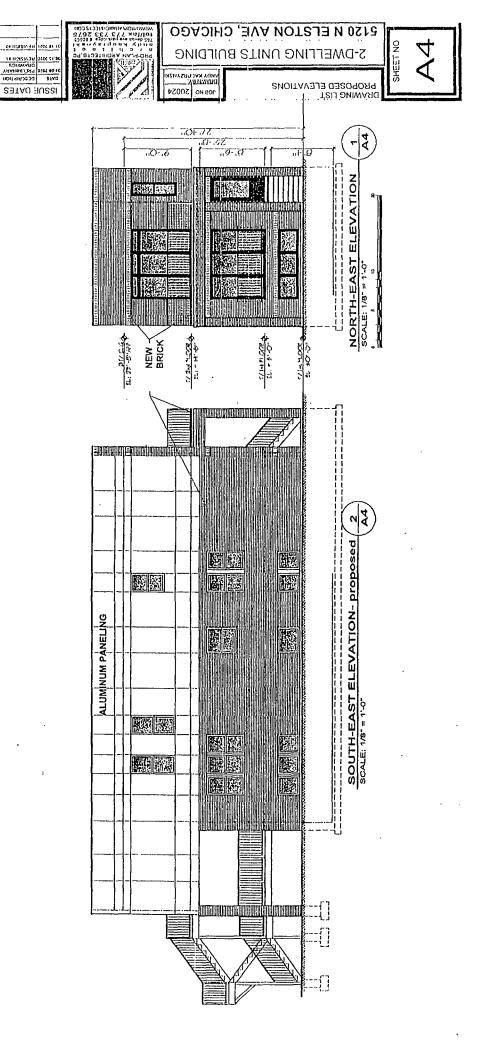


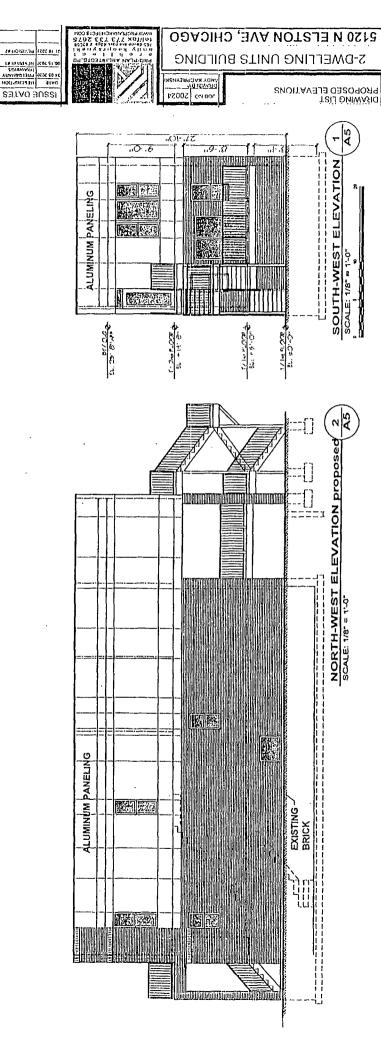
1-

\$8000515,00 (630.8) C

SELECTION OF SELECTION OF SOME DESCRIPTION OF SOME DESCRIPTION OF SOME DATE OF SELECTION OF SELE







SHEET NO