

### City of Chicago



O2021-3198

#### Office of the City Clerk

#### Document Tracking Sheet

**Meeting Date:** 

7/21/2021

Sponsor(s):

Misc. Transmittal

Type:

Ordinance

Title:

Zoning Reclassification Map No. 5-J at 1650 N Spaulding

Ave - App No. 20803T1

Committee(s) Assignment:

Committee on Zoning, Landmarks and Building Standards

#### ORDINANCE

BE IT ORDAINED BY THE CITY COUNCIL OF THE CITY OF CHICAGO:

SECTION 1. Title 17 of the Municipal Code of Chicago, the Chicago Zoning Ordinance, is hereby amended by changing all the RS-3 Residential Single-Unit (Detached House)

District symbols and indications as shown on Map No. 5-J in the area bounded by

a line 50 feet south of and parallel to West Wabansia Avenue; North Spaulding Avenue; a line 75 feet south of and parallel to West Wabansia Avenue; and the alley next west of and parallel to North Spaulding Avneue,

to those of an RM-5.5 Residential Multi-Unit District and a corresponding uses district is hereby established in the area above described.

**SECTION 2.** This ordinance shall be in force and effect from and after its passage and due publication.

Common address of property:

1650 North Spaulding Avenue

## Final for Publication

17-13-0303-C (1) Narrative Zoning Analysis 1650 North Spaulding Avenue, Chicago, Illinois

Proposed Zoning: RM-5.5 Multi-Unit District

Lot Area: 4,425 square feet

Proposed Land Use:

The subject property is currently improved with two principal buildings – a three-story four-unit residential building at the front and a two-story twounit residential building at the rear – for a total of six (6) dwelling units at the subject site. The existing buildings are non-conforming under the current Zoning Ordinance. The Applicant is seeking a Zoning Map Amendment in order to permit the rehabilitation, expansion, and conversion of the existing three-story front building - from four units to six units, for a total of eight (8) dwelling units at the subject site. The proposed Zoning Amendment will also bring the existing non-conforming conditions into compliance with the current Zoning Ordinance. The rehabilitation plan calls for the erection of a new three-story rear addition and the internal reconfiguration of the existing dwelling units, within the existing front building, resulting in the establishment of a total of six (6) dwelling units therein. The proposal does not call for any work affecting the existing rear building or the units therein. There is currently no off-street vehicular parking at the property and no new onsite parking is proposed. The existing front building, with new addition, is and will remain masonry in construction and measures approximately 28 feet-0 inches in height.

- (A) The Project's Floor Area Ratio: 7,400 square feet (Front Building w/ Addition) + 1,000 square feet (Rear Building) → 8,400 square feet (Total) 1.9 FAR
- (B) The Project's Density (Lot Area Per Dwelling Unit): 8 dwelling units (553 square feet)
- (C) The amount of off-street parking: 0 vehicular parking spaces

  \*The existing residential buildings have been in existence for 50 or more years, with
  no off-street parking. If it is determined that additional parking is required to
  accommodate the two additional dwelling units, then the Applicant will seek the
  appropriate relief to accommodate for such parking and/or a reduction in the same.
  [Sec. 17-13-1003-DD.]
- (D) Setbacks:
- a. Front Setback: 16 feet-5 inches
- b. Rear Setback: 0 feet-0 inches
- c. Side Setbacks:

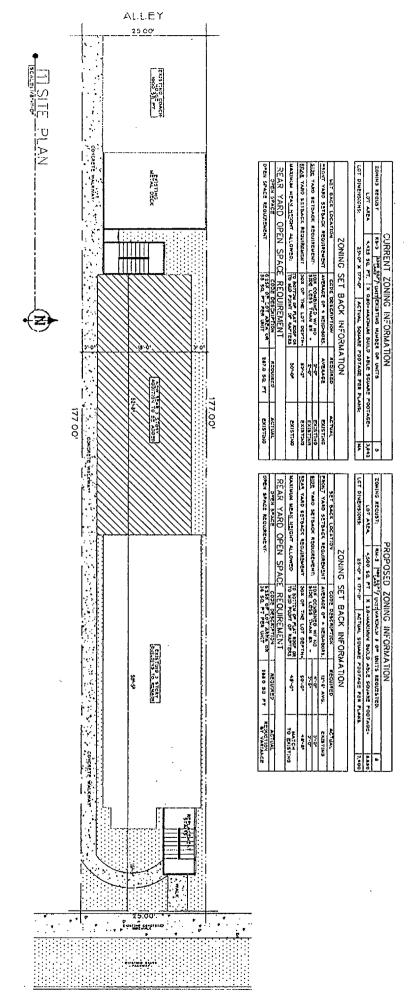
North: 0 feet-0 inches (existing) South: 3 feet-0 inches (proposed)

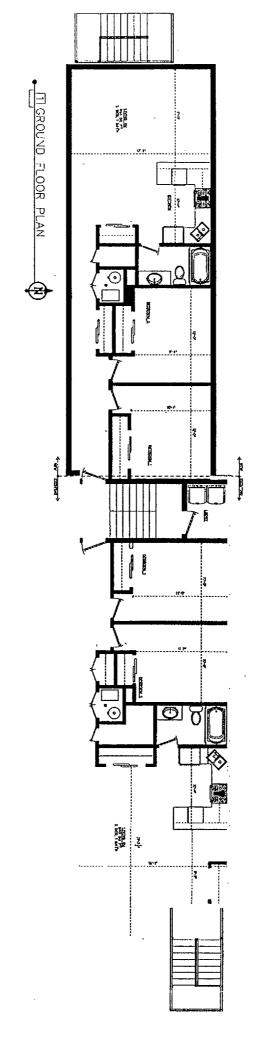
[Page 1 of 2]

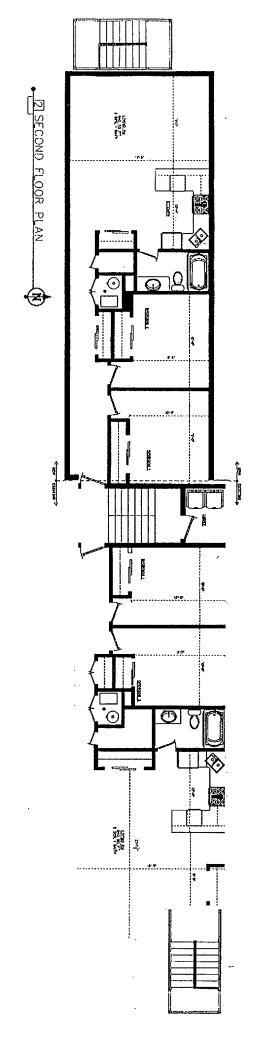
# rman for Publication

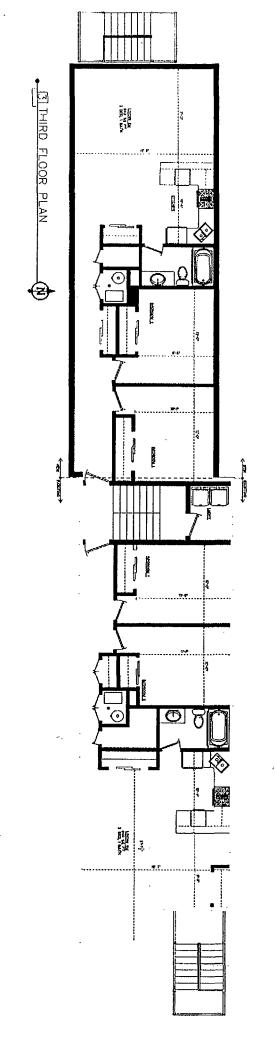
(E) Building Height:

28 feet-0 inches (approximate) (Front Building) Less than 30 feet-0 inches (Rear Building)

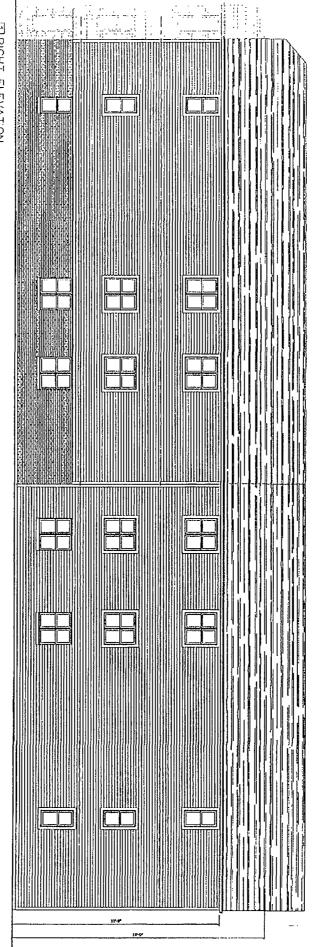












RIGHT ELEVATION

