

City of Chicago



SO2021-2450

Office of the City Clerk

Document Tracking Sheet

Meeting Date:

6/25/2021

Sponsor(s):

Misc. Transmittal

Type:

Ordinance

Title:

Zoning Reclassification Map No. 2-L at 5050-5098 and 5093-5099 W Jackson Blvd/235-313 S Learnington

Ave/5043-5099 W Quincy St - App No. 20751

Committee(s) Assignment:

Committee on Zoning, Landmarks and Building Standards

SUBSTITUTE ORDINANCE

BE IT ORDAINED BY THE CITY COUNCIL OF THE CITY OF CHICAGO:

SECTION 1. Title 17 of the Municipal Code of Chicago, the Chicago Zoning Ordinance, is hereby amended by changing all of the Institutional Planned Development Number 1103 District and RT4 Residential Two-Flat, Townhouse and Multi-Unit District symbols and indications as shown on Map No. 2-L in the area bounded by:

West Quincy Avenue; a line 621.13 feet east of and parallel to South Leamington Avenue; the public alley next south of and parallel to West Quincy Avenue; a line 531.12 feet east of and parallel to South Leamington Avenue; West Jackson Boulevard; a line 80.50 feet east of and parallel to South Leamington Avenue; the public alley next south of and parallel to West Jackson Boulevard; and South Leamington Avenue

to those of a RM4.5 Residential Multi-Unit District which is hereby established in the area described above.

SECTION 2. Title 17 of the Municipal Code of Chicago, the Chicago Zoning Ordinance, is hereby amended by changing all the current RM4.5 Residential Multi-Unit District symbols and indications as shown on Map No. 2-L in the area bounded by:

West Quincy Avenue; a line 621.13 feet east of and parallel to South Leamington Avenue; the public alley next south of and parallel to West Quincy Avenue; a line 531.12 feet east of and parallel to South Leamington Avenue; West Jackson Boulevard; a line 80.50 feet east of and parallel to South Leamington Avenue; the public alley next south of and parallel to West Jackson Boulevard; and South Leamington Avenue

to those of an Institutional Planned Development Number 1103, as amended, which is hereby established in the area described above.

SECTION 3. This Ordinance shall be in force and effect from and after its passage and due publication.

Property Address: 5050-98 and 5093-99 West Jackson Boulevard/235-313 South Learnington Avenue/5043-5099 West Quincy Street

INSTITUTIONAL PLANNED DEVELOPMENT STATEMENTS

- 1. The area delineated herein as Institutional Planned Development Number 1103, as amended, ("Planned Development") consists of approximately 161,534 square feet of property which is depicted on the attached Planned Development Boundary, Property Line, and Sub-Area Map ("Property") and is owned or controlled by the Applicant, Chicago Jesuit Academy.
- 2. The requirements, obligations and conditions contained within this Planned Development shall be binding upon the Applicant, its successors and assigns and, if different than the Applicant, the legal title holders and any ground lessors. All rights granted hereunder to the Applicant shall inure to the benefit of the Applicant's successors and assigns and, if different than the Applicant, the legal titleholder and any ground lessors. Furthermore, pursuant to the requirements of Section 17-8-0400 of the Chicago Zoning Ordinance, the Property, at the time of application for amendments, modifications or changes (administrative, legislative or otherwise) to this Planned Development are made, shall be under single ownership or designated control. Single designated control is defined in Section 17-8-0400 of the Zoning Ordinance.
- 3. All applicable official reviews, approvals or permits are required to be obtained by the Applicant or its successors, assignees or grantees. Any dedication or vacation of streets or alleys or grants of easements or any adjustment of the right-of-way shall require a separate submittal to the Department of Transportation on behalf of the Applicant or its successors, assigns or grantees.

Any requests for grants of privilege, or any items encroaching on the public way, shall be in compliance with the Planned Development.

Ingress or egress shall be pursuant to the Planned Development and may be subject to the review and approval of the Departments of Planning and Development and Transportation. Closure of all or any public street or alley during demolition or construction shall be subject to the review and approval of the Department of Transportation.

Applicant agrees to construct a raised crosswalk across Quincy Street in accordance with CDOT standards

4. This Plan of Development consists of sixteen (16) Statements: a Bulk Regulations Table; an Existing Zoning Map; an Existing Land-Use Map; a Planned Development Boundary, Property Line and Sub-Area Map; an overall Site Plan; an overall Landscape Plan; Sub-Area A and B VUA Enlargement Plans; and Sub-Area A building elevations, all submitted herein. In any instance where a provision of this Planned Development conflicts with the Chicago Building Code, the Building Code shall control. This Planned Development conforms to the intent and purpose of the Zoning Ordinance, and all requirements thereto, and satisfies the established criteria for approval as a Planned Development. In case of a conflict between the terms of this Planned Development Ordinance and the Zoning Ordinance, this Planned Development Ordinance shall control.

Applicant:

Chicago Jesuit Academy

Address:

5050-98 and 5093-99 West Jackson Boulevard/235-313 South Learnington

Avenuc/5043-5099 West Quincy Street

Introduction Date:

June 23, 2021

Plan Commission Date: September 16, 2021

- 5. The following uses are permitted in the area delineated herein as an Institutional Planned Development: all uses permitted within the RM4.5 Residential Multi-Unit District, specifically including, but not limited to school and related uses: Religious Assembly and related uses; accessory and non-accessory off street parking (the non-accessory parking is only to be provided to visitors or Moore Park) and accessory uses.
- 6. On-Premise signs and temporary signs, such as construction and marketing signs, shall be permitted within the Planned Development, subject to the review and approval of the Department of Planning and Development. Off-Premise signs are prohibited within the boundary of the Planned Development.
- For purposes of height measurement, the definitions in the Zoning Ordinance shall apply. The
 height of any building shall also be subject to height limitations, if any, established by the Federal
 Aviation Administration.
- 8. The maximum permitted floor area ratio (FAR) for the Property shall be in accordance with the attached Bulk Regulations and Data Table. For the purpose of FAR calculations and measurements, the definitions in the Zoning Ordinance shall apply. The permitted FAR identified in the Bulk Regulations and Data Table has been determined using a net site area of 161,534 square feet and a base FAR of 1.50.
- 9. Upon review and determination, "Part II Review", pursuant to Section 17-13-0610 of the Zoning Ordinance, a Part II Review Fee shall be assessed by the Department of Planning and Development. The fee, as determined by staff at the time, is final and binding on the Applicant and must be paid to the Department of Revenue prior to the issuance of any Part II approval.
- 10. The Site and Landscape Plans shall be in substantial conformance with the Landscape Ordinance and any other corresponding regulations and guidelines, including Section 17-13-0800. Final landscape plan review and approval will be by the Department of Planning and Development. Any interim reviews associated with site plan review or Part II reviews, are conditional until final Part II approval.
- 11. The Applicant shall comply with Rules and Regulations for the Maintenance of Stockpiles promulgated by the Commissioners of the Departments of Streets and Sanitation, Fleet and Facility Management and Buildings, under Section 13-32-085, or any other provision of the Municipal Code of Chicago.
- 12. The terms and conditions of development under this Planned Development ordinance may be modified administratively, pursuant to section 17-13-0611-A of the Zoning Ordinance, by the Zoning Administrator upon the application for such a modification by the Applicant, its successors and assigns and, if different than the Applicant, the legal title holders and any ground lessors.

Applicant: Chicago Jesuit Academy

Address: 5050-98 and 5093-99 West Jackson Boulevard/235-313 South Learnington

Avenue/5043-5099 West Quincy Street

Introduction Date: June 23, 2021 Plan Commission Date: September 16, 2021

- 13. The Applicant acknowledges that it is in the public interest to design, construct and maintain the project in a manner which promotes, enables and maximizes universal access throughout the Property. Plans for all buildings and improvements on the Property shall be reviewed and approved by the Mayor's Office for People with Disabilities to ensure compliance with all applicable laws and regulations related to access for persons with disabilities and to promote the highest standard of accessibility.
- 14. The Applicant acknowledges that it is in the public interest to design, construct, renovate and maintain all buildings in a manner that provides healthier indoor environments, reduces operating costs and conserves energy and natural resources. The Applicant shall obtain the number of points necessary to meet the requirements of the Chicago Sustainable Development Policy, in effect at the time the Part II review process is initiated for each improvement that is subject to the aforementioned Policy and must provide documentation verifying compliance.
- 15. The Applicant acknowledges that it is the policy of the City to maximize opportunities for Minority and Women-owned Business Enterprises ("M/WBEs") and city residents to compete for contracts and jobs on construction projects approved through the planned development process. As there are existing improvements within Sub-Areas A and B of the Planned Development which have been previously constructed, the obligations contained within this Statement only shall apply to any additional improvements in Sub-Area A of the Planned Development. To assist the city in promoting and tracking such M/WBE and city resident participation, an applicant for planned development approval shall provide information at three points in the city approval process. First, the applicant must submit to DPD, as part of its application for planned development approval, an M/WBE Participation Proposal. The M/WBE Participation Proposal must identify the applicant's goals for participation of certified M/WBE firms in the design, engineering and construction of the project, and of city residents in the construction work. The city encourages goals of 26% MBE and 6% WBE participation (measured against the total construction budget for the project or any phase thereof), and (ii) 50% city resident hiring (measured against the total construction work hours for the Sub-Area A improvements or any phase thereof). The M/WBE Participation Proposal must include a description of the Applicant's proposed outreach plan designed to inform M/WBEs and city residents of job and contracting opportunities. Second, at the time of the Applicant's submission for Part II permit review for Sub-Area A improvements or any phase thereof, the Applicant must submit to DPD (a) updates (if any) to the Applicant's preliminary outreach plan, (b) a description of the Applicant's outreach efforts and evidence of such outreach, including, without limitation, copies of certified letters to M/WBE contractor associations and the ward office of the alderman in which the project is located and receipts thereof; (c) responses to the Applicant's outreach efforts, and (d) updates (if any) to the applicant's M/WBE and city resident participation goals. Third, prior to issuance of a Certificate of Occupancy for the Sub-Area A improvements or any phase thereof, the Applicant must provide DPD with the actual level of M/WBE and city resident participation in the project or any phase thereof, and evidence of such participation. In addition to the forgoing, DPD may request such additional information as the department determines may be necessary or useful in evaluating the extent to which M/WBEs and city residents are informed of and utilized in planned development projects. All such information will be provided in a form acceptable to the Zoning Administrator. DPD will report the data it collects regarding projected

Applicant:

Chicago Jesuit Academy

Address:

5050-98 and 5093-99 West Jackson Boulevard/235-313 South Learnington

Avenue/5043-5099 West Quincy Street

Introduction Date:

June 23, 2021

Plan Commission Date: September 16, 2021

and actual employment of M/WBEs and city residents in planned development projects twice yearly to the Chicago Plan Commission and annually to the Chicago City Council and the Mayor.

16. This Planned Development shall be governed by Section 17-13-0612 of the Zoning Ordinance. Should this Planned Development ordinance lapse, the Commissioner of the Department of Planning and Development shall initiate a Zoning Map Amendment to rezone the property to the previously approved PD 1103, as approved by City Council on March 12, 2008.

Applicant:

Chicago Jesuit Academy

Address:

5050-98 and 5093-99 West Jackson Boulevard/235-313 South Learnington

Avenue/5043-5099 West Quincy Street

Introduction Date:

June 23, 2021

Plan Commission Date: September 16, 2021

INSTITUTIONAL PLANNED DEVELOPMENT, NUMBER 1103, AS AMENDED PLAN OF DEVELOPMENT BULK REGULATIONS AND DATA TABLE

NET SITE AREA: Sub-Area A: Sub- Area B:	161,534.00 sq. ft. 83,644.00 sq. ft. 77,890.00 sq. ft.
AREA REMAINING IN THE PUBLIC WAY: Sub-Area A: Sub- Area B:	58,372.57 sq. ft. 21,538.13 sq. ft. 36,834.44 sq. ft.
GROSS SITE AREA: Sub-Area A: Sub- Area B:	219,906.57 sq. ft. 105,182.13 sq. ft. 114,724.44 sq. ft.
MAXIMUM FLOOR AREA RATIO: Sub-Area A: Sub- Area B:	1.40 1.40 1.20
MAXIMUM BUILDING HEIGHT: Sub-Area A: Sub- Area B:	66 feet 47 feet
MINIMUM NUMBER OF ACCESSORY OFF-STREET PARKING: Sub-Area A: Sub- Area B:	105 80 25
MINIMUM NUMBER OF OFF-STREET LOADING BERTHS: Sub-Area A: Sub- Area B:	2 0 2
BICYCLE PARKING: Sub-Area A: Sub- Area B:	30 0 30

Applicant:

Chicago Jesuit Academy

Address:

5050-98 and 5093-99 West Jackson Boulevard/235-313 South Learnington

In accordance with the Site Plan

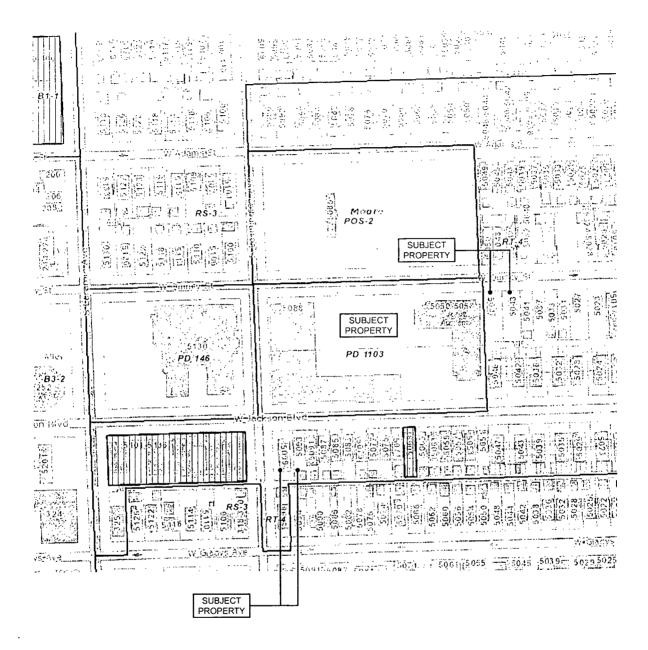
Avenue/5043-5099 West Quincy Street

Introduction Date:

June 23, 2021

MINIMUM SETBACKS FROM PROPERTY LINE:

Plan Commission Date: September 16, 2021



EXISTING ZONING MAP

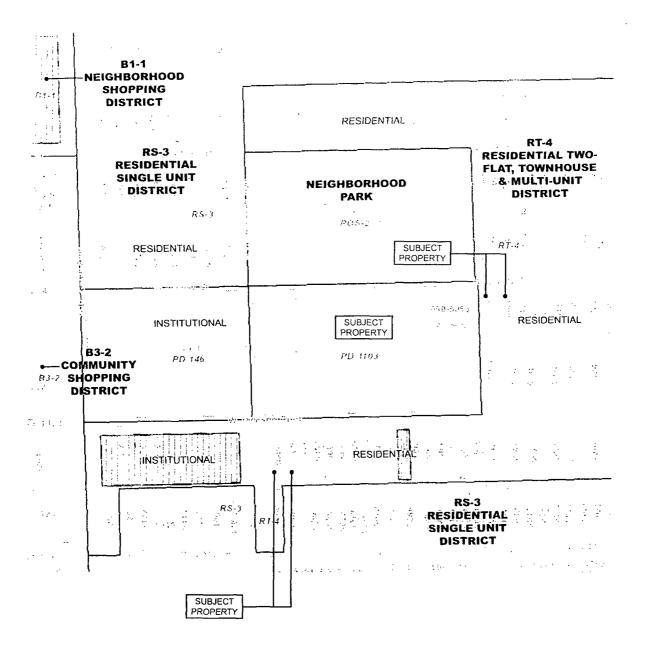


Applicant: Chicago Jesuit Academy (CJA)

Address: 5050-98 and 5093-99 W Jackson Blvd / 235-313 S Leamington Ave

5043-5099 W Quincy St.

Introduction Date: 06 23 2021 Plan Commission Date: 09 16 2021 FINAL FOR PUBLICATION



EXISTING LAND USE MAP



Applicant: Chicago Jesuit Academy (CJA)

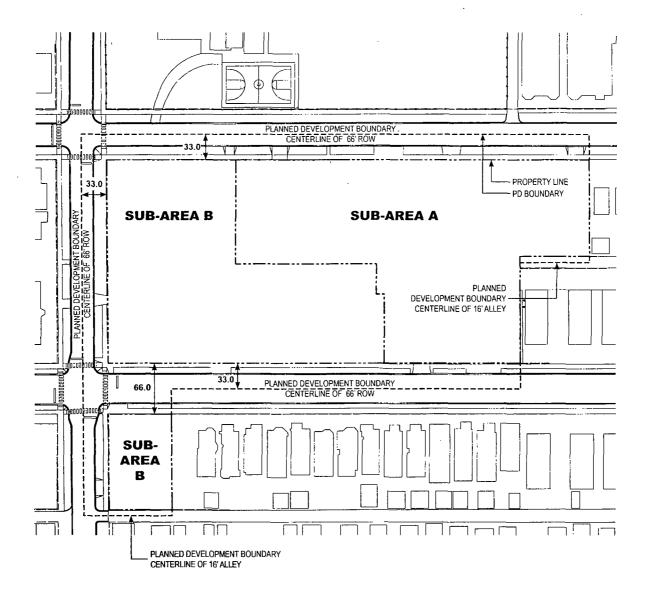
Address: 5050-98 and 5093-99 W Jackson Blvd / 235-313 S Learnington Ave

5043-5099 W Quincy St

Introduction Date: 06 23 2021

Plan Commission Date: 09 16 2021

FINAL FOR PUBLICATION



PLANNED DEVELOPMENT BOUNDARY, PROPERTY LINE, & SUB-AREA MAP



Applicant: Chicago Jesuit Academy (CJA)

Address: 5050-98 and 5093-99 W Jackson Blvd. / 235-313 S Learnington Ave

5043-5099 W Quincy St

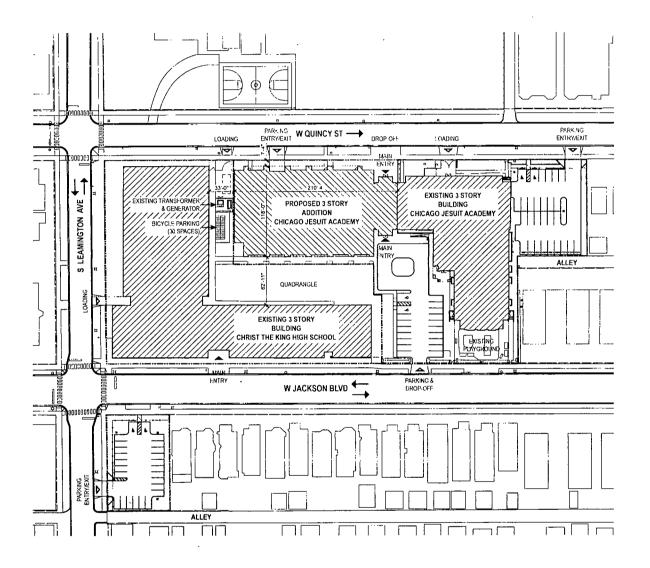
Introduction Date: 06 23 2021

FINAL FOR PUBLICATION

⊕ □

© 2021 Solomon Cordwell Buenz

Plan Commission Date: 09.16 2021



OVERALL SITE PLAN



Applicant: Chicago Jesuit Academy (CJA)

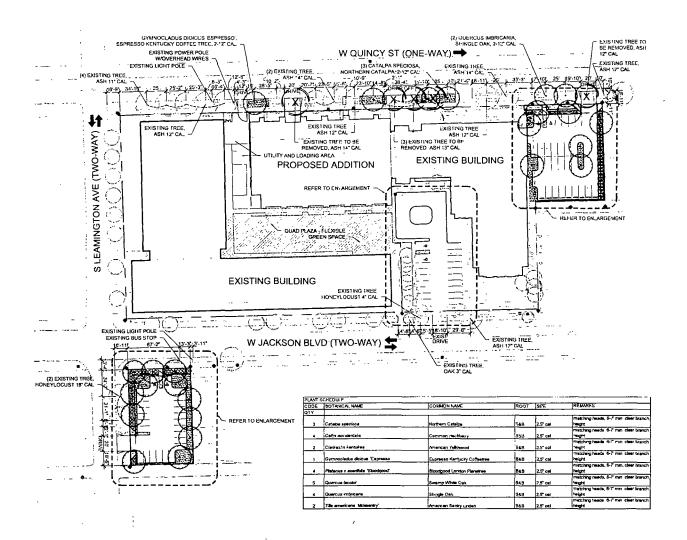
Address: 5050-98 and 5093-99 W. Jackson Blvd / 235-313 S Learnington Ave

5043-5099 W Quincy St.

Introduction Date: 06 23 2021 Plan Commission Date: 09 16 2021 FINAL FOR PUBLICATION

© 2021 Solomon Cordwell Buenz

0 50' 100



OVERALL LANDSCAPE PLAN



Applicant: Chicago Jesuit Academy (CJA)

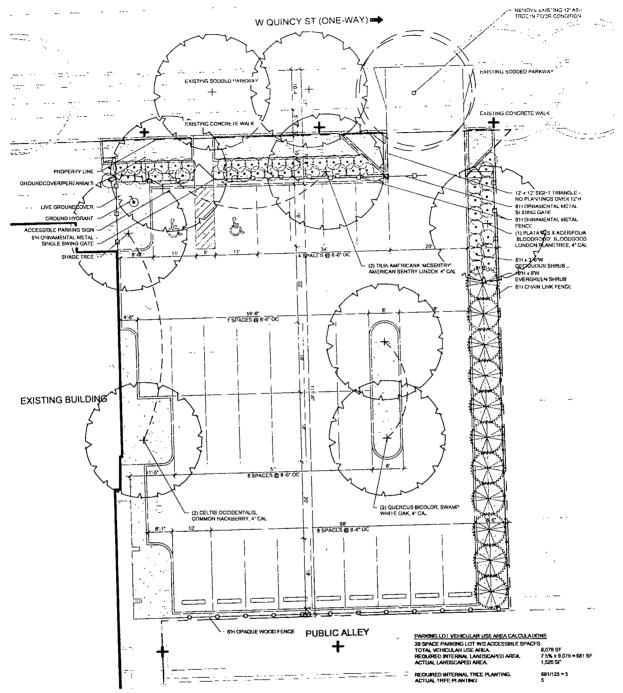
Address: 5050-98 and 5093-99 W Jackson Blvd / 235-313 S Learnington Ave

5043-5099 W Quincy St

Introduction Date: 06 23 2021

Plan Commission Date: 09 16 2021

FINAL FOR PUBLICATION



SUB-AREA A: VUA ENLARGEMENT PLAN

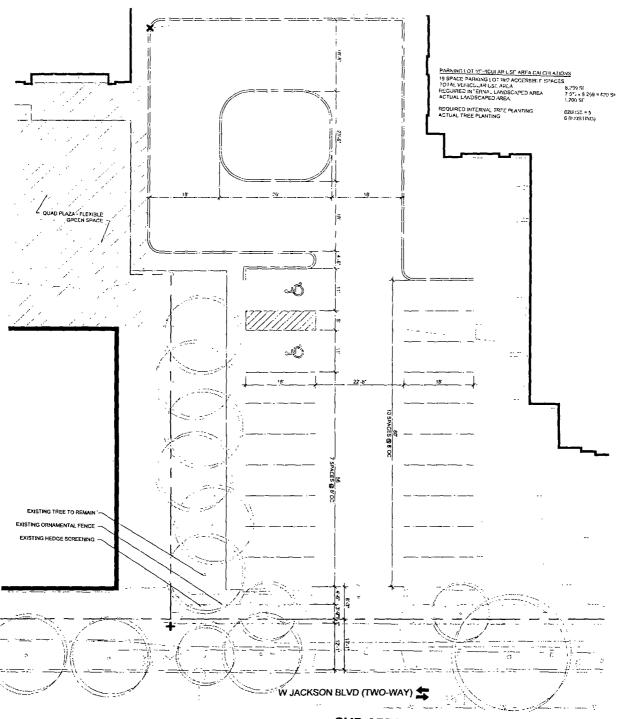
Applicant: Chicago Jesuit Academy (CJA)

dress: 5050-98 and 5093-99 W Jackson Blvd. / 235-313 S Leamington Ave

5043-5099 W Quincy St

Introduction Date: 06 23 2021 Plan Commission Date: 09 16.2021 FINAL FOR PUBLICATION

SCE



SUB-AREA A: VUA ENLARGEMENT PLAN



Applicant: Chicago Jesuit Academy (CJA)

5050-98 and 5093-99 W Jackson Blvd / 235-313 S Learnington Ave

5043-5099 W. Quincy St

Introduction Date: 06 23 2021

Plan Commission Date: 09 16 2021

FINAL FOR PUBLICATION

W JACKSON BLVD (TWO-WAY) (3) QUERCUS BICOLOR, SWAMP WHITE OAK, 2-1/2" CAL PROPERTY LINE GROUND HYDRANT ACCESSIBLE PARKING SIGN 6'H OPAQUE WOOD FENCE SHADE TREE (2) CELTIS OCCIDENTALIS COMMON HACKBERRY 2-12" CAL (3) PLATANUS X ACERIFOLIA BLOODGOOD: BLOODGOOD LONDON PLANETREE,2-12" CAL #1 S LEAMINGTON AVE (TWO-WAY) 12' x 12' SIGHT TRIANGLE -NO PLANTINGS OVER 12"H 6 SPACES @ 8" OC (2) QUERCUS IMBRICARIA, SHINGLE OAK, 2-1/2" CAL PUBLIC ALLEY PARKING LOT VEHICULAR USE AREA CALCULATIONS
25 SPACE PARKING LOT W/Z ACCESSIBLE SPACES
TOTAL VEHICULAR USE AREA:
REQUIRLED IN IERNAL LANDSCAPFIT AREA:
ACTUAL LANDSCAPED AREA
1,0

SUB-AREA B: VUA ENLARGEMENT PLAN

REQUIRED INTERNAL TREE PLANTING: ACTUAL TREE PLANTING:

Applicant: Chicago Jesuit Academy (CJA)

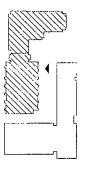
SCE

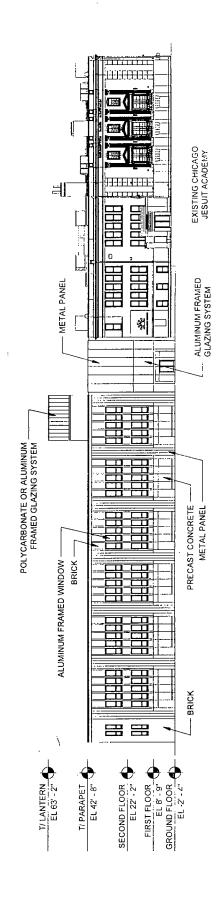
Applicant: Cincago Jesuit Academy (CSA)

Address: 5050-98 and 5093-99 W Jackson Blvd / 235-313 S Learnington Ave.

5043-5099 W Quincy St

Introduction Date: 06 23 2021 Plan Commission Date: 09 16 2021 FINAL FOR PUBLICATION





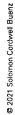
SUB-AREA A: SOUTH ELEVATION

0 20.

Applicant: Chicago Jesuit Academy (CJA) Address:

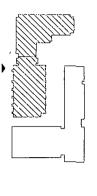
5050-98 and 5093-99 W Jackson Blvd / 235-313 S Leamington Ave 5043-5099 W Quincy St.

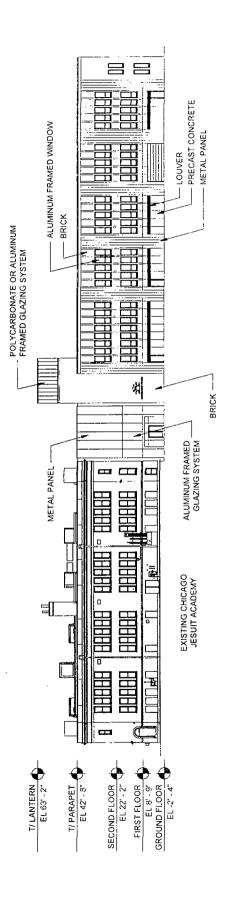
Plan Commission Date: 09.16 2021 Introduction Date: 06 23 2021











SUB-AREA A: NORTH ELEVATION

0 20'


FINAL FOR

PUBLICATION

5050-98 and 5093-99 W Jackson Blvd. / 235-313 S Leamington Ave 5043-5099 W. Quincy St Applicant: Chicago Jesuit Academy (CJA) Address:

Introduction Date: 06.23.2021 Plan Commission Date: 09 16 2021

© 2021 Solar Ion Cordwell Buenz



EXISTING CHICAGO JESUIT ACADEMY PRECAST CONCRETE - LOUVER POLYCARBONATE OR ALUMINUM FRAMED GLAZING SYSTEM BRICK -FIRST FLOOR EL 8' -9" GROUND FLOOR EL -2' -4" T/ PARAPET EL 42' - 8" T/ LANTERN EL 63' - 2" SECOND FLOOR EL.22' - 2"

SUB-AREA A: WEST ELEVATION

0 20' 40'



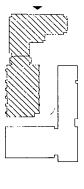
5050-98 and 5093-99 W. Jackson Bivd. / 235-313 S Learnington Ave. 5043-5099 W. Quincy St. Applicant: Chicago Jesurt Academy (CJA) Address:

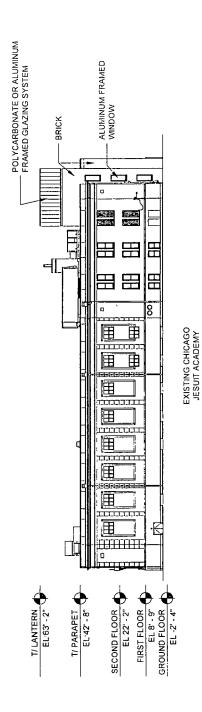
Introduction Date: 06.23.2021

Plan Commission Date: 09.16.2021

© 2021 Solomon Cordwell Buenz

PUBLICATION FINAL FOR





SUB-AREA A: EAST ELEVATION

0 20.



Applicant: Chicago Jesuit Academy (CJA)

5050-98 and 5093-99 W Jackson Blvd. / 235-313 S Learnington Ave. 5043-5099 W Quincy St. Address:

Introduction Date: 06.23 2021 Plan Commission Date: 09.16 2021

© 2021 Solomon Cordwell Buenz

Application #20751



DEPARTMENT OF PLANNING AND DEVELOPMENT CITY OF CHICAGO

MEMORANDUM

To: Alderman Thomas Tunney

Chairman, City Council Committee on Zoning

From:

Maurice D. Cox

Chicago Plan Commission

Date: September 16, 2021

Re: Proposed Planned Development (Application #20751)

On September 16, 2021, the Chicago Plan Commission recommended approval of a proposed Institutional Planned Development submitted by Chicago Jesuit Academy. A copy of the proposed ordinance, planned development statements, bulk table and exhibits are attached. I would very much appreciate your assistance in having this introduced at the next possible City Council Committee on Zoning.

Also enclosed is a copy of the staff report to the Plan Commission which includes the Department of Planning and Development, Bureau of Zoning and Land Use recommendation and a copy of the resolution. If you have any questions in this regard, please do not hesitate to contact me at 744-9476.

Cc: Steve Valenziano

PD Master File (Original PD, copy of memo)