

Legislation Details (With Text)

File #:	SO2	2012-36					
Туре:	Ord	inance S	Status:	Passed			
File created:	1/18	3/2012 l	n control:	City Council			
		F	Final action:	10/31/2012			
Title:	Zoning Reclassification Map No. 13-H at 1801-1819 W Argyle Ave - App No. 17400						
Sponsors:	Misc. Transmittal						
Indexes:	ndexes: Map No. 13-H						
Attachments: 1. SO2012-36.pdf, 2. O2012-36.pdf			odf				
Date	Ver.	Action By	Act	on	Result		
10/31/2012	1	City Council	Pa	ssed as Substitute	Pass		
10/25/2012	1	Committee on Zoning, Land and Building Standards	lmarks Re	commended to Pass	Pass		
2/23/2012	1	Committee on Zoning, Land and Building Standards	lmarks He	ld in Committee	Pass		
1/18/2012	1	City Council	Re	ferred			

FINAL FOR PUBLICATION

<u>ORDINANCE</u>

BE IT ORDAINED BY THE CITY COUNCIL OF THE CITY OF CHICAGO:

SECTION 1: That the Chicago Zoning Ordinance be amended by changing all Bl-1 Neighborhood

Shopping District symbols and designations as shown on Map No. 13-H in the area bounded by

West Argyle Street; the westerly right-of-way line of the Chicago & Western Railway; a line 626.43 feet South of and parallel to West Argyle Street; a line 200.15 feet West of and parallel to the westerly right-of-way line of the Chicago & Western Railway,

to those of a B2-3 Neighborhood Mixed-Use District and a corresponding use district is hereby established in the area above described.

SECTION 2: That the Chicago Zoning Ordinance be amended by changing all B2-3

/

Neighborhood Mixed-Use District/symbols and designations as shown on Map No. 13-H in the area bounded by

West Argyle Street; the westerly right-of-way line of the Chicago & Western Railway; a line 626.43 feet South of and parallel to West Argyle Street; a line 200.15 feet West - of and parallel to the westerly right-of-way line of the

Chicago & Western Railway,

to the designation of a Residential Planned Development which is hereby established in

the area above described, subject to such use and bulk regulations as are set forth in the

Plan of Development herewith attached and made a part thereof and to no others.

SECTION 3: This Ordinance shall be in force and effect from and after its passage and duo publication.

FINAL FOR PUBLICATION

RESIDENTIAL PLANNED DEVELOPMENT NO. PLAN OF DEVELOPMENT STATEMENTS

- The area delineated herein as Planned Development Number , ("Planned Development") consists of consists of a net site area of 125,355 square feet (2.8777 acres), which is depicted on the attached Planned Development Boundary and Property Line Map ("Property") and is owned or controlled by the Applicant, Ravenswood Terrace, LLC.
- 2. The requirements, obligations and conditions contained within this Planned Development shall be binding upon the Applicant, its successors and assigns and, if different than the Applicant, the legal title holders and any ground lessors. All rights granted hereunder to the Applicant shall inure to the benefit of the applicant's successors and assigns and, if different than the applicant, the legal title holder and any ground lessors. Furthermore, pursuant to the requirements of Section 17-8-0400 of the Chicago Zoning Ordinance, the Property, at the time of application for amendments, modifications or changes (administrative, legislative or otherwise) to this Planned Development are made, shall be under single ownership or designated control. Single designated control is defined section 17-8-0400 of the Zoning

Ordinance.

3. All applicable official reviews, approvals or permits are required to be obtained by the applicant or its successors, assignees or grantees. Any dedication or vacation of streets or alleys or grants of easements or any adjustment of the right-of-way shall require a separate submittal to the Department of Transportation on behalf of the Applicant or its successors, assign or grantees.

Any requests for grants of privilege, or any items encroaching on the public way, shall be in compliance with the Plans.

Ingress or egress shall be pursuant to the Plans and may be subject to the review and approval of the Departments of Housing and Economic Development and Transportation. Closure of all or any public street or alley during demolition or construction shall be subject to the review and approval of the Department of Transportation.

All work proposed in the public way must be designed and constructed in accordance with the Department of Transportation Construction Standards for Work in the Public Way and in compliance with the Municipal Code of the City of Chicago. Prior to the issuance of any Part II approval, the submitted plans must be approved by the Department of Transportation.

4. This Plan of Development consists of sixteen Statements: a Bulk Regulations and Data Table; an Existing Zoning Map; an Existing Land-Use Map; a Planned Development Boundary and Property Line Map; Site Plan; Landscape Plan; Green Roof Plans for the

I

Applicant: Ravenswocxl Terrace I..I.CAiklresx 801 • 18l¹> W. argyle .StivetDate:laiuiary I I. .'.012Revised:.September 20. 20|_>

FINAL FOR PUBLICATION

four- and five story "C" Buildings; East Building Elevations, West Building Elevations, Building A Elevations, Building AI Elevations, Building B Elevations, Building CI Elevations: Front, Rear and Side, Building C2 Elevations: Front, Rear and Side prepared by GREC Architects and dated September 20, 2012, an and Affordable Housing Profile Form submitted herein. Full-sized copies of the Site Plan, Landscape Plan and Building Elevations are on file with the Department of Housing and Economic Development. In any instance where a provision of this Planned Development conflicts with the Chicago Building Code, the Building Code shall control. This Planned Development conforms to the intent and purpose of the Zoning Ordinance, and all requirements thereto, and satisfies the established criteria for approval as a Planned Development. In case of a conflict between the terms of this Planned Development Ordinance shall control.

5. The following uses are permitted in the area delineated herein as a Residential Planned Development: multi-unit residential, accessory parking, and related uses and services.

- 6. On-Premise signs and temporary signs, such as construction and marketing signs, shall be permitted within the Planned Development, subject to the review and approval of the Department of Housing and Economic Development. Off-Premise signs are prohibited within the boundary of the Planned Development.
- 7. For purposes of height measurement, the definitions in the Zoning Ordinance shall apply. The height of any building shall also be subject to height limitations established by the Federal Aviation Administration.
- 8. The maximum permitted Floor Area Ratio ("FAR") for the site shall be in accordance with the attached Bulk Regulations Table. For the purposes of FAR calculations and measurements, the definitions in the Zoning Ordinance shall apply. The permitted FAR identified in the Bulk Regulations and Data Table has been determined using a Net Site Area of 125,355 square feet.
- 9. Upon review and determination, "Part II Review", pursuant to Section 17-13-0610 of the Zoning Ordinance, a Part II Review Fee shall be assessed by the Department of Housing and Economic Development. The fee, as determined by staff at the time, is final and binding on the Applicant and must be paid to the Department of Revenue prior to the issuance of any Part II approval.
- 10. The Site and Landscape plans shall be in substantial conformance with the Landscape Ordinance and any other corresponding regulations and guidelines. Final landscape plan review and approval will be by the Department of Housing and Economic Development. Any interim reviews associated with site plan review or Part II reviews, are conditional until final Part II approval.
- 11. The Applicant shall comply with Rules and Regulations for the Maintenance of Stockpiles promulgated by the Commissioners of the Departments of Streets and

Applicant: Address. Date: Revised:

Ravens wood Terrace I I CI".SHI ■ I S 19 VV. aiiiyle Street laiuiaiy I I. .?()!.! September .'.(). :011

FINAL FOR PUBLICATION

Sanitation, Environment and Buildings, under Section 13-32-125 of the Municipal Code, or any other provision of that Code.

- 12. The terms and conditions of development under this the Planned Development ordinance may be modified administratively, pursuant to section 17-13-0611-A of the Zoning Ordinance by the Zoning Administrator upon the application for such a modification by the Applicant, its successors and assigns and, if different than the Applicant, the legal title holders and any ground lessors.
- 13. The Applicant acknowledges that it is in the public interest to design, construct and maintain the project in a manner which promotes, enables and maximizes universal access throughout the Property. Plans for all buildings and improvements on the Property shall be reviewed and approved by the Mayor's Office for People with Disabilities to ensure compliance with all applicable laws and

regulations related to access for persons with disabilities and to promote the highest standard of accessibility.

- 14. The applicant acknowledges that it is in the public interest to design, construct, renovate and maintain all buildings in a manner that provides healthier indoor environments, reduces operating costs and conserves energy and natural resources. At the time of a hearing before the Chicago Plan Commission, all developments must be in substantial compliance with the current City of Chicago Sustainable Development Policy set forth by the Housing and Economic Development. All the buildings to be constructed in the Planned Development shall be certified under the Chicago Green Homes Program . The Applicant shall provide 5,272 square feet of vegetated ("green") roof which is at least fifty percent (50%) of the Unit C buildings' net roof area.
- 15. The Applicant acknowledges and agrees that the rezoning of the Property from Bl-1 Neighborhood Shopping District to B2-3 Neighborhood Mixed-Use District for construction of this Planned Development triggers the requirements of Section 2-45-110 of the Municipal Code (the "Affordable Housing Ordinance"). Any developer of a "residential housing project" within the meaning of the Affordable Housing Ordinance ("Residential Project") must: (i) develop affordable housing units as part of the Residential Project; (ii) pay a fee in lieu of the development of affordable housing units; or (iii) any combination of (i) and (ii). In accordance with these requirements and the Affordable Housing Profile Form attached hereto as an Exhibit, the Applicant has agreed to provide 15 affordable housing units in the Residential Project for households earning up to 60% of the Chicago Primary Metropolitan Statistical Area median income (the "Affordable Units"), or make a cash payment to the Affordable Housing Opportunity Fund in the amount of \$100,000 per unit ("Cash Payment"). At the time of each Part II review for the Residential Project, Applicant may update and resubmit the Affordable Housing Profile Form to the Department of Housing and Economic Development ("HED") for review and approval. If the Applicant subsequently reduces the number of dwelling units in the Residential Project, HED shall adjust the requirements of this Statement 15 (i.e., number of Affordable Units and/or amount of Cash Payment) accordingly without amending the Planned Development. Prior to the issuance of any

3

Applicant: Ravenswood Terrace LLC Address:SO I-1XI¹) W. arg) le Street Date:January 11. .'.1)1.1Revised:September .'(). 2

FINAL FOR PUBLICATION

building permits for the Residential Project, including, without limitation, excavation or foundation permits, the Applicant must either make tne^fequrretT Cas["]"Payment, or execute an Affordable Housing Agreement in accordance with Section 2-45-110(i)(2). The terms of the Affordable Housing Agreement and any amendments thereto are incorporated herein by this reference. The Applicant acknowledges and agrees that the Affordable Housing Agreement will be recorded against the Residential Project and will constitute a lien against each Affordable Unit. The Commissioner of HED may enforce remedies for breach of the Affordable Housing Agreement, and enter into settlement agreements with respect to any such breach, subject to the approval of the Corporation Counsel, without amending the Planned Development.

16. This Planned Development shall be governed by Section 17-13-0612 of the Zoning Ordinance. Should this Planned Development ordinance lapse, the Commissioner of the Department of Housing and Economic Development shall initiate a Zoning Map Amendment to rezone the property to the B2-3 Neighborhood Mixed-Use District.

Applicant: Rasenswnnd Terrace LLCAddress: M.H I.SI) W. argyle StreetPalo:laiuiaiy I I. .It'll IKevi>ed:September .'.0. .-.01 .'.

FINAL FOR PUBLICATION

4

LU (O

СО

LU CO U) m co CM

0 in

c J5 Q. (1) CO CO ■a > 0 a a < ČU Q. © CO LU Q O Q 00

< UJ < UJ rto co to O a

< 0

< UJ		
СО		
I-UJ		
Z		
-J -		
is		
10		

0

< LU ££

С

с "3 5 а

a> .q £ z £ £ x co

o CO a to

O) С

(0

	2	2	ì		
1		4	ŀ	•	

a> n £ 3 Z £ 3 £

 $\begin{array}{c}
\overset{\mathsf{d}}{\mathbf{a}} & \overset{\mathsf{v}}{\mathbf{b}} & \mathbf{0} & \mathbf{a} \\
\overset{\mathsf{b}}{\mathbf{a}} & \overset{\mathsf{v}}{\mathbf{b}} & \mathbf{0} & \mathbf{a} \\
\overset{\mathsf{c}}{\mathbf{b}} & \overset{\mathsf{c}}{\mathbf{a}} \\
\overset{\mathsf{c}}{\mathbf{c}} & \overset{\mathsf{c}}{\mathbf{b}} \\
\overset{\mathsf{c}}{\mathbf{a}} & \overset{\mathsf{c}}{\mathbf{f}} \\
\overset{\mathsf{c}}{\mathbf{f}} \\
\overset{\mathsf{c}}{\mathbf{c}} & \overset{\mathsf{c}}{\mathbf{b}} \\
\overset{\mathsf{c}}{\mathbf{c}} & \overset{\mathsf{c}}{\mathbf{c}} \\
\overset{\mathsf{c}}{\mathbf{c}} & \overset{\mathsf{c}}{\mathbf{c}} \\
\overset{\mathsf{c}}{\mathbf{f}} & \overset{\mathsf{c}}{\mathbf{f}} \\
\overset{\mathsf{c}}{\mathbf{c}} & \overset{\mathsf{c}}{\mathbf{c}} \overset{\mathsf{c}}{\mathbf{c}} & \overset{\mathsf{c}}{\mathbf{c}} & \overset{\mathsf{c}}{\mathbf{c}} \\
\overset{\mathsf{c}}{\mathbf{c}} & \overset{\mathsf{c}}{\mathbf{c}} & \overset{\mathsf{c}}{\mathbf{c}} & \overset{\mathsf{c}}{\mathbf{c}} & \overset{\mathsf{c}}{\mathbf{c}} \\
\overset{\mathsf{c}}{\mathbf{c}} & \overset{\mathsf{c}}{\mathbf{c}} & \overset{\mathsf{c}}{\mathbf{c}} & \overset{\mathsf{c}}{\mathbf{c}} & \overset{\mathsf{c}}{\mathbf{c}} \\
\overset{\mathsf{c}}{\mathbf{c}} & \overset{\mathsf{c}}{\mathbf{$

0) C	
3 JQ £3 £3	

X (0

(/) CD U CO a CO	
a ∍u co £ ₃ £	
i	
UJ CO	

< **a** <* CO

DO

$0 \pounds \mathbf{D}$

^{∟∪ ^} >: cn 5

T Z SI ' <r lu CO o o r.1-r r-Q ' Z </) I±! (1 LUa! Q £ U O- Q 30 < COU

final for publication

RAVENSWOOD TERRACE PLANNED DEVELOPMENT AREA

'ISTING ZONING MAP

APPLICANT: RAVENSWOOD TERRACE, LLC ADDRESS: 1801-19 W ARGYLE SUBMIT TED: 10 JANUARY 2012 CPC DATE: 20 SEPTEMBER 2012

e

RAVENSWOOD TERRACE GREC Architects ' FINAL FOR PUBLICATION

\- RAVENSWOOD TERRACE PLANNED DEVELOPMENT AREA

LAND USE MAP

APPLICANT: RAVENSWOOD TERRACE, LLC ADDRESS: 1801-19 W ARGYLE SUBMITTED: 10 JANUARY 201 2 CPC DATE: 20 SEPTEMBER 2012

FINAL FOR PUBLICATION

Ν

NNED DEVELOPMENT BOUNDARY & PROPERTY LINE

vPPLICANT: RAVENSWOOD TERRACE, LLC •DDRESS: I SOU 9 W ARGYLE UBMITTED: 10 JANUARY 2012 iPCDATE: 20 SEPTEMBER 2012 **RAVENSWOOD TERRACE**

GREC Arrhitortc

Office of the City Clerk

^N SITE PLAN

APPLICANT: R/WENSWOOD TERRACE, LLC ADDRESS: 1801-19 W ARGYLE SUBMITTED: 10 JANUARY 2012 CPC DATE: 20 SEPTEMBER 2012

RAVENSWOOD TERRACEGREC Architects^! FINAL FOR PUBLICATION

LANDSCAPE ORDINANCE ANALYSIS

PARKWAY PLANTING 200.15' WEST ARGYLE STREET LENGTH (LINEAR FEET) NUMBER OF TREES REQUIRED (1 PER 25 LF) NUMBER OF EXISTING TREES TO REMAIN NUMBER OF ADDITIONAL TREES TO BE PROVIDED

VEHICULAR USE AREA SCREENING

WEST ARGYLE STREET LENGTH (LINEAR FEET) NUMBER OF TREES REQUIRED (I PER 25 LF) NUMBER OF EXISTING TREES TO REMAIN

NUMBER OF ADDITIONAL TREES TO BE PROVIDED SCREENING

VEHICULAR USE AREA INTERNAL PLANTING

TOTAL VEHICULAR USE AREA29,926 SFINTERNAL PLANTING AREA REQUIRED (7.5% OF 29,926)2,244 SFINTERNAL PLANTING AREA PROPOSED4,672 SFNUMBER OF TREES REQUIRED (2,244 / 125)18NUMBER OF EXISTING TREES TO REMAIN0NUMBER OF ADDITIONAL TREES TO BE PROVIDED 18


LANDSCAPE PLAN $\stackrel{\scriptscriptstyle N}{\scriptscriptstyle S}$


APPLICANT: RAVENSWOOD TERRACE, LLC ADDRESS: 1801-19 W ARGYLE SUBMITTED: 10 JANUARY 2012 CPC DATE: 20 SEPTEMBER 2012 RAVENSWOOD TERRACE

GREC Architects^!

ANAL FOR PUBLICATION

8 o





0			
-			

to

z 5

00

Z LU LU O u rv LU o < o S * Z GO Z , co y £

• <

см **СN 3**

>- CO < -5 LU it

r- 'N

LU i

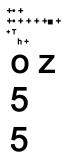
Z) °-Co U FINAL FOR PUBLICATION

Q O O co Z LU

uu (/) cn o m			
 Ui Ui OO Qui gu, 			_
-} Z HUJ O h O LULU Z Z			*•

00

Z ພໜ a: O + + + t-+ ++ ++ + + + + ÷ ÷ + + + + + + + + + + + + + + + + + t-+ + +-1 + + + + ^h an ++ U_- ++CO + ++ CN i- t + + *nD* U")-CN + -+



ca b			
0			
co m o o			
00 Z LU			
1			
Z			

00

Z LU LU Q£

U

Q£ LU <

Y-f_I∎ ∎ 7 -ujLu < CO p <

у	s§q
---	-----

C: oO U,o go

> ift * * * * *

0

СО

0

mm

•E' Ef fca

n-tiQ o'a m EjSJJED

Q O O Sco Z LU ^u ^{__} LU a: C9

3:n y

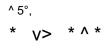
I cp rat

Q

E3E

I:

«8H



0 1

ad I- oo

>-

0 <

SHE

0 Z

CO <

CN o		
>- _{C0} <		
' <lu< th=""><th></th><th></th></lu<>		
Q		

∞ ∪ zA u

i I!


0 no o_ *OH* 0

³ⁱⁿ MM if

a O O § CO Z LU ^u ^u 19

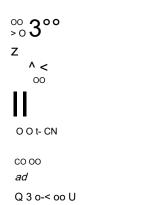
011

ΕE

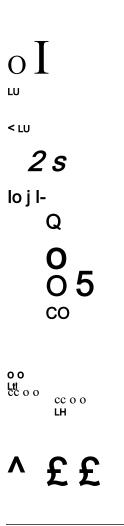


'be in

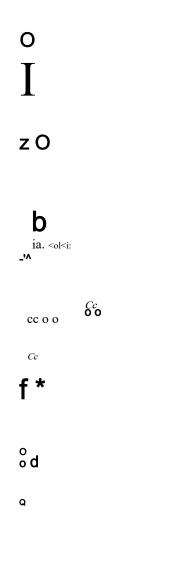
'.coca 1M1			
HIS			
flQjjEtjiGl			
fc I			
-i- ^N ∎>∎ K + fiQ			V> * *
to			
Z O			
0			
z 5			
<			
z 5 < y _{q_q} <			
со со			
U			
CN CN 3			
>" CQ			
Z Q-			
u			
So 0 < 0			



imi FOR PUBLICATION



Q



CO <> LU LU LU Q 00			
QO			
Q O 2			
LU LU			
<			
Za			
5			
03			

<

< >-<	
J. < LU <	
a	
U a. U	
GO o o	
co p LU	
LU	
<co Cc O</co 	
0 0 0	
0	
_• ≰r_oirc i 15c	
0= 0 0 0 0	
h I<0 t- O O	
O CC 0	

0 Ι

Q 00





ad lu X-Q O O 00 Z >! cn o a: cn ^ cn

<	
. 0	
.V ■■ LU LL- - ⁰⁾¹ - < OO p <	
Q £ U . o_Q z> Q- I < < 00 U	

•IM FOR PUBLICATION

со



z LU LU LU D CO			
U O Z Q LU U			
oi Q O O 5 CO Z LU			
< C0			

CN

U -5 °iLU CN ° 5TM > C0 ° °°

0 00 QI, -^i CO 0 0 .- CN

i < 00 L_< [;] a! Q m U i o_ Q Z) a.

riNAL for mmm

0* LU

°°-↓ °° ↓ O Cc CO

z 5

Ζ

0

LU

0

CN U

0

Q () () () ()

_ o

"V ••LU <

Cj

Q ^qgou o_Q3o_<<coU

for $m \mathbb{R}^{kW}$

0 0 CC 0 Q				
і.с р				
Cc Q	0			
c.icc CCO				
Q CO	:0 O			

•-"> ct

z g	
ill LU < O co CN U Za icu <	LU fi* i
CO CO CO Z LU oz LU	

(J <i>oi.</i> LU CO
LU I- Cu LU CO O CN

CN	CN	3
----	----	---

0

CN

< ^zz < > o £22

< ^ P <

a. Q D a-

cc O O cc o o
'erf
0_i0 CC 0 0
erf o
erf
³³ o cc
0
(O

File #: SO2012-36, Version: 1

FINAL FOR PUSUCATeCW

CN

U

u

0

<

■ 'CN o

LU X-

5^ CN > cQ < > 0 ^{< CO} -o L*-¹Z Q-O p P C ■ Z ,o £! • co p '<r

a_QZD °-

• < co U

,m... FOR PUBLICATION

Affordable Housing Profile Form (Rental)

Submit this form to the Department of Housing & Economic Development for each project that triggers an affordability requirement (including CPAN, ARO, and the Density Bonus).

This completed form should be returned (via e-mail, fax, postal service or interoffice mail), to: Kara Breems, Department of Housing & Economic Development, 121 N. LaSalle Street, Chicago, IL 60602. E-mail: Kara.Breems@citvofchicaqo.org <mailto:Kara.Breems@citvofchicaqo.org>: Telephone: (312) 744-6746.

For information on these programs/requirements, visit www.cityofchicago.org/hed http://www.cityofchicago.org/hed

Date: _September 20, 2012

SECTION 1: DEVELOPMENT INFORMATION

Development Name: Ravenswood Terrace Development Address: Argyle and Ravenswood Ward: 47th If you are working with a Planner at the City, what is his/her name? Fernando Espinoza Type of City involvement: __no Land write-down (check all that apply) ___no Financial Assistance __yes PD,

SECTION 2: DEVELOPER INFORMATION

Developer Name: owner; Ravenswood Terrace LLC;GRUZZ properties LLC developer

Developer Contact (Project Coordinator): Greg Merdinger Developer Address: 833 N. Orleans Chicago Illinois, 60610 Suite 400

May we use email to contact

Email address: greg@belgraviagroup.com <mailto:greg@belgraviagroup.com>you? Yes Telephone Number: 312-751-2777 extension 159

SECTION 3: DEVELOPMENT INFORMATION <u>a) Affordable units required</u>

For ARO projects: 150 x Total units *20% if TIF assistance is provided							
For Density	For Density Bonus projects: Bonus Square Footage* Affordable sq. footage required						
							h-5; 25% in dash-7 or -10; or zoning info).
<u>b) building (</u>	<u>details</u>						
In addition	to water, wł	nich of the f	ollowing ut	ilities will be in	cluded in t	he rent (circl	e applicable):
gas heat	electric he	eat					
• •							parking is not included, what ent of marketing: 2014
							Ι
Estimated	d date for co	ompletion o	f constructi	on of the affor	dable units	: 2014	
For each	unit configu	uration, fill o	ut a separa	ate row, as app	plicable (se	e example).	
			Number of Bedroo ms/Unit	Total Square Footage/Unit	Expected Market Rent		Proposed Level of Affordability (60% or less of AMI)
wmm)		sv»*r.?M.3»*>fa,- fcs.				
т							
Affordable Units affordable units and market units are similar in size and makeup		7	One	630 ft. ² of proximate average		per city 60%	
	Two bedroom two bath	8	Two	1100 ft. ² of proximate average		per city 60%	
Market Rate Units	one bedroom Two bedroom	63			\$1291 average \$2255	N/A	N/A
		72				N/A	N/A
		150 total			average	N/A	N/A
•Rent amounts determined by the "City of Chicago's Maximum Affordable Monthly Rent Chart*							

SECTION 4: PAYMENT IN LIEU OF UNITS

When do you expect to make the payment -in-lieu? (typically corresponds with payment/issuance of building permits) Month/Year

File #: SO2012-36, Version: 1

29,926

47,995

For APO projecto uno the		ata navmant awad:	
rol ARO projects, use the	following formula to calcula	ale payment owed.	
Number of total un in development	\ I		nt owed
<u>U</u>	t (to be completed by Der 2^^_ ment of Housing & Econom Green ^	<u>\& -\</u>	<u>-Z.</u>
Project Name:			
	' Street Number (if the address only incl	ludes one street number, please fill only the	cell "from"):
1801 1819 W Argyle		Ave	
Ward No: Community Area No: 47			
From: S^aiH + PD No: □Public project	Redevelopment Agreemen	t ^Zoning Change	
<u>Total land area in sq.ft.:</u> <u>Total vehicular use area in sq.ft.:</u>			
I	RDA No: I □Landmark		
Total buildingfs! footprint in s	<u>q.lt <http: sq.lt="">.:</http:></u>		
125,355 Enter First Name Last Name Project Size: <u>Select project category:</u>			
OPO Project Manager: BG/GR N	latrix: Res. 4 or more Market Rate		
Financial Incentives: □tif	Check applicable:		
	□SBIF □Land Sale Write Down		

Page 47 of 51

□Empowerment Zone Grant Qciass L □ind. Dev. Revenue Bonds

^Class 6b □Bank Participation Loan □DOH

Check applicable:

□Public plaza & pocket park

Chicago Riverwalk improvements

□Winter gardens

□indoor through-block connection

□Sidewalk widening

□Arcades

□Water features in a plaza or pocket park □Setbacks above the ground floor □Lower level planting terrace □Green roof □Underground parking and loading □Concealed above-ground parking

r.onuired per Zoning

Code or Green toot/Building Green Matrix

To be Provided by the development:

7' Landscape Setback Interior Landscape Area No. of Interior Trees No. of Parkway Trees

Square footage: Square footage: Please fill, if applicable

Х	
233	23a
2.244	4,672
18	18
2	2

River Setback Private Open Space Privately developed Public Open Space square footage: l'jqu I or3

0 0 0 0 0

Stormwater Management (At-grade volume control):

Permeable paving Raingarden Filter strip Bioswale Detention pond Native landscaping Rain-water collection cistern/barrel Total impervious area reduction

тт

Square footage]- : ' • • • -0 Check applicable: - • • . GJ-'' 7r ,-<u>4,672</u> :<u>ft</u>

Square footage: Gallons: Square footage:

Other sustainable surface treatments:

Green roof Energy Star roof High-albedo pavement

Square footage: Square footage:

5,175	5272
0	0
Square footage:	0

No. of accessory parking spaces

Total no. of parking Spaces (Accessory + Non- Acc.)

No. of parking spaces dedicated to car sharing services (Eg.: I-Go, Zip-Car) No. of bicycle parking Within 600 ft of CTA or Metra station entrance

0	0
	lit
0	0
55	60

Check if applicable:

GHF.EN

FINAL FOR

Building Certification:

Energy Star building r-i r-, LEED certification LEED Certified LEED Silver LEED Gold LEED Platinum Chicago Green Homes Chicago Green Homes [one-star] **Chicago Green Homes [three-star] q**

Other sustainable strategies and/or Project Notes:

<3 R e FE N

v2008)

:'.fc;t.'.J ot 3