

Legislation Details (With Text)

File #:	SO2	016-2627						
Туре:	Ordi	nance S	Status:	Passed				
File created:	4/13	/2016 Ir	n control:	City Council				
		F	Final action:	1/25/2017				
Title: Zoning Reclassification Map No. 1-G at 158-182 N Green St, 833-857 W Lake St, 163- St - App No. 18739					e St, 163-185 N Peoria			
Spanaara:	Misc	Misc. Transmittal						
Sponsors.								
Sponsors: Indexes:	Мар	No. 1-G						
Indexes:	•	No. 1-G O2016-2627.pdf, 2. O2016-26	627.pdf					
Indexes:	•		627.pdf Act	ion	Result			
Indexes: Attachments:	1. S	O2016-2627.pdf, 2. O2016-26	Act	ion ssed as Substitute	Result Pass			
Indexes: Attachments: Date	1. S Ver.	O2016-2627.pdf, 2. O2016-26 Action By	Act Pa					
Indexes: Attachments: Date 1/25/2017	1. S Ver. 1	O2016-2627.pdf, 2. O2016-26 Action By City Council Committee on Zoning, Land	Act Pa marks Re	ssed as Substitute				

mm R3R PU8J

SUBSTITUTE ORDINANCE

BE IT ORDAINED BY THE CITY COUNCIL OF THE CITY OF CHICAGO:

SECTION 1. That the Chicago Zoning Ordinance be amended by changing all of the Cl-1 Neighborhood Commercial District and C3-1 Commercial, Manufacturing and Employment District symbols and indications as shown on Map 1-G in the area bounded by:

West Lake Street; North Green Street; the public alley south of and parallel to West Lake Street; the public alley east of and parallel to North Green Street; a line 165.38 feet south of and parallel to West Lake Street; North Green Street; a line 270 feet south of and parallel to West Lake Street; a line 115 feet west of and parallel to North Green Street; a line 230 feet south of and parallel to West Lake Street; North Peoria Street

to those of the DX-5 Downtown Mixed-Use District.

SECTION 2. That the Chicago Zoning Ordinance be amended by changing all of the DX-5 Downtown Mixed-Use District symbols and indications as shown on Map 1-G in the area bounded by:

West Lake Street; North Green Street; the public alley south of and parallel to West Lake Street; the public alley east of and parallel to North Green Street; a line 165.38 feet south of and parallel to West Lake Street; North Green Street; a line 270 feet south of and parallel to West Lake Street; a line 115 feet west of and parallel to North Green Street; a line 230 feet south of and parallel to West Lake Street; North Peoria Street

to those of Residential-Business Planned Development.

SECTION 3. This Ordinance shall be in force and effect from and after its passage and publication.

Address: 158-182 North Green Street/833-857 West Lake Street/163-185 North Peoria Street and 167-173 North Green Street

EAST. 1230981 72.6

£\m\ FOR P! >RI ICAWtf

RESIDENTIAL BUSINESS PLANNED DEVELOPMENT NO. PLANNED **DEVELOPMENT STATEMENTS**

- 1. The area delineated herein as Planned Development Number TBD, ("Planned Development") consists of approximately 68,707 square feet of property which is depicted on the attached Planned Development Boundary and Property Line Map ("Property"). Bridgford Foods Corporation is the "Applicant" for this planned development.
- 2. The requirements, obligations and conditions contained within this Planned Development shall be binding upon the Applicant, its successors and assigns and, if different than the Applicant, the legal title holders and any ground lessors. All rights granted hereunder to the Applicant shall inure to the benefit of the Applicant's successors and assigns and, if different than the Applicant, the legal title holder and any ground lessors. Furthermore, pursuant to the requirements of Section 17-8-0400 of the Chicago Zoning Ordinance (the "Zoning Ordinance"), the Property, at the time of application for amendments, modifications or changes (administrative, legislative or otherwise) to this Planned Development, shall be under single ownership or designated control. Single designated control is defined in Section 17-8-0400 of the Zoning Ordinance.
- 3. All applicable official reviews, approvals or permits are required to be obtained by the Applicant or its successors, assignees or grantees. Any dedication or vacation of streets or alleys or grants of easements or any adjustment of the right-of-way shall require a separate submittal to the Chicago Department of Transportation ("CDOT") on behalf of the Applicant or its successors, assigns or grantees.

Any requests for grants of privilege, or any items encroaching on the public way, shall be in compliance with the Plans.

Ingress or egress shall be pursuant to the Plans and may be subject to the review and approval of the Department of Planning and Development ("DPD") and CDOT. Closure of all or any public street or alley during demolition or construction shall be subject to the review and approval of CDOT.

All work proposed in the public way must be designed and constructed in accordance with CDOT Standards for Work in the Public Way and in compliance with the Municipal Code of the City of Chicago. Prior to the issuance of any Part 11 approval, the submitted plans must be approved by CDOT.

4. This Plan of Development consists of these 16 Statements; a Bulk Regulations and Data Table and the following exhibits and plans attached hereto prepared by Hartshorne Plunkard Architects and dated January 19, 2017 (the "Plans"): an Existing Land-Use Map; an Existing Zoning Map; a Property and Planned Development Boundary Map; a Planned Development Sub-Area Map; a Site Plan; a Landscape Plan; Building Elevations (Sub-Area A North, South, East and West and SubrArea B North & West and South & East) and a Green Roof Plan. In any instance where a provision of this Planned Development conflicts with the Chicago Building Code, the Building Code shall control. This Planned Development conforms to the intent and purpose of the Zoning Ordinance, and all requirements thereof, and satisfies the established criteria for approval as a Planned Development. In case of a conflict between the terms of this Planned Development Ordinance and the Zoning Ordinance, this Planned Development Ordinance shall control.

Applicant:Bridgford Foods CorporationAddress:158-182 North Green Street/833-857 West Lake Street/163-185 North Peoria Street and
167-173 North Green StreetIntroduction:April 13,2016 Plan Commission:
January 19, 2017

EASTU23098I72 6

- 5. The following uses are permitted in the area delineated herein as a Residential-Business Planned Development: Dwelling Units located above the ground floor: Animal Services (excluding overnight kennels or boarding); Eating and Drinking Establishments; Financial Services (excluding Payday/Title Loans, Pawnshops and Drive Throughs); Food and Beverage Retail Sales; Office; Personal Service: General Retail Sales; accessory parking and non-accessory parking (up to 45% pursuant to Section 17-10-0503) and related, incidental and accessory uses..
- 6. On-Premise signs and temporary signs, such as construction and marketing signs, shall be permitted within the Planned Development, subject to the review and approval of DPD. Off-Premise signs are prohibited within the boundary of the Planned Development.
- 7. For purposes of height measurement, the definitions in the Zoning Ordinance shall apply. The height of any building shall also be subject to height limitations, if any, established by the Federal Aviation Administration.
- 8. The maximum permitted Floor Area Ratio ("FAR") for the Property shall be in accordance with the attached Bulk Regulations and Data Table. For the purposes of FAR calculations and measurements, the definitions in the Zoning Ordinance shall apply. The permitted FAR identified in the Bulk Regulations and Data Table has been determined using a Net Site Area of 68,707 square feet.
- 9. Upon review and determination, "Part II Review", pursuant to Section 17-13-0610 of the Zoning Ordinance, a Part II Review Fee shall be assessed by DPD. The fee, as determined by staff at the time, is final and binding on the Applicant and must be paid to the Department of Revenue prior to the issuance of any Part II approval.

- 10. The Site and Landscape Plans shall be in substantial conformance with the Landscape Ordinance and any other corresponding regulations and guidelines. Final landscape plan review and approval will be by DPD. Any interim reviews associated with site plan review or Part II reviews, are conditional until final Part II approval.
- 11. The Applicant shall comply with Rules and Regulations for the Maintenance of Stockpiles promulgated by the Commissioners of the Departments of Streets and Sanitation, Fleet and Facility Management and Buildings, under Section 13-32-125 of the Municipal Code, or any other provision of that Code.
- 12. The terms and conditions of development under this Planned Development ordinance may be modified administratively, pursuant to section 17-13-0611-A of the Zoning Ordinance by the Zoning Administrator upon the application for such a modification by the Applicant, its successors and assigns and, if different than the Applicant, the legal title holders and any ground lessors.
- 13. The Applicant acknowledges that it is in the public interest to design, construct and maintain the project in a manner which promotes, enables and maximizes universal access throughout the Property. Plans for all buildings and improvements on the Property shall be reviewed and approved by the Mayor's Office for People with Disabilities to ensure compliance with all applicable laws and regulations related to access for persons with disabilities and to promote the highest standard of accessibility.

Applicant:Bridgford Foods CorporationAddress:158-182 North Green Street/833-857 West Lake Street/163-185 North Peoria Street and
167-173 North Green Street Introduction:

April 13, 2016 Plan Commission: January 19,2017

EASTN123098 i 72 6

PIMM \:r>D P? !QJ sr»5T?n\?

- 14. The Applicant acknowledges that it is in the public interest to design, construct, renovate and maintain all buildings in a manner that provides healthier indoor environments, reduces operating costs and conserves energy and natural resources. The Applicant shall achieve building certification and provide a 50% net green roof equivalent to an actual total of 24,169 square feet for Subarea A and 2,292 square feel for Subarea B.
- 15. The Applicant acknowledges and agrees that the rezoning of the Property from the Cl-1 Neighborhood Commercial District and C3-1 Commercial, Manufacturing and Employment District to the DX-5 Downtown Mixed-Use District, and then to this Planned Development, triggers the requirements of Section 2-45-115 of the Municipal Code (the "Affordable Requirements Ordinance" or "ARO"). Any developer of a "residential housing project" within the meaning of the ARO must: (i) set aside 10% of the housing units in the residential housing project (the "Required Units") as affordable units, or with the Commissioner's approval, provide the Required Units in an approved off-site location; (ii) pay a fee in lieu of the development of the Required Units; or (iii) any combination of (i) and (ii); provided, however, that residential housing projects with 20 or more units must provide at least 25% of the Required Units on-site or off-site. If the developer elects to provide affordable units off-site, the off-site affordable units must be located within a two-mile radius from the residential housing project and in the same or a different higher income area or downtown district. The Property is located in a "downtown district" within the meaning of the ARO, and the project has a total of 314 units. As a result, the Applicant's affordable housing obligation is 31 affordable units (10% of 314 rounded up/down), 8 of which are Required Units (25% of 31.4, rounded up/down). Applicant has agreed to satisfy its affordable housing obligation by providing 31 affordable units in the rental building to be constructed in the Planned

Development, as set forth in the Affordable Housing Profile Form attached hereto as Exhibit []. The Applicant agrees that the affordable units must be affordable to households earning no more than 60% of the Chicago Primary Metropolitan Statistical Area Median Income (AMI), as updated annually by the City of Chicago. If the

Applicant subsequently reduces (or increases) the number of housing units in the Planned Development, or elects to build a for-sale project instead, the Applicant shall update and resubmit the Affordable Housing Profile Form to the Department of Planning and Development ("DPD") for review and approval, and DPD may adjust the requirements and number of required Affordable Units without amending the Planned Development. Prior to the issuance of any building permits for any residential building in the Planned Development, including, without limitation, excavation or foundation permits, the Applicant must execute and record an affordable housing agreement in accordance with Section 2-45-115(L). The terms of the affordable housing agreement and any amendments thereto are incorporated herein by this reference. The Applicant acknowledges and agrees that the affordable housing agreement will be recorded against the Planned Development, or the applicable portion thereof, and will constitute a lien against such property. The Commissioner of DPD may enforce remedies for any breach of this Statement 15, including any breach of any affordable housing agreement, and enter into settlement agreements with respect to any such breach, subject to the approval of the Corporation Counsel, without amending the Planned Development..

16. This Planned Development shall be governed by Section 17-13-0612 of the Zoning Ordinance. Should this Planned Development ordinance lapse, the Commissioner of DPD shall initiate a Zoning Map Amendment to rezone the property to the DX-5 DowntownMixed-Use District.

Applicant: Bridgford Foods Corporation Address: 158-182 North Green Street/833-857 West Lake Street/163-185 North Peoria Street and 167-173 North Green Street Introduction:

April 13,2016 Plan Commission: January 19,2017

IZASTU23U98I72.6

RESIDENTIAL BUSINESS PLANNED DEVELOPMENT NO. BULK REGULATIONS AND DATA TABLE

Gross Site Area (sf):

Area of Public Rights-of-Way (sf):

Net Site Area (sf):

Maximum Floor Area Ratio:

Subarea A:

Subarea B: Maximum Number of Dwelling Units:

Subarea A:

Subarea B: Minimum Off-Street Parking Spaces:

Subarea A:

Subarea B:

Minimum Off-Street Loading Spaces -Subarea A:

Minimum Off-Street Loading Spaces -Subarea B:

Maximum Building Height:

Subarea A:

Subarea B: Minimum Setbacks:

102,298

- 33,591
- 68,707
- 5.0
- 5.0
- 5.0
- ...
- 314
- 314
- 0
- 250 250 0

2(10'x25')/2(10'x50') 0

192'0" (top of roof) / 202'0" (top of stair penthouse) 65'0" (top of roof) / 75'0" (top of elevator overrun) In conformance with the Plans

 Applicant:
 Bridgford Foods Corporation

 Address:
 158-182 North Green Street/833-857 West Lake Street/163-185 North Peoria Street

 and 167-173 North Green Street Introduction:
 April

13,2016 Plan Commission: January 19. 2017

2015 Affordable Housing Profile Form (AHP)

Submit this form for projects that are subject to the 2015 ARO (all projects submitted to City Council after October 13, 2015). More information is online at www.citvofcriica.qo.orq/ARQ <http://www.citvofcriica.qo.orq/ARQ>.

This completed form should be returned to: Kara Breems, Department of Planning & Development (DPD), 121 N. LaSalle Street, Chicago, IL 60602. E-mail: kara.breems@ciryofchicago.org <mailto:kara.breems@ciryofchicago.org> Date: December 7, 2016

DEVELOPMENT INFORMATION

Development Name: Bridgford Foods Development Address: 170 Nortl) Green Zoning Application Number, if applicable. 18739 Ward:27 If you are working with a Planner at the City, what is his/her name? Noah Szafraniec

Type of City InvolvementLZI CitVLandcheck all that applyr~j Financial Assistance[a/j Zoning increase

0 Panned Development (PD) r~j Transit Served Location (TSL) project

REQUIRED ATTACHMENTS: the AHP will not be reviewed until all required docs are received

[✓ JaRO Web Form completed and attached - or submitted online on December 7, 2016 I/ ARO "Affordable Unit Details and Square Footage" worksheet completed and attached (Excel) ✓ If ARO units proposed, Dimensioned Floor Plans with affordable units highlighted are attached (pdf) { [If ARO units proposed are off-site, required attachments are included (see next page) | | If ARO units are CHA/Authorized Agency units, signed acceptance letter is attached (pdf)

DEVELOPER INFORMATION

Developer Name Bridgford Foods Corporation Developer Contact Keith Ross Developer Address 1308 N. Patt Street Email keith@kr6inc.com <mailto:keith@kr6inc.com> Developer Phone^{949∧31}"⁶⁴¹⁸ Attorney Name _{Rjch K,awiter/Katje Dale} Attorney Phone 312-368-7243 / -2153

TIMING

Estimated date marketing will begin January 2020 Estimated date of

building permit* December 2019 Estimated date ARO units will be

complete j_{une} 2021

"note that the in-lieu fee and recorded covenant are required prior to the issuance of any building permits, including the foundation permit

i-i--7 -lb

PROPOSEO[^]yNrr[^]

(to be executed by Developer & ARO Project Manager)

Kara Breems, DPD Date Developer/Project Manager Date

ARO Web Form

Development Information

Address

Submitted Date: 12/07/2016

Address Number From :170 Address Number To: null Street Direction: N

Street :Green Postal Code: 60607

Development Name, if applicable

Bridgford Foods

Information

Ward :27 ARO Zone: Higher Income

Details


Type of city involvement .-Zoning change and planned development Total Number of units in development: 314 Type of development: Rent Is this a Transit Served Location Project: N

Requirements

Required affordable units :31 Required *On-site aff. Units: 8 How do you intend to meet your required obiligation

On-Site:31 Off-Site: 0


On-Site to CHA or Authorized agency: 0 Off-Site to CHA or Authorized agency: 0 Total Units Committed: 31 Remaining In-Lieu Fee




	c		
zy ?S si.« sn⊷o.%			
.2 ^			
			a LU X
>- CQ			
ссоS-<*> II II II II II LL СЗІ			
S- Si cc			
oo a 1X5 =!			
co a. o cc			
CC CJD			
CC O			
£ 3 £ « ∞ 2!			
⁷ ∎- = =5 a co u u 00 oo a. o cc a :co w co			
: CO UJ CO			

rjMflJ PAH fj' lf?}

uj Q-			
uj Q- CD : i- ພ;ເມ			
Ca ∧ 1			
IS-11 ZW3			
ls-9 zva			
iS-S 3 1 : """iS-Z 0 I			
			iS-Z
			1S;€ 1S-J
"IsTs" ⊦₀ co			
is-e 3 JLSHE 3 iS-E 3 "is-e" 3"			
"1S-C" 3" 133H1S C31S1VH N			
i xs e"d			
133M1S N33yS N			
IC!/7 21			
IS'Z 31 is-z j>s al Yirl 3			
Lt_			
J.S-C 3j			
			o co l rt !
O CO			
11 i ^ QC CJ			
QC CJ I- CO CO			





n 5

2



>--_{OL}- _{C3}

5 9°-°CC D_ 0-

0 0 0

 $\int_{-J_m}^{0} \int_{CQ_{f}}^{M} S! o f r = 2 <^{\circ}$

0 ∎ iW'ili:!¹

(iIHH!!,! (i

illNCS^i -IIH' ^{COR} S3

uu dc 2 <~>


o tr or o

^{M a'U .99} i33yiS NE3d9 N

Td mm

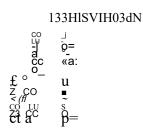
AuraNnoaod.noOti: Mirn.99

D_ZOCC q: O Q. (_} 133cJiS VIH03cIN




■CC CO	
Q_ a a.	
a.	
OC	
CO CO	
	Q_
Ι	
	UJ ^ QC CO I- CO CO
Td.OOTO J	

Td .OO'OEJ



Ma

TkttOS ,-.v



ill ^ 1-

eg?

i- m 5 J?SS;" w^sati ^_j < v. S M'. I-It>. .2/10-.K

fif^

fi£^. soi-; ijhaf IC:.»-' i

m i-ssi._.o-.K 3H-HU.I. AVM-0M1

\t uj £ - m O 2 ^ 5: C tU b i-- Z UJ a

O LO II

Vr^j:':--v[⊥]?Si ∎.5iⁱ':

ONDIWd

3/MHd

V-

j rd .twoi





CC LO CQ >-	
CO UJ	$\bar{\lambda}^{i}$
->	£C
CC Q_	«t
u. co DC	a co Q
ĎС	2

a !

00


CC CD

0 I-

00

-s-UI CD ZD 00 ∞ 0

> 0 ||



a cc o_ .. u-I- o

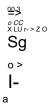
LU < 2 1- LU CO CL

<

< LU *~

co O£f

LUO CC; CLLU orH O2 in ii-





0 LU

0 tX LU 1 01 1 LU O 1 Q- CO 40

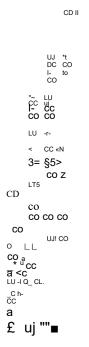
ZC ZO CO

<			
cc 5			
QO			
LU I- CO			
а			
< CL CO			
CL			
CO			
0.8			
• ª 55			
55			
o Q a: lu u_Q LU >			
a: lu u O			
LŪ >			
0			
LU			
LU O Z			
O CJ)			
CJ)			
z <			
2			
0			
со			
0 ^{CO} CC O O A			
cc ⊻o			
сс С			
CC LU >			
0			
0			
0			
со со			
C3			
C3 LUCCQZ< a. CO			
a. co			

CO UJ ^£ O I-CC O

<C LU CC <C CO =3 CO

o u со



о




co 0

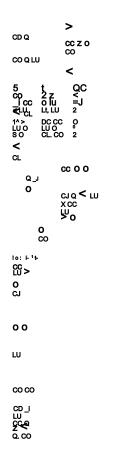


!<2 |T ^{≤0 LU} ^{22 Lt} + ^{9b × 00} uj ^{o cj} ~

LU

¢°₊00





CO Q_

ot-

=3 O CO

 $\begin{array}{c} <_{\mathcal{C}} <_{\mathcal{Z}} \\ \underset{\text{OC < C} \\ \text{co =3 co} \end{array} \\ \end{array}$

c1 co

ο

UU cc cj 1- oo i= oo LU z CC LLJ I- CC co tr, ai₁^ ⊢CZ> < CC CN

0 11

1;1 ii'



CC LU

	со				
со о	0				
000	JL				
50 2 ІЦ 5 ₽. Х LU	 ; colu				
	ŧ l u <				
UL.					
	<				
CLC)				
сс О 1					
	-				
uj h- CO)				
СС	0 II				
cc ca cc	a)				
(CJ)				
со	-				

JIT CO № 2- LU № CC LU • - CC CO LU ^^ <ccs< td=""></ccs<>
Si" r-» co Lt) IS < CO co co co £ b
CO LU CO U]: CC I- CO, O CO
cc a <£ ₩ a_ct. o >- LU ca cc LU
а
UJ
^ 1 LU. ! <
co co
28°j <

J>

0





LU LU co a

< CL


00

< 0_

ce o o o o a < ^{LU} CC U o CC LU > O CJ со со CD LU CC Q Z < CL CO i Z oi O *~ >-CC CC O O: Z Z CNI LT3 CO CO CO CO CD LT> CD «-r-CNJ со I- CO LU " -> fC oc «=c u_ a $^{\circ}$ co CO -5 «* a a a p= <c : • •3 LU CO

 $\begin{array}{c} \mathsf{o} \\ \mathsf{x}_{\mathsf{I}}\mathsf{Z} \\ \mathsf{a}_{\mathsf{L}}\mathsf{cc} \\ \mathsf{CO} ; \end{array}$

CC CO



UJ O LU

co >-co o a z § co co co

cc m o _{uj} cc => o o CD

CD LL) CC Q Z < Q_CO

co >co a z

o cc u_ hc o t-co









IU QC I-I LUt-

^{si°} □] rr Jj





CQ CO

CO LU 03

ZD O CO

O tr

cc cj l- co

co >co

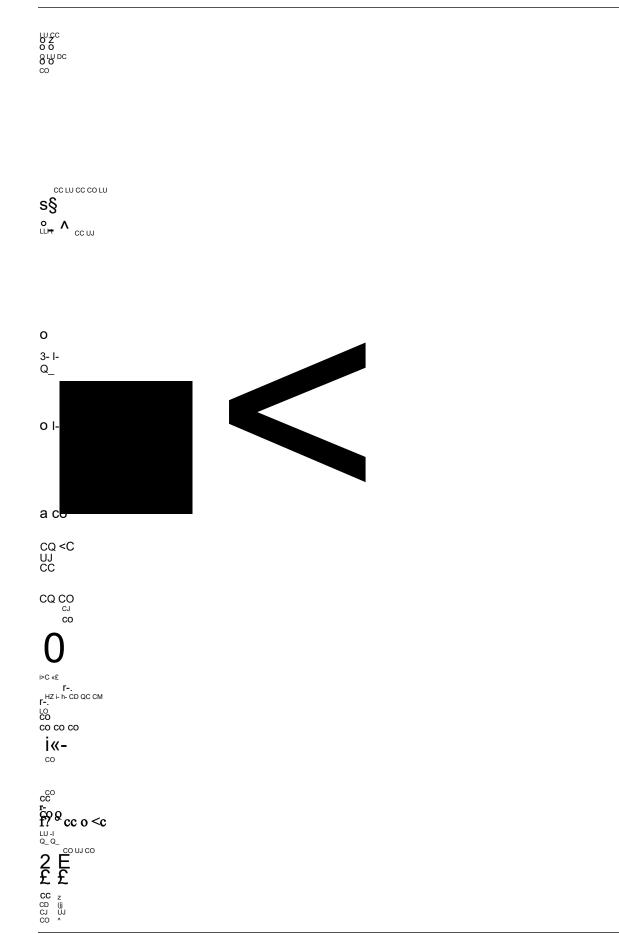
⁺5°cd

> cç z o

c₀ cctr≫oo


CD

cc a z < ^{CL} CO



Otill





Unit--

DEPARTMENT OF PLANNING AND DEVELOPMENT CITY OF CHICAGO

MEMORANDUM

Alderman Daniel S. Solis Chairman, City Council Committee on Zoning

From

David L. Reifman Chicago Plan Commission

Date: January 19, 2017

Re: Proposed Planned Development for the property generally located at 170 North Green Street

On January 19, 2017, the Chicago Plan Commission recommended approval of the proposed planned development submitted by Bridgford Foods Corporation; a copy of which is attached. I would very much appreciate your assistance in having this introduced at the next possible City Council Committee on Zoning.

Also enclosed is a copy of the staff report to the Plan Commission which includes the Department of Planning and Development, Bureau of Zoning and Land Use recommendation and a copy of the resolution. If you have any questions in this regard, please do not hesitate to contact me at 744-9476.

Cc: Steve Valenziano

PD Master File (Original PD, copy of memo)

121 NORTH LASALLE STREET, ROOM 1000, CHICAGO, ILLINOIS 60602