

#### Legislation Details (With Text)

-					
File #:	SO2	2018-7612			
Туре:	Ord	inance	Status:	Passed	
File created:	9/20	)/2018	In control:	City Council	
			Final action:	4/10/2019	
Title:	Zon 198	•	3-F at 303 \	W Division St/1140 N Wells St/202	W Hill St - App No.
Sponsors:	Mise	c. Transmittal			
Indexes:	Мар	o No. 3-F			
Attachments:	1. S	O2018-7612.pdf, 2. O2018-7	'612.pdf		
Date	Ver.	Action By		Action	Result
4/10/2019	1	City Council		Passed as Substitute	Pass
4/9/2019	1	Committee on Zoning, Land and Building Standards	dmarks	Recommended to Pass	
4/9/2019	1	Committee on Zoning, Land and Building Standards	dmarks	Substituted in Committee	
9/20/2018	1	City Council		Referred	

# I<j8)k Final for Publication

#### ORDINANCE

Vj^ft- -g,,, ^ Jg

BE /T ORDAINED B Y THE CITY COUNCIL OF THE CITY OF CHICAGO:

SECTION 1. Title 17 of the Municipal Code of Chicago, the Chicago Zoning Ordinance, is hereby amended by changing all of the Planned Development No. 136 symbols in Subarea A as shown on Map No. 3-F for the property located in the area generally bounded by

West Division Street; a line 285.93 feet east of the CTA right-of-way; a line 95.20 feet south of and parallel to West Division Street extended in a southeasterly direction to a point 95.37 feet south of and parallel to West Division Street; a line 209.92 feet west of and parallel to North Wells Street; West Division Street; West Hill Street; and the CTA right-of-way

to the designation of DX-5, Downtown Mixed-Use District.

SECTION 2. Title 17 of the Municipal Code of Chicago, the Chicago Zoning Ordinance, is hereby amended by changing all of the DX-5 symbols as shown on Map No. 3-F in the area described above in Section 1 of this Ordinance, and by changing all of the Planned Development No. 136 symbols as shown on Map No. 3-F to the designation of Planned Development No. 136, as

amended, subject to the use and bulk regulations set forth in the Plan of Development attached hereto and made a part hereof.

SECTION 3. This ordinance takes effect after its passage and publication.

Address: 303 West Division /. 1140 North Wells / 202 West Hill Street

### **Final for Publication**

#### PLANNED DEVELOPMENT No. 136. as amended

- 1. The area delineated herein as Planned Development Number 136, as amended, (Planned Development) consists of approximately 370,789 square feet of property which is depicted on the attached Planned Development Boundary and Property Line Map (Property). The Planned Development includes two Subareas Subarea A and Subarea B. It is the intent of this ordinance to amend Subarea A only. Subarea A is under the single-designated control of the Applicant, Onni Atrium Apartments Limited Partnership.
- 2. The requirements, obligations and conditions contained within this Planned Development shall be binding upon the Applicant, its successors and assigns and, if different than the Applicant, the legal title holders and any ground lessors. All rights granted hereunder to the Applicant shall inure to the

benefit of the Applicant's successors and assigns and, if different than the Applicant, the legal title holder and any ground lessors. Furthermore, pursuant to the requirements of Section 17-8-0400 of the Chicago Zoning Ordinance, the Property, at the time of application for amendments, modifications or changes (administrative, legislative or otherwise) to this Planned Development are made, shall be under single ownership or designated control. Single designated control is defined in Section 17-8-0400.

3. All applicable official reviews, approvals or permits are required to be obtained by the Applicant or its successors, assignees or grantees. Any dedication or vacation of streets or alleys or grants of easements or any adjustment of the right-of-way shall require a separate submittal to the Department of Transportation on behalf of the Applicant or its successors, assigns or grantees.

Any requests for grants of privilege, or any items encroaching on the public way, shall be in compliance with the Planned Development.

Ingress or egress shall be pursuant to the Planned Development and may be subject to the review and approval of the Departments of Planning and Development and Transportation. Closure of all or any public street or alley during demolition or construction shall be subject to the review and approval of the Department of Transportation.

Pursuant to a negotiated and executed Perimeter Restoration Agreement ("Agreement") by and between the Department of Transportation's Division of Infrastructure Management and . the Applicant, the Applicant shall provide improvements and restoration of all public way adjacent to the property, which may include, but not be limited to, the following as shall be reviewed and determined by the Department of Transportation's Division of Infrastructure Management:

- Full width of streets
- Full width of alleys
- Curb and gutter
- Pavement markings

Applicant:Onni Atrium Apartments Limited PartnershipAddress:303 West Division/1140 North Wells/202 West HillIntroduced:September 20, 2018Plan Commission: December 20, 2018

## **Final for Publication**

- Sidewalks
- ADA crosswalk ramps
- Parkway & landscaping

The Perimeter Restoration Agreement must be executed prior to any Department of Transportation and Planned Development Part II review permitting. The Agreement shall reflect that all work must comply with current Rules and Regulations and must be designed and constructed in accordance with the Department of Transportation's Construction Standards for work in the Public Way and in compliance with the Municipal Code of Chicago Chapter 10-20. Design of the improvements should follow the Department of Transportation's Rules and Regulations for Construction in the Public Way as well as The Street and Site Plan Design Guidelines. Any variation in scope or design of public way improvements and restoration must be approved by the Department of Transportation.

The Applicant acknowledges that the site traffic impact study completed by KLOA, Inc. on behalf of the Applicant identifies the need for certain traffic control improvements in the immediate vicinity. Accordingly, the Applicant agrees, subject to approval of CDOT, to fund the design and installation of left-turn arrows on the east and west approaches of West Division Street at North Wells Street; to fund the installation of countdown pedestrian signals at the intersections of Division Street and Wells Street; and Division Street and Orleans Street; and to fund the modification of pavement markings on Division Street necessary to provide left-turn lanes at Wells Street. This work must be completed prior to the completion of Phase I. Additionally, the Applicant agrees, subject to the approval of CDOT, to fund the design and installation of a new traffic signal at the intersection of North Orleans Street and West Hill Street. This work must be completed prior to the completion of Phase II.

Applicant agrees to update the traffic impact study prior to starting each subsequent phase, and acknowledges that additional traffic control improvements may be identified by CDOT during the subsequent phases. Accordingly, subject to the approval of CDOT, Applicant agrees to fund the design and installation of traffic control improvements as identified by CDOT in the subsequent phases.

4. This Plan of Development consists of Nineteen Statements: a Bulk Regulations Table; an Existing Zoning Map; an Existing Land-Use Map; a Planned Development Boundary and Property Line Map; Site Plan; a Subarea A Map; CTA Easement Area Map; Floor Plans for Phase 3/Subarea A4; Landscape Plan for Phase 3/Subarea A4; a Green Roof Plan for Phase 3/Subarea A4; Building Elevations (North, South, East and West) for Phase 3/Subarea A4, prepared by Hartshorne Plunkard Architecture and dated December 20, 2018; and copies of Minor Change Approvals dated May 27, 2015 and July 20, 2017. Full-sized copies of the Site Plan, Landscape Plan and Building Elevations are on file with the Department of Planning and Development. In any instance where a provision of this Planned Development conflicts . with the Chicago Building Code, the Building Code shall control. This Planned Development conforms to the intent and purpose of the Chicago Zoning Ordinance, and all requirements thereto, and satisfies the established criteria for approval as a Planned Development. In case

Applicant:Onni Atrium Apartments Limited PartnershipAddress:303 West Division/1140 North Wells/202 West HillIntroduced:September 20, 2018Plan Commission: December 20, 2018

### **Final for Publication**

of a conflict between the terms of this Planned Development Ordinance and the Chicago Zoning Ordinance, this Planned Development shall control.

5. The following uses are permitted in the area delineated herein as Subarea A of Planned

Development 136, as amended: Multi-Unit buildings with residential units on and above the ground floor; Townhouses; Day Care; Eating and Drinking Establishments; Office; Personal Service; Retail Sales; Grocery stores; Accessory Parking; Non-accessory parking if located below-grade; Financial Services; Public transit-related uses; Accessory and related uses.

The following uses shall be permitted within Subarea B of Planned Development 136, as amended: residential dwelling units; community centers; daycare facilities; accessory church offices; accessory parking; and other accessory church-related facilities; and accessory uses.

- 6. On-Premise signs and temporary signs, such as construction and marketing signs, shall be permitted within the Planned Development, subject to the review and approval of the Department of Planning and Development. Off-Premise signs are prohibited within the boundary of the Planned Development.
- 7. For purposes of height measurement, the definitions in the Chicago Zoning Ordinance shall apply. The height of any building shall also be subject to height limitations, if any, established by the Federal Aviation Administration.
- 8. The maximum permitted floor area ratio (FAR) for the Property shall be in accordance with the attached Bulk Regulations and Data Table. For the purpose of FAR calculations and measurements, the definitions in the Zoning Ordinance shall apply. The permitted FAR identified in the Bulk Regulations and Data Table has been determined using a net site area of 313,379 square feet for Subarea A and a base FAR of 5.0. The permitted FAR in Subarea B is 4.94 based upon a net site area of 57,410 square feet.

The Applicant acknowledges that the project has received a bonus FAR of 1.35 for Subarea A4, pursuant to Sec. 17-4-1000 of the Zoning Ordinance and based upon a net site area of 60,064 square feet in Subarea A4. In exchange for the bonus FAR, the Applicant is required to make a corresponding payment, pursuant to Sections 17-4-1003-B & C, prior to the issuance of the first building permit for any building in Subarea A4; provided, however, if Subarea A4 is constructed in phases, the bonus payment may be paid on a pro rata basis as the first building permit for each subsequent phase of construction is issued. The bonus payment will be recalculated at the time of payment (including partial payments for phased developments) and may be adjusted based on changes in median land values in accordance with Section 17-4-1003-C .3.

The bonus payment will be split between three separate funds, as follows: 80% to the Neighborhoods Opportunity Fund, 10% to the Citywide Adopt-a-Landmark Fund and 10% to the Local Impact Fund. In lieu of paying the City directly, the Department may: (a) direct developers to deposit a portion of the funds with a sister agency to finance specific local improvement projects; (b) direct developers to deposit a portion of the funds with a landmark

Applicant:Onni Atrium Apartments Limited PartnershipAddress:303 West Division/1140 North Wells/202 West HillIntroduced:September 20, 2018Plan Commission: December 20, 2018

### **Final for Publication**

property owner to finance specific landmark restoration projects; or, (c) approve proposals for inkind improvements to satisfy the Local Impact portion of the payment.

- 9. Upon review and determination, Part II Review, pursuant to Section 17-13-0610, a Part II Review Fee shall be assessed by the Department of Planning and Development. The fee, as determined by staff at the time, is final and binding on the Applicant and must be paid to the Department of Revenue prior to the issuance of any Part II approval.
- 10. The Site and Landscape Plans shall be in substantial conformance with the Landscape Ordinance and any other corresponding regulations and guidelines, including Section 17-13-0800. Final landscape plan review and approval will be by the Department of Planning and Development. Any interim reviews associated with site plan review or Part II reviews, are conditional until final Part II approval.
- 11. The Applicant shall comply with Rules and Regulations for the Maintenance of Stockpiles promulgated by the Commissioners of the Departments of Streets and Sanitation, Fleet and Facility Management and Buildings, under Section 13-32-085, or any other provision of the Municipal Code of Chicago.
- 12. The terms and conditions of development under this Planned Development ordinance may be modified administratively, pursuant to Section 17-13-0611-A, by the Zoning Administrator upon the application for such a modification by the Applicant, its successors and assigns and, if different than the Applicant, the legal title holders and any ground lessors.
- 13. The Applicant acknowledges that it is in the public interest to design, construct and maintain the project in a manner which promotes, enables and maximizes universal access throughout the Property. Plans for all buildings and improvements on the Property shall be reviewed and approved by the Mayor's Office for People with Disabilities to ensure compliance with all applicable laws and regulations related to access for persons with disabilities and to promote the highest standard of accessibility.
- 14. The Applicant acknowledges that it is in the public interest to design, construct, renovate and maintain all buildings in a manner that provides healthier indoor environments, reduces operating costs and conserves energy and natural resources. The Applicant shall obtain the number of points necessary to meet the requirements of the Chicago Sustainable Development Policy, in effect at the time the Part II review process is initiated for each improvement that is subject to the aforementioned Policy and must provide documentation verifying compliance.
- 15. The Applicant acknowledges that it is the policy of the City to maximize opportunities for Minority and Women-owned Business Enterprises ("M/WBEs") and city residents to compete for contracts and jobs on construction projects approved through the planned development process. To assist the city in promoting and tracking such M/WBE and city resident participation, an applicant for planned development approval shall provide information at three points in the city approval process. First, the applicant must submit to

Applicant:Onni Atrium Apartments Limited PartnershipAddress:303 West Division/1140 North Wells/202 West HillIntroduced:September 20, 2018Plan Commission: December 20, 2018

# Final for Publication

DPD, as part of its application for planned development approval, an M/WBE Participation Proposal. The M/WBE Participation Proposal must identify the applicant's goals for participation of certified M/WBE firms in the design, engineering and construction of the project, and of city residents in the construction work. The city encourages goals of 26% MBE and 6% WBE participation (measured against the total construction budget for the project or any phase thereof), and (ii) 50% city resident hiring (measured against the total construction work hours for the project or any phase thereof). The M/WBE Participation Proposal must include a description of the Applicant's proposed outreach plan designed to inform M/WBEs and city residents of job and contracting opportunities. Second, at the time of the Applicant's submission for Part II permit review for the project or any phase thereof, the Applicant must submit to DPD (a) updates (if any) to the Applicant's preliminary outreach plan, (b) a description of the Applicant's outreach efforts and evidence of such outreach, including, without limitation, copies of certified letters to M/WBE contractor associations and the ward office of the alderman in which the project is located and receipts thereof; (c) responses to the Applicant's outreach efforts, and (d) updates (if any) to the applicant's M/WBE and city resident participation goals. Third, prior to issuance of a Certificate of Occupancy for the project or any phase thereof, the Applicant must provide DPD, with the actual level of M/WBE and city resident participation in the project or any phase thereof, and evidence of such participation. In addition to the forgoing, DPD may request such additional information as the department determines may be necessary or useful in evaluating the extent to which M/WBEs and city residents are informed of and utilized in planned development projects. All such information will be provided in a form acceptable to the Zoning Administrator. DPD will report the data it collects regarding projected and actual employment of M/WBEs and city residents in planned development projects twice yearly to the Chicago Plan Commission and annually to the Chicago City Council and the Mayor.

16. The Applicant acknowledges and agrees that the rezoning of the Property from Planned Development No. 136, as amended 1992, to Planned Development No. 136 as amended July 25, 2012, for the construction of the Residential Project triggers the requirements of Section 2-45-110 of the Municipal Code ("The Affordable Housing Ordinance"). Any developer of a "residential housing project" within the meaning of the Affordable Housing Ordinance must (i) develop affordable housing units as part of the residential housing project; (ii) pay a fee in lieu of the development of affordable housing units; or (iii) any combination of (i) and (ii). In accordance with these requirements, the Applicant has agreed to provide 10 percent affordable housing units in the Residential Project for households earning up to 60 percent of the Chicago Primary Metropolitan Statistical Area median income (the "Affordable Units"), or make a cash payment to the Affordable Housing Opportunity Fund in the amount of \$100,000 per unit ("Cash Payment"). At the time of each Part II review for the Residential Project, Applicant shall update and resubmit an Affordable Housing profile Form to the Department of Planning and Development for review and approval. If the Applicant subsequently reduces the number of dwelling units in the Residential Project, the Department of Planning and Development may adjust the requirements of this Statement {i.e., number of Affordable Units and/or amount of Cash Payment) accordingly

without amending this Planned Development. The terms of the Affordable Housing Agreement and any amendments thereto are incorporated herein by this reference. The Applicant acknowledges

Applicant:Onni Atrium Apartments Limited PartnershipAddress:303 West Division/1140 North Wells/202 West HillIntroduced:September 20, 2018Plan Commission:December 20, 2018

# Final for Publication

and agrees that the Affordable Housing Agreement will be recorded against the Property and will constitute a lien against each Affordable Unit. The City shall execute partial releases of the Affordable Housing Agreement prior to or at the time of the sale of each Affordable Unit to an income-eligible buyer at an affordable price, subject to the simultaneous execution and recording of a mortgage, restrictive covenant or similar instrument against such Affordable Unit. Notwithstanding anything to the contrary contained in Section 17-4-1003-E, the Commissioner of the Department of Planning and Development may enforce remedies for breach of the Affordable Housing Agreement, and enter into settlement agreements with respect to any such breach, subject to the approval of the Corporation Counsel, without amending the planned development ordinance.

The Applicant acknowledges and agrees that this Planned Development is subject to that certain Affordable Housing Covenant and Agreement dated February 27, 2017, and recorded in the Office of the Cook County Recorder of Deeds as Document No. 1705822156; and by that certain Memorandum of Agreement Regarding Phase 2, dated October 23, 2017, and recorded in the Office of the Cook County Recorder of Deeds as Document No. 1729744033.

- 17. The development of Subarea B is located adjacent to a Chicago Landmark Building (the Sexton School). Accordingly the owner of Subarea B shall provide a landscaped pedestrian walkway within the buffer zone between the landmark building and the apartment building as a means of increasing visual access to the west and north facades of the landmark building. The apartment building shall be set back from the southern boundary of Subarea B as depicted on the Subarea B Site Plan. The owner of Subarea B shall install and maintain an illuminated, paved pedestrian walkway no less than six (6) feet in width within this setback area. The pedestrian walkway shall not be closed off by any gate or other obstruction unless the owner of Subarea B determines that public safety requires otherwise; any such decision to restrict access for public safety reasons shall be subject to approval by the commander of the local district of the Chicago Police Department, with notice of any such decision provided to the Department of Planning and Development.
- 18. The Applicant acknowledges that the City of Chicago and the Chicago Transit Authority ("CTA") are studying the possibility of a future CTA station near the intersection of West

Division Street and North Orleans Street in accordance with the "Central Area Action Plan" adopted by the Chicago Plan Commission on August 20, 2009. The Applicant recognizes the value that convenient access to public transportation would offer the residents of this Planned Development and agrees to grant the CTA a permanent easement (the "Station Easement") in, on, over and under the area labeled "Future Transit Station" as generally depicted on the Site Plan and on the CTA Easement Areas exhibit (the "CTA Exhibit") for the purpose of constructing, operating and maintaining a rail station and related public transportation facilities. The Applicant must record the Station Easement prior to the issuance of any Part II approval for the Project. The transit station has not been fully designed as of the date of this Planned Development. Accordingly, prior to the issuance of Part II approval for the transit station, the CTA shall submit a site plan ("Transit Station Site Plan") to the Commissioner of the Department of Planning and Development (the "Commissioner") for approval. Review and approval of the Transit Station Site Plan by the Commissioner is intended to assure that

Applicant:Onni Atrium Apartments Limited PartnershipAddress:303 West Division/1140 North Wells/202 West HillIntroduced:September 20, 2018Plan Commission: December 20, 2018

# FinalforPublication

specific development proposals substantially conform to this Planned Development and to assist the City in monitoring on-going development. The CTA shall share copies of the Transit Station Site Plan with the Applicant for informational purposes only. The Department shall convene meetings between the CTA and the Applicant, if necessary and at the Department's own discretion, to discuss the station plans prior to final site plan approval of the station. Following approval of the Transit Station Site Plan by the Commissioner, the plan and such supporting data and materials as the Commissioner had requested shall be kept on permanent file with the Commissioner and shall be deemed to be an integral part of this Planned Development. The approved Transit Station Site Plan may be changed or modified pursuant to the provisions of Statement 12 hereof. In the event of any inconsistency between the approved Transit Station Site Plan and the terms of this Planned Development in effect at the time of approval of such plan or of the modifications or changes thereto, the terms of this Planned Development shall govern. Applicant shall bear no costs associated with the proposed transit station.

The Applicant acknowledges and agrees that this Planned Development is subject to that certain Grant of Easements and Release of Easement dated November 8, 2013, and recorded in the Office of the Cook County Recorder of Deeds as Document No. 1401444043, by and between the Applicant and the Chicago Transit Authority ("CTA"), a municipal corporation. The grant of easement is a. permanent, non-exclusive easement (the "Maintenance Easement") in, on, over, under, through and across the western portion of the Property to the extent necessary to create a buffer (clear zone) of at least 14 feet along, and parallel to, the eastern edge of the CTA elevated track structures for access to, and maintenance, repair, renovation and replacement of any CTA transit facilities now or hereafter located within the CTA's Brown Line right-of-way, and for

safety reasons.

19. This Planned Development shall be governed by Section 17-13-0612. Should this Planned Development ordinance lapse, the Commissioner of the Department of Planning and Development shall initiate a Zoning Map Amendment to rezone the property to Planned Development No. 136, as amended July 25, 2012, and as modified administratively thereafter.

Applicant:Onni Atrium Apartments Limited PartnershipAddress:303 West Division/1140 North Wells/202 West HillIntroduced:September 20, 2018Plan Commission: December 20, 2018

# **Final for Publication**

#### PLANNED DEVELPOMENT NO. 136, as amended BULK REGULATIONS AND DATA TABLE

Total Gross Site Area: Subarea A: Subarea B:

Area of Public Right-of-Way (Total):

**Total Net Site Area:** 

Subarea A (Total): Subarea AI: Subarea A2: Subarea A3: Subarea A4: Subarea A5:

Subarea B:

#### Maximum Floor Area Ratio: Subarea A: Subarea A4: Subarea B:

453,189 Square Feet 375,455 Square Feet 77,734 Square Feet 370,789 313,379 48,277 31,494 51,762 60,064 121,782

82,400 Square Feet

Square Feet Square Feet Square Feet Square Feet Square Feet Square Feet

57,410 Square Feet 5.0 5.0 (overall) FAR Bonus of 1.35\*\* 4.94

### Total Maximum Number of Dwelling Units: Subarea A (Total): Subarea Al: Subarea A2: Subarea A3: Subarea A4: Subarea A5:

428 456 211

Subarea B:

### Minimum Number of Off-Street Parking Spaces: Subarea A (Total): Subarea Al: Subarea A2: Subarea A3: Subarea A4: Subarea A5:

1,122 1,007 400 N/A 413 194 0

1,844 1,500 405 0

Applicant:	Onni Atrium Apartments Limited Partnership
Address:	303 West Division /1140 North Wells/202 West Hill
Introduced:	September 20, 2018
Plan Commission	: TBD

# **Finai for Publication**

Subarea B:

115

Minimum Number of Loading Berths:	6
Subarea Al:	1
Subarea A2:	N/A
Subarea A3:	1
Subarea A4:	2
Subarea A5:	0
Subarea B:	2
Maximum Building Height:	
Subarea Al:	341'-8"
Subarea A2:	N/A
Subarea A3:	430' - 0''
Subarea A4:	447 - 2''
Subarea A5:	As built
Subarea B:	As built

<b>Bicycle Storage Spaces:</b>	
Subarea Al:	88
Subarea A2:	N/A
Subarea A3:	62
Subarea A4:	185
Subarea A5:	0
Subarea B:	As built
Minimum Setbacks:	Per Site Plan

#### Notes:

\*Residential Units, parking spaces and FAR may be allocated among the five subareas in Subarea A through the Minor Change process in accord with Section 17-13-0611 of the Chicago Zoning Ordinance.

\*\* The FAR Bonus in Subarea A-4 is based upon a Net Site Area of 60,064 Square Feet. The total floor area bonus is 81,086 square feet.

Applicant:	Onni Atrium Apartments Limited Partnership
Address:	303 West Division /l 140 North Wells/202 Ŵest Hill
Introduced:	. September 20, 2018 Plan Commission: TBD

### **Final for Publication**

CL <

# **Final for Publication**

со
0.14

or

### < Q\_

со

#### or <

<


on

### < 0 o<sup>\_</sup>o\_< CL <

### LU CO

Q <

# **Final for Publication**



*Td 1VQSI* g'Td .ZZ'89 i ^? <sup>s</sup> |g Td^8 E6E\_

 $\sim i$ 

CO LO

5 129.95" P.L.

co or LU or by Br Q\_ >-or <

O m *d* <sub>CL</sub>

со

**О** СМ

CO CO I LU

ЕР СМ

UJ Z


l-CO

#### QCL Or Q\_ QLU

со

or < o\_ <

0



#### 133H1S STI3M N

Т

со

co «4				
cc <c< th=""><th></th><th></th><th></th><th></th></c<>				
CO CO CO I- I-« CM_ CO				
cc ≤t				
CO CO CO				
cn co				
сс <b>&lt;с</b>				
CO CO co CM CD ŀ				
			со	
CC  - CO				
0 co > a				
LO				
CC <t< td=""><td></td><td></td><td></td><td></td></t<>				
сосо				
со см со "З- •а:				
CC				
00 CO				
CO •a- CD CD CD CD				
	I			

69 LU			
Or < a.QLU			
СМОСМ			
сосо			
0			
со			
<b>0</b> co > or < o_ <			
or < 0_ <			
or			
< 0			
< 0 0 0 <			
< 0 0 0 - - - - - - - - - - - - - - - - -			
88 88			
88 o LU o or o_ co co LU			
es B LU o or o_			

## **Final for Publication**

### **Final for Publication**

co \* < ∟∪ or

CO Or QLU COI-■Z. LU Or < <

or Lu < |-O or SS as OS d abda \*5 \*\* d or or or or or f as OS d abda \*5 \*\* d or or or s s as OS d as OS d abda as OS d abda as OS d as OS d abda as OS d abda as OS as OS d abda as OS as OS

# **Final for Publication**

### Overall Landscape Plan Old Town Park - Phase 3 ONNI Group



NORTH

SCALE: 1" = 100'

150"

ISSUE DATE 12/12/2018 A\*t\*Wncj» art preliminary and Hibjaci ro filancja. Omta Mdicot\* Dasign Coop

# **Final for Publication**

WEST HILL

### Landscape Plan Old Town Park - Phase 3 ONNI Group

#### **kwLJ** NORTH

SCALE: 1" = 60'

ISSUE DATE 12/12/2018 All drawing\* ard prellmlnarY ond sufcjuel to chime\* O201B Hilthcoi\*Oailgn Group

### s-inai Tor puoncation

Code Botanical Name

90'

#### Shade Trees

GDI4.0 |Gymnocladusdioicus(male)

#### **Ornamental Trees**

APH.06	Acer palmatum 'Hefner's Red Select'	Hefner's Red Select Japanses Maple	6'HT	Multi-stem
AMA.08	Amelanchierx grandiflora 'Autumn Brilliance'	Autumn Brilliance Serviceberry	8'HT	Multi-stem
BNH.08	Betula nigra 'Cully'	Heritage Birch	8'HT	Multi-stem
HVM.06	Hamamelis virginiana 'Harvest Moon'	Harvest Moon Common Witch Hazel	6'HT	Multi-stem
	green Trees			
PAB.08	Picea abies	Norway Spruce	8'HT	
PIG.08	Picea glauca	White Spruce	8'HT	
<b>-</b>	na an Ohmuh a			
Everg BWN24	reen Shrubs Buxus Wilson'	Northern Charm Boxwood	24" HT	Plant 3'-0" O.C.
			24 III 36" HT	
PMU36	Pinus mugo	Mugo Pine		Plant 8'-0" O.C.
TMR24	Taxus x media Tauntonii'	Taunton Intermediate Yew	24" HT	Plant 3'-0" O.C.
TOW36	Thuja occidentalis Woodwardii'	Woodward Arborvitae	36" HT	Plant 8'-0" O.C.
Shrub	e			
CSA36	Cornus sericea 'Alleman's Compact'	Alleman's Compact Red-Osier Dogwood	d 36" HT	Plant 4'-0" O.C.
CSK36	Cornus sericea 'Kelseyi'	Kelsey's Dwarf Red-Osier Dogwood	36" HT	Plant 4'-0" O.C.
HPL36	Hydrangea paniculata 'Jane'	Little Lime Hydrangea	36" HT	Plant 4'-0" O.C.
HYL36	Hydrangea paniculata 'Limelight'	Limelight Hydrangea	36" HT	Plant 5-0" O.C.
Peren	nials			
ATS6	Allium tanguticum 'Summer Beauty'	Summer Beauty Ornamental Chive	1 GAL	Plant 12" O.C.
CAK6	Calamagrostis x acutiflora 'Karl Foerster'	Karl Foerster Feather Reed Grass	1 GAL	Plant 18" O.C.
CBR6	Carex brevior	Plains Oval Sedge	1 GAL	Plant 12" O.C.
CFL6	Carex flacca	Blue Green Sedge	1 GAL	Plant 12" O.C.
CPE6	Carex pensylvanica	Pennsylvania Sedge	1 GAL	Plant 12" O.C.

Narcissus triandrus 'Quail'

GSU6	Geranium sanguineum 'Album'	White Bloody Cranesbill Geranium	1 GAL	Plant 12" O.C.
HBS6	Hosta 'Brother Stefan'	Brother Stefan Hosta	1 GAL	Plant 18" O.C.
HRS6	Hosta 'Royal Standard'	Royal Standard Plaintain Lily	1 GAL	Per plan
HMA6	Hakonechloa macra 'Aureola'	Aureola Japanese Forest Grass	1 GAL	Plant 12" O.C.
HPD6	Heuchera 'Plum Pudding'	Plum Pudding Coralbells	1 GAL	Plant 12" O.C.
NFP6	Nepeta x faassenii 'Blue Wonder'	Blue Wonder Catmint	1 GAL	Plant 12" O.C.
P0A6	Polystichum acrostichoides	Christmas Fern	1 GAL	Per plan
SES6	Sesleria autumnalis	Autumn Moor Grass	1 GAL	Plant 12" O.C.
SHE6	Sporobolus heterolepis	Prairie Dropseed	1 GAL	Plant 18" O.C.
SOH6	Stachys officinalis 'Hummelo'	Alpine Betony	1 GAL	Plant 12" O.C.
Bulbs				
ALMO	Allium moly	Lily Leek	BULB	Per plan
CMQO	Camassia quamash	Small Camas	BULB	Per plan
NLBO	Narcissus 'Lemon Beauty'	Lemon Beauty Daffodil	BULB	Per plan

Quail Daffodil

BULB

Per plan

### Plant List Old Town Park - Phase 3 ONNI Group

ISSUE DATE 12/12/2018 Al drawing\* m preliminary and sjbtoct ro change 03018 Hin\*cock Dnign Group

NTQO

### **Final for Publication**

Deciduous tree with a strong central leader. Do not prune, stake, or wrap unless directed to do so. If pruning is required, do not cut leader on evergreen or pyramidal trees and only prune branches to encourage central leader growth

Remove any broken branches, tree tags, and ribbons upon approval of plant

Avoid placing soil on top of the root ball, maintain exposure of root flare. If root flare is not exposed, carefully remove excess soil. Set root ball so that base of root flare is 3" to 6" higher than adjacent finish grade (root flare is typically 6" below bud graft union on grafted trees)

Cut and remove all cords, twine, rope, wire, burlap, and plastic wrap from around top half of root ball and trunk. If root ball is enclosed in a wire basket remove top half of wire basket and fold remaining points down into planting hole

Mulch, 3" depth, typ. Taper mulch to 1" depth at tree trunk.

Prepare a 3" minimum height saucer around pit for watering Finish grade

Set root ball on undisturbed or compacted subgrade. If hole is too deep, add and compact additional fill before setting tree.

Flare and roughen planting hole edges and sides. Hole size to be twice as wide as root ball diameter. Root flare must be visible at grade.

### Shade Tree Old Town Park - Phase 3 ONNI Group

ISSUE DATE 12/12/2018 Al diavringi ar\* preGrrInary antt subjaa to chano\* ©201! rtlcheot\* D»njn Grot

### **Final for Publication**

Do not cut leader on evergreen trees.

Remove any broken branches, tree tags, and ribbons (upon acceptance of plant).

Avoid placing soil on top of the root ball, maintain exposure of root flare. If root flare is not exposed, carefully remove excess soil. Set root ball so that base of root flare is 3"-6" higher than adjacent finish grade.

Mulch 3" deep, tapering to 1" at trunk. Prepare a 3" minimum saucer around pit. Remove and properly dipose of soils off site.

Flare planting hole edge. Hole size to be twice as wide as root ball. Backfill pit with 1/3 amended topsoil and 2/3 excavated material. Root flare must be visible at grade.

Finish Grade

Cut and remove all cords around root ball and trunk. Remove top half of wire basket, and fold remaining points down. Remove top half of burlap.

Set root ball on undisturbed or appropriately compacted subgrade. If hole is too deep, add and compact additional fill before setting tree.

### Evergreen Tree Old Town Park - Phase 3 ONNI Group

ISSUE DATE 12/12/2018 Al drawing\* art pr\*(mln«ry and subnet to dhanga. ©301 a miction\* Oasign Group

### **Final for Publication**

Ornamental multi-stem deciduous tree with a minimum or four to five stems. Do not prune, stake, or wrap unless directed to do so. If pruning is required, do not cut leader on evergreen or pyramidal trees and only prune branches to encourage central leader growth

Remove any broken branches, tree tags, and ribbons upon approval of plant

Avoid placing soil on top of the root ball, maintain exposure of root flare. If root flare is not exposed, carefully remove excess soil. Set root ball so that base of root flare is 3" to 6" higher than adjacent finish grade (root flare is typically 6" below bud graft union on grafted trees)

Cut and remove all cords, twine, rope, wire, burlap, and plastic wrap from around top half of root ball and trunk. If root ball is enclosed in a wire basket remove top half of wire basket and fold remaining points down into planting hole

Mulch, 3" depth, typ. Taper mulch to 1" depth at tree trunk.

Prepare a 3" minimum height saucer around pit for watering Finish grade

Set root ball on compacted soil. If hole is too deep, add and compact additional fill before setting tree

Flare and roughen planting hole edges and sides. Hole size to be twice as wide as root ball diameter. Root flare must be visible at grade.

### Ornamental Tree Old Town Park - Phase 3 ONNI Group

ISSUE DATE 12/12/2018 Al drawl no i ara prailmlnafy and aiibject to changa. 02018 HhcheoekGaalgn Group

# **Final for Publication**

•Street tree, See Shade Tree Planting

•R.O.W. or building facade

- •Curb and gutter
- •Curb and gutter

•Black lava rock - fill to bottom of tree grate, See specifications

y,L5.oo;

-GFI outlet

Tree Grate - 5'x5' 9 ^ Tree Grate Connection 05.00

•Filter fabric

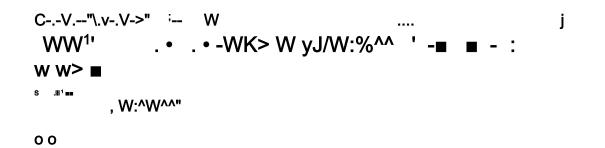
- •Concrete sidewalk, See Civil Drawings
- Topsoil continuous in tree grates, See Specifications
- Undisturbed soil

**-X-**Varies

NOTE: Install electrical receptacle at each tree location, See Electrical Plans. Do not trench conduit or box through rootball.

### ts Shade Tree in Tree Grate Old Town Park - Phase 3 ONNI Group

# **Final for Publication**



CO CD CD

ij ™ s a a Si u\_ \_... co o cn o

OZDQOCH

## **Final for Publication**

Т

LU CO <

# **Final for Publication**

# **Final for Publication**

<0\_i0\_ Q\_<

со

or < <

**or** i- <

**Final for Publication** 

□ -

uj o S	So
u_onuj oujm	Q-

### 1

### zr

UJu%: u\_trluoujm COI-Z. LU

#### i» m ••

6TH FLOOR PLAN ∎ PHASE II cr-i x

111

tn O**r** 

ω

or

LU

< 0\_j Q\_D\_<

UM APAF TME NTS LIMIT ED PART	RES S: 303 WES T RDIVI SION ST. / 1140 NOR TH SWEL	INTR ODU CED: 09/20 /18 ! PLAN COM MISS

#### T/MECH. PENTHOUSE

<u>'EL: +445' - 2" IT/41ST FLOOR SLAB</u> EL: +423'. -'2" T/40TH FLOOR SLAB (PHI EL: +406' -10"

MECHANICAL SCREEN WALL-

ALUMINUM & GLASS WINDOW WALL-

GLASS RAILING

METAL SLAB EDGE COVER -

METAL PANEL-

■I II I Mill':

METAL PANEL-

GLASS WINDOW WALL-

<u>6TH FLOOR PARAPET</u> EL: +66' -10"
mum, TNTT <i>ijmi4i i v\</i> mfflE
•.I.IJHIH ir-JUIkLhIII dIIIIIII.I iI.IIHIIIJMI.IIiIU,/III i: STOREFRONT RESIDENTIAL OFFICE PARKING BRICK METAL SYSTEM ENTRY ENTRY LOUVERS
APPLICANT: ONNI ATRIUM APARTMENT <sup>S</sup> SOUTH ELEVATION PHASE
ADDRESS: 303 W. DIVISION ST. /1140 N. WELLS ST. / 202 W. HILL ST.
INTRODUCED: PLAN COMMISSION: 09/20/18 50'-0"
<u>T/MECH. PENTHOUSE</u> EL: +423' - 2' <u>T/40TH FLOOR SLAB IPH)</u> EL: +406' -10"
<u>'EL+445'-2" hT/41ST FLOOR SLAB</u> METAL LOUVERS BRICK LOADING ENTRY STOREFRONT BRICK SYSTEM
APPLICANT: ONNI ATRIUM APARTMENT <sup>®</sup> WEST ELEVATION PHASE III LIMITED PARTNERSHIP ADDRESS: 303 W. DIVISION ST. /1140 N. WELLS ST. / 202 W. HILL ST. INTRODUCED: PLAN COMMISSION:
09/20/18 50-0" MECHANICAL SCREEN WALL
ALUMINUM & GLASS WINDOW WALL
GLASS RAILING METAL SLAB EDGE COVER
- maa juj ruunaanan

■ mas iuj ruuncanon

BRICK GLASS WINDOW BRICK METAL METAL SYSTEM PANEL LOUVERS

# APPLICANT: ONNI ATRIUM APARTMENT<sup>S</sup>NORTH ELEVATION PHASE

ADDRESS: 303 W. DIVISION ST. /1140 N. WELLS ST. / 202 W. HILL ST. INTRODUCED: PLAN COMMISSION: 09/20/18 50'-0"

# **Final for Publication**

APPLICANT: ONNI ATRIUM APARTMENTS**EAST ELEVATION PHASE III** LIMITED PARTNERSHIP ADDRESS: 303 W. DIVISION ST. /1140 N. WELLS ST. / 202 W. HILL ST. INTRODUCED: PLAN COMMISSION: 09/20/18 50'-0"

UJ LU O LL Z d I-O UJ CO g CT: !- UJ O Z O X

CC Z

II GO

<

>-Cr: !- Z UJ LU O
0
>-< GO
Q LU
cr Z UJ

C

со

СО

 $\begin{array}{ccc} CO & O \\ CM \\ CD & O \\ Q & LU & O \\ \end{array} = 3 & Q & O & CC \end{array}$ 

 $\begin{array}{c} \mathbf{\tilde{z}} \\ \mathbf{UJ} \\ \mathbf{\tilde{l}} - \mathbf{LU} \\ \mathbf{Or} \\ \mathbf{0} \\ \mathbf{r} \\ \mathbf{0} \\ \mathbf{0} \\ \mathbf{U} \\ \mathbf{CO} \\ \mathbf{Or} \\ \mathbf{r} \\ \mathbf{UJ} \end{array}$ 

 $\bigcirc$ 

>-

or

UJ

LU or @ >-< CD CL >- r O O O O CL >-
cc < cL <sup>CO</sup> Z co Z
co co rn cc δδ < Cr < Cr < o - co rn d
cc
< O CL <sup>I</sup> CL <

> LU

0, CL>->-CC CD -i CC < < h--J LU ^ CC



# **Final for Publication**

® z g Holuco g a: -LU		
©		
>: uj		
01		
Q>LU>		
<9		

|| 31-

СО

0

<b>čn</b> _i<			
Q LU O Cr			
LU			

C

со

LU

cr:

< 0 cl<sup>'</sup>cl <

со

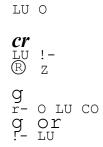
CO Z O CO > a ⊢ CO LU	
O CN CNJ	
co co <b>O O</b>	

z < \_ \_ CL

CO C3 CSJ CD O

o <sup>ZD</sup> a o cm

### nnai Tor Publication



○ X <| ℃

LU O Or LU H @ >-<\_i < g a. & O LU (3 Cr

LU

5

o or

< =

D\_ Q\_

CD CC

LU

СО СD ^- LU I СО СМ О СМ СО СО		
00 CO CO CC < CL CM CM 0 CO CC 0 CO CO 20 CO 20 20 21 21 21 21 21 21 21 21 21 21		
° ° ∠ < CO CC < < CO		
CC 2 CO CO CO CM CO CO CM CO CO CN O CLU O CC O CC Q QO		
CL CL <		