

Office of the City Clerk

City Hall 121 N. LaSalle St. Room 107 Chicago, IL 60602 www.chicityclerk.com

Legislation Details (With Text)

File #: SO2022-2059

Type: Ordinance Status: Passed

File created: 7/20/2022 In control: City Council

Final action: 10/26/2022

Title: Zoning Reclassification Map No. 2-G at 301-323 S Green St and 815-823 W Jackson Blvd - App No.

21086

Sponsors: Misc. Transmittal

Indexes: Map No. 2-G

Attachments: 1. O2022-2059.pdf, 2. SO2022-2059.pdf

Date	Ver.	Action By	Action	Result
10/26/2022	1	City Council	Passed as Substitute	Pass
10/25/2022	1	Committee on Zoning, Landmarks and Building Standards	Recommended to Pass	
7/20/2022	1	City Council	Referred	

FINAL FOR PUBLICATION

ORDINANCE

BIZ IT ORDAINED BY THE CITY COUNCIL OF THE CITY OF CHICAGO:

SECTION 1: That Title 17 of the Municipal Code of Chicago, the Chicago Zoning Ordinance, be amended by changing all DS-3, Downtown Service District symbols and designations as shown on Map No. 2-G in the area bounded by

West Jackson Blvd.; a line 1 15.69 feet east of and parallel to South Green Street; a line 60.49 feet south of and parallel to West Jackson Blvd.; a line 126.19 feet east of and parallel to South Green Street; a line 252.41 feet south of and parallel to West Jackson Blvd.; and South Green Street,

to the designation of DX-7, Downtown Mixed Use District and a corresponding use district is hereby established in the area above described.

SECTION 2: That Title 17 of the Municipal Code of Chicago, the Chicago Zoning Ordinance, be amended by changing all DX-7, Downtown Mixed Use District symbols and designations as shown on Map No. 2-G in the area bounded by

West Jackson Blvd.; a line 115.69 feet east of and parallel to South Green Street; a line 60.49 feet south of and parallel to West Jackson Blvd.; a line 126.19 feet east of and parallel to South Green Street; a line 252.41 feet south of and parallel to West Jackson Blvd.; and South Green Street,

to the designation of a Residential Planned Development, which is hereby established in the area above described, subject to such use and bulk regulations as are set forth in the Plan of Development herewith attached and made a part thereof and to no others.

SECTION 3: This Ordinance shall be in force and effect from and after its passage and due publication.

Address: 301-323 S. Green St. & SI5-823 W. Jackson Blvd.

FINAL FOR PUBLICATION

PLANNED DEVELOPMENT STATEMENTS

- 1. The area delineated herein as Planned Development Number , (Planned Development) consists of approximately 31,205 square feet of property which is depicted on the attached Planned Development Boundary and Property Line Map (Property) and is owned or controlled by the Applicant, 301 S. Green LLC.
- 2. The requirements, obligations and conditions contained within this Planned Development shall be binding upon the Applicant, its successors and assigns and, if different than the Applicant, the legal title holders and any ground lessors. All rights granted hereunder to the Applicant shall inure to the benefit of the Applicant's successors and assigns and, if different than the Applicant, the legal title holder and any ground lessors. Furthermore, pursuant to the requirements of Section 17-8-0400 ofthe Chicago Zoning Ordinance, the Property, at the time of application for amendments, modifications or changes (administrative, legislative or otherwise) to this Planned Development are made, shall he under single ownership or designated control. Single designated control is defined in Section 17-8-0400.
- 3. All applicable official reviews, approvals or permits are required to be obtained by the Applicant or its successors, assignees or grantees. Any dedication or vacation of streets or alleys or grants of easements or any adjustment of the right-of-way shall require a separate submittal to the Department of Transportation on behalf of the Applicant or its successors, assigns or grantees.

Any requests for grants of privilege, or any items encroaching on the public way, shall be in compliance with the Planned Development.

Ingress or egress shall be pursuant to the Planned Development and may be subject to the review and approval of the Departments of Planning and Development and Transportation. Closure of all or any public street or alley during demolition or construction shall be subject to the review and approval of the Department of Transportation.

Pursuant to a negotiated and executed Perimeter Restoration Agreement ("Agreement") by and between the Department of Transportation's Division of Infrastructure Management and the Applicant, the Applicant shall provide improvements and restoration of all public way adjacent to the property, which may include, but not be limited to, the following as shall be reviewed and determined by the Department of Transportation's Division of Infrastructure Management:

- Full width of streets
- Full width of alleys
- Curb and gutter
- Pavement markings
- Sidewalks
- ADA crosswalk ramps
- Parkway & landscaping

6f.s:;i:'j(,.i

FINAL FOR PUBLICATION

The Perimeter Restoration Agreement must be executed prior to any Department of Transportation and Planned Development Part 11 review permitting. The Agreement shall reflect that all work must comply with cunent Rules and Regulations and must be designed and constructed in accordance with the Department of Transportation's Construction Standards for work in the Public Way and in compliance with the Municipal Code of Chicago Chapter 10-20. Design of said improvements should follow the Department of Transportation's Rules and Regulations for Construction in the Public Way as well as The Street and Site Plan Design Guidelines. Any variation in scope or design of public way improvements and restoration must be approved by the Department of Transportation.

1

- 4. This Plan of Development consists of 17 Statements: a Bulk Regulations Table; an Existing Zoning Map; an Existing Land-Use Map; a Planned Development Boundary and Property Line Map; Site Plan; Floor Plans (typical, if applicable); Landscape Plan; a Green Roof Plan; and, Building Elevations (North, South, East and West) prepared by Gocttsch Partners and dated October, 20, 2022, submitted herein. Full-sized copies ofthe Site Plan, Landscape Plan and Building Elevations are on tile with the Department of Planning and Development. In any instance where a provision of this Planned Development conflicts with the Chicago Building Code, the Building Code shall control. This Planned Development conforms to the intent and purpose of the Chicago Zoning Ordinance, and all requirements thereto, and satisfies the established criteria for approval as a Planned Development. In case of a conflict between the terms of this Planned Development Ordinance and the Chicago Zoning Ordinance, this Planned Development shall control.
- 5. The following uses are permitted in the area delineated herein as a Planned Development: dwelling units located above the ground floor; eating and drinking establishment (all); food and beverage retail sales; office; general retail sales; accessory parking and loading; co-located wireless communications facilities; and related and ancillary uses.
- 6. On-Premise signs and temporary signs, such as construction and marketing signs, shall be permitted within the Planned Development, subject to the review and approval of the Department of Planning and Development. Off-Premise signs are prohibited within the boundary of the Planned Development.
- 7. For purposes of height measurement, the definitions in the Chicago Zoning Ordinance shall apply. The height of any building shall also be subject to height limitations, if any, established by the Federal Aviation Administration.
- 8. The maximum permitted floor area ratio (FAR) for the Property shall be in accordance with the attached Bulk Regulations and Data Table. For the purpose of FAR calculations and measurements, the definitions in the Zoning Ordinance shall apply. The permitted FAR identified in the Bulk Regulations and Data Table has been determined using a net site area of 31,205 square feet and a base FAR of 7.00 and a Neighborhoods Opportunity Fund FAR

bonus of 4.5.

(>r.N3! :: 1.)6.

FINAL FOR PUBLICATION

The Applicant acknowledges that the project has received a bonus FAR of" 4.5, pursuant to Sec. 17-4-1000 of the Zoning Ordinance. With this bonus FAR, the total FAR tor the Planned Development is 11.5. In exchange for the bonus FAR, the Applicant is requited to make a corresponding payment, pursuant to Sections 17-4-1003-B & C, prior to the issuance ofthe first building permit for any building in the Planned Development; provided, however, if the Planned Development is constructed in phases, the bonus payment may be paid on a pro rata basis as the first building permit for each subsequent new building or phase of construction is issued. The bonus payment will be recalculated at the time of payment (including partial payments for phased developments) and may be adjusted based on changes in median land values in accordance with Section 17-4-1003-C.3

The bonus payment will be split between three separate funds, as follows: 80% to the Neighborhoods Opportunity Fund, 10% to the Citywide Adopl-a-Landmark Fund and]()%> to the Local Impact Fund. In lieu of paying the City directly, the Department may: (a) direct developers to deposit a portion of the funds with a sister agency lo finance specific local improvement projects; (b) direct developers to deposit a portion of the funds with a landmark property owner to finance specific landmark restoration projects; or, (c) approve proposals for in-kind improvements to satisfy the Local Impact portion of the payment.

- 9. Upon review and determination, Part II Review, pursuant to Section 17-13-0610, a Part II Review Fee shall be assessed by the Department of Planning and Development. The fee, as determined by staff at the time, is final and binding on the Applicant and must be paid to the Department of Revenue prior to the issuance of any Part II approval.
- 10. The Site and Landscape Plans shall be in substantial conformance with the Landscape Ordinance and any other corresponding regulations and guidelines, including Section 17-13-0800. Final landscape plan review and approval will be by the Department of Planning and Development. Any interim reviews associated with site plan review or Part II reviews, are conditional until final Part II approval.
- 11. The Applicant shall comply with Rules and Regulations for the Maintenance of Stockpiles promulgated by the Commissioners of the Departments of Streets and Sanitation, Fleet and Facility Management and Buildings, under Section 13-32-085, or any other provision of the Municipal Code of Chicago.
- 12. The terms and conditions of development under this Planned Development ordinance may be modified administratively, pursuant to Section 17-13-061 l-A, by the Zoning Administrator upon the application for such a modification by the Applicant, its successors and assigns and, if different than the Applicant, the legal title holders and any ground lessors.
- 13. The Applicant acknowledges that it is in the public interest to design, construct and maintain the project in a manner which promotes, enables and maximizes universal access throughout the Property. Plans for all buildings and improvements on the Property shall be reviewed and approved by the Mayor's Office for People with Disabilities to ensure compliance with all applicable laws and regulations related to access for persons wilh disabilities and to promote the highest standard of accessibility.

f>')S.W2')fi.1

FINAL FOR PUBLICATION

- 14. The Applicant acknowledges that it is in the public interest to design, construct, renovate and maintain all buildings in a manner that provides healthier indoor environments, reduces operating costs and conserves energy and natural resources. The Applicant shall obtain the number of points necessary to meet the requirements of the Chicago Sustainable Development Policy, in effect at the time the Part II review process i.s initiated for each improvement that is subject to the aforementioned Policy and must provide documentation veri fying comp 1 iance.
- 15. The Applicant acknowledges that it is the policy of the City to maximize opportunities for Minority and Womenowned Business Enterprises ("M/WBEs") and city residents to compete for contracts and jobs on construction projects approved through the planned development process. To assist the city in promoting and tracking such M/WBE and city resident participation, an applicant for planned development approval shall provide information at three points in the city approval process. First, The applicant must submit to DPD, as part of its application for planned development approval, an M/WBE Participation Proposal. The M/WBE Participation Proposal must identify the applicant's goals for participation of certified M/WBE firms in the design, engineering and construction of the project, and of city residents in the construction work. The city encourages goals of (i) 26% MBE and 6% WBE participation (measured against the total construction budget for the project or any phase thereof), and (ii) 50%) city resident hiring (measured against the total construction work hours for the project or any phase thereof). The M/WBE Participation Proposal must include a description of the Applicant's proposed outreach plan designed to inform M/WBEs and city residents of job and contracting opportunities. Second, at the time of the Applicant's submission for Part II permit review for the project or any phase thereof, the Applicant must submit to DPD (a) updates (if any) to the Applicant's preliminary outreach plan, (b) a description of the Applicant's outreach efforts and evidence of such outreach, including, without limitation, copies of certified letters to M/WBE contractor associations and the ward office of the alderman in which the project is located and receipts thereof; (c) responses to the Applicant's outreach efforts, and (d) updates (if any) to the applicant's M/WBE -and city resident participation goals. Third, prior to issuance of a Certificate of Occupancy for the project or any phase thereof, the Applicant must provide DPD with the actual level of M/WBE and city resident participation in the project or any phase thereof, and evidence of such participation. In addition to the forgoing, DPD may request such additional information as the department determines may be necessary or useful in evaluating the extent to which M/WBEs and city residents are informed of and utilized in planned development projects. All such information will be provided in a form acceptable to the Zoning Administrator. DPD will report the data it collects regarding projected and actual employment of M/WBEs and city residents in planned development projects twice yearly to the Chicago Plan Commission and annually to the Chicago City Council and the Mayor.
- 16. The Applicant acknowledges and agrees that the rezoning of Ihe Property from the DS-3 Downtown Service District to the DX-7 Downtown Mixed-Use District and then to this Residential Planned Development ("PD") No. is an "entitlement" that triggers the requirements of Section 2-44-085 ofthe Municipal Code of Chicago (the "ARO"). The PD is

4

r,f,s.; i :<v,. i

FINAL FOR PUBLICATION

located in a "downtown district" within the meaning of the ARO anil permits the construction of 362 dwelling units. The Applicant intends to construct a 362-unit rental building (the "Project").

Developers of rental projects in downtown districts with 30 or more units must provide between 10% and 20% of the units in the residential development as affordable units, depending on the average depth of affordability provided, as described in subsection (F)(2) of the ARO. Regardless of the applicable percentage of affordable units in the rental project, developers must construct at least 25%) of the affordable units on-site and another 25% on-site or off-site (collectively, the "Required Units"), and may satisfy the balance of their affordable housing obligation through: (a) the establishment of additional on-site or off-site affordable units; (b) payment of a fee in lieu of the establishment of on-site or off-site affordable units; or (c) any combination thereof. All on-site affordable units must be accessible dwelling units, as required under subsection (W)(10) of the ARO, and developers must give preference in leasing accessible units to people with disabilities, as specified in the ARO rules. All off-site affordable units must have at least two bedrooms and must be located in a downtown district, inclusionary housing area, or community preservation area. Whether on-site or off-site, developers must give preference in leasing affordable units of two bedrooms or more to multi-person households, as specified in the ARO rules. If a residential project is located in a transit-served location, off-site units must be located in a substantially comparable transit-served location.

The Applicant has elected the 20% option as set forth in the chart in subsection (F)(2) of the ARO. As a result, the Applicant's affordable housing obligation is 72.4 affordable units (20% of 362) and half of those affordable units arc Required Units. Pursuant to subsection (T) of the ARO, the Applicant must either pay a fractional in lieu fee or provide an additional unit on-site or off-site lo satisfy the fractional obligation. The Applicant has agreed to satisfy its affordable housing obligation by providing seventy-three (73) affordable units in the rental building in the PD, as set forth in the Affordable Housing Profile (AMP) attached hereto. The Applicant agrees that the affordable rental units must be affordable to households with a range of incomes averaging 60% of the Chicago Primary Metropolitan Statistical Area Median Income (AMI), as updated annually, provided that (x) the maximum income level for any affordable unit may not exceed 80% of the AMI, (y) at least one-third (or 24 units) must be affordable to households at or below 50% of the AMI, of which one-sixth (or 4 of the 24 units) must be affordable to households at or below 40% of the AMI, and (z) all income levels must be multiples of 10% of the AMI.

If the Applicant requests any material change to its method of compliance with the ARO, such as locating affordable units off-site instead of on-site or changing the target affordability level after the passage of this PD, DOH may adjust the AHP as requested, in accordance with the ARO, without amending the PD, provided however, the Applicant must update and resubmit the revised AHP to DOH for review and approval and, at DOH's request, provide an informational presentation to Plan Commission on such change. Prior to the issuance of any building permits for any residential building in the PD, including, without limitation, excavation or foundation permits, the Applicant must execute and record an Inclusionary Housing Agreement ("IHA") in accordance with subsection (N) of the ARO. Ihe terms of

I.f)X.'!I2')f> I

FINAL FOR PUBLICATION

the IHA and any amendments thereto are incorporated herein by this reference. The Applicant acknowledges and

agrees lhat the IHA will be recorded against the PD, and will constitute a lien against such properly. The Commissioner of DOH may enforce remedies for any breach ofthis Statement 16, including any breach of any IHA, and enter into settlement agreements with respect to any such breach, subject to the approval of the Corporation Counsel, without amending the PD.

This statement docs not include all ARO requirements and options. It is intended to provide an overview of the application of the ARO to this PD. In the event of any conflict between this statement and the terms and conditions of the ARO, the ARO shall govern.

17. This Planned Development shall be governed by Section 17-13-0612. Should this Planned Development ordinance lapse, the Zoning Administrator shall initiate a Zoning Map Amendment to rezone the properly to the DX-7, Downtown Service District.

6

df.,s.;i:vi.i

FINAL FOR PUBLICATION

BULK REGULATIONS AND DATA TABLE

Gross Site Area:
Area Remaining in the Public Right-of-Way:
Net Site Area:
Maximum Floor Area Ratio:
Maximum Number of Dwelling Units:
Minimum Number of Accessory Off-Street Parking:
Minimum Number of Off-Street Loading Berths:
Minimum Number of Bicycle Parking Spaces:
Minimum Setbacks from Property Line: 44,446 square feet
13,241 square feet
31,205 square feet 11.5
362 units 128 spaces 2 loading berths 256 spaces
In accordance with the Site Plan

Applicant: 301 S. Green LLC

Address: 301-323 S Green St. & 815-823 W. Jackson Blvd.

Introduced: July 20: 2022

Plan Commission: October 20, 2022

FINAL FOR PUBLICATION EXISTING ZONING MAP

Applicant: 301 S. Green LLC

Address. 301-323 S. Green St. & 815-823 W. Jackson Blvd

Introduced. July 20, 2022

Plan Commission: October 20, 2022

FINAL FOR PUBLICATION EXISTING LAND USES

SURFACE PARKING

SURFACE PARKING

SURFACE PARKING

I J 1-STOH

SURFACE PAHKING

W. JACKSON BLVD

Applicant 301 S. Green LLC Address 301-323 S. Green St. & 815-823 W Jackson Blvd. Introduced. July 20, 2022

Plan Commission: October 20, 2022

FINAL FOR PUBLICATION PLANNED DEVELOPMENT BOUNDARY AND PROPERTY LINE MAP

Applicant: 301 S. Green LLC

Address: 301-323 S. Green St. & 815-823 W. Jackson Blvd

Introduced July 20, 2022

Plan Commission: October 20, 2022

FINAL FOR PUBLICATION SITE PLAN

Applicant- 301 S. Green LLC Address. 301-323 S. Green St. & 815-823 W. Jackson Blvd Introduced: July 20, 2022 Plan Commission: October 20. 2022

25· _Q·

FINAL FOR PUBLICATION GROUND FLOOR PLAN



W. JACKSON BLVD

ON't:-WAY TRAFFIC =0

Applicant: 301 S. Green LLC

Address. 301-323 S Green St. & 815-823 W. Jackson Blvd.

Introduced. July 20, 2022


Plan Commission: October 20, 2022

FINAL FOR PUBLICATION LEVEL 02 PLAN



m

C



Applicant: 301 S. Green LLC

Address: 301-323 S. Green St. & 815-823

Introduced: July 20, 2022

Plan Commission October 20, 2022

FINAL FOR PUBLICATION LEVEL 03 PLAN



Applicant: 301 S. Green LLC

Address: 301-323 S. Green St. & 815-823 W. Jackson Blvd.

Introduced: July 20, 2022

Plan Commission. October 20. 2022

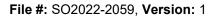
FINAL FOR PUBLICATION LEVEL 04 PLAN



Applicant: 301 S Green LLC Address. 301-323 S. Green St. & 815-823 W. Jackson Blvd. Introduced July 20, 2022 Plan Commission October 20, 2022 o™"~ so-

,: •

FINAL FOR PUBLICATION TYPICAL FLOOR PLAN LEVEL 05 -24



[_____; ___J

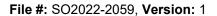
Applicant: 301 S. Green LLC

Address. 301-323 S. Green St. & 815-823 W. Jackson Blvd

Introduced: July 20, 2022

Plan Commission October 20, 2022

FINAL FOR PUBLICATION LEVEL 25 PLAN



Applicant. 301 S. Green LLC Address. 301-323 S. Green St. & 815-Introduced: July 20, 2022 Plan Commission October 20, 2022

FINAL FOR PUBLICATION TYPICAL FLOOR PLAN LEVEL 26-35

Applicant 301 S Green LLC Address- 301-323 S. Green St. & 815-823 W. Jackson Blvd Introduced: July 20. 2022 Plan Commission October 20, 2022

FINAL FOR PUBLICATION LEVEL 36 PLAN



Applicant: 301 S. Green LLC

Address: 301-323 S. Green St. & 815-823 W Jackson Blvd.

Introduced: July 20, 2022

Plan Commission: October 20, 2022

FINAL FOR PUBLICATION LANDSCAPE PLAN

W JACKSON BLVD
ONE-WAY TRAFT1C ^=0

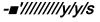
| " UAISED | PLANTER WI STREET ' TREES TYP -

Address. 301-323 S. Green St. & 815-823 W. Jackson Blvd.

Introduced: July 20: 2022

Plan Commission: October 20, 2022

FINAL FOR PUBLICATION GREEN ROOF PLAN



CALCULATION FOR POTENTIAL GREEN ROOF

NET ROOF AREA: 24,050 SF

POTENTIAL GREEN ROOF AREA: 12,150 SF POTENTIAL GREEN ROOF %: 50.5%

Applicant- 301 S. Green LLC

Address: 301-323 S Green St. & 815-823 W. Jackson Blvd.

Introduced: July 20, 2022

Plan Commission October 20, 2022

FINAL FOR PUBLICATION NORTH ELEVATION

I O MECH SCREEN O'EFIABLE VENT ALUMINUM FRAME WINDOW SYSTEM VW INSULATED GLAZING

TO LEVEL 35 DARK MASONRY - --.

> METAL SCREEN TO PODIUM

*AV-O"

METAL PANEL MEIAL ACCENT PANEL

GLASS SI AH EDGE COVHR

STOREFRONT GLAZING

Applicant: 301 S. Green LLC rT"™Tcv mo-

PERFORATED

Address. 301-323 S. Green St & 815-823 W. Jackson Blvd Introduced July 20, 2022 Plan Commission October 20, 2022

FINAL FOR PUBLICATION WEST ELEVATION

TO MECH SCREEN -■IM-u
GLASS GUARDRAIL

TQ1EVIII M

-JL

OPERABLE VENT ■

ALUMINUM FRAME WINDOW SYSTEM W/INSULA 1 EO GI. AZING ■

GLASS SLAB EDGE COVEH

METAL. COI IIMN COVER

TO PODIUM

STOREFRON T GLAZING WIT! I SPANDREL GLASS PAINTED MI-.IAI. GUARDRAIL

PERFORATED METAL SCRITN

- BEE DARK MASONRY
SECTIONAL OVERHEAD DOOR

Applicant- 301 S Green LLC

Address. 301-323 S. Green St. & 815-823 W Jackson Blvd.

Introduced: July 20, 2022

Plan Commission. October 20, 2022

FINAL FOR PUBLICATION SOUTH ELEVATION

1 O MECH SCREEN

TO LFVEL36

.sij.;-

OPLRADLE VENT

ALUMINUM FRAME WINDOW SYSTEM W/ INSULATED GLAZING

"rv:: "ii f

PAINTED MEIAL GUARDRAIL

LOUVER UARK MARSONRY
TO PODIUM

OPEN 10 PARKING

Applicant: 301 S. Green LLC

Address: 301-323 S Green St. & 815-823 W Jackson Blvd.

Introduced. July 20, 2022 ■

Plan Commission October 20, 2022

FINAL FOR PUBLICATION EAST ELEVATION

1 O MECH SCR I-FN MW-O"

Glass gi iaro^ail

111

OPERABI E VENT

ALUMINUM FRAME WINDOW SYSTEM VW INSULATED GLAZING

GI ASS SI AfI EDGE COVER

:ti

PAINTED METAL GUARDRAIL OPEN TO PARKING

• 4V-CT

METAL SPANDREL DARK MASONRY

METAL COLUMN COVER
PERFORATED METAL SCREEN
TO PODIUM

STOREFRONT GLAZING WITH SPANDREL GLASS

Applicant- 301 S Green LLC Address. 301-323 S. Green St & 815-823 W. Jackson Blvd. Introduced- July 20, 2022 Plan Commission October 20, 2022

FINAL FOR PUBLICATION

ARO Affordable Housing Profije Form (AHP)

Submit this form for'projects that are subject, to the. 'ARO or Prsen/Little Village Pilot' • Ordinances,' More information is online at www.cityofc.hicago.gov/ARO http://www.cityofc.hicago.gov/ARO. Submit the completed'form t o'the Department of Hou sing (DOH), 121 N LaSalle Street, 10th Floor, Chica'g b'lL 60602. E-mail: 'ARO@cityofchicago.org mailto:ARO@cityofchicago.org...

Date: September 19, 2022 DEVELOPMENT INFORMATION Development Name: 301 S. Green Development Address: 301-323 S. Green Street, Chicago IL Zoning Application Number, if applicable: 20186 Ward: 27 If you are working with a Planner at the City, what is his/her name? Type of City Involvement 0 Planned Development (PD) City Land check all that apply Q Financial Assistance [] Transit Served Location (TSL) project Q Zoning increase REQUIRED ATTACHMENTS: the AHP will not be reviewed until all required docs are received \7\ ARO Web Form completed and attached - or submitted online on ARO "Affordable Unit Details and Square Footage" worksheet completed and attached (Excel) \7\} If ARO units proposed, Dimensioned Floor Plans with affordable units highlighted are attached (pdf) ri If ARO units proposed are off-site. required attachments are included (see next page) U If ARO units are CHA/Authorized Agency units, signed acceptance letter is attached (pdf) - DEVELOPER INFORMATION Developer Name 301 S Green LLC Developer Contact Lee Golub

TIMING

Attorney Name Johnj George

Estimated date marketing will begin 3rd Qtr of 2025 Estimated date of

Email lgolub@goco.com <mailto:lgolub@goco.com>

Developer Address 625 N Michigan Avenue, Suite 2000, Chicago, IL 60611

Developer Phone 312-440-8701 Attorney Phone 312-870-8022

building permit* 1st Qrt. of 2024 Estimated date ARO units will be complete

4th Qrt. of 2026

"the in-lieu fee, recorded covenant and \$5,000 per unit administration fee (for off-site units) are required prior to tte issuance of .any building pt^mits, including the foundation permit.

PROPOSED UNITS, I/IEET RE^Aeiv/eNTS (to be executed by Developer & ARO Project Manager)

Developer or their agent .

S Date

09/27/2022

ARO Project Manager, DOH Date

FINAL FOR PUBLICATION

ARO Web Form

Applicant Contact Information

Name: 301 S. Green LLC Email: Igolub@goco.com

<mailto:lgolub@goco.com>

Development Information

Printed Date: 09/19/2022

Number From: 301 Number To: 323 Direction: S

Street Name: Green Street

Development Name

301 S. Green

Are you rezoning to downtown?: Yes

Is your project subject to the ARO Pilots?: 2021 ARO

Information

Ward: 27 ARO Zone: Downtown

Details

ARO Ttrigger: DP Total Units 362

Development Type: Rent

TSL Project: TSL-or FAR doesn't exceed 3.5

Date Submitted: 09/19/2022

FINAL FOR PUBLICATION

Requirements

Affordable Units: 72.4 Affordable Units (20% of 362 total units) How do you intend to meet your required obiligation

On-Site: 72 Off-Site: 0

On-Site to CHA or Authorized Agency: 0 Off-Site to CHA or Authorized agency: 0 Total Units: 72 In-Lieu Fee Owed: \$78,582.40 (0.4

ARO units x \$196,456)

Affordable Income Mix:

12 Units at 80% AMI; 12 Units at 70% AMI; 24 Units at 60% AMI; 12 Units at 50% AMI, 12 Units at 40% AMI

<i7 i

Application #21086

DEPARTMENT OE PLANNING AND DEVELOPMENT CITY OE CHICAGO

MEMORANDUM

Alderman Thomas Tunney Chairman, City Council Committee on Zoning

From

Maurice D. Cox J

Chicago Plan Commission Date: October 20,

2022

Re: Proposed Planned Development, 301 S. Green Sireet (Application #21086)

On October 20, 2022, the Chicago Plan Commission recommended approval of a Residential Business Planned Development submitted by 301 S. Green LLC. A copy of the proposed ordinance, planned development statements, bulk table and exhibits is attached. I would very much appreciate your assistance in having this introduced at the next possible City Council Committee on Zoning.

Also enclosed is a copy of the staff report to the Plan Commission which includes the Department of Planning and Development, Bureau of Zoning and Land Use recommendation and a copy ofthe resolution. Ifyou have any questions in this regard, please do not hesitate to contact me at 744-9476.

Cc: Anna Robles

PD Master File (Original PD, copy of memo)

121 NORTH LASALLE STREET, ROOM 1000, CHICAGO, ILLINOIS 60602