

## Office of the City Clerk

City Hall 121 N. LaSalle St. Room 107 Chicago, IL 60602 www.chicityclerk.com

#### **Legislation Text**

File #: Or2013-8, Version: 1		

(signs)

ORDERED, That the Commissioner of Buildings is here directed to issue a sign permit to: (Contractor's name and address)

# do 0 Mr^.y C t- us U. //s. / ^ £0/7 £

for the erection of a sign/signboard over 24 feet in height and / or over 100 square feet (in area of one face) at (Business address)

Dimensions: length height \_

Height above grade/ roof to top of sign

TOTAL SQUARE FOOT AREA

Such sign(s) shall comply with all applicable provisions of Chapter 194A of the Chicago Zoning Ordinance and all other applicable provisions of the Municipal Code of the City of Chicago governing the construction and maintenance of outdoor signs, signboards and structures.

Alderman

CITY OF CHICAGO

## DEPARTMEIMT OF BUILDINGS

**Sign Permit Application** 

APPLICATION NUMBER

100470955

□ YES

#### File #: Or2013-8, Version: 1

DRAWINGS ATTACHED [-] NQ

type of sign FLAT OR BOX

ADDRESS OF SIGN

8755 W HIGGINS RD, 60631-

гт 26

SQ. FT.

186

LBS. **400** 

type of permit NEW CONSTRUCTION (SIGN)

PAYER OF ANNUAL INSPECTION

SEDGWICK CLAIMS MANAGEMENT SER, THE 8755 W HIGGINS RD CHICAGO, IL 60631

(773)824-4358

SHAPE OF SIGN REGULAR

SIGN WILL READ

SEDGWICK

SIGN MANUFACTURER

VITAL SIGNS TOTAL WATTAGL-

8000

ADDRESS WHERE SIGN CAN BE SEEN PRIOR TO ERECTION

TYPE OF LAMP OTHER

NO. OF BALLAST /TRANSFORMERS

INPUT OF TRANSFORMERS

8

120

TYPE OF SUPPORT FOR SIGN BUILDING

SIGN BOARD SUPPORT MEMBERS STEEL

ANNUAL FEE CONSTRUCTION FEE 1017B FEE TOTAL FEE AMOUNT PAID BALANCE DUE

Check # for Zoning

200.00

200.00 Check # for DCAP

location of switch LISTED FLUSH TOGGLE

SIGN LOCATION

SEDGWICK REVERSE CHANNEL LETTERS ON WEST ELEVATION

The untlersiuned certify that the statements in this application are true and correct and that all wort done under the nmnosed nermit will conform to the reauirements of the Chicago Municipal Code

N92834

ELECT CONTR

MIDWEST SIGN & LIGHTING, INC.

SIGN ERECTOR

MIDWEST SIGNS

ADDRESS

4910 W. WILSHIRE BLVD. COUNTRY CLUB HILLS, IL 60478-

ADDRESS

#### File #: Or2013-8, Version: 1

4910 W WILSHIRE BOULEVRD COUNTRY CLUB HILLS IL, 60478-

The permit issued on this application will authorize only signs here applied for. If other signs are to be erected they must be covered by additional permits

City of Chicago

Kahm Emanuel, Mayor

Department of Buildings Michael Merchant, Commissioner

ES PERM APP WEBRD06021I

TYPE OK BUSINESS COM GEN OFFICE Other: GENERAL OFFICE SIGN BOND REQUIRED? [x] YES

Name: SEDGWICK, CLAIMS MANAGEMENT COUNCIL ORDER REQUIRED [x] YES

is special permission required from chief electrical  $\Box$  y

request

Renewal Date:

Projects Over: Q]Private Property iNlPublicWay Grant Permit #:

1x1 Planned Development/Manufacturing PMD/PD#: 340 Zoning District: OTHER TIME STAMP

TYPE OF SIGN: I | ADVERTISING [x] ILLUMINATE 

MOVEABLE (xl BUSINESS

TOTAL STREET FRONTAGE OF LOT (IN FEET) 420

TOTAL AREA OF NEW SIGN (SQ.FT.) 186

TOTAL AREA OF ALL SIGNS ON LOT (SQ.FT.) 440

HEIGHT OF SIGN ABOVE GRADE (TO TOP) 127ft Oitl

DISTANCE OF CURB LINE OUTER EDGE (ft) 100 DISTANCE OF STRUCTURESIGN CLERK APPROVED FOR PERMIT

DISTANCE FROM (ft): A. PUBLIC PARK (OVER 10 AREMARKS THAN 1,000 FT.) C. RESIDENCE DISTRICT (ADVER'

IF REPLACEMENT SIGN OR CHANGE OF FACE, WHAT DOES THE EXISTING SIGN READ? Original P

Landmark Hold: f | Status: ZONING (OFFICE USE ONLY)

ES PERM APP WEB RD060211

## CTTY OF CHICAGO DEPARTMENT OF ZONING AND LAND USE PLANNING SIGN SITE PLAN

(ALL JNFORMA TTON MUST BE COMPLETED AND LEGIBLE)

Site Address:

' \_/\_ of \_\_\_ apptie ti<ras

appue\_u

Sign Comptay.Af/^tUgSr

 $-y X>g //7^{<}A> Rep Name: h^{/}J'^{co^{r}/(l/^hJ)_{fr}}$ 

Pfaoiie (7\^g S\^T\^m

{Below; Building, streets and location of sign on lot or structure) Noi'Ui

#### West

SIGN USE:

Bus. ID (On^ranise) \_£ Business Lice, it

Advetfemg (Offfremise) □

**PERMIT TYjffrr** 

New ConstrTjctioii \_\_ Change of Face

Previous Permit a

#### TOTAL SQUARE FOOT ACT.;

#### Sootfa

### **TYPE OF SIGN;**

/2C

#### **SIGN CHARACTERISTICS:**

Non- Illuminated D Illuminated 0-Changing Image 

Video Display D Flashing G

F	ا مان	<b>4</b> ∙ ∩	120°	13-8	V	erei	۸n	-	1
	116 7	, c	リムひ	10-0	. V	-131	UH		

**DISTANCE FROM:** 

Curb Line: /OO £7 Expressway, Toll Roads or Major Route (n/a if over 1000 ft) \_\_\_\_\_ Park (over 10 acres) /J & Residential Zone Existing Off-premise on/

same side of street: N ft

Date:

ii

> < CD

CD a o 5 a c o



CD

Q

CJ CD D 3 CL C 0 Q. 3 a 2l с3



# $\begin{tabular}{ll} SCHEDULE 8\\ \hline DEPICTION OF FACADE SIGNAGE \\ \end{tabular}$

LCD MAW fACE-UTCHAMNEIXTUR3

III III II CI

FA&IntStALL OWINSF.I 0.»\* L£Dr .U«fACC UI CWM-nEI LTTtr.Ha <a href="http://LTtr.Ha>wwntPicx rACCSw/voccoF>Y>v~ryHiCHI skvbluc iranswnvi">http://LTtr.Ha>


AW.IEDTOFACF (FIH\*I VIHVI CCIDH THOI

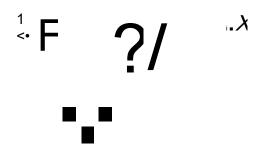


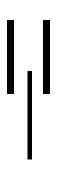
rr oo

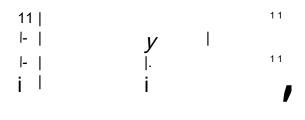
Om C (/>

\_r.r-m











#### File #: Or2013-8, Version: 1

<u>ir -6' Ur -f 'Lir -y by'-y by-6' jr-6- hr -y |j?--6-J,i2- -6'Ur-6-|jy -6-1. ia--o</u>-

# "a

<u>U 2' -V jj y -6- h 2- -6- b 2- -6' Li r -6'</u>

9 «9 5 S 7. B\*>J

sit

**♦ ♦**00

\* 1