

Office of the City Clerk

City Hall 121 N. LaSalle St. Room 107 Chicago, IL 60602 www.chicityclerk.com

Legislation Text

File #: O2017-6804, Version: 1

CHICAGO October 11. 2017

To the President and Members of the City Council:

Your Committee on Finance having had under consideration

A cornmunication recommending three (3) proposed ordinances concerning the authority to approve Amendment Number 6 for the Stockyards Southeast Quadrant Industrial Tax Increment Financing Redevelopment Project Area.

A. An ordinance authorizing the approval of Amendment Number 6 for the Redevelopment Plan for the Stockyards Southeast Quadrant Industrial Tax Increment Financing Redevelopment Project Area.

02017-6803

B. An ordinance authorizing the designation of the Stockyards Southeast
Quadrant Industrial Redevelopment Amendment Number 6 Project Area as a Redevelopment
Project Area.

02017-6805

C. An ordinance authorizing the adoption of Tax Increment Allocation
Financing for the Stockyards Southeast Quadrant Industrial Redevelopment Amendment
Number 6 Project Area.

02017-6804

Having had the same under advisement, begs leave to report and recommend that your Honorable Body pass the proposed OrdinancejTransmitted Herewith

This recommendation was concurred in by of members of the committee with

Respectfully submitted

File #: O2017-6804, Version: 1		
	Chairman	
	OFFICE OF THE MAYOR	
	CITY OF CHICAGO	
RAHM EMANUEL MAYOR		
	September 6, 2017	

Ladies and Gentlemen:

CITY OF CHICAGO

THE

TO

At the request of the Commissioner of Planning and Development, I transmit herewith an ordinance authorizing Amendment Number 6 to the Stockyards Southeast Quadrant Industrial Tax Increment Financing District.

THE

CITY

COUNCIL

OF

THE

Your favorable consideration of this ordinance will be appreciated.

HONORABLE,

Very truly yours,

Mayor

AN ORDINANCE OF THE CITY OF CHICAGO, ILLINOIS ADOPTING TAX INCREMENT ALLOCATION FINANCING FOR THE STOCKYARDS SOUTHEAST QUADRANT INDUSTRIAL REDEVELOPMENT PROJECT AREA

WHEREAS, it is desirable and in the best interest of the citizens of the City of Chicago, Illinois (the "City") for the City to implement tax increment allocation financing ("Tax Increment Allocation Financing") pursuant to the Illinois Tax Increment Allocation Redevelopment Act, 65 ILCS 5/11-74.4-1 et. seq., as amended (the "Act"), for a proposed amended redevelopment project area to be known as the Stockyards Southeast Quadrant Industrial Redevelopment Project Area (the "Expanded Area") described in Section 2 of this ordinance, to be redeveloped pursuant to a proposed amended redevelopment plan and project (the "Amended Plan"); and

WHEREAS, the Community Development Commission of the City has forwarded to the City Council of the City ("City Council") a copy of its Resolution 17-CDC-15, recommending to the City Council the adoption of Tax Increment Allocation Financing for the Expanded Area, among other things; and

WHEREAS, as required by the Act, the City has heretofore approved the Amended Plan, which was identified in AN ORDINANCE OF THE CITY OF CHICAGO, ILLINOIS, APPROVING AMENDMENT #6 TO THE REDEVELOPMENT PLAN FOR THE STOCKYARDS SOUTHEAST QUADRANT INDUSTRIAL REDEVELOPMENT PROJECT AREA and has heretofore designated the Expanded Area as a redevelopment project area by passage of AN ORDINANCE OF THE CITY OF CHICAGO, ILLINOIS, DESIGNATING THE STOCKYARDS SOUTHEAST QUADRANT INDUSTRIAL REDEVELOPMENT PROJECT AREA AS A REDEVELOPMENT PROJECT AREA PURSUANT TO THE TAX INCREMENT ALLOCATION REDEVELOPMENT ACT and has otherwise complied with all other conditions precedent required by the Act; now, therefore,

BE IT ORDAINED BY THE CITY COUNCIL OF THE CITY OF CHICAGO:

Section 1. Recitals. The above recitals are incorporated herein and made a part hereof.

Section 2. Tax Increment Allocation Financing Adopted. Tax Increment Allocation Financing, is hereby adopted pursuant to Section 5/11-74.4-8 of the Act to finance redevelopment project costs as defined in the Act and as set forth in the Amended Plan within the Expanded Area legally described in Exhibit A attached hereto and incorporated herein. The street location (as near as practicable) for the Expanded Area is described in Exhibit B attached hereto and incorporated herein. The map of the Expanded Area is depicted in

File #: O2017-6804, Version: 1

Exhibit C attached hereto and incorporated herein.

Section 3. Allocation of Ad Valorem Taxes. Pursuant to the Act, the ad valorem taxes, if any, arising from the levies upon taxable real property in the Expanded Area by taxing districts and tax rates determined in the manner provided in Section 5/11-74.4-9(c) of the Act each year after the effective date of this ordinance until redevelopment project costs and all municipal obligations financing redevelopment project costs incurred under the Act have been paid, shall be divided as follows:

1

List of Attachments

Exhibit A: Legal description of the Expanded Area Exhibit B: Street location of the Expanded Area

Exhibit C: Map of the Expanded Area

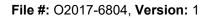
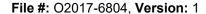


EXHIBIT A

Legal Description of the Expanded Area SEE ATTACHED



Stockyards Southeast Quadrant Industrial TIF Redevelopment Plan and Project City of Chicago Amendment No. 6

Section III. Redevelopment Project Area and Legal Description

The second, third and fourth sentences of the first paragraph are deleted and replaced with the following:

The Redevelopment Project Area contains approximately 270.9 acres. The boundaries of the Original Area have been expanded to include the Added Area which is generally bounded by the Norfolk Southern railroad tracks on the north; Racine Avenue on the east; 43rd Street on the south; and Ashland Avenue and Packers Avenue on the west. (See Plan Appendix, Exhibit A - Boundary Map). Halsted Street, 43rd Street, 47th Street and Ashland and Racine Avenues provide the major access to the Redevelopment Project Area.

Since the boundaries of the Area include approximately 270.9 acres of land, the statutory minimum of 1.5 acres is exceeded.

The Legal Description is deleted and replaced with the following:

A TRACT OF LAND IN THE NORTHEAST QUARTER, IN THE SOUTHEAST QUARTER, IN THE EAST HALF OF THE SOUTHWEST QUARTER AND IN THE NORTHWEST QUARTER OF SECTION 5, TOWNSHIP 38 NORTH, RANGE 14 EAST OF THE THIRD PRINCIPAL MERIDIAN, DESCRIBED AS FOLLOWS:

BEGINNING AT THE SOUTHEAST CORNER OF SAID SECTION 5;

THENCE WEST ALONG THE SOUTH LINE OF SAID SOUTHEAST QUARTER 2640 FEET MORE OR LESS. TO THE WEST LINE OF SAID SOUTHEAST QUARTER;

THENCE NORTH 1320 FEET ALONG LAST SAID WEST LINE TO THE SOUTH LINE OF THE NORTHEAST QUARTER OF THE SOUTHWEST QUARTER BEING THE SOUTH LINE OF PACKER'S SUBDIVISION OF THE NORTHEAST QUARTER OF THE SOUTHWEST QUARTER OF SECTION 5 AFORESAID AS RECORDED SEPTEMBER 20, 1870 AS DOCUMENT 66615;

THENCE WEST 910 FEET ALONG LAST SAID SOUTH LINE TO A LINE 33 FEET WEST OF AND PARALLEL TO THE CENTERLINE OF PACKERS AVENUE:

THENCE NORTH 1330 FEET ALONG LAST SAID LINE 33 FEET WEST OF THE CENTERLINE OF PACKERS AVENUE TO THE NORTH LINE OF SAID SOUTHWEST QUARTER OF SECTION 5:

THENCE EAST 479 FEET MORE OR LESS, ALONG LAST SAID NORTH LINE TO THE SOUTHEAST CORNER OF BLOCK 5 IN PACKER'S ADDITION TO CHICAGO, A SUBDIVISION OF THE EAST PART OF THE SOUTH HALF OF THE NORTHWEST QUARTER OF SECTION 5 AFORESAID AND PART OF THE WEST 15 ACRES OF THE NORTHEAST QUARTER OF THE NORTHWEST QUARTER OF SECTION 5 AFORESAID;

Plan Amendment (June 2017) Page 9

Stockyards Southeast Quadrant Industrial TIF Redevelopment Plan and Project City of Chicago Amendment No. 6

THENCE NORTH ALONG THE EAST LINE OF BLOCK 5 IN PACKER'S ADDITION TO CHICAGO AFORESAID TO THE INTERSECTION WITH A LINE BEING 15 FEET NORTH OF AND PARALLEL TO THE NORTH LINE OF BLOCK 5 IN PACKER'S ADDITION TO CHICAGO AFORESAID;

THENCE WEST ALONG SAID LINE BEING 15 FEET NORTH OF AND PARALLEL TO THE NORTH LINE OF BLOCK 5 IN PACKER'S ADDITION TO CHICAGO AFORESAID TO THE INTERSECTION WITH A LINE BEING 17 FEET EAST OF AND PARALLEL WITH THE EAST LINE OF BLOCK 5 IN PACKER'S THIRD ADDITION BEING A SUBDIVISION OF THAT PART LYING BETWEEN PACKER'S ADDITION AND PACKER'S SECOND ADDITION OF THE SOUTH HALF OF THE NORTHWEST QUARTER OF SECTION 5 AFORESAID:

THENCE NORTH ALONG SAID LINE BEING 17 FEET EAST OF AND PARALLEL WITH THE EAST LINE OF BLOCK 5 IN PACKER'S THIRD ADDITION AFORESAID TO THE INTERSECTION WITH A LINE BEING 25 FEET NORTH OF AND PARALLEL TO SAID BLOCK 5 IN PACKER'S THIRD ADDITION;

THENCE WEST ALONG SAID LINE BEING 25 FEET NORTH OF AND PARALLEL TO SAID BLOCK 5 IN PACKER'S THIRD ADDITION TO THE INTERSECTION WITH THE WEST LINE OF PACKERS AVENUE EXTENDED SOUTH;

THENCE NORTH ALONG SAID WEST LINE OF PACKERS AVENUE TO THE INTERSECTION WITH THE NORTH LINE OF LOT 1 IN BLOCK 1 IN SAID PACKER'S THIRD ADDITION SAID LINE ALSO BEING THE SOUTH LINE OF 41st STREET;

THENCE WEST ALONG THE SOUTH LINE OF 41ST STREET TO THE INTERSECTION WITH A LINE BEING 50 FEET EAST OF THE WEST LINE OF THE NORTHWEST QUARTER OF SAID SECTION 5, SAID LINE ALSO BEING THE SOUTHERLY EXTENSION OF THE EAST LINE OF ASHLAND AVENUE;

THENCE NORTH ALONG SAID SOUTHERLY EXTENSION OF THE EAST LINE OF ASHLAND AVENUE TO THE NORTHWEST CORNER OF LOT 3 IN CIRCUIT COURT PARTITION OF THE NORTHWEST QUARTER OF THE NORTHWEST QUARTER OF SAID SECTION 5, ALSO BEING THE SOUTHERLY RIGHT OF WAY LINE OF THE CHICAGO RIVER AND INDIANA RAILROAD;

THENCE NORTHEASTERLY ALONG SAID SOUTHERLY RIGHT OF WAY LINE OF THE CHICAGO RIVER AND INDIANA RAILROAD TO THE INTERSECTION WITH THE SOUTHWEST CORNER OF LOT 4 IN PACKER'S FOURTH ADDITION, BEING A SUBDIVISION OF THE WEST 15 ACRES OF THE EAST HALF OF THE NORTH HALF AS CONVEYED BY CANAL DEEDS OF THE NORTHWEST QUARTER OF SECTION 5 AFORESAID:

Plan Amendment (June 2017) Page 10

Stockyards Southeast Quadrant Industrial TIF Redevelopment Plan and Project Amendment No. 6

THENCE EASTERLY ALONG THE SOUTHERLY LINE OF LOT 4 IN PACKER'S FOURTH ADDITION AFORESAID TO THE SOUTHEAST CORNER OF SAID LOT 4, ALSO BEING THE WEST LINE OF PACKERS AVENUE;

THENCE SOUTH ALONG THE WEST LINE OF PACKERS AVENUE TO THE INTERSECTION WITH A LINE BEING 4.80 FEET SOUTH OF THE NORTHEAST CORNER OF LOT 5 IN PACKER'S FOURTH ADDITION AFORESAID;

THENCE EAST ALONG A LINE BEING PERPENDICULAR TO THE EAST LINE OF SAID LOT 5 IN PACKER'S FOURTH ADDITION AFORESAID TO THE EAST LINE OF PACKERS AVENUE:

THENCE SOUTH ALONG THE EAST LINE OF PACKERS AVENUE TO A POINT BEING 615.38 FEET NORTH, AS MEASURED ALONG SAID EAST LINE, FROM THE SOUTH LINE OF THE NORTH HALF OF THE NORTHWEST QUARTER OF SAID SECTION 5;

THENCE SOUTHEASTERLY ALONG MOST SOUTHERLY SPUR TRACK OF THE PENN CENTRAL RAILROAD MORE SPECIFICALLY DESCRIBED BY THE FOLLOWING 7 CALLS;

- 1) THENCE SOUTHEASTERLY 56.08 FEET ALONG THE ARC OF A CIRCLE CONVEX NORTHEASTERLY HAVING A RADIUS OF 604.79 FEET WHOSE CHORD BEARS NORTH 73 DEGREES 31 MINUTES 28 SECONDS WEST 56.06 FEET TO A POINT;
- 2) THENCE SOUTHEASTERLY 90.06 FEET ALONG THE ARC OF A CIRCLE CONVEX NORTHEASTERLY HAVING A RADIUS OF 491.76 FEET WHOSE CHORD BEARS NORTH 65 DEGREES 18 MINUTES 16 SECONDS WEST 89.94 FEET TO A POINT;
- 3) THENCE SOUTHEASTERLY 224.68 FEET ALONG THE ARC OF A CIRCLE CONVEX NORTHEASTERLY HAVING A RADIUS OF 929.38 FEET WHOSE CHORD BEARS NORTH 53 DEGREES 07 MINUTES 56 SECONDS WEST 224.13 FEET TO A POINT;
- 4) THENCE SOUTHEASTERLY 50 DEGREES 52 MINUTES 28 SECONDS A DISTANCE OF 112.98 FEET;
- 5) THENCE SOUTHWESTERLY 103 DEGREES 43 MINUTES 36 SECONDS A DISTANCE OF 16.96 FEET:
- 6) THENCE SOUTHEASTERLY ON A CURVE HAVING A RADIUS OF 505.64 FEET CONVEX NORTHEASTERLY A DISTANCE OF 248.62 FEET;
- 7) THENCE SOUTH 99.07 FEET TO THE SOUTH LINE OF THE NORTHEAST QUARTER OF THE

NORTHWEST QUARTER OF SECTION 5 AFORESAID;

Plan Amendment (June 2017) Page 1 I

Stockyards Southeast Quadrant Industrial TIF Redevelopment Plan and Project City of Chicago Amendment No. 6 1

THENCE EAST TO THE NORTHWEST CORNER OF BLOCK 2 IN PACKER'S ADDITION TO CHICAGO AFORESAID;

THENCE SOUTH ALONG THE WEST LINE AND ITS SOUTHERLY EXTENSION OF BLOCK 2 IN SAID PACKER'S ADDITION TO CHICAGO TO THE INTERSECTION WITH A LINE BEING 15 FEET SOUTH OF AND PARALLEL WITH SAID BLOCK 2:

THENCE EAST ALONG SAID LINE BEING 15 FEET SOUTH OF AND PARALLEL WITH THE SOUTH LINE OF BLOCK 2 IN PACKER'S ADDITION TO CHICAGO AFORESAID TO THE. INTERSECTION WITH THE WEST LINE OF THE NORTHEAST QUARTER OF SAID SECTION 5;

THENCE NORTH ALONG THE WEST LINE OF THE NORTHEAST QUARTER OF SAID SECTION 5 TO THE INTERSECTION WITH A LINE BEING THE WESTERLY EXTENSION OF THE CENTERLINE OF EXCHANGE AVENUE AS SHOWN ON STOCK YARDS SUBDIVISION OF THE EAST HALF OF SECTION 5 AFORESAID AS RECORDED MARCH 14, 1903 AS DOCUMENT NO. 3362808;

THENCE EAST 1020 FEET ALONG THE CENTERLINE OF EXCHANGE AVENUE TO THE WEST LINE EXTENDED NORTH OF DONOVAN INDUSTRIAL PARK A SUBDIVISION OF PART OF LOTS 3, 4, 5, 6, 7, 8, 9 AND 10 IN THE STOCK YARDS SUBDIVISION OF THE EAST HALF OF SECTION 5 AFORESAID AS RECORDED JULY 1, 1976 AS DOCUMENT NO. 23542553;

THENCE SOUTH 952 FEET ALONG LAST SAID WEST LINE TO THE CENTERLINE OF 43rd STREET, ALSO BEING THE SOUTH LINE OF THE NORTHEAST QUARTER OF SAID SECTION 5;

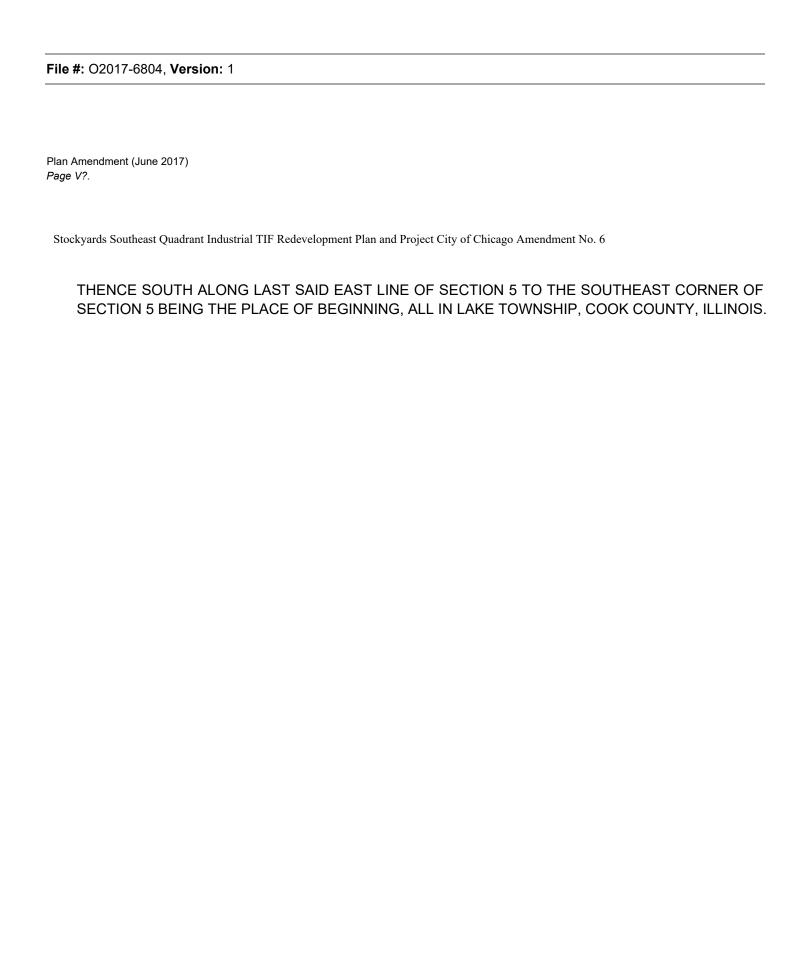
THENCE EAST 320 FEET ALONG THE CENTERLINE OF 43^{R0} STREET TO THE CENTERLINE OF MORGAN STREET AS SHOWN IN SAID DONOVAN INDUSTRIAL PARK;

THENCE NORTH 250 FEET ALONG LAST SAID CENTERLINE OF MORGAN STREET TO THE SOUTH LINE OF THE NORTH 190 FEET OF LOT 4 EXTENDED WEST OF SAID DONOVAN INDUSTRIAL PARK;

THENCE EAST 620.40 FEET ALONG LAST SAID SOUTH LINE TO THE EAST LINE OF LOT 4 OF SAID DONOVAN INDUSTRIAL PARK;

THENCE NORTH 660 FEET MORE OR LESS ALONG THE EAST LINE OF LOTS 4 AND 1 IN DONOVAN INDUSTRIAL PARK AFORESAID TO THE CENTERLINE OF EXCHANGE AVENUE;

THENCE EAST 710 FEET ALONG THE CENTERLINE OF EXCHANGE AVENUE TO THE EAST LINE OF SAID SECTION 5;





Plan Amendment (June 2017) Page 13

EXHIBIT B

Street Location of the Expanded Area

The Amended Area is generally bounded by the Norfolk-Southern Railroad tracks and West Exchange Avenue on the north, South Halsted Street on the east, West 47th Street on the south, and South Racine Avenue, South Packers Avenue and South Ashland Avenue on the west.

EXHIBIT C

Map of the Expanded Area SEE ATTACHED



Page 29

- a. That portion of taxes levied upon each taxable lot, block, tract or parcel of real property which is attributable to the lower of the current equalized assessed value or the initial equalized assessed value of each such taxable lot, block, tract or parcel of real property in the Expanded Area shall be allocated to, and when collected, shall be paid by the county collector to the respective affected taxing districts in the manner required by law in the absence of the adoption of Tax Increment Allocation Financing; and
- b. That portion, if any, of such taxes which is attributable to the increase in the current equalized assessed valuation of each taxable lot, block, tract or parcel of real property in the Expanded Area over and above the initial equalized assessed value of each property in the Expanded Area shall be allocated to, and when collected, shall be paid to the City treasurer who shall deposit said taxes into a special fund designated the "Stockyards Southeast Quadrant Industrial Redevelopment Project Area Special Tax Allocation Fund" of the City for the purpose of paying redevelopment project costs and obligations incurred in the payment thereof.

Section 4. Invalidity of Any Section. If any provision of this ordinance shall be held to be invalid or unenforceable for any reason, the invalidity or unenforceability of such provision shall not affect any of the remaining provisions of this ordinance.

Section 5. Supersedes All ordinances, resolutions, motions or orders in conflict with this ordinance are hereby repealed to the extent of such conflict.

Section 6. Effective Date. This ordinance shall be in full force and effect immediately upon its passage.