

## Office of the City Clerk

City Hall 121 N. LaSalle St. Room 107 Chicago, IL 60602 www.chicityclerk.com

## Legislation Text

File #: O2017-8416, Version: 1

### **ORDINANCE**

WHEREAS, special service areas may be established pursuant to Article VII, Sections 6(1) and 7(6) of the Constitution of the State of Illinois, and pursuant to the provisions of the Special Service Area Tax Law, 35 ILCS 200/27-5 et seq., as amended from time to time (the "Act") and pursuant to the Property Tax Code, 35 ILCS 200/1-1 et seq., as amended from time to time (the "Code"); and

WHEREAS, on November 12, 2008, the City Council of the City of Chicago (the "City Council") enacted an ordinance (the "Establishment Ordinance") which established an area known and designated as City of Chicago Special Service Area Number 47 (the "Original Area") and authorized the levy of an annual tax, for the period beginning in tax year 2008 through and including tax year 2017 (the "Original Period"), not to exceed an annual rate of three percent (3%) ofthe equalized assessed value of the taxable property therein (the "Services Tax") to provide certain special services in and for the Original Area in addition to the services provided by and to the City of Chicago generally (the "Original Special Services"); and

WHEREAS, the City Council finds that it is in the best interests of the City (i) to enlarge the boundaries of the Original Area (as enlarged, the "Area"), (ii) authorize certain special services in the Area distinct from the Original Special Services (the "Special Services"), and (iii) to authorize the extension of the time period for which the levy of the Services Tax is authorized within the Area from the Original Period to a period from tax year 2017 through and including tax year 2031 (the "Levy Period"); and

WHEREAS, the Establishment Ordinance established the Original Area as that territory consisting of Cottage Grove Avenue from 40<sup>th</sup> Street on the north to 51<sup>st</sup> Street on the south and along 47<sup>th</sup> Street from Lake Park Avenue on the east to St. Lawrence Avenue on the west; and

WHEREAS, the Original Special Services authorized in the Establishment Ordinance include but are not limited to maintenance and beautification activities; new construction; coordinated marketing and promotional activities; parking and transit programs; area strategic planning; business retention/recruitment initiatives; building facade improvements; security services; social services; and other technical assistance activities to promote community and economic development;; and

WHEREAS, the Establishment Ordinance provided for the appointment of 47<sup>th</sup> Street & Cottage Grove Special Service Area Commission (the "Commission") to advise the City Council regarding the amount of the Services Tax to be levied and for the purpose of recommending to the City Council: (1) a yearly budget based upon the cost of providing the Special Services; (2) an entity to serve as a service provider (the "Service Provider"); (3) an agreement between the City and the Service Provider for the provision of Special Services to the Area (the "Service Provider Agreement"); and (4) a budget to be included in the agreement between the City and

1

2017SSA47-Extension Enlarge Ord.doc

the Service Provider (the "Budget") (the aforementioned items 1 through 4 shall be known collectively herein as the "Recommendations"); and

WHEREAS, the Commission has heretofore prepared and transmitted to the Commissioner ofthe Department of Planning and Development (the "Commissioner") its Recommendations to the City Council, including the Budget; now, therefore,

Be It Ordained by the City Council of the City of Chicago:

SECTION 1. Incorporation of Preambles. The preambles of this ordinance are hereby incorporated into this text as if set out herein in full.

SECTION 2. Findings. The City Council finds and declares as follows:

- a) The City Council enacted an ordinance on October 11, 2017 authorizing a public hearing (the "Public Hearing") to consider (i) the enlargement of the boundaries of the Original Area to the Area while keeping its designation as City of Chicago Special Service Area Number 47, (ii) the authorization of the Special Services distinct from the Original Special Services, and (iii) the authorization of the extended Levy Period;
- b) Notice of the Public Hearing was given by publication at least once not less than fifteen days prior to the hearing in the Chicago Sun-Times, a newspaper published in and of general circulation within the City, and notice of the Public Hearing was also given by depositing said notice in the United States mail addressed to the person or persons in whose name the general taxes for the last preceding year were paid on each property lying within the Area, not less than ten days prior to the time set for the Public Hearing. For any properties for which taxes for the last preceding year were not paid, the notice was sent to the person last listed on the tax rolls prior to that year as the owner of the property;
  - c) The notice complied with all ofthe applicable provisions of the Act;
- d) The Public Hearing was held on November 16, 2017 by the Committee on Finance of the City Council. All interested persons, including all persons owning real property located within the Area, were given an opportunity to be heard at the Public Hearing regarding any issues embodied in the notice and have had an opportunity to file with the City Clerk of Chicago (the "City Clerk") written objections on such issues;
- e) The Committee on Finance of the City Council has heard and considered all ofthe comments, objections, protests and statements made at the Public Hearing with regard to the issues embodied in the notice and has determined to recommend to the City Council that it is in the public interest and in the interest ofthe City and the Area to authorize the Special Services and extend the Original Period and the levy ofthe Services Tax, all as provided in this ordinance;
  - f) The Public Hearing was finally adjourned on November 16, 2017;

2

- g) The sixty day period as described in Section 27-55 of the Act, in which an objection petition to this ordinance may be filed, commenced on November 16, 2017; and
- h) The City Council hereby finds and determines that it is in the best interests of the City to (i) authorize the enlargement of the boundaries of the Original Area to the Area (ii) authorize certain Special Services in the Area distinct from the Original Special Services and (iii) authorize the extension of the time period for which the levy of the Services Tax is authorized within the Area from the Original Period to a period from tax year 2017 through and including tax year 2031.

SECTION 3. Area Enlarged. The Original Area is hereby enlarged to the Area, which shall consists of South Cottage Grove Avenue from East 40th Street on the north to East 51st Street on the south, and along East 47th Street from South Lake Park Avenue on the east to South St. Lawrence Avenue on the west. A legal description of the Area is attached as Exhibit 1 hereto and hereby incorporated herein. A map of the Area is attached as Exhibit 2 hereto and hereby incorporated herein. A list of Permanent Index Numbers for the properties in the Area is attached hereto as Exhibit 3 and hereby incorporated herein.

SECTION 4. Special Services Authorized. The Special Services authorized hereby include but are not limited to: customer attraction, public way aesthetics, sustainability and public place enhancements, economic/business development, safety programs, and other activities to promote commercial and economic development. The Special Services may include new construction or maintenance. Some or all of the proceeds of the proposed Services Tax are anticipated to be used by an entity other than the City of Chicago to provide the Special Services to the Area, which such entity shall be a "service provider" pursuant to a "services contract," each as defined in the Act. The Special Services shall be in addition to services provided to and by the City of Chicago generally.

SECTION 5. Authorization of Levy. There is hereby authorized to be levied in each year beginning in 2017 through and including 2031 the Services Tax upon the taxable property within the Area to produce revenues required to provide the Special Services, said Services Tax not to exceed an annual rate of three percent (3%) of the equalized assessed value of the taxable property within the Area. The Services Tax shall be in addition to all other taxes provided by law and shall be levied pursuant to the provisions of the Code. The levy of the Services Tax for each year shall be made by annual ordinance, commencing with this ordinance.

SECTION 6. Appropriation. There is hereby appropriated the following sums in the amounts and for the purposes necessary to provide the Special Services in and for the Area, the estimated amounts of miscellaneous income and the amounts required to be raised by the levy of the Services Tax indicated as follows:

 $47^{\text{th}}$  STREET & COTTAGE GROVE SPECIAL SERVICE AREA COMMISSION SPECIAL SERVICE AREA BUDGET

3

2017SSA47-Extension Enlarge Ord.doc For the fiscal year commencing January 1, 2018 and ending December 31, 2018

Service Provider Agreement for the provision of Special Services

TOTAL BUDGET REQUEST

#### SOURCE OF FUNDING

Tax levy at an annual rate not to exceed of three percent (3%) of the equalized assessed value, of the taxable property within Special Service Area Number 47

Carryover funds currently available from prior tax years

Late collections received by the City of Chicago attributable to the levy of the Services Tax in prior tax years, along with interest income thereon, if any

SECTION 7. Levy of Taxes. There is hereby levied pursuant to the provisions of Article VII, Sections 6(a) and 6(I) (2) of the Constitution of the State of Illinois and pursuant to the provisions of the Act and pursuant to the provisions of this ordinance, the sum of \$326,100 as the amount of the Services Tax for the tax year 2017.

SECTION 8. Service Provider Agreement: The Commissioner of the Department of Planning and Development (the "Commissioner"), or a designee of the Commissioner (each, an "Authorized Officer"), are each hereby authorized, subject to approval by the Corporation Counsel as to form and legality, to enter into, execute and deliver a service provider agreement (the "Service Provider Agreement") as authorized herein with Quad Communities Development Corporation, NFP, an Illinois not-for-profit corporation, as the service provider (the "Service Provider"), for a one-year term in a form acceptable to such Authorized Officer, along with such other supporting documents, if any, as may be necessary to carry out and comply with the provisions of the Service Provider Agreement. The Budget attached as Exhibit 5 hereto and hereby incorporated herein shall also be attached to the Service Provider Agreement as an exhibit. Upon the execution of the Service Provider Agreement and the receipt of proper documentation the Authorized Officer and the City Comptroller are each hereby authorized to disburse the sums appropriated in Section 6 above to the Service Provider in consideration for the provision of the Special Services described in the Budget. The Department of Planning and

4

## 2017SSA47-Extension Enlarge Ord.doc

Development shall make a copy of the executed Service Provider Agreement readily available for public inspection.

SECTION 9. Protests And Objections. If a petition of objection is filed with the Office of the City Clerk signed by at least fifty-one percent (51%) of the electors residing within the boundaries of the Area and by at least fifty-one percent (51%) of the owners of record of the property included within the boundaries of the Area within sixty (60) days following the adjournment of the Public Hearing, all as provided for in Section 27-55 of the Act, as a result of such filing the portions of this ordinance which authorize (i) the enlargement of the boundaries of the Area, (ii) the Special Services distinct from the Original Special Services, (iii) the extension of the Original Period and the levy of the Services Tax, and (iv) the Service Provider Agreement, shall be deemed to be null and void, and such provisions shall not take effect.

SECTION 10. Severability. If any provision of this ordinance or the application of any such provision to any person or circumstances shall be invalid, such invalidity shall not affect the provisions or application of this ordinance which can be given effect without the invalid provision or application, and to this end each provision of this ordinance is declared to be severable.

SECTION 11. Filing. The City Clerk is hereby ordered and directed to file in the Office of the County Clerk of Cook County, Illinois (the "County Clerk"), in accordance with Section 27-75 of the Act, a certified copy of this ordinance containing an accurate map of the Area and a copy of the public hearing notice attached as Exhibit 4. The City Clerk is hereby further ordered and directed to file in the Office of the Recorder of Deeds of Cook County, in accordance with Section 27-40 of the Act, a certified copy of this ordinance containing a description of the Area, within 60 days of the effective date of this ordinance. In addition, the City Clerk is hereby further ordered and directed to file in the Office of the County Clerk, in accordance with Section 27-75 of the Act, a certified copy of this ordinance on or prior to December 26, 2017, and the County Clerk shall thereafter extend for collection together with all other taxes to be levied by the City, the Services Tax herein provided for, said Services Tax to be extended for collection by the County Clerk for the tax year 2017 against all the taxable property within the Area, the amount of the Services Tax herein levied to be in addition to and in excess of all other taxes to be levied and extended against all taxable property within the Area.

SECTION 12. Conflict. This ordinance shall control over any provision of any other ordinance, resolution, motion, or order in Conflict with this ordinance, to the extent of such conflict.

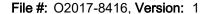
SECTION 13. Publication. This ordinance shall be published by the City Clerk, in special pamphlet form, and made available in her office for public inspection and distribution to members of the public who may wish to avail themselves of a copy of this ordinance.

SECTION 14. Effective Date. This ordinance shall take effect 10 days after its passage and publication.

5

2017SSA47-Extension Enlarge Ord.doc

EXHIBIT 1 Legal Description See attached pages.



6

2017SSA47-Extension Enlarge Ord.doc

## **LEGAL DESCRIPTION - SSA #47**

THOSE PARTS OF SECTIONS 2, 3, 10 AND 11 IN TOWNSHIP 38 NORTH, RANGE 14 EAST OF THE THIRD PRINCIPAL MERIDIAN, IN COOK COUNTY, ILLINOIS, MORE PARTICULARLY DESCRIBED AS FOLLOWS:

BEGINNING AT THE INTERSECTION OF THE CENTERLINES OF 47TH STREET AND ST. LAWRENCE AVENUE, BEING ALSO THE NORTHWEST CORNER OF THE EAST HALF OF THE NORTHEAST QUARTER OF SECTION 10 AFORESAID;

THENCE SOUTH ALONG THE CENTERLINE OF ST. LAWRENCE AVENUE TO THE WESTERLY EXTENSION OF THE CENTERLINE OF THE FIRST ALLEY SOUTH OF 47TH STREET;

THENCE EAST ALONG SAID CENTERLINE AND ITS WESTERLY EXTENSION TO THE CENTERLINE OF EVANS AVENUE;

THENCE SOUTH ALONG SAID CENTERLINE OF EVANS AVENUE TO THE WESTERLY EXTENSION OF THE SOUTH LINE OF LOT 4 IN GEORGE B. UPP'S SUBDIVISION OF LOTS 35 TO 38 IN THE SUBDIVISION OF LOTS 1 & 2 IN STONE & MCGLASHAN'S SUBDIVISION OF THE NORTH HALF OF THE NORTH HALF OF THE NORTH HALF OF SECTION 10 AFORESAID;

THENCE EAST ALONG SAID WESTERLY EXTENSION AND THE SOUTH LINE OF LOT 4 IN GEORGE B.

UPP'S SUBDIVISION AND ITS EASTERLY EXTENSION TO THE CENTERLINE OF THE FIRST 16 FOOT WIDE ALLEY WEST OF COTTAGE GROVE AVENUE:

THENCE SOUTH ALONG SAID CENTERLINE TO THE NORTH LINE OF LOT 2 IN ELISHA BAYLEY'S SUBDIVISION:

THENCE WEST ALONG SAID NORTH LINE AND ITS WESTERLY EXTENSION TO THE CENTERLINE OF EVANS AVENUE:

THENCE SOUTH ALONG SAID CENTERLINE TO THE CENTERLINE OF 50TH STREET;

THENCE EAST ALONG SAID CENTERLINE TO THE NORTHERLY EXTENSION OF THE CENTERLINE OF THE FIRST ALLEY WEST OF COTTAGE GROVE AVENUE;

THENCE SOUTH ALONG SAID NORTHERLY EXTENSION AND THE CENTERLINE AND ITS SOUTHERLY EXTENSION TO THE CENTERLINE OF 50TH PLACE;

THENCE WEST ALONG SAID CENTERLINE TO THE WEST LINE OF MATTHEW LAFLIN'S SUBDIVISION;

THENCE SOUTH ON SAID WEST LINE TO THE CENTERLINE OF 51ST STREET;

## Page 1 of 8

### **LEGAL DESCRIPTION - SSA #47**

THENCE CAST ALONG SAID CENTERLINE TO THE CENTERLINE OF COTTAGE GROVE AVENUE;

THENCE NORTH ALONG SAID CENTERLINE TO THE CENTERLINE OF 48TH STREET;

THENCE EAST ALONG SAID CENTERLINE TO THE SOUTHERLY EXTENSION OF THE CENTERLINE OF THE FIRST ALLEY EAST OF COTTAGE GROVE AVENUE:

THENCE NORTH ALONG SAID CENTERLINE TO THE CENTERLINE OF THE FIRST ALLEY SOUTH OF 47TH STREET;

THENCE EAST ALONG SAID CENTERLINE TO THE CENTERLINE OF THE SECOND ALLEY EAST OF COTTAGE GROVE AVENUE;

THENCE SOUTH ALONG SAID CENTERLINE TO THE EXTENSION OF THE SOUTH LINE OF LOT 6 IN THE RESUBDIVISION OF LOTS 1,4,5,8 AND 9 IN BLOCK 2 IN DREXEL AND SMITH'S SUBDIVISION;

THENCE EAST ALONG SAID SOUTH LINE AND ITS EXTENSIONS TO THE CENTERLINE OF DREXEL

**BOULEVARD**;

THENCE NORTH ALONG SAID CENTERLINE TO THE EXTENSION OF THE SOUTH LINE OF THE FIRST ALLEY SOUTH OF 47TH STREET:

THENCE EAST ALONG SAID EXTENSION AND SAID SOUTH LINE TO A LINE 75 FEET EAST OF THE EAST LINE OF INGLESIDE AVENUE;

THENCE NORTH ALONG SAID LINE TO THE NORTH LINE OF SAID ALLEY;

THENCE EAST ALONG SAID LINE AND ITS EXTENSION TO THE CENTERLINE OF ELLIS AVENUE;

THENCE SOUTH ALONG SAID CENTERLINE OF ELLIS AVENUE TO THE WESTERLY EXTENSION OF THE CENTERLINE OF THE 20 FOOT WIDE ALLEY SOUTH OF 47TH STREET;

THENCE EAST ALONG SAID WESTERLY EXTENSION AND THE CENTERLINE OF THE 20 FOOT WIDE ALLEY SOUTH OF 47TH STREET TO THE SOUTHERLY EXTENSION OF THE EAST LINE OF LOT 3 IN JOHN MIDDLETON'S SUBDIVISION OF LOTS 1, 4 & THE NORTH HALF OF LOT 5 OF BLOCK 11 AND LOTS 1 TO 5 IN JNO. WOODBRIDGE JR'S r SUBDIVISION OF PART OF BLOCK 11 OF LYMAN, LARNED & WOODBRIDGE'S SUBDIVISION IN SECTION 11 AFORESAID:

## Page 2 of 8

#### LEGAL DESCRIPTION - SSA #47

THENCE NORTH ALONG SAID SOUTHERLY EXTENSION AND THE EAST LINE OF LOT 3 IN JOHN MIDDLETON'S SUBDIVISION TO THE SOUTH LINE OF 47TH STREET;

THENCE EAST ALONG SAID SOUTH LINE TO THE EAST LINE OF KENNICOTT PLACE RESUBDIVISION;

THENCE SOUTH ALONG SAID EAST LINE OF KENNICOTT PLACE RESUBDIVISION TO THE NORTH LINE OF THE SOUTH HALF OF LOT 19 IN YOUNG TRUSTEE'S SUBDIVISION;

THENCE EAST ALONG SAID NORTH LINE OF THE SOUTH HALF OF LOT 19 IN YOUNG TRUSTEE'S SUBDIVISION AND ITS EASTERLY EXTENSION TO THE CENTERLINE OF KIMBARK AVENUE;

THENCE SOUTH ALONG SAID CENTERLINE OF KIMBARK AVENUE TO THE EXTENSION OF THE NORTH LINE OF THE 20 FOOT WIDE ALLEY LYING NORTH OF LOT 7 IN YOUNG TRUSTEE'S SUBDIVISION;

THENCE EAST ALONG SAID NORTH LINE OF THE 20 FOOT WIDE ALLEY LYING NORTH OF LOT 7 AND

ITS EASTERLY EXTENSION TO THE SOUTHERLY EXTENSION OF THE WEST LINE OF J.P. TAYLOR'S SUBDIVISION:

THENCE NORTH ALONG SAID SOUTHERLY EXTENSION OF THE WEST LINE OF J.P. TAYLOR'S SUBDIVISION TO THE SOUTH LINE THEREOF;

THENCE EAST ALONG SAID SOUTH LINE OF J.P. TAYLOR'S SUBDIVISION TO THE CENTERLINE OF KENWOOD AVENUE;

THENCE SOUTH ALONG SAID CENTERLINE OF KENWOOD AVENUE TO THE EASTERLY EXTENSION OF THE 20 FOOT PUBLIC RIGHT OF WAY AS OPENED BY ORDINANCE PASSED JUNE 7, 1978 AND RECORDED AUGUST 23, 1978 AS DOCUMENT 24596490;

THENCE EAST ALONG SAID EASTERLY EXTENSION OF THE NORTH LINE OF THE 20 FOOT PUBLIC RIGHT OF WAY AS OPENED BY ORDINANCE TO THE WEST LINE OF W.B. PIERCE'S SUBDIVISION OF BLOCK 2 IN LYMAN, LAMED & WOODBRIDGE'S SUBDIVISION IN SECTION 11 AFORESAID;

THENCE NORTH ALONG SAID WEST LINE OF W.B. PIERCE'S SUBDIVISION AND ITS NORTHERLY EXTENSION TO THE CENTERLINE OF 47TH STREET:

THENCE EAST ALONG SAID CENTERLINE TO THE WEST LINE OF THE ILLINOIS CENTRAL RAILROAD:

THENCE NORTHERLY ALONG SAID LINE TO THE SOUTH LINE OF THE NORTH 12.5 FEET OF LOT 8 IN SHERMAN'S RESUBDIVISION;

Page 3 of 8

#### **LEGAL DESCRIPTION - SSA #47**

THENCE SOUTHWESTERLY ALONG SAID LINE AND ITS EXTENSION TO THE CENTERLINE OF LAKE PARK AVENUE:

THENCE NORTHWESTERLY ALONG SAID CENTERLINE TO THE EXTENSION OF THE SOUTH LINE OF WAITE'S SUBDIVISION:

THENCE SOUTHWESTERLY ALONG SAID LINE AND ITS EXTENSION TO THE WEST LINE OF SAID SUBDIVISION:

THENCE NORTHWESTERLY ALONG SAID LINE AND ITS EXTENSION TO THE CENTERLINE OF THE FIRST ALLEY NORTH OF 47TH STREET;

THENCE WESTERLY ALONG SAID CENTERLINE AND ITS WESTERLY EXTENSION TO THE CENTERLINE OF WOODLAWN AVENUE:

THENCE SOUTH ALONG SAID CENTERLINE TO A LINE 110.8 FEET NORTH OF THE NORTH LINE OF 47TH STREET:

THENCE WEST ALONG SAID LINE 140 FEET;

THENCE NORTH ALONG A LINE 140 FEET WEST OF THE CENTERLINE OF WOODLAWN AVENUE TO A LINE 7.8 FEET NORTH OF THE SOUTH LINE OF LOT 2 IN CHARLES HITCHCOCK'S SUBDIVISION:

THENCE WEST ALONG SAID LINE TO THE WEST LINE OF SAID LOT 2;

THENCE NORTH ALONG SAID WEST LINE OF LOT 2 AND LOT 1 TO THE NORTH LINE OF CHARLES HITCHCOCK'S SUBDIVISION:

THENCE WEST ALONG SAID NORTH LINE AND ITS WESTERLY EXTENSION TO THE CENTERLINE OF GREENWOOD AVENUE:

THENCE SOUTH ALONG SAID CENTERLINE TO THE EASTERLY EXTENSION OF THE CENTERLINE OF THE FIRST ALLEY NORTH OF 47TH STREET;

THENCE WEST ALONG SAID EASTERLY EXTENSION AND THE CENTERLINE AND ITS WESTERLY EXTENSION TO THE CENTERLINE OF ELLIS AVENUE;

THENCE SOUTH ALONG SAID CENTERLINE TO THE NORTH LINE OF 47TH STREET:

THENCE WEST ALONG SAID NORTH LINE TO THE SOUTHERLY EXTENSION OF THE CENTERLINE OF AN ALLEY LYING WEST OF AND ADJOINING R.P. LAYTON'S RESUBDIVISION, SAID ALLEY SINCE VACATED;

Page 4 of 8

#### **LEGAL DESCRIPTION - SSA #47**

THENCE NORTH ALONG SAID SOUTHERLY EXTENSION AND THE CENTERLINE TO THE EASTERLY EXTENSION OF THE NORTH LINE OF LOT 4 IN CLARKE AND LAYTON'S SUBDIVISION:

THENCE WEST ALONG SAID NORTH LINE AND ITS WESTERLY EXTENSION TO THE CENTERLINE OF DREXEL BOULEVARD;

THENCE SOUTH ALONG SAID CENTERLINE TO THE EXTENSION OF THE SOUTH LINE OF THE

NORTH 5 FEET OF LOT 10 IN THE RESUBDIVISION OF BLOCK 7 IN WALKER AND STINSON'S SUBDIVISION:

THENCE WEST ALONG SAID LINE AND ITS WESTERLY EXTENSION TO THE CENTERLINE OF THE FIRST ALLEY WEST OF DREXEL BOULEVARD:

THENCE NORTH ALONG SAID CENTERLINE TO A LINE 202.60 FEET NORTH OF THE NORTH LINE OF 47TH STREET:

THENCE WEST ALONG SAID LINE TO THE CENTERLINE OF THE FIRST ALLEY EAST OF COTTAGE GROVE AVENUE:

THENCE NORTH ALONG SAID CENTERLINE AND ITS NORTHERLY EXTENSION TO THE CENTERLINE OF45TH STREET:

THENCE EAST ALONG SAID CENTERLINE OF 45TH STREET TO THE EXTENSION OF THE CENTERLINE OF THE FIRST ALLEY WEST OF DREXEL BOULEVARD:

THENCE NORTH ALONG SAID CENTERLINE AND ITS EXTENSION TO THE CENTERLINE OF THE FIRST ALLEY NORTH OF 45TH STREET;

THENCE WEST ALONG SAID CENTERLINE TO THE CENTERLINE OF THE FIRST ALLEY EAST OF COTTAGE GROVE AVENUE IN ROBERT H. LAW'S SUBDIVISION;

THENCE NORTH ALONG SAID CENTERLINE TO THE EXTENSION OF THE NORTH LINE OF LOT 1 IN ROBERT H. LAW'S SUBDIVISION OF LOTS 5 TO 10 IN BLOCK 3 OF WALKER AND STINSON'S SUBDIVISION;

THENCE EAST ALONG SAID EXTENSION AND THE NORTH LINE OF LOT IN ROBERT H. LAW'S SUBDIVISION TO THE CENTERLINE OF THE FIRST 20.44 FOOT WIDE ALLEY WEST OF DREXEL BOULEVARD;

THENCE NORTH ALONG SAID CENTERLINE AND ITS EXTENSION TO THE CENTERLINE OF 44TH STREET;

Page 5 of 8

## **LEGAL DESCRIPTION - SSA #47**

THENCE WEST ALONG SAID CENTERLINE TO THE SOUTHERLY EXTENSION OF THE CENTERLINE OF THE FIRST ALLEY EAST OF COTTAGE GROVE AVENUE IN TYLER'S SUBDIVISION:

THENCE NORTH ALONG SAID CENTERLINE AND ITS EXTENSION TOTHE CENTERLINE OF 42ND PLACE:

THENCE WEST ALONG SAID CENTERLINE TO THE SOUTHERLY EXTENSION OF THE CENTERLINE OF THE FIRST ALLEY EAST OF COTTAGE GROVE AVENUE (VACATED);

THENCE NORTH ALONG SAID CENTERLINE AND ITS EXTENSION TO THE CENTERLINE OF BOWEN AVENUE;

THENCE WEST ALONG SAID CENTERLINE TO THE EAST LINE OF COTTAGE GROVE AVENUE:

THENCE NORTH ALONG SAID EAST LINE OF COTTAGE GROVE AVENUE TO THE EASTERLY EXTENSION OF THE CENTERLINE OF THE FIRST 10 FOOT WIDE ALLEY NORTH OF 40TH STREET IN BLOCK 4 IN CLEAVERVILLE ADDITION;

THENCE WEST ALONG SAID EXTENSION AND THE CENTERLINE OF THE FIRST 10 FOOT WIDE ALLEY NORTH OF 40TH STREET TO THE EAST LINE OF THE FIRST 14 FOOT WIDE ALLEY NORTH OF 40TH STREET IN BLOCK 4 IN CLEAVERVILLE AFORESAID;

THENCE NORTH ALONG SAID EAST LINE OF THE FIRST 14 FOOT WIDE ALLEY NORTH OF 40TH STREET TO THE CENTERLINE THEREOF: .

THENCE WEST ALONG SAID CENTERLINE OF THE FIRST 14 FOOT WIDE ALLEY NORTH OF 40TH STREET TO A LINE 175 FEET WEST OF THE WEST LINE OF COTTAGE GROVE AVENUE;

THENCE SOUTH ALONG SAID LINE TO THE CENTERLINE OF 41ST STREET:

THENCE EAST ALONG SAID CENTERLINE TO THE WEST LINE OF MCKEEVER AND BROWN'S SUBDIVISION:

THENCE SOUTH ALONG SAID WEST LINE TO THE NORTH LINE OF THE CHICAGO TRANSIT AUTHORITY RAILROAD RIGHT OF WAY:

THENCE EAST ALONG SAID NORTH LINE TO THE CENTERLINE OF COTTAGE GROVE AVENUE;

THENCE SOUTH ALONG SAID CENTERLINE TO THE SOUTH LINE OF THE CHICAGO TRANSIT AUTHORITY RAILROAD RIGHT OF WAY;

Page 6 of 8

**LEGAL DESCRIPTION - SSA #47** 

THENCE WEST ALONG SAID SOUTH LINE OF THE CHICAGO TRANSIT AUTHORITY RAILROAD RIGHT OF WAY TO THE WEST LINE OF THE EAST 24 FEET 8.5 INCHES OF LOT 38 IN DOBBIN'S SUBDIVISION;

THENCE SOUTH ALONG SAID WEST LINE OF THE EAST 24 FEET 8.5 INCHES OF LOT 38 IN DOBBIN'S SUBDIVISION AND ITS EXTENSION TO THE CENTERLINE OF BOWEN AVENUE:

THENCE EAST ALONG SAID CENTERLINE TO THE NORTHERLY EXTENSION OF THE CENTERLINE OF THE FIRST ALLEY WEST OF COTTAGE GROVE AVENUE;

THENCE SOUTH ALONG SAID CENTERLINE AND ITS EXTENSION TO THE CENTERLINE OF 42ND STREET;

THENCE WEST ALONG SAID CENTERLINE TO THE NORTHERLY EXTENSION OF THE CENTERLINE OF THE FIRST ALLEY EAST OF LANGLEY AVENUE;

THENCE SOUTH ALONG SAID CENTERLINE AND ITS EXTENSION TO THE CENTERLINE OF 43RD STREET;

THENCE EAST ALONG SAID CENTERLINE TO THE CENTERLINE OF EVANS AVENUE:

THENCE SOUTH ALONG SAID CENTERLINE TO THE WESTERLY EXTENSION OF THE CENTERLINE OF THE FIRST ALLEY SOUTH OF 43RD STREET AND EAST OF EVANS AVENUE:

THENCE EAST ALONG SAID CENTERLINE AND ITS EXTENSION TO THE CENTERLINE OF THE FIRST ALLEY WEST OF COTTAGE GROVE AVENUE:

THENCE SOUTH ALONG SAID CENTERLINE AND ITS EXTENSION TO A LINE 25 FEET NORTH OF THE SOUTH LINE OF LOT 8 IN BLOCK 1 OF SALTONSTALL AND RUSSELL'S SUBDIVISION:

THENCE EAST TO THE WEST LINE OF SAID LOT 8 IN BLOCK 1 IN SALTONSTALL AND RUSSELL'S SUBDIVISION;

THENCE SOUTH ALONG SAID WEST LINE OF LOT 8 IN BLOCK 1 IN SALTONSTALL AND RUSSELL'S SUBDIVISION TO THE CENTERLINE OF THE FIRST ALLEY NORTH OF 44TH STREET:

THENCE WEST ALONG SAID CENTERLINE TO THE CENTERLINE OF THE ALLEY LYING EAST OF LOT 7 IN WARNER'S SUBDIVISION;

Page 7 of 8

**LEGAL DESCRIPTION - SSA #47** 

THENCE SOUTH ALONG SAID CENTERLINE TO THE CENTERLINE OF 44TH STREET;

THENCE WEST ALONG SAID CENTERLINE TO THE CENTERLINE OF EVANS AVENUE;

THENCE SOUTH ALONG SAID CENTERLINE TO THE WESTERLY EXTENSION OF THE SOUTH LINE OF CIRCUIT COURT PARTITION OF LOT 1 OF FORRESTVILLE SUBDIVISION:

THENCE EAST ALONG SAID SOUTH LINE OF CIRCUIT COURT PARTITION AND ITS EXTENSION TO THE CENTERLINE OF THE FIRST VACATED ALLEY WEST OF COTTAGE GROVE AVENUE:

THENCE SOUTH ALONG SAID CENTERLINE TO THE CENTERLINE OF THE ALLEY LYING NORTH OF LOTS 8 TO 10 OF D. B. SCULLY'S SUBDIVISION;

THENCE EAST ALONG SAID CENTERLINE TO THE CENTERLINE OF THE ALLEY, SAID ALLEY BEING THE FIRST ALLEY WEST OF COTTAGE GROVE AVENUE:

THENCE SOUTH ALONG SAID CENTERLINE TO THE CENTERLINE OF THE FIRST ALLEY NORTH OF 47TH STREET;

THENCE WEST ALONG SAID CENTERLINE TO THE EAST LINE OF ORIGINAL CHAMPLAIN AVENUE;

THENCE NORTH ALONG SAID LINE TO THE CENTERLINE OF 46TH STREET;

THENCE WEST TO THE CENTERLINE OF THE ORIGINAL CHAMPLAIN AVENUE;

THENCE SOUTH ALONG SAID CENTERLINE TO THE EASTERLY EXTENSION OF THE CENTERLINE OF THE FIRST ALLEY NORTH OF 47TH STREET;

THENCE WEST ALONG SAID CENTERLINE AND ITS EXTENSION TO THE CENTERLINE OF ST. LAWRENCE AVENUE;

THENCE SOUTH ALONG SAID CENTERLINE TO THE CENTERLINE OF 47TH STREET AND THE POINT OF BEGINNING,

ALL IN THE CITY OF CHICAGO, COOK COUNTY, ILLINOIS.

**EXHIBIT 2 Map** 

See attached.

## Cottage Grove - 47th St SSA #47

**NORTH** 

EXHIBIT 3 Permanent Index Numbers See attached pages.

8

## 2017SSA47-Extension Enlarge Ord.doc

## PIN LIST - SSA #47

20021110010000	20021110020000	20021110030000	20021120190000	20021190010000
20021190020000	20021190030000	20021190040000	20021190050000	20021190060000
20021190300000	20023000010000	20023000020000	20023000050000	20023000060000
20023000070000	20023000080000	20023000090000	20023000100000	20023000110000
20023000120000	20023000130000	20023000340000	20023000360000	20023050010000
20023050020000	20023050030000	20023050040000	20023050050000	20023050060000
20023050070000	20023110010000	20023110020000	20023110030000	20023110040000
20023110050000	20023110060000	20023110070000	20023110080000	20023110090000
20023150010000	20023150020000	20023150030000	20023150040000	20023150050000
20023150060000				
20023150210000	20023150220000	20023160090000	20023160160000	20023160240000
20023170130000	20023170140000	20023170240000	20023170250000	20023170260000
20023170321001	20023170321002	20023170321003	20023170321004	20023170321005
20023170321006	20023170571001	20023170571002	20023170571003	20023170571004
20023170571005	20023170571006	20023170571007	20023170571008	20023170571009
20023180080000	20023180090000	20023180100000	20023180110000	20023180130000
20023180270000	20023180370000	20023180540000	20023180770000	20023180780000
20023180790000	20023180800000	20023180810000	20023180820000	20024030200000
20024030210000	20024030220000	20024030230000	20024030240000	20024030260000
20024030300000				
20024030350000	20024030360000	20024030370000	20024030380000	20024030390000
20024030400000	20024030410000	20024030420000	20024030430000	20024030440000
20024030450000	20024030530000	20024030550000	20024030700000	20024050550000
20024050560000	20024050570000	20032080340000	20032080350000	20032080360000
20032080370000	20032080380000	20032110260000	20032110270000	20032110280000
20032110290000	20032110300000	20032110310000	20032110320000	20032110330000
20032110340000	20032110410000	20032110420000	20032110430000	20032110440000
20032110581001	20032110581002	20032110581003	20032110581004	20032110581005
20032110581006	20032110581007	20032110581008	20032110581009	20032110581010
20032110581011				
20032110581012	20032190430000	20032190440000	20032190450000	20032190460000
20032190470000	20032190480000"	20032260240000	20032260250000	20032260260000
20032260270000	20032260280000	20032260290000	20032260300000	20032260320000
20032260330000	20032260340000	20032260370000	20032260380000	20032260390000
20032260400000	20032260410000	20032260420000	20032260430000	20032260440000
20032260450000	20032260460000	20032260470000	20032260480000	20032260490000

File #: O2017-8416, V	ersion: 1			
20032260500000	20032260510000	20032260570000	20032260580000	20032260590000
20032270010000	20032270060000	20032270070000	20032270080000	20032270110000
20032270120000	20032270130000	20032270140000	20032270150000	20032270160000
20032270170000				
20032270180000	20032270190000	20032270200000	20032270210000	20032270260000
20032270270000	20032270310000	20032270320000	20032270330000	20032270340000
20032270350000	20032270360000	20032270390000	20032270400000	20032270410000
20032270420000	20032270430000	20032270440000	20032270451001	20032270451002
20032270451003	20032270451004	20032270451005	20032270451006	20032270451007
20032270451008	20032270451009	20032270451010	20032270451011	20032270451012
20032270451013	20032270451014	20032270451015	20032270451016	20032270451017
20032270451018	20032270460000	20034060010000	20034060020000	20034060030000

20034060120000

20034060270000

20034060290000

1 of 2

20034060110000

## PIN LIST - SSA #47

20034060310000
20034060350000
20034060360000
20034060370000
20034060380000
20034060390000
20034060400000
20034060410000
20034060420000
20034130010000
20034130040000
20034130420000
20034130430000
20034130440000
20034130470000
20034130480000
20034200220000
20034200230000.
20034200240000
20034200250000
20034200270000
20034200280000
20034200290000
20034200310000
20034200320000
20034200330000

20034060040000

20034060300000

File #: O2017-8416, Ve	ersion: 1			
20034200340000				
20034200350000				
20034200360000				
20034200380000				
20034200390000				
20034200411001				
20034200411002				
20034200411003				
20034200411004				
20034250260000				
20034250270000				
20034250280000				
20034250290000				
20034250300000				
20034250310000				
20034250320000				
20034260350000				
20034260360000				
20034260370000				
20034260380000				
20034260390000	20034260400000	20034260440000	20034270310000	20034270320000
20034270330000	20034270340000	20034270350000	20034270370000	20034270380000
20034280140000	20034280150000	20034280160000	20034280170000	20034280180000
20034280190000	20034280200000	20034280260000	20034280270000	20034280280000
20034280290000	20034280300000	20034280310000	20102030010000	20102030020000
20102030030000	20102030040000	20102030050000	20102030060000	20102040020000
20102040030000	20102040040000	20102040571001	20102040571002	20102040571003
20102040571004	20102040571005	20102040571006	20102040571007	20102040571008
20102040571009	20102040571010	20102040571011	20102040571012	20102040571013
20102040571014				
20102040571015				
20102040571016				
20102040571017				
20102040571018				
20102040571019				
20102040571020				
20102040571021				
20102040571022 20102040571023				
20102040571023				
20102040571024				
20102040571025				
20102040571026				
20102040571027				
20102040371028				
20102050330000				
20102060210000				

File #: O2017-8416, Ve	ersion: 1			
20102060240000				
20102060250000				
20102060260000				
20102060270000				
20102060280000				
20102060290000				
20102060300000				
20102060310000				
20102060330000				
20102140030000				
20102140040000				
20102140060000				
20102140090000				
20102140100000				
20102140110000				
20102140120000				
20102140130000				
20102140160000				
20102140170000,	,			
20102140180000				
20102140190000				
20102140201001				
20102140201002				
20102140201003				
20102140201004				
20102140201005				
20102140201006				
20102140210000				
20102140270000	0010014000000	0010014000000	00100140010000	0010014000000
20102140280000	20102140290000	20102140300000	20102140310000	20102140320000
20102140330000	20102140340000	20102140350000	20102210020000	20102210030000
20102260490000	20102320110000	20102320120000	20102320230000	20102320240000
20111000010000	20111000050000	20111000150000	20111000160000	20111000170000
20111000180000	20111000190000	20111000200000	20111000210000	20111000400000
20111000410000	20111000490000	20111010260000	20112010540000	20112010550000
20112010560000 20023050080000	20112020410000 20023050090000	20112020430000 20023050100000	20111030280000 20023050110000	20112010590000 20023050120000
20023050080000	20023050090000	20023050100000	20023030110000	20023050120000
	20023030200000	20032130340000	20032130330000	20032130300000
20032150390000				

2 of 2

20111030300000 20112010570000 20112010580000

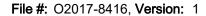


EXHIBIT 4 Public Hearing Notice See attached pages.

1

QUAD COMMUNITIES DEVELOPMENT CORPORATION SSA 4/ py 1 of 7 SSA 47 pg 1 of 2 883.20 1

ADORDERNUMBER. 000104 1882-01

Cook

PO NUMBER AMOUNT NO OF AFFIDAVITS

## Chicago Sun-Times Certificate of Publication

State of Illinois - County of

Chicago Sun-Times, does hereby certify it has published the attached advertisments in Ihe following secular newspapers All newspapers meet Illinois Compiled Statue requirements for publication of Notices per Chapter 715 ILCS 5/0.01 et seq R.S. 1874. P728 Sec 1, EFF. July 1, 1874. Amended by Laws 1959, P1494, EFE. July 17, 1959. Formerly III Rev Stat 1991, CH100, PI.

Note: Notice appeared in the following checked positions.

PUBLICATION DATE(S): 10/23/2017

Chicago Sun-Times

IN WITNESS WFJEREOFT the undersigned, being duly authorized, has caused this Certificate to be signed

OFFICIAL SEAL JENNIFER M STREFF NOTARY PUBLIC - STATE OF ILLINOIS MY COMMISSION EXPIRES:02/26/19

QUAD COMMUNITIES DEVELOPMENT CORPORATION 4210 S BERKELEY AVENUE CHICAGO. IL 60653 Mary Lou Davis Account Manager - Public Legal Notices

This 23rd Day of October 2017 A D.

ICLASSIFIEDS 312.321.2345

Z 2? cH. a>a>CO o

k \*5

Dyne Cremitine in Pinero" at the City Carol of the City - Chrospo list toruptr certin metters wit, result ID an area w.m. if of Citigo from and designated in Spidl" Serime Area Nuclea- <a href="http://nuclea-> 47 and in" serimition if City of Citigo Speed Servial Are) Number 47 (in enlingt me "Arra") (i) Illivating certain locus server". In the Area dustrict from the april local server and in the april local server and in the service of the contract of the c

Area, with moh entry small be a "term" prouder" pursuant to a ""husee contract." fiton as defend Special Service Area Tai Law. 24 ICS 202(V77 S a \_\_ as amended from lend to line.
File Service Into Io be toward allowed from the Use properly inhalded mith fair Area for the promotion of a Special Service of the of deeded to use visit on three-ofcers (Fire equalled nearons of unable purplety within the Area the proposed amount of the Lui lawy run Special Service In Layes

Insportant Hamm'our/businessed

The depression of Hamm'our/businessed

The depression of the College Cord Avenue is in Fall with Street or the nort in Seal And along out 47th Street i man Bod.L Lake Park Avenue on the tot in South S La-Toros Aven jo on the wart At the public riting any Inmediat person, including all person evening issuers read processor budged with the person of the day of the development budged with the public riting any Inmediated person, including all person evening issuers read processor budged with the person of the day of the development budged with the public riting any Inmediated person, including all person evening issuers read processor budged with the person of the day of the day of the person of the first person of the first person of the day of the day of the person of the day of the Serrose as in authority and the person of the day of th

position agreed by all eVU Rily-one personal (61%) of Cite Seconst rescoing Milhin Dav boundarmer Area and by millits fill-frome personal p N of the utilisement industed n-eff-n the poundarm of the Area objecting to (1) the emergement of the boundarm of the original becard invitive area in the Area white industry the discontinual contracts and in the area objecting to (1) the emergement of the boundarm of the original becard invitive area in the Area white personal contracts are not preciously the discontinual contracts area of the discontinual contracts are not preciously the discontinual contracts are not preci

try order of the Cky Counci of tht CJty of OvcagD. (left County. line

HHICH NATIN ALONG TAU < KET TO INI-COMPLINE, OF THE 10 SHO ALLEY. THE CEPTISHACKGRALIZON-COIS (COTTING WE 10 THE CERTIFICANCE OF THE SATE OF COIL OF A VENUE. HERICE SOUTH ACCUS SAD CHRENTO OF HILE SAYSICA 10 THIT. WESTERLY UTNISON OF HIC PRINT CHRENT OF THE SOUTHERLY EXTRISION OF THE EAST FE OF LOT 3 & 1 JOHN INDOLERNIA SUBLANSION OF LOIS 1.4 1 HE NORTH HAW OF 10T 5 OF BLOCK II AM) < 078 | TO 5 II JOY WOODSRIGGE JRS SIRREMISION OF CART OF 81 COX 11 OF LYMAN LARKED | WOODSRIGGES

MUNCE FAST ALONG SAO SOUTH LIME TO THE FAST LIKE OF KFKNEOTT PIAO-ITESUBDIMSION

THENCE NORTH ALONG SAID SOUTHERLY EXTENSION OF THE WEST IMP OF JUN TATION'S SUBON-SDU THE SOUTHLINETHE

CE EAST AI ONG SAID SOUTH LIKE OF J ! TAYLOR'S SUODMSUN tO THE CENTERLUJE OF KENWOOD AYLNUE,

THENCE SOUTH ALONG AND ON-HITMER OF EXEMPOOD ANYMORE TO THE EASTERLY EXCHANGION OF THE 2D FROM REG. FINITH OF WAY AS OF HIND BY CHIGANOF, PASSED JUIE T 1978 AND RECORDED AUGUST 22,1978/ASDOCUMEN 3498940-THENCE PAST AI ONG AND EASTERLY EXTENSION OF TIX HOWHEN IN OF THE X-TOTAL PLANS OF THE STATE OF THE YEAR OF THE YEA

THENCE EAST ALONG SAC CENTIRUU: TO IHE WEST LIKE OF IHE 1UNOS CENTRAL PIAUUAO, THE SOLITH LINE OF THE NOITH 12 8 6 6 OF LOT B.

THENCE SOUTH WES INLY ALONG SAID IKE AND ITS EXTENSION 10 THE CEHIF, PLIKE OF LAKE PARK AVENUE, THENCE NORTHWESTERLY ALONG SAID CEPITERLINE TO THE EXTENSION OF THE SOUTH UNE OF WAITE-S

THENCE SOLITHMESTEK ALONG SAD LIE AU) TIS ETJEICSON ID THE WEST LIKE OF SAD SUB"M"NIK;
THENCE NORTH ALONG SAD CENTERLIN WO 85 EXEMOV. 10 TA CEUTERINE OF 45 NO PLACE HINCE WEST ALONG SAD CENTERINE. TO THE SOLITIERTY EJILLISTIN OF THE CENTER IN OTDEHHIS ALLEY AST OF CATAGE GROVE AVENUE "AVCATED!

HE NCF NORTH ALONG SAID CHITERLINE AND IS EXTENTION TO INICENTERHINE OF FLOWEN AVENUE THENCE WEST ALONG SAO CENTERINE TO THE EAST LIKE OF COTTAGE GRIVE AVENUE THENCE AND IS EAST LIKE OF COTTAGE GROVE AVENUE TO INICASTE R

THENCE WAIT ALONG SAID EXTENSION AND THE CENTERLINE OF THE PIPER 10 FOOT WIDE ALD LAWTH OF ADTX STREET TO THE EAST LINT OT THE HIRST 14 FOOT WIDE ALLEY KOETTH OF ADIX STREET HIS ICLUSTRATION.

FOOT WILY ALL BY NORTH OF THE STATE TO

THENCE SOUTH ALONG SAID UNE TO THE CENTIRUNE OF 418I STHEE! THENCE EAST ALONG SAD CENTERUNE10 IHE WEST LIKE OF UCKEIVER AND BIOWH'S SUBD

E EAST ALONG SAID WORTH LINE TO THE CIKIERLINE OF COTTAGF GICIAL A

ICE SOUTH ALONG SAJO CENTERLINE AND RS EXTENSON TO THE CENTI 16 MF OF 42ND STREET

TKFJICF SOUTH ALONG SAID CENIERUNE AA'D ITS EXTENSON TO THE CENTERLINE OF 43(10 STREET IHENCE EAST ALONG SAID CENTERUNE TO IHE CENTERLINE OF EVANS AVI



AT TH INTERECTION OF THE CENTRELIMES OF ATTH STREET AM) SI LAWRENCE AVENUE, BLING ABO THE KORNINGS COMP OF THE EAST HALF OF THE INCRITICAST QUAITTEH OF SECTION IS AFCICESALD;
THENCE SOUTH ALONG THE CENTRIFICE OF ST LAWRENCE AVENUE TO THE WESTERLY EXTENSION OF TO CENTRELIMENT FIRST ALLEY SOUTH OF 4TH STREET.
HENCE SOUTH ALONG THE CENTRIFICE AVENUE, TO THE WESTERLY EXTENSION TO THE CONTRIBUTION OF THE CON

THENCE SOLITH ALONG SATO CENTERUNE TO THE LOTTIFURE OF LOT IN EURIS A MALETS SUB-BOOK. THENCE WEST ALONG SAC NORTH LINE AND ITS WESTERLT EXTENDED SOLITH ALONG SAD CENTERUNE TO THE CENTERUNE OF SOTH STREET,
THOSE SOLITH ALONG SAD CRIMET TO THOTHAIL SCHOOL OF THE CENTERUNE OF IN WOT
ALLY WEST OF OUT ONE CONTINUE OF CHIME OF SOTH STREET,

HENCE SOUTH ALONG SAID NOITHEFUT EXTENSION AND THE CEMERLIM AND (TS SOJIHERLY EXTENSION 10 THE CENTERLIHE OF SOTH PLACE;

THENCE SOUTH ON SAD WEST LIME TO THE CSITEIUNEOF SISTSTREET.
THENCE CAST ALONG SAO CENTEFLIMETO THE GITTERUNE OF COTTAIZ GRIME AUDIUE;

THENCE LIGHTH ALONG SAID CENTERLM TO THE CENTERLIKE OF 48TH STREET.

THENCE EAST ALONG SAID CENTERLIKE TO THE SOUTHERLY EXTESS
ALLEY EAST OF COTTAGE GROVE AWAIUE,

F AST OF COTTAGE GROVE ANALIE, ICE DACTH ALONG SATO CENTERNE TO THE CENTENIE OF HIE FOIST AUFY SOUTH OF 47TH STREET; ICE BAST ALONG SAID CENTRAL TO THE CHIERRIES OF THE SECOND ALLEY BAST OF COTTAGE GROVE AYEAUE; ICE SOUTH ALONG SAID CENTERLINE TO THE EXTENSION OF THE SOUTH LINE OF LOT 8 W TIC KSUBONECI OF LOIS 1.445 AUO 8 W BLOCK 2 H OREXELAND SMITHS 9"WTCJCH,

ITHENICE WEST ALONG SAC LIKE 10 THE WIST UNE OF SAID LOT 2; THENICE NORTH ALONG SATO WEST UIKE OF LOT 2 AND LOT 1 TO I IT BOOTH LIHE OF CIVIUS HICHCOCKE

HEXCE WEST A10NG SAID NORTH LINE AND ITS WESTERLY EXTENSION TO THE ONTTEILKE OF GREENWOOD AVENUE, THENCE SOUTH ALONG SAID CENTERLINE TO KE EASTERLY EXTENSION OF THE CENTERLINE OF THE FRST ALLEY NORTH OF 47TH STRE

THENCE WAST ALONG SAD EASTERLY EXTENSON AND THE CENTERLM AND ITS WESIERLY EXCEMSON TO THE GENUA KE OF ELLIS AVENUE: THENCE SOUTH ALONG SAIDCENTERLIBE ID THE NORTH UNE OF 47TH STREET;

THENCE NORTH ALONG SINO SOUTHERNY EXTENSION AND TIC CENTERLIE TO THE EASTERLY EXTERSION OF THE NORTH LIME OF LOT 4 H CLAIM AND LAYTOVS SUCK THENCE WEST ALONG SAID NORTH LINE AND ITS WESTERLY EXTENSION TO THE CENTERLINE OF DREXEL BOULEVARD:

NCE NORTH ALONG SAIDCXNTERUNE AND ITS EXTENSION TO THE CENTEFUNE OF 44TII STREET,

THENCE SOUTH ALONG SM (JENTER) AND TO THE CENTERIAVE OF 4TH STREET THENCE WEST ALONG SAO CENTERLE TO THE CENTER AND SOUTH ALONG FOR CENTER ALONG SAO CENTERLE TO TIC WESTER, EXTENSION OF THE SOUTH ALONG FOR COUNT FARITUM OF LOT 1 OF FORRES MALE SUBONISON; THENCE EAST ALONG SAD CENTERIA

THENCE WEST AIDING SAD CENTERLIE 10 THE EAST LIFE OF ORCHAL CHAMPLAH AVENUE, IHENCE NORTH ALONG SAID LINE TO OF ATTH STREET. THENCE WEST ALONG SAID CENTERLIES AND TISS DICHERION TO THE CENTERPLE OF ST LAWRENCE AVENUE. THENCE SOUTH ALONG MS CHITTERIZE TO THE CENTERIOR OF ATTH STREET, AND IPPOIN OF BEGINNEY.

THENCE BOTH ALLOW US CHINGRAD TO THE CENTENDED 4 FIT IS THE EMPIRITY BY BROWNER.

ALL O'TE CITY OF DEPOSAG, COOK COOKINGT WIDS

THENCE NORTH ALONG SAD CENTRALES AND THIS DITTERISON TO THE CHINERADE OF AND PLACE, THENCE WEST ALONG SAD CENTERLINE TO THE EQUIPMENT EXTENSION OF THE CHITERIAN OF THE FIRST ALLEY EAST OF COTTAGE GROVE AVENUE (VACAIFU).

THENCE NORTH ALONG SAD CENTRALES AND THIS DITTERISON OF THE CENTERLINE OF THE FIRST ALONG SAD CENTERLINE OF THE FIRST ALLEY EAST OF COTTAGE GROVE AVENUE TO THE EASTERLY EXTENSION OF THE CENTERLINE OF THE FIRST TO FOOT WOR ALLEY MATTHEW THE FIRST ALLEY EAST OF COTTAGE GROVE AVENUE TO THE EASTERLY EXTENSION OF THE CENTERLINE OF THE FIRST TO FOOT WOR ALLEY MATTHEW THE FIRST TO THE EAST LINE OF COTTAGE GROVE AVENUE TO THE EASTERLY EXTENSION OF THE CENTERLINE OF THE FIRST TO FOOT WOR ALLEY MATTHEW THE FIRST TO THE EAST LINE OF COTTAGE GROVE AVENUE TO THE EAST LINE OF COTTAGE GROVE AVENUE.

THENCE WEST ALONG SAD EXTENSION AND THE CENTERUNE OF THE FUST 10 FOOT WIDE ALLEY NORTH OF 40TH SIREE! TO THE EAST LIKE OF THE FHST 14 FOOT WOE ALLEY HORNI OF 40TH STREET K BLOCK 4 H 4EAVER/ILLE ANDRES\*\*0.

FOOT WIDE ALLEY NORTH OF 401H STREET 10

IHENCE WEST ALONG SAC CENTERLHE OF THE FIRST 14 FOOTWIDE ALLEY NORTH OF 40TH STREET 10 A LHE 175 FEET WEST OF THE WEST LIME OF COTTAGE GROVE AVENUE, IHENCESOUTIIALONG SAD LINE TO THE CENTEFUC OF 41ST STREET

0001041883-01 SSA 47 pg 2 of 2 0 00 1 QUAD COMMUNITIES DEVELOPMENT CORPORATION SSA 47 pg 2 of 2

Cook

ADORDERNUMBER PO NUMBER AMOUNT NO OF AFFIDAVITS

## Chicago Sun-Times Certificate of Publication

State of Illinois - County of

Chicago Sun-Times, does hereby certify it has published the attached advertisments in the following secular newspapers All newspapers meet Illinois Compiled Statue requirements for publication of Notices per Chapter 715 ILCS 5/0.01 et seq. R.S. 1874. P728 Sec 1. EFF. July 1, 1874 Amended by Laws 1959, P1494, EFF. July 17. 1959. Formerly III. Rev. Stat. 1991, CH 100, PI.

Note: Notice appeared in the following checked positions.

PUBLICATION DATE(S): 10/23/2017

Chicago Sun-Times

Mary Lou Davis Account Manager - Public Legal Notices

This 23rd Day of October 2017 A D.

QUAD COMMUNITIES DEVELOPMENT CORPORATION 4210 S BERKELEY AVENUE CHICAGO, IL 60653

Monday Ociober ?3. ?0TI

CLASSIFIEDS 312.321.2345

f f Q s

-F <

O < tO Q RAILROAD RIGHT OF WAT. [HENCE LAST ALONG SAB KOKIH LWE TO THE CEN1EHJJMF OF COTTAGE GROVE AVEKJE THENCE SOUIH ALONG SAIO CENTERLME TO TIC SOUTH UNE OF THE CHICAGO TIWUS.1 AUTIKIHIJY RALADAD REATT OF WAY!


RALAOJA RIGHT OF WAY:
THENCE WEST ALONG SAID SOUTH LIE OF THE GITTAGO TRANSIT AUTKOWY RAIL ROAD RIGHT 01 WAT TO THE WEST LINE OF THE FAST 24 FEET IS MCHIS OF LOI 39 M DOBBIN 3 SUBOMSOI! RIFUCE SOUTH ALONG SAID WEST IME OF THE FAST 24 FEET 85 INCHES OF IOT 33 IN DOBBINS SUBDIVISION AND HIS EXTENSION 10 THE CONTENTED TO THE ROAD WENUE
THENCE EAST ALONG SAID CENTERLINE TO THE NORTHERLY EXTENSION OF THE IC INTENLIFIC OF HIS CALLING SAID CENTERLINE OF BOWEN AVENUE

INENCE EAST ALLONG SAU CENTERLINE AND ITS EXTENSION TO THE CENTERLINE OF HER STATE WEST OF COTTAGE GROVE AVMINE:
THENCE SOUTH ALDONG SAU CENTERLINE AND ITS EXTENSION TO THE CENTERLINE OF 4/80 STRUTT THENCE WEST ALONG SAU CENTERLINE TO THE CENTERLINE OF THE STATE WEST OF CONTROL OF THE CENTERLINE OF THE STATE WEST OF CONTROL OF THE CENTERLINE OF THE STATE WEST OF CONTROL OF THE CENTERLINE OF EVANS AVENUE.
THENCE SOUTH ALONG SAU CENTERLINE AND ITS EXTENSION TO THE CENTERLINE OF THE STATE WEST OF CANAS AVENUE.
THENCE SOUTH ALONG SAU CENTERLINE AND ITS EXTENSION TO THE CENTERLINE OF THE STATE WEST OF CANAS AVENUE.
THENCE SOUTH ALONG SAU CENTERLINE AND ITS EXTENSION TO THE CENTERLINE OF THE STATE WEST OF CANAS AVENUE.
THENCE SOUTH ALONG SAU CENTERLINE AND ITS EXTENSION TO THE CENTERLINE OF THE STATE WEST OF CANAS AVENUE.
THENCE SOUTH ALONG SAU CENTERLINE AND ITS EXTENSION TO A LINE 25 FEET MORTH OF THE SOUTH THE «LOT 8 H BLOCK 1 ONSALL AND RUSSELL'S SUBMISON

THENCE EAST 10 IHE WESI IME OF SAD LOT # H BLOCK 1 M SAL IONS (ALL AND RUSSILL'S

THENCE EAST 10 INE WESTIME OF SUID OF LOT BY RELOVENT IN SALL DISSIPLE AND AGAILST SUID FOR A SUID OF LOT BY RECEIVE OF THE FIRST ALLEY NORTH OF 44IH STREET THENCE WESI ALONG SAD CENTERLINE ID THE CENTERUNE OF IHE A1IEY LYING EAST OF LOT 7 M WAPO'VE 19 SUISMISDU.
HENCE SOUTH ALONG SAID CENTERLINE TO THE CENTERLINE OF 44IH STR'ET
THENCE WEST ALONG SAD CENTERLINE TO THE CENTERLINE OF EVANS AVENUE,
THENCE WEST ALONG SAD CENTERLINE TO THE CENTERLINE OF EVANS AVENUE,
THENCE SOUTH ALONG SAD CENTERLINE OF POKRESTYLINE SUIDONSON.
THENCE SOUTH ALONG SAD SOUTH UNE OF CROLUTT COURT MATTION AND ITS EXTENSION OF IHE SOUTH UNF OF CINCIIT
COURT MATTION OF LOT 10 FF FROM YEARS OF CONTINUE OF THE ALLEY WIND OF THE CENTERLINE OF THE ALLEY WIND OF COLUTT COURT MATTION OF LOT 10 FF FROM YEARS OF CONTINUE OF THE ALLEY WIND OF THE ALLEY WIND OF COLUTT COURT MATTION OF LOT 10 FF FROM YEARS OF CONTINUE OF THE ALLEY WIND OF THE ALLEY WORTH OF 47TH STREET.
THENCE EAST ALONG SAD CENTERLINE TO THE CENTERLINE OF THE FROM ALLEY WORTH OF 47TH STREET.
THENCE WEST ALONG SAD CENTERLINE TO THE CENTERLINE OF THE FROM ALLEY WORTH OF 47TH STREET.
THENCE WEST ALONG SAD CENTERLINE TO THE CENTERLINE OF THE FROM ALLEY WORTH OF 47TH STREET.
THENCE WEST ALONG SAD CENTERLINE TO THE CENTERLINE OF THE FROM ALLEY WORTH OF 47TH STREET.
THENCE WEST ALONG SAD CENTERLINE TO THE CENTERLINE OF THE FROM ALLEY WORTH OF 47TH STREET.
THENCE WEST ALONG SAD CENTERLINE TO THE CENTERLINE OF THE FROM ALLEY WORTH OF 47TH STREET.
THENCE WEST ALONG SAD CENTERLINE TO THE CENTERLINE OF THE FROM ALLEY WORTH OF 47TH STREET.
THENCE WEST ALONG SAD CENTERLINE TO THE CENTERLINE OF THE FROM ALLEY WORTH OF 47TH STREET.
THENCE WEST ALONG SAD CENTERLINE AND ITS EMPLOYED.

Printed on 4/23/2022 Office of the City Clerk Page 24 of 28



THENCE SOUTH ALONG SAD CENTERLHE TO THE CENTERLHE OF 4HK STAFF I AND THE POINT OF BEGHHHG. ALL H TIE QTY OFORCAGO. COOK COUNTY; BIROS.

narjTainccc icusniij-uv

CS)

'CJ ro:

Open Position? Advertise here.

CaLL 312-321-2345

# **SUN TIMES HonsteR**

EXHIBIT 5 Budget See attached pages.

10

2017SSA47-Extension Enlarge Ord.doc

Exhi A Bud

## Special Service Area #

Quad Communities Development Corporation, NFP

## 2018 BUDGET SUMMARY

Budget and Services Period: January 1, 2018 through December 31, 2018

		•	•	•			
		2017 Levy					
CATEGORY		Collectable Levy	Estimated Loss Collection	Carry Over	TIF Rebate Fund# A71	Estimated Late Collections and Interest	e Total All Sources 2018 Budget
1.00 Customer A	Attraction	\$74,157	\$7,075	<b>\$</b> 0	\$0	<b>\$</b> 0	\$81,232
2.00 Public Way Aesthetics	1	\$135,800	<b>\$</b> 0	\$7,990	<b>\$</b> 0	<b>\$</b> 0	\$143,790
3.00 Sustainabil Public Places	lity and	\$6,897	\$0	\$3,000	\$0	<b>\$</b> 0	\$9,897
4.00 Economic/ Development	Business	\$9,000	<b>\$</b> 0	\$3,500	<b>\$</b> 0	\$2,814	\$15,314
5.00 Safety Prog	grams	\$3,500	<b>\$</b> 0	\$1,500	\$0	<b>\$</b> 0	\$5,000
6.00 SSA Mana	gement	\$29,206	<b>\$</b> 0	<b>\$</b> 0	<b>\$</b> 0	<b>\$</b> 0	\$29,206
7.00 Personnel		\$60,465	<b>\$</b> 0	Pfllfil	\$0	\$0	\$60,465
	Sub-total	\$319,025	\$7,075				
GRAND TOTALS	Levy Total	\$326,100		\$15,990	\$0	\$2,814	\$344,904

#### **LEVY ANALYSIS**

Estimated 2017 EAV \$28,655,951
Authorized Tax Rate Cap: 3.000%
Maximum Potential Levy lim\$859,679
Rate Cap:
Requested 2017 Levy Amou\$326,100
Estimated Tax Rate to Gene1.14%

OFFICE OF THE MAYOR

CITY OF CHICAGO

RAHM EMANUEL MAYOR

November 21, 2017

## TO THE HONORABLE, THE CITY COUNCIL OF THE CITY OF CHICAGO

## Ladies and Gentlemen:

At the request of the Commissioner of Planning and Development, I transmit herewith ordinances authorizing a scope of services, budget and management agreement for various Special Service Areas.

Your favorable consideration of these ordinances will be appreciated.

Very truly yours,

Mayor

CHICAGO December 13, 2017

## To the President and Members of the City Council:

## Your Committee on Finance having had under consideration

An ordinance authorizing (1) the approval of the enlargement of boundaries of the Original Area of Special Service Area Number 47, and the levy of a Services Tax upon the property within the enlarged area; (2) the approval of the Special Services distinct from the Original Special Services; (3) the

File #: O2017-8416, Version: 1		
approval of the extension of the Levy Period for the Levy of the Services Taxes within Special Service Area Number 47; (4) the approval of the 2018 budget; and (5) the approval of the Service Provider Agreement for Special Service Area Number 47.		
02017-8416		
Amount of Levy:		
Having had the same under advisement, begs leave to report and recommend that your Honorable Bod pass the proposed Ordinance Transmitted Herewith		
This recommendation was concurred in by of members of the committee with		

Respectfully submitted

Chairman