

## Office of the City Clerk

City Hall 121 N. LaSalle St. Room 107 Chicago, IL 60602 www.chicityclerk.com

### Legislation Text

File #: SO2018-7759, Version: 1

## **Final for Publication**

#### **ORDINANCE**

BE IT ORDAINED BY THE CITY COUNCIL OF THE CITY OF CHICAGO

SECTION 1: Title 17 of the Municipal Code of Chicago, the Chicago Zoning Ordinance is hereby amended by changing all the Residential Business Planned Development No. 70, As Amended symbols and indications as shown on Map No. I-E in an area bounded by:

The south right-of-way line of East Wacker Drive or the line thereof extended where no street exists; a line 3,095 feet east of the west line of North Michigan Avenue; a line 140 feet south of the north line of East Randolph Street, or the line thereof if extended where no street exists; a line 2,022 feet east of the west line of North Michigan Avenue; the north line of East Randolph Street; the east line of North Stetson Street; the north line of East Lake Street: North Michigan Avenue; the north line of East South Water Street; a line 55.53 feet west of the east line of North Beaubien Court, or the line thereof if extended where no street exists; the south line of the alley next north of and parallel to East South Water Street; the east line of the alley next north of and parallel to East South Water Street, or the line thereof if extended where no alley exists; a line 55.53 feet west of the east line of North Beaubien Court, or the line thereof if extended where no street exists; a line 428.773 feet north of the north line of East South Water Street; a line 19.69 feet west of the east line of north Beaubien Court, or the line thereof if extended where no street exists; a linc468.819 feet north of East South Water Street; and a line 68.43 feet east of the east line of North Beaubien Court, or the line thereof if extended where no street exists; a linc468.819 feet north of East South Water Street; and a line 68.43 feet east of the east line of North Beaubien Court, or the line thereof if extended where no street exists;

to the designation of Residential Business Planned Development No. 70, As Amended 2018, which is hereby established in the area above described, subject to such use and bulk regulations as are set forth in the Plan of Development herewith attached and made a part thereof and to no others.

File #: SO2018-7759, Version: 1

SECTION 2: This Ordinance shall be in force and effect from after its passage. COMMON

ADDRESSES FOR PARCELS I, J, and K/L: 452-500 East Waterside Drive

46168353:1

## Final Publication

for

COMMON ADDRESSES FOR RESIDENTIAL BUSINESS PLANNED DEVELOPMENT NO. 70, AS AMENDED 2018: 115-479 East Wacker Drive, 150-244 North Lake Shore Drive, 200-474 East Randolph Street, 119-125 East Lake Street, 201-23 1 North Michigan Avenue, 200-336 North Stetson Avenue, 15 1-335 North Stetson Avenue, 150-324 North Columbus Drive, 151-323 North Columbus Drive, 150-250 North Field Boulevard, 151-251 North Field Boulevard

46168353,1

## **Final for Publication**

Residential-Business Planned Development Number 70, As Amended 2018 Planned

#### **Development Statements**

- 1. The area delineated herein as Residential-Business Planned Development Number 70, as
- 1. amended ("the Planned Development") consist one million eight hundred
- 1. fifty-eight thousand nine hundred twenty-two (1,858,922) square feet (forty-two and sixty-seven
- 1. hundredths (42.67) acres) of property (the "Property") which is divided into seven (7) subareas as
- 1. depicted in the attached subarea map. Subareas A, B, C, D, F and G have been substantially
- 1. developed in a manner consistent with this Planned Development. Subarea E is controlled by
- 1. Lakeshore East, LLC. 1JKL, LLC and Lakeshore East are co-applicants for this planned
- 1. development amendment.
- 2. All necessary official reviews, approvals or permits are required to be obtained by the applicants as to Subarea E and by the respective owners of the property to Subareas A, B, C, D, F and

G.

3. The requirements, obligations and conditions contained within the Planned Development shall be binding upon the applicant, its successors and assigns and, if different than the applicant, the legal title holder and any ground lessors with respect to Subarea E and to the respective owners, their successors and assigns with respect to Subareas A, B, C, D, F and G. All rights granted hereunder to the applicant shall inure to the benefit of the applicant's successors and assigns and if different than the applicant, then to the owners of record title to all of the Property and any ground lessors with respect to Subarea E and to the respective owners, their successors and assigns with respect to Subareas A, B, C, D, F and G. With respect to Subarea E, Lakeshore

Applicant: Lakeshore East LLC and IJKL, LLC

Address: 1 15-479 East Wacker Drive, 150-244 North Lake Shore Drive, 200-474 East Randolph Street, 119-125 East Lake Street, 201-231 North Michigan Avenue, 200-336 North Stetson Avenue, 151-335 North Stetson Avenue, 150-324 North Columbus Drive, 151 -323 North Columbus Drive, 150-250 North Field Boulevard, 151 -251 North Field Boulevard

Introduced: September 13,2018 Plan Commission: October 18, 2018

46726654;!

## Final for Publication

East LLC is hereby designated as the controlling entity for purposes of this Planned Development.

4. This plan of development consists of these eighteen (18) statements; a Bulk Regulations and Data Table; an Existing Zoning Map; a IManned'Development Boundary Map; a Subarea' Map; a Net Developable Area Map for Subarea E; a Generalized Land-Use Plan for Subarea E; a Pedestrian Walkway System - Pedway Level Plan; a Subarea E Parcelization Plans (Upper Level, Intermediate Level and Lower Level); Subarea E Right-of-Way Adjustment Maps (Upper, Intermediate, Lower); Subarea E Public Park Zone Map; Maximum Building Envelope Site Plan; Parcel C Overall Site Plan; Parcel C Buildings I, J, K/L Enlarged Site Plans; Enlarged Site Plan - Chandler Gates; Site Plan - Phasing; Lower Level Five Plan;

Parcel C Overall Landscape Plan; Parcel C Buildings I, J, K/L Enlarged Landscape Plans; Enlarged Valley Park/Dog Park Site Plans; Parcel C Overall Vehicular Access Plan (Lower, Intermediate, Upper); Parcel C Overall Pedestrian Access Plan; Parcel C Lower Harbor Drive Service Road Plan Detail, Roadway Cross-Section, Level Five Building Base Elevation Detail: Lake Shore Drive Underpass and Rendering; Parcel C Buildings I, J, K/L Elevations (Base, Middle and Top, East, West, North and South); dated October 18, 2018. prepared by bKL Architecture. (In addition, the exhibits approved in 2015 and found at 12/9/2015 CJP 15713-15723 are incorporated by reference in this 2018 Amendment and all DPD-issued "Minor Change letters" approved after that date.) The Planned Development is applicable to the area delineated hereto and these and no other zoning controls shall apply to the Property, provided, however, that the development of the Property shall also be subject to an ordinance adopted by the City Council and known as the 2000

Applicant: Lakeshore East LLC and 1JKL, LLC

Address: 115-479 East Wacker Drive, 150-244 North Lake Shore Drive, 200-474 East Randolph Street, 119-125 East Lake Street, 201-231 North Michigan Avenue, 200-336 North Stetson Avenue, 151-335 North Stetson Avenue, 150-324 North Columbus Drive, 151-323 North Columbus Drive, 150-250 North Field Boulevard, 151-251 North Field Boulevard

Introduced: September 13, 2018 Plan Commission: October 18, 2018

46726654,1

3

## **Final for Publication**

Amendatory Lakefront Ordinance and also subject to the Lakeshore East Master Plan and Design Standards dated October 18, 2018 prepared by bKL Architecture.

5. (A) Within Subareas A. B, C, D, F and G at the elevations above Chicago City Datum indicated, provided that these elevations may be varied by plus or minus five (+/- 5) feet or as otherwise necessary to meet existing conditions, and subject to the condition in statement 12 and in the Bulk Regulations and Data Table, the following uses are permitted:

Illinois Central Gulf tracks and facilities; warehousing and storage; trucking; public esplanade park along the Chicago River; and accessory uses including automobile parking and hotel uses. (Major service access level)

Interim Level Accessory uses including automobile parking and hotel

uses.

Intermediate Level

(+ 26.0 feet) Accessory uses including automobile parking and hotel

uses. (Vehicular Access Level)

Applicant: Lakeshore East LLC and IJKL, LLC

Address: 115-479 East Wacker Drive, 150-244 North Lake Shore Drive, 200-474 East Randolph Street, 119-125 East Lake Street, 201-231 North Michigan Avenue, 200-336 North Stetson Avenue, 151-335 North Stetson Avenue, 150-324 North Columbus Drive, 151-323 North Columbus Drive, 150-250 North Field Boulevard, 151-251 North Field Boulevard

Introduced: September 13, 2018 Plan Commission: October 18, 2018

46726654,1

## Final for Publication

Interim Level Accessory uses including retail sales, service used

automobile parking and hotel uses.

Arcade Level Pedestrian walkways; public park; and accessory uses

including retail sales, service uses, automobile parking and

hotel uses.

Upper Level

(+ 53.0 feet) and above

Apartment, office, mixed use (apartment-office) and

hotel buildings; accessory uses including retail sales and

service uses; related uses; and pedestrian walkways.

(Vehicular Right-of-Way and Access Level),

(B) Within Subarea E, the following uses are permitted: public parks; public school; commercial uses, retail uses, hotel uses, residential uses, business uses, office uses, religious and institutional uses, warehousing and storage and accessory uses.

In addition, the following uses shall be permitted in all subareas and at all levels subject to the review and approval of the Department of Planning and Development:

(i) broadcast and telecommunication structures, equipment and installations including parabolic transmitting and receiving antennae;

Applicant: Lakeshore East LLC and IJK.L, LLC

Address: 115-479 East Wacker Drive, 150-244 North Lake Shore Drive, 200-474 East Randolph Street, 119-125 East Lake Street. 201-231 North Michigan Avenue, 200-336 North Stetson Avenue, 151-335 North Stetson Avenue, 150-324 North Columbus Drive, 151-323 North Columbus Drive, 150-250 North Field Boulevard, 151-251 North Field Boulevard

Introduced: September 13, 2018 Plan Commission: October 18, 2018 /

46726654,1

5

- ii) townhouses and any land-use accessory to a principal use at any level and not specifically authorized in statements 5(A) and (B); and
- public utility and public service uses necessary to serve the development including, but not limited to district electrical generation arid utility substations under this Planned Development;

and

- iv) district cooling and heating.
- -6. Business identification signs affixed to the face of or recessed into a building or structure shall be permitted within the Planned Development, subject to the review and approval of the Department of Planning and Development. Temporary construction and marketing signs shall be permitted subject to the review and approval of the Department of Planning and Development. No advertising signs shall be permitted within the Planned Development.
- 7. Any dedication or vacation of streets, alleys or easements or any adjustment of rights-of-way shall require a separate submittal on behalf of the applicant if within Subarea E, and the respective owners of the property within Subareas A, B, C, D, F and G if within those subareas, and approval by the City Council.
- 8. Off-street parking and loading facilities shall be provided in compliance with this Planned
  Development subject to the review of the Department of Transportation and the approval of the Department of
  Planning and Development. A minimum of two percent (2%) of all parking spaces provided within the Planned
  Development, in parking structures or areas developed after the effective date hereof, shall be designated and
  designed for parking for the handicapped.

Applicant: Lakeshore Cast LLC and 1JKL, LLC

Address: 115-479 East Wacker Drive, 150-244 North Lake Shore Drive, 200-474 East Randolph Street, 119-125 East Lake Street, 201-231 North Michigan Avenue, 200-336 North Stetson Avenue, 151-335 North Stetson Avenue, 150-324 North Columbus Drive, 151-323 North Columbus Drive, 150-250 North Field Boulevard, 151-251 North Field Boulevard

Introduced: September 13, 2018 Plan Commission:

October 18, 2018 46726654.1

6

## Final for Publication

9. Any service drive or other ingress or egress shall be adequately designed and paved, in accordance with the regulations of the Department of Transportation in effect at the time of construction and in compliance with the Municipal Code of the City of Chicago, to provide ingress and egress for motor

vehicles, including emergency vehicles. There shall be no parking within such paved areas except where

provided in public street areas as permitted by the Department of Transportation. Ingress and egress shall

be subject to the review and approval of the Bureau of Traffic Engineering and Operations and of the

Commissioner of Planning and Development.

10. In addition to the maximum height of the buildings and any appurtenances thereto prescribed in this

Planned Development, the height of any improvement shall also be subject to height limitations approved

by the Federal Aviation Administration.

11. This Planned Development shall be subject to the "Rules, Regulations and Procedures in relation to

Planned Development Amendments" as promulgated by the Commissioner of the Department of Planning

and Development and in effect on the date hereof.

12. Subareas A, B, C, D, F and G already have been substantially developed. The further development

or redevelopment of properties within Subareas A, B, C, D, F and G shall be subject only to the regulations

in Subsections A through G below. The development of Subarea E shall be completed in accordance with

all of the regulations contained herein and in accordance with the Guidelines of the Lakeshore East Master

Plan and Design Standards dated October 18, 2018...

(A) Net Developable Area. Applicant:

Lakeshore East LLC and UKL, LLC

Address: 115-479 East Wacker Drive, 150-244 North Lake Shore Drive, 200-474 East Randolph Street, 119-125 East Lake Street, 201-231 North Michigan Avenue, 200-336 North Stetson Avenue, 151-335 North Stetson Avenue, 150-324 North

Columbus Drive, 151-323 North Columbus Drive, 150-250 North Field Boulevard, 151-251 North Field Boulevard

Introduced: September 13, 2018 Plan

Commission: October 18, 2018

46726654:1

## Final for Publication

For purposes of Floor Area Ratio calculations, the definitions in the Chicago Zoning Ordinance

shall apply, provided, however, that "Net Developable Area" refers to the net site area at the \*

Upper Level. The Upper Level is typically at approximately + 53.0 feet above Chicago City Datum but may be lower or higher depending on factors such as road levels and the location of building entrances and exits as determined by the applicant. Floor Area below the Upper Level shall not be included in calculating the total number of square feet of development unless the principal entrance to the building is located below the Upper Level and, in that event, the level of the principal entrance to the building shall be considered "curb level" for purposes of the Chicago Zoning Ordinance.

- (B) Bulk And Density Regulations.
- 1) Warehousing and storage uses permitted as principal uses in Statement Number 5 shall be limited to four hundred thousand (400,000) square feet and shall be established in accordance with the DX-16 Downtown Mixed-Use District regulations existing on the effective date of this Planned Development, As Amended 2018.
- 2) With regard to areas devoted as a principal use to office, hotel and residential uses and retail sales and service uses, the following maximums shall apply:

Office, maximum floor area = 12,000,000 square feet

Hotel, maximum number of rooms/keys = 5,550

Residential maximum number of dwelling units = 9,050 units

Retail sales and service, Maximum floor area = 1,325,000 square feet

Provided, however, that in calculating these maximums, ballrooms, meeting rooms, exhibition

space and eating facilities associated with a hotel use and located at or above the

Applicant: Lakeshore East LLC and IJKL, LLC

Address: 115-479 East Wacker Drive, 150-244 North Lake Shore Drive, 200-474 East Randolph Street, I 19-125 East Lake Street, 201-231 North Michigan Avenue, 200-336 North Stetson Avenue, 151-335 North Stetson Avenue, 150-324 North Columbus Drive, 151-323 North Columbus Drive, 150-250 North Field Boulevard, 151-251 North Field Boulevard

Introduced: September 13, 2018 Plan

Commission: October 18, 2018

46726654;!

Q

established Upper Level shall be chargeable against the maximum permitted floor area for principal

retail sales and service uses.

- The applicant may increase the maximum number of dwelling units allowed by up to three thousand one hundred eighty-three (3,183) dwelling units by converting a portion of the maximum allowed office space and/or a portion of the maximum allowed hotel rooms/keys. The applicant may increase the maximum amount of office space by up to two million (2,000,000) square feet by converting a portion of the maximum dwelling units and/or a portion of the maximum number of hotel rooms/keys. The applicant may increase the maximum number of hotel rooms/keys by up to one thousand (1,000) rooms/keys by converting a portion of the maximum allowed office space and/or a portion of the maximum allowed dwelling units. For purposes of this conversion one thousand (1,000) square feet of office space shall be equal to one (1) dwelling unit, two (2) hotel rooms/keys shall be equal to one (1) dwelling unit, and one
- 4) Except for Subarea E, the number of efficiency units within this Planned Development shall not exceed thirty percent (30%) of the number of permitted dwelling units. The number of efficiency units in Subarea E shall not exceed fifteen percent (15%).
- 5) To the extent this Planned Development does not cover all items required for development, the Chicago Zoning Ordinance shall apply as follows: warehousing and storage shall be in general conformity with the DX-16 Downtown Mixed-Use District regulations; permitted office, hotel and retail uses shall be in general conformity with the DX-16 Downtown Mixed-Use District regulations; and residential uses shall be in general conformity with the DR-

10 Downtown Residential District regulations. Applicant:

Lakeshore East LLC and IJKL, LLC

Address: 115-479 East Wacker Drive," 150-244 North Lake Shore Drive, 200-474 East Randolph Street, 119-125 East Lake Street, 201-231 North Michigan Avenue, 200-336 North Stetson Avenue, 151-335 North Stetson Avenue, 150-324 North Columbus Drive, 151-323 North Columbus Drive, 150-250 North Field Boulevard, 151-251 North Field Boulevard

Introduced: September 13, 2018 Plan

## (cation

- (C) Maximum Permitted Site Coverage.
- 1) East of North Stetson Avenue: (except for Subarea E) fifty percent (50%) between Upper Level and plus thirty (+30) feet above the Upper Level (sixty percent (60%) on a single parcel provided that a single parcel may contain multiple buildings); and forty percent (40%) above plus thirty (+30) feet above the Upper Level.

West of North Stetson Avenue: eighty percent (80%) between the Upper

Level and plus seventy-five (+75) feet above the Upper Level; and sixty percent (60%) above plus seventy -five (+75) feet above the Upper Level.

- 3) Subarea E: Site coverage is controlled by the Parcel Design Criteria as described in the Master Plan and Design Standards dated October 18, 2018.
  - D) Periphery Setbacks And Minimum Distance Between Buildings.
    - 1) For Subareas A, B, C, D, F and G:

Minimum Distance Between Building Faces at Upper Level: eighty and zero-tenths (80.0) feet.

Minimum Distance Between Building Corners or Building Face-to-Corner at Upper Level: sixty and zero-tenths (60.0) feet.

Periphery setback and distance provisions may be adjusted where required to allow flexibility of architectural or site design arrangement, subject to the approval of the Department of Planning and Development..

- 2) For Subarea E: Setbacks are controlled by the Master Plan and Design Standards dated October 18, 2018.
  - E) Parking

#### File #: SO2018-7759, Version: 1

Applicant: Lakeshore East LLC and 1.IKL, LLC

Address: 115-479 East Wacker Drive, 150-244 North Lake Shore Drive, 200-474 East Randolph Street, 119-125 East Lake Street, 201-231 North Michigan Avenue, 200-336 North Stetson Avenue, 15 I -335 North Sletson Avenue, 150-324 North Columbus Drive, 151-323 North Columbus Drive, 150-250 North Field Boulevard, 151-251 North Field Boulevard

Introduced: September 13, 2018 Plan Commission:

October 18, 2018 46726654,1

10

Final , ^ . Uui ^

1) Minimum Requirements for other uses:

Office building: one (1) space per three thousand five hundred (3,500)

square feet.

Hotel: one (1) space per three (3) rooms/keys.

Residential building: spaces equal to fifty-five percent (55%) of the dwelling units including efficiency units, provided that with respect to townhome units a minimum of one (1) parking space per dwelling unit shall be required. Subarea E shall require spaces equal to forty percent (40%) of the dwelling units including efficiency units.

#### 2) Location

All parking spaces required to serve buildings or uses shall be located on the same parcel as the building or use served, or (i) if a residential use, within five hundred (500) feet walking distance measured from the property line; or (ii) if a non-residential use, within one thousand (1,000) feet walking distance measured from the property line.

- 3) Vehicular entrances and exits to accessory automobile parking areas shall be located in conformance with the Automobile Entrance Zone Maps attached hereto. Provided, however, that temporary driveways shall be permitted within the restricted areas depicted on the Automobile Entrance Zone Maps when necessitated by division of parcels and subject to the review and approval of the Department of Transportation.
  - 4) The location, geometries and operation of all interior or local ramps

adjoining any structure at the Upper Level shall be subject to the review of the Department of

Transportation and the approval of the Department of Planning and Development. Applicant:

Lakeshore Hast LLC and IJKL, LLC

Address: 115-479 East Wacker Drive, 150-244 North Lake Shore Drive, 200-474 East Randolph Street, 119-125 East Lake Street, 201-231 North Michigan Avenue, 200-336 North Stetson Avenue, 151-335 North Stetson Avenue, 150-324 North Columbus Drive, 151-323 North Columbus Drive, 150-250 North Field Boulevard, 151-251 North Field Boulevard

Introduced: September 13, 2018 Plan Commission:

October 18, 2018

46726654,1

11

#### F) Loading.

Minimum off-street loading shall be provided in accordance with the regulations applicable in the DR-10 Downtown Residential District and DX-12 Downtown Mixed-Use District of the Chicago Zoning Ordinance existing on the effective date hereof. The location of loading berths shall be subject to the review of the Department of Transportation and the approval of the Department of Planning and Development.

#### G) Construction Of Public Improvements.

No certificate of occupancy shall be issued for any improvement located within a parcel in the development until such time as the Applicant for the certificate produces evidence that construction of public improvements related to the improvement located within a parcel in said development has been completed, is under construction or is under contract for construction, or that adequate access can be provided, all as certified by the Department of Transportation and approved by the Department of Planning and Development. The vertical connections (handicap accessible) adjacent to the Neighborhood Park shall be installed prior to the issuance of a Certificate of Occupancy for the building containing said vertical connection. In addition, the applicant shall use its best efforts to provide landscaping in the parkway area of North Columbus Drive along the frontage of said street adjacent to Subarea E subject to the review and approval of the Department of Planning and Development and the Department of Transportation.

#### H) Public Park.

Applicant has provided the Neighborhood Park depicted on the Public Park Zone map and has

dedicated the fee simple title of the Neighborhood Park to the Chicago Park

Applicant: Lakeshore East LLC and IJKL, LLC

Address: 115-479 East Wacker Drive, 150-244 North Lake Shore Drive, 200-474 Hast Randolph Street, 119-125 East Lake Street, 201-231 North Michigan Avenue, 200-336 North Stetson Avenue, 151-335 North Stetson Avenue, 150-324 North Columbus Drive,

151-323 North Columbus Drive, 150-250 North Field Boulevard, 151-251 North Field Boulevard

Introduced: September 13, 2018 Plan Commission: October 18, 2018

46726654;!

## Final for Publication

District. The City of Chicago acknowledges that this satisfies all open space impact fee requirements of the applicant in the development of Subarea E.

(I) Public Elementary School.

Provided the applicant is instructed to proceed by the City of Chicago, the Chicago Board of Education and the Chicago Park District, the applicant shall be responsible for the construction of a forty-five thousand (45,000) square foot portion of a fifty-three thousand (53,000) square foot structure to contain a public elementary school with space to be shared with the Chicago Park District to be substantially completed on or before June 30, 2025.

(J) Pedestrian Walkways.

The pedestrian walkways depicted on the Pedway Level Pedestrian Walkway System Map shall consist of an enclosed all-weather walkway (as depicted on the Pedway Level Pedestrian Walkway System Map), designed to accommodate pedestrian movement at the Arcade Level and/or other levels as depicted in the Pedway Level Pedestrian Walkway System Map attached hereto. It shall be the responsibility of the applicant to provide continuous pedestrian walkways at the Arcade Level and/or other levels within Subarea E pursuant to the Master Plan and Design Standards dated October 18, 2018 subject to the review of the Department of Transportation and the approval of the Department of Planning and Development.

- (K) In addition to other requirements contained within these Statements, the Applicant shall cause the following design principles to be implemented:
- 1) Improve the connection from E. South Water Street to Wacker Drive, including pedestrian.safety measures and traffic calming measures at the intersection of Field

Boulevard and Sub Wacker Drive; Applicant:

Lakeshore East LLC and IJKL, LLC

Address: 115-479 East Wacker Drive, 150-244 North Lake Shore Drive, 200-474 East Randolph Street, 119-125 East Lake Street. 201-231 North Michigan Avenue, 200-336 North Stetson Avenue, 151-335 North Stetson Avenue, 150-324 North Columbus Drive, 151-323 North Columbus Drive, 150-250 North Field Boulevard, 151-251 North Field Boulevard

Introduced: September 13, 2018 Plan Commission: October 18, 2018

46726654,1

13

- 2) Create a roadway connection from Waterside Drive (upper level) to Wacker Drive, including traffic calming and pedestrian safety measures;
- 3) Create a pedestrian connection at the upper level from Parcel A2 (Tides) to Parcel B2 (Shoreham), which shall include a terrace overlook wilh specialty paving, landscaping and accent lighting;
- 4) Create a pedestrian connection at the upper level from the east end of Wacker Drive to Parcel Bl (Regatta), which shall include specialty paving, landscaping and accent lighting;
- 5) Create a pedestrian terrace overlook at the new Wacker Drive extension (upper level), which shall include specialty paving, pedestrian seating, accent lighting and significant landscape planters;
- 6) Create a pedestrian connection at the Pedway level from the east property line of the parcel occupying the western portion of Parcel Dl (GEMS) to the property occupying the eastern portion of Parcel Dl;
- 7) Create a Vertical Connection from the Upper Level to the Lower Level, with access to the Pedway level as well;
  - 8) The character of the through-building public pedestrian connections to Wacker

14

Drive, at both the upper and lower levels, shall be pedestrian friendly, including adequate lighting for safety, decorative paving and a clear marked pedestrian zone.

9) Create a pedestrian connection including a vertical connection/public elevator
and park from Harbor Drive sloping down to lower Lake Shore Drive adjacent to Parcel C
within

Applicant: Lakeshore East LLC and IJKL, LLC-Address: 115-479 East Wacker Drive, 150-244 North Lake Shore Drive, 200-474 East Randolph Street, 119-125 East Lake Street, 201-231 North Michigan Avenue, 200-336 North Stetson Avenue, 151-335 North Stetson Avenue, 150-324 North Columbus Drive, 151-323 North Columbus Drive, 150-250 North Field Boulevard, 151-251 North Field Boulevard Introduced: September 13, 2018 Plan Commission: October 18, 2018 46726654,1

Sub-Area K. (as depicted on the Enlarged Site Plans). The pedestrian connection shall cross under Lake Shore Drive to connect with the Chicago Park District lakefront park system;

- 10. Create a Vertical Connection/public elevator from Upper Level Parcel C within Sub-Area E to the lowest level with access across Sub Wacker Drive to connect with the Riverwalk.
- days per year security staffing in the guard booth and patrols in and around Lakeshore

  East. These patrols would be a combination of automobile, bike and walking patrols. From May through

  October the patrols would be two (2) people from 4pm through 2am and one (1) person the rest ofthe day. From

  November through April the patrol would be one (1) person. This staffing level for the patrols would remain in

  place until such time as new technology is put into place that can provide off-site 24-hour monitoring by a

  private security company. Even when this new technology is implemented Applicant would agree to provide 24

  hour patrols for special events such as Taste of Chicago and Lollapalooza. This staffing would begin upon

completion of the guard station and the valley park. In no event shall staffing of the guard booth be eliminated nor hours decreased.

- 12. Applicant agrees that there shall not be a hotel in Building I.
- 13. Applicant agrees that it shall deliver the park in Phase 1 of the IJKL project, along with Building J and Building K/L. Included in this will be the pedestrian and bike paths to the lakefront as well as the security booth, cameras, fence screening, dog park, buffer zones, and all traffic improvements on the service drive in accordance with the attached site plans.

Applicant: Lakeshore East LLC and IJKL, LLC

Address: 115-479 East Wacker Drive, 150-244 North Lake Shore Drive, 200-474 East Randolph Street, 119-125 East Lake Street, 201-231 North Michigan Avenue, 200-336 North Stetson Avenue, 151-335 North Stetson Avenue, 150-324 North Columbus Drive,

151-323 North Columbus Drive, 150-250 North Field Boulevard, 151-251 North Field Boulevard

Introduced: September 13, 2018 Plan Commission: October

18, 2018 46726654,1

## inal for Publication

- 14. Applicant shall commit \$115.000 (total budgeted cost) to lighting improvements and cameras on Lower Harbor and Intermediate Randolph in accordance with the attached site plan.
- ' 15. The IJKL internal road will be one-way northbound and the garage access from this internal road will be ingress only.
- 16. Applicant has agreed to commit to the following baseline approach to the treatment of Chandler's east blank facade: the painting ofthe exposed portions ofthe concrete facade with Modac or some other similar elastomeric coating. Chandler will approve a color that is complimentary to the existing building, pending mock-up. Initial painting will occur around the time ofthe completion of Building I. Periodic repainting with similar material shall occur when the service life of the coating is visibly or technically compromised, or every ten years, whichever comes first. Maintenance of this facade shall be at the sole expense of the Building I development entity, or assigned to the Building I condominium association (collectively "Building I"). Chandler shall determine whether Chandler or Building I will perform the work. If Building I is to cause the

performance of such work, then Chandler will grant access to its window washing equipment as required but in such case all expenses shall be borne by Building I. If Chandler performs the work, the Board will solicit three bids from qualified vendors. The Chandler shall then have their choice bidders so long as the lowest bidder (with a complete scope of work (is within 5% of the nearest bidder and Building I shall promptly reimburse for actual expenses within 60 days. Also note that Chandler and Applicant will consider reasonable alternate treatment for the wall (including landscaping screening of the lower portion) but Building I's financial responsibility will be limited to the cost ofthe baseline treatment as described above.

Applicant: Lakeshore East LLC and IJKL, LLC

Address: 115-479 East Wacker Drive, 150-244 North Lake Shore Drive, 200-474 East Randolph Street, 119-125 East Lake Street, 201-231 North Michigan Avenue, 200-336 North Stetson Avenue, 151-335 North Stetson Avenue, 150-324 North Columbus Drive, 151,-323 North Columbus Drive, 150-250 North Field Boulevard, 151-251 North Field Boulevard

Introduced: September 13, 2018 Plan Commission: October 18, 2018

46726654;!

16

J.

- 17. Applicant shall be responsible for maintaining the dog park adjacent to Building
- 18. Applicant shall install screening/fence shielding to the area under Lake Shore Drive in accordance with the attached site plans.
- 19. Applicant shall provide the improvements for the access road, bike and pedestrian paths for the lower level access road at the south of the site in accordance with the attached site plans.
- 20. Applicant shall continue to work with CDOT and the local Alderman regarding the location of the upper Harbor Drive crosswalk. The local alderman will have final approval on crosswalk location.
- 21. Applicant shall contribute \$ 10,000 to the Chandler toward the cost of a gate and shall construct a new gate of mutually agreeable design at the East property line upon completion of Building I in accordance with the attached site plans with reasonable input from DPD, CDOT and the local Alderman.
  - 22. Publicly accessible open space in Parcel C will be open during hours consistent with the

Chicago Park District hours for Lakeshore East Park. The Master Association may establish a wayfinding and other appropriate informational signage system, including open space/pedestrian walkway hours, throughout Lakeshore East, subject to approval by DPD and CDOT. In addition, the Master Association may establish a unified system of fencing or other physical additions to restrict access to open space/pedestrian walkways to times consistent with the hours that Chicago

Park District facilities are open upon input from DPD and CDOT and the local Alderman. Applicant:

Lakeshore East LLC and IJKL, LLC

Address: 115-479 East Wacker Drive, 150-244 North Lake Shore Drive, 200-474 East Randolph Street, 119-125 East Lake Street, 201-231 North Michigan Avenue, 200-336 North Stetson Avenue, 151-335 North Stetson Avenue, 150-324 North Columbus Drive, 151-323 North Columbus Drive, 150-250 North Field Boulevard, 151-251 North Field Boulevard

Introduced: September 13, 2018 Plan Commission:

October 18, 2018

46726654;!

## **Final for Publication**

All the above items shall be subject to further coordination and input with/from the Chicago Department of Transportation and the Department of Planning and Development.

13. Prior to the issuance by the Department of Planning and Development of a determination pursuant to Section17-13-0610 of the Chicago Zoning Ordinance ("Part II approval") for development or redevelopment of any development parcels within the Planned Development, other than alterations to existing buildings which do not increase their height or alter their footprints, a Site Plan for the proposed development, including parking areas, shall be submitted to the Commissioner of the Department of Planning and Development for approval. Review and approval of the Site Plan by the Commissioner is intended to assure that specific development proposals conform with the general design standards in Statement 12, is consistent with the

intent of the Lakeshore East Master Plan and Design Standards dated October 18, 2018 and to ensure coordination of public improvements described in statements 12(G), 12(H), 12(I), 12(J) and 12(K). No Part II approval for work for which a Site Plan must be submitted to the Commissioner shall be granted until the Site Plan has been approved by the Commissioner. Further, all Part II submittals shall be in compliance with the Chicago Landscape Ordinance. Following approval of a Site Plan by the Commissioner, the approved plan shall be kept on permanent file with the Department of Planning and Development and shall be deemed to be an integral part of this Planned Development. The approved Site Plan may be changed by the provisions of Section 17-13-0611 of the Chicago Zoning Ordinance. A Site Plan shall, at a minimum, provide the following information with respect to the proposed improvements: Applicant: Lakeshore East LLC and IJKL, LLC

Address: 115-479 East Wacker Drive, 150-244 North Lake Shore Drive, 200-474 East Randolph Street, 119-125 East Lake Street, 201-231 North Michigan Avenue, 200-336 North Stetson Avenue, 151-335 North Stetson Avenue, 150-324 North Columbus Drive, 151-323 North Columbus Drive, 150-250 North Field Boulevard, 151-251 North Field Boulevard

Introduced: September 13, 2018 Plan

Commission: October 18, 2018 46726654.1

18

- 1) the boundaries of the Property; -
- 2) the footprint of the improvements;
- 3) location and dimensions of all loading berths;
- (4) "preliminary landscaping plan prepared by a landscape architect with final landscaping plan to be approved at Part 11 stage;
- 5) all pedestrian circulation routes;
- 6) the location of any adjacent public improvements;
- 7) a signage plan for any building where retail or theater uses would be present above the ground level;
  - 8) preliminary building sections and elevations of the improvements with a

preliminary building materials list; and

- 9) statistical information applicable to the Property limited to the following:
  - a) floor area and floor area ratio;
  - b) uses to be established;
  - c) building heights; and
  - d) all setbacks, required and provided.

A Site Plan shall include such other information as may be necessary to illustrate conformance with the applicable provisions of this Planned Development.

14. The terms, conditions and exhibits of this Planned Development ordinance may be modified administratively by the Commissioner of the Department of Planning and Development upon the application for such a modification by the Applicant and after a determination by the

Commissioner of the Department of Planning and Development that such a modification is Applicant:

Lakeshore East LLC and IJKL, LLC

Address: 115-479 East Wacker Drive, 150-244 North Lake Shore Drive, 200-474 East Randolph Street, 119-125 East Lake Street, 201-231 North Michigan Avenue, 200-336 North Stetson Avenue, 151-335 North Stetson Avenue, 150-324 North Columbus Drive, 151-322 North Columbus Drive, 151-322 North Columbus Drive, 151-323 North Stetson Avenue, 150-324 North Columbus Drive, 151-323 North Stetson Avenue, 150-324 North Columbus Drive, 151-323 North Stetson Avenue, 150-324 North Columbus Drive, 151-323 North Stetson Avenue, 150-325 North Stetson Avenue, 150-326 North Stetson Avenue, 150-326 North Stetson Avenue, 150-326 North Stetson Avenue, 150-326 North Stetson Avenue, 150-327 North Stetson Avenue, 150-328 North Stetson Avenue, 1

151-323 North Columbus Drive, 150-250 North Field Boulevard, 151-251 North Field Boulevard

Introduced: September 13, 2018 Plan Commission: October 18, 2018

46726654:!

19

minor, appropriate and consistent with the nature of the improvements contemplated in this Planned Development and the purposes underlying the provisions hereof. Any such modification of the requirements of this statement by the Commissioner of the Department of Planning shall be deemed to be a minor change in the Planned Development as contemplated by Section 17-13-0611 of the Chicago Zoning Ordinance.

15. The applicant acknowledges that it is in the public interest to design, construct and maintain all buildings in a manner which provides healthier indoor environments, reduces operating costs and conserves energy and natural resources. At the time of a hearing before the Chicago Plan Commission all developments must be in substantial compliance with the current City of Chicago Sustainable Development Policy set forth

by the Department of Planning and Development. The applicant shall use best and reasonable efforts to design, construct and maintain all buildings located within Subarea E of this Planned Development in an energy efficient manner, generally consistent with LEED Certification or its equivalent. Applicant shall provide a green roof to cover at least 25% of the net roof area of a building. "Net roof area" is defined as a total roof area minus any required perimeter setbacks, rooftop structures, and roof-mounted equipment. The Co-Applicants shall comply with the City of Chicago Sustainability Policy in effect at the time of submission for Part II approval for the IJKL Project.

16. The applicant acknowledges that it is in the public interest to design, construct and maintain the project in a manner which promotes, enables, and maximizes universal access throughout the property. Plans for all buildings and improvements on the property shall be reviewed and approved by the Mayor's Office for People with Disabilities ("M.O.P.D.") to

ensure compliance with all applicable laws and regulations related to access for persons with Applicant: Lakeshore East LLC and IJKL, LLC

Address: 115-479 East Wacker Drive, 150-244 North Lake Shore Drive, 200-474 East Randolph Street, 119-125 East Lake Street, 201-231 North Michigan Avenue, 200-336 North Stetson Avenue, 151-335 North Stetson Avenue, 150-324 North Columbus Drive, 151-323 North Columbus Drive, 150-250 North Field Boulevard, 151-251 North Field Boulevard Introduced: September 13, 2018 Plan Commission:

October 18, 2018 46726654.1

## **Final for Publics**

disabilities and to promote the highest standard of accessibility. No approvals shall be granted pursuant to Section 17-13-0610 of the Chicago Zoning Ordinance until the Director of M.O.P.D. has approved detailed construction drawings for each building or improvement.

17. With respect to the proposed project that is the subject of this 2018 Amendment to Planned Development 70 (The IJKL Project) The Applicant acknowledges that it is the policy of the City to maximize opportunities for Minority and Women-owned Business Enterprises

("M/WBEs") and city residents to compete for contracts and jobs on construction projects approved through the planned development process. To assist the city in promoting and tracking such M/WBE and city resident participation, an applicant for planned development approval shall provide information at three points in the city approval process. First, the applicant must submit to DPD, as part of its application for planned development approval, an M/WBE Participation Proposal. The M/WBE Participation Proposal must identify the applicant's goals for participation of certified M/WBE firms in the design, engineering and construction of the project, and of city residents in the construction work. The city encourages goals of (i) 26% MBE and 6% WBE participation (measured against the total construction budget for the project or any phase thereof), and (ii) 50% city resident hiring (measured against the total construction work hours for the project or any phase thereof). The M/WBE Participation Proposal must include a description of the Applicant's proposed outreach plan designed to inform M/WBEs and city residents of job and contracting opportunities. Second, at the time of the Applicant must submission for Part II permit review for the project or any phase thereof, the Applicant must

submit to DPD (a) updates (if any) to the Applicant's preliminary outreach plan, (b) a description Applicant: Lakeshore East LLC and IJKL, LLC

Address: 115-479 East Wacker Drive, 150-244 North Lake Shore Drive, 200-474 East Randolph Street, 119-125 East Lake Street, 201-231 North Michigan Avenue, 200-336 North Stetson Avenue, 151-335 North Stetson Avenue, 150-324 North Columbus Drive, 151-323 North Columbus Drive, 150-250 North Field Boulevard, 151-251 North Field Boulevard

Introduced: September 13, 2018 Plan Commission:

October 18, 2018

46726654;!

21

# Final Publication

for

of the Applicant's outreach efforts and evidence of such outreach, including, without limitation, copies of certified letters to M/WBE contractor associations and the ward office of the alderman in which the

project is located and receipts thereof; (c) responses to the Applicant's outreach efforts, and (d) updates (if any) to the applicant's M/WBE arid city resident participation goals. Third, prior to issuance of a Certificate of Occupancy for the project or any phase thereof, the Applicant must provide DPD with the actual level of M/WBE and city resident participation in the project or any phase thereof, and evidence of such participation. In addition to the forgoing, DPD may request such additional information as the department reasonably determines may be necessary or useful in evaluating the extent to which M/WBEs and city residents are informed of and utilized in planned development projects. All such information will be provided in a form acceptable to the Zoning Administrator. DPD will report the data it collects regarding projected and actual employment of M/WBEs and city residents in planned development projects twice yearly to the Chicago Plan Commission and annually to the Chicago City Council and the Mayor.

18. All minimum construction within Subarea E set forth in Statement No. 17 of the 2002 version of Residential Business Planned Development No. 70 has been completed.

Applicant: Lakeshore East LLC and IJKL, LLC

Address: 115-479 East Wacker Drive, 150-244 North Lake Shore Drive, 200-474 East Randolph Street, 119-125 East Lake Street, 201-231 North Michigan Avenue, 200-336 North Stetson Avenue, 151-335 North Stetson Avenue, 150-324 North Columbus Drive, 151-323 North Columbus Drive, 150-250 North Field Boulevard, 151-251 North Field Boulevard

Introduced: September 13, 2018 Plan Commission: October 18, 2018

46726654,1

Address ■ 197-301 North Harbor Drive and 425-500 East Waterside
Drive Applicant " IJKL, LLC and Lakeshore East LLC Introduced ■
September 13, 2018 Plan Commission \* October 18, 2018

0

Address • 197-301 North Harbor Drive and 425-500 East Waterside Drive Applicant • IJKL, LLC and Lakeshore East LLC Introduced 
September 13, 2018 Plan Commission • October 18, 2018

#### **Generalized Land Use**

Address • 197-301 North Harbor Drive and 425-500 East Waterside Drive Applicant ■ IJKL, LLC and Lakeshore East LLC Introduced • September 13, 2018 Plan Commission • October 18, 2018

## nation

Subarea Map

Michigan Avenue

i

0



r»«<j Blvd. ■-■ t j - l





00 j Harbor Drivel I

'LaKe Shore Drive

Address • 197-301 North Harbor Drive and 425-500 East Waterside Drive Applicant • IJKL, LLC and Lakeshore East LLC Introduced • September 13, 2018 Plan Commission • October 18, 2018

Subarea E Net Development Area

Address • 197-301 North Harbor Drive and 425-500 East Waterside Drive Applicant • IJKL, LLC and Lakeshore East LLC Introduced • September 13, 2018 Plan Commission • October 18. 2018

Pedestrian Walkway System - Pedway Level

Address ■ 197-301 North Harbor Drive and 425-500 East Waterside Drive Applicant • IJKL, LLC and Lakeshore East LLC Introduced ■ September 13, 2018
Plan Commission • October 18, 201B

#### Subarea E Parcelization Plan - Upper Level

(+/-) elev. +47.00 to +57.33 CCD

Address \* 197-301 North Harbor Drive and 425^500 East Waterside Drive Applicant • IJKL. LLC and Lakeshore East LLC Introduced • September 13, 2018 Plan Commission • October 18, 2018

#### Subarea E Parcelization Plan - Intermediate Level

(+/-) elev. +27.00 CCD

Address • 197-301 North Harbor Drive and 425-500 East Waterside Drive Applicant ■ IJKL, LLC and Lakeshore East LLC Introduced • September 13, 2018 Plan Commission • October 18, 2018

Address • 197-301 North Harbor Drive and 425-500 East Waterside Drive Applicant • IJKL, LLC and Lakeshore East LLC Introduced • September 13, 2018 Plan Commission • October 18, 2018

R.O.W. Adjustments - Upper Level



#### File #: SO2018-7759, Version: 1

```
;33
; &>
I lo.
111
```

**i**-



Harbor Drive j Lake Shore Drive

Address 197-301 North Harbor Drive and 425-500 East Waterside Drivi Applicant • IJKL, LLC and Lakeshore East LLC Introduced • September 13, 2018 Plan Commission • October 18, 2018

#### R.O.W. Adjustments - Intermediate Level

Address • 197-301 North Harbor Drive and 425-500 East Waterside Drive Applicant • tJKL. LLC and Lakeshore East LLC Introduced " September 13, 2018 Plan Commission • October 18, 2018

R.O.W. Adjustments - Lower Level

Address \* 197-301 North Harbor Drive and 425-500 East Waterside Drive Applicant \* tJKL, LLC and Lakeshore East LLC Introduced \* September 13, 2018 Plan Commission \* October 18, 2018

Address \* 197-301 North Harbor Drive and 425-500 East Waterside Drive
Applicant • IJKL. LLC and Lakeshore East LLC Introduced ■ September 13, 2018
Plan Commission • October IB, 2018

## ml for Publication

File #: SO2018-7759, Version: 1

Address • 197-301 North Harbor Drive and 425-500 East Waterside Drive Applicant • IJKL, LLC and Lakeshore East LLC Introduced • September 13) 2018 Plan Commission 

October 18, 2018

## nai

SITE PLAN

SCALE: 1" = 100'-0"

Address • 197-301 North Harbor Drive and 425-500 East Walerside Drive Applicant \* IJKL, LLC and Lakeshore East LLC Introduced • September 13, 2018 Plan Commission • October 18, 2018

## af for Publication

1 ) PROPOSED LOCATION FOR FENCE AND GATE AT THE CHANDLER, TO BE OPEN DURING PARK DISTRICT HOURS

**ENLARGED SITE PLAN - CHANDLER GATES** 

SCALE: NTS

Address • 197-301 North Harbor Drive and 425-500 East Waterside Drive Applicant • IJKL. LLC and Lakeshore East LLC Introduced • September 13, 2018 Plan Commission • October 18. 2018

File #: SO2018-7759, Version: 1

## ins! for Publication

**LOWER LEVEL 05** 

SCALE" 1M= IOO'-O" '

Address • 197-301 North Harbor Drive and 425-500 East Waterside Drive
Applicant • IJKL, LLC and Lakeshore East LLC
Introduced • September 13, 2018 Plan

Commission • October 18, 2018

Final for Publication

#### **BUILDING K/L SITE PLAN**

SCALE: 1" = 50'-0"

Address • 197-301 North Harbor Drive and 425-500 East Waterside Drive Applicant • IJKL, LLC and Lakeshore East LLC Introduced • September 13, 2018 Plan Commission • October 18, 2018

#### **BUILDING J SITE PLAN**

SCALE: 1" = 50'-0"

Address • 197-301 North Harbor Drive and 425-500 East Waterside Drive Applicant \* IJKL, LLC and Lakeshore East LLC Introduced • September 13, 2018 Plan Commission • October 18. 2016

I for Publication

#### LANDSCAPE PLAN

SCAI E" 1 " - IOO'-O'1

Address ■ 197-301 North Harbor Dnve and 425-500 East Waterside Dnve

Applicant • IJKL. LLC and Lakeshore East LLC

Introduced • September 13, 2018 Plan Commission • October 18,

2018

C W.M CRSIDE DR

#### **BUILDING K/L TREE PLAN**

SCALE: 1" = 50'-0"

Address • 197-301 North Harbor Drive and 425-500 East Waterside Drive Applicant • IJKL. LLC and Lakeshore East LLC Introduced • September 13, 2018 Plan Commission • October 16. 2016

#### **Planting Schedule**

4	_	
•	•	1

SYMBOL

#### Trees Canopy

SI	Cellts occident#HACKBERRY 3" Pride'	SEE DWG	NC	
1	Gary a ovata SHAGBARK HI3"	SEE DWG	N	

LATIN NAME COMMON NAM\*\*DBH0 SPACING •N/NC/NN

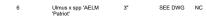


4 Gymnocladus d'ENTUCKY 3° SEE DWG NC
'Espresso or 'FCOFFEETREE
Titan'





Gleditsia triacaHONEY LOCU3" SEC DWG NC Shade Master' 'Moraine'





Trees Understory

#### File #: SO2018-7759, Version: 1



QTY	LATIN NAME COMMON NASIZE	SPACING	*N/NC/N
1	Cercis canad∉ASTERN RE70" WB	SEE DWG	N
1	Hamamelis viWITCH HAZE70" WB	SEE DWG	N
1	Sassafras alb\SASSAFRAS70" WB	SEE DWG	N

\*N == Native Species NC « Native Cultivar NN ~ Non-Native Species \*\*DBH £5 = Diameter at Breast Height (4')

#### **BUILDING K/L TREE SCHEDULE**

Address - 197-301 North Harbor Drive and 425-500 East Waterside Drive Applicant • IJKL, LLC and Lakeshore East LLC Introduced • September 13, 2018 Plan Commission • October 18, 2018

## ALL BELOW GRADE CONSTRUCTION INCLUDED IN PHASE 1. ALL GROUND LEVEL LANDSCAPING TO BE INCLUDED IN PHASE 1A.

#### BUILDING K/L LANDSCAPE PLAN

SCALE" I" = 50'- 0"

Address • 197-301 North Harbor Drive and 425-500 East Waterside Drive Applicant • IJKL, LLC and Lakeshore East LLC Introduced • September 13, 2018 Plan Commission • October 18, 2018

#### **Planting Schedule**

SYMBOL	Shrubs				
	QTY	LATIN NAMECOMMON NASIZE	SPACING	'N/NC/NN	
®	510	Buxus 'GreenGREEN GEM12" FP BOXWOOD	±12"	NN	
	240	Cotnus alba IKELSEYS DW/5 (5 GAL) RED OSIER	±30"	NC	
	150	DOGWOOD Comptoni* peSWEET FER#5 (5 GAL)	±30-	N	
	65	Diervilla ionicDWARF #3 = (3 HONEYSUCIGAL)	136"	N	
	125	Fothergilla £eWITCH ALDB#5 (5 GAL)	±36°	NC	
©	190	Hydrangea MUNCH KIN #5 (5 GAL) quercifolia OAKLEAF	142"	NN	
0	265	'Munctikin' HYDRANGE/ Kalmia anfimiSHEEP LAUK2 (2 GAL) rubra	±30"	N	
	210	Mahonra aquCOMPACT 012 (2 GAL) Comparta' GRAPE	±36°	NC	
(Md)	75	Micro blota CELTIC PRIC#3 (3 GAL) ducussata mCCYPRESS Pride1	±48"	NN	
®	60 31	Price Rhus aromatiGRO-LOW Fi92 (2 GAL) RhododendrcSUMAC Delaware Val White'	±48"	N NN	
		EVERGREEM24° FP AZALEA	±42"		
(Rpc)	46	RhododendrdKOREAN AZ/24" FP 24 ' 'Pouhhanens FP	±48"	NN	
(Rpc)	46 310	RhododendrdKOREAN AZ24* FP 24 * 'Pouhhanens FP  Taxus meadliEVLRI.OW YI 'Cverfow'	±48" ±48-	NN NN	
(Rpc)	310	Pouhhanens FP Taxus meadlEVLRI.OW Y			
,	310 Groui	Pouhhanens FP Taxus meaditEVLRI.OW YI 'Cverfow'			
,	Groui Herba	Pouthanens FP Taxus meadicVLRI.OW YI 'C'verfow'  ndcover aceous	±48-	NN	
,	Groui Herba	Pouthanene FP Taxus meadleVLRU.OW YI 'Overfow'  ndcover aceous Latin Namecommon Naize	±48- SPACING ±12*	*N/NC/NN	
SYMBOL	Group Herba	Pouthinens FP Taxus meadleVLRI.OW YI 'Cverfow'  ndcover aceous LATIN NAMECOMMON N.SIZE Assrum caneWILD GINGES*FP	±48- SPACING ±12* ±12*	NN *N/NC/NN	
SYMBOL	Groui Herba arv 2.275	Pouthinanes FP Taxus meadleVLRI.OW YI 'Coverfow'  ndCoVer aCeOUS LATIN NAMECOMMON N/SIZE  Aserum caneWILD GINGES*FP  Epimedlum x/RED BARREr1 (1 GAL)  Geramlum WILD GERAMZ (2 GAL)	±48- SPACING ±12" ±12" ±18"	NN *N/NC/NN N	
SYMBOL	310 Groui Herba atry 2275 760 235	Pouthinanea FP Traxus meadleVLRI.OW YI 'Overfow'  Indcover aceous LATIN NAMECOMMON NASIZE Aserum caneWILD GINGE8*FP Epimedium xRED BARREF1 (1 GAL) Geramium WILD GERAW2 (2 GAL) maculetum Lamium gateYELLOW #2 (2 GAL)	±48- SPACING ±12* ±12* ±18* ±24-	*N/NC/NN N	
SYMBOL	310 Groui Herba ary 2.275 760 235	Pouthinanes FP Taxus meadleVLRI.OW YI Toxerfow  Indcover  Ceous LATIN NAMECOMMON NAIZE  Aserum ceneWILD GINGES*FP  Epimedium xRED BARREI 1 (1 GAL)  Geramium WILD GERANIZ (2 GAL) maculetum  REFERENCE GERANIZ (2 GAL) POFystelchumCHRISTMASIZ (2 GAL)	±48- SPACING ±12* ±12* ±18* ±24-	*N/NC/NN N NN NN	
SYMBOL	310 Groui Herba qny 2,275 760 235 125	Pouthinanea FP Taxus meadleVLRI.OW YI 'Cverfow'  IndCOVEF  ACCOUS LATIN NAMECOMMON NAIZE  Asarum caneWILD GINGES*FP Epimedium xRED BARREI 1 (1 GAL) Geramium WILD GERANIZ (2 GAL) maculietum  Lamium geteYELLOW #2 (2 GAL) ARCHANGEI PoFystichumCHRISTMASIIZ (2 GAL) acrosticholde	±48- SPACING ±12* ±12* ±16* ±24- ±16* ±12*	*N/NC/NN N NN NN NN	
SYMBOL	310  Group Herba ary 2275 760 235 125 190 340 1.430	Pouthinanea FP Taxus meadleVLRI.OW YI 'Cverfow'  Indcover  CCCOVER  ACCOVER  ASSETT OF THE STANDARD OF THE STA	±48- SPACING ±12* ±12* ±16* ±24- ±16* ±12*	*N/NC/NN N NN NN NN NN	

#### File #: SO2018-7759, Version: 1

	QTY	LATIN NAMECOMMON N/SIZE	SPACING	*N/NC/NN
©	1.5GS	Car ex hirtifolHAIRY WOO#1 (1 GAL)	±12"	N
©	1.565	Calex jamesilGRASS SED#1 (1 GAL)	112"	N
©	815	Carex rosea CURLY-STY#1 (1 GAL) WOOD SED(	±12"	N
®	50	Carex aprengLONG-BEAK#1 (1 GAL) SEDGE	±1B*	N
	50	Craft ostis tp:PURPLE LOW1 (1 GAL) GRASS	±18"	н

Address • 197-301 North Harbor Drive and 425-500 East Waterside Drive Applicant • IJKL, LLC and Lakeshore East LLC Introduced • September 13, 2018 Plan Commission • October 16, 2018

N/NC/NN

Trees Canopy
SF.F. DWG | NC
COMMON-NAME
hACKRERRY
Gleditisi tracanthos Shade Master or 'Moraine'
KENTUCKY COFFEETREE
HONEY LOCUST



Populus deltoidcs 'Souixland'

EASTERN COnONWOOD

Quercus macrocarpa

Quercus rnuehlenbcre

Styphnolobiam japonicum

Ulmus x spp 'Acoladc' or "Patriot"

JAPANESE PAGODATREE

#### SYMBOL Trees Understory

	QTY	LATIN NAMCOMMON ISIZE	SPACING	* N/NC/NN
<b>(7)</b>	9	AmelanchierALLEGHEN70" WB (mul'istem) SERVICEBE	SEE DWG	N
. ,	2	Crataegus cCOCKSPUF70" WB (multistem) HAWTHORI	SEE DWG	N ti
+)	12	Cercis canaEASTERN F70- WB (muttistem)	SEE DWG	
	2	Hamamclis Witch haz/70" WB (multistem)	SEE DWG	ti
	4	Sassafras alSASSAFRA70" WB	SEE DWG	N

\* \*DBH 0 = Diameter at Breast He-grit (4 )

Address • 197-301 North Harbor Drive and 425-500 East Waterside Drive Applicant • IJKL, LLC and Lakeshore East LLC Introduced • September 13, 2018 Plan Commission • October 18. 2018

### ALL GROUND LEVEL LANDSCAP


#### **BUILDING J LANDSCAPE PLAN**

SCALE: 1" = 50'-0"

Address • 197-301 North Harbor Drive and 425-500 Easl Waterside Drive Applicant • IJKL. LLC and Lakeshore East LLC Introduced • September 13. 2018 Plan Commission • October 18, 2018

# inal for Publicatioi

SVMBOL		ndcover aceous			
	Q1Y 714	LATIN COMMON NASPACING "	*" N/NC/NN		
0		AlarumWILD (C" FP + 12" <a <="" href="http://i&lt;/td&gt;&lt;td&gt;N&lt;/td&gt;&lt;td&gt;&lt;/td&gt;&lt;/tr&gt;&lt;tr&gt;&lt;td&gt;G&lt;/td&gt;&lt;td&gt;238&lt;/td&gt;&lt;td&gt;EpimedRED B(1 GAL±12" td=""><td>NN NH</td><td></td></a>	NN NH		
©	112	GeramlWILD (#2 (2 G+ 18"			
©	40	LarniumYELLO92 (2 G124"	NN		
©	59	Polysti/CHRIS#2 (2 C±18" acrostic	NNN		
	7G4 318	Polyn iJACOB6"FP ±12"			
		SedumTHREE#1 (1 G±8" STONE			
SYMBOL	G	roundcover			
	GI QTY SIZE	TASSES/SEDGES LATIN NAME COMMON NAME SPACING "N/NC/NN			
	349	Carex hirtifolia HAIRY WOOD#1 (1 GAL)	±12"	N	
®	349	Carex jamesu GRASS SEDG#1 (1 GAL)	±12"	N	
®	182	Carex rosea CURLY-STYLE#1 (1 GAL) SEDGE	±12"	N	
©	152	Carex sprenEeLONG-BEAKE[*1 (1 GAL)	±18"	N	
	112	Eragrostis specPURPLE LOVE#1 (1 GAL)	±18"	N	
SYMBOL	Shrubs				
	QTY	LATIN NAME COMMON NAMSIZE	SPACING	*N/NC/NN	
	847	Buxus 'Green (GREEN GEM £12" FP	±12"	NN	
	85	Cornus atba 'KKELSEYS DW/15 (5 GAL) OSIER DOGW	±30"	NC	
R	84	Carpinus betuluHORNBEAM (h«5 (3 GAL)	±32"	N	
©	311	Comptonia penSWEET FERN ts- (5 GAL)	±30"	N	
(D	149	Cornus sericeaRED OSIER DQ4" FP	±32"	NC	
® © (D ©	104	Dirca palustns LEATHERWOG#5 (5 GAL)	±30"	N	
©	242	Dicrvilla lomcerDWARF HONE*3 (3 GAL)	±36"	N	
0	45	Fothergilla gard/VITCH ALDER»5 (5 GAL)	±36"	NC	
	66	Hydrangea queMUNCHKIN O/»5 (5 GAL) 'Munchkin' HYDRANGEA	±42"	NN	
0	204	Kalmia angustlfSHEEP LAURE12 (2 GAL)	±30"	N	
<del>-</del> '	340	Mahcnin aquifoCOMPACT OR#2 (2 GAL) : 'Corr.pac GRAPE (3 GAL)	3 ±36"	NC	
(Md)	247	"Celtic; Pride' CELTIC PRIDE CYPRESS	±48"	NN	



# Shrub And Groundcover Zones

( ^

DESCRIPTION
SHRUB COVER MODULE

SHRUB COVER MODULE

SHRUB COVER MODULE

GROUNDCOVER MODULE

GROUNDCOVER MODULE

LZZ1

GROUNDCOVER MODULE QTY LATIN NAME

## **Climbing Plants**



COMMON NAME SIZE VIRGINIA CREEPER

TRUMPET VINE

Patlienoassus qumqucfolia

Pathenocissus tncuspidata

\*N == NATIVE SPECIES
NC == NATIVE CULTIVAR
NN = NON-NATIVE SPECIES

\*\*DBH 0- DIAMETER AT BREAST HEIGHT (4')

Address • 197-301 North Harbor Drive and 425-500 East Waterside Drive Applicant • IJKL, LLC and Lakeshore East LLC Introduced • September 13, 2018 Plan Commission • October 18, 2018

## **BUILDING I TREE PLAN**

SCALE: 1" = 50'-0"


Address \* 197-301 North Harbor Drive and 425-500 East Waterside Drive Applicant \* IJKL. LLC and Lakeshore East LLC Introduced September 13, 2018 Plan Commission • October 18, 2018

### **Planting Schedule**

Trees Canopy

QTY LATIN NAME COMMON NAN\*DBH0 SPACING \*NNC/NN

1 Celtis occident#IACKBERRY 3\* SEE DWG NC



'Patriot'	

STMBOL	Trees	Understory		
	QTY	LATIN NAME COMMON NASIZE	SPACING	•N/NC/NN
0	1	Cercis canad∉ASTERN RF70" WB	SEE DWG	N
0	1	Hamamelis viWITCH HAZE70" WB	SEE DWG	N
$\wedge$	1	Sassafras albSASSAFRAS70" WB	SEE DWG	N

<sup>\*</sup>N = Native Species NC = Native Cuttivar NN = Non-Native Species \*\*DBH 0 = Diameter at Breast Height (4')

Address • 197-301 North Harbor Drive and 425-500 East Waterside Drive • Applicant • IJKL. LLC and Lakeshore East LLC Introduced • September 13, 2018 Plan Commission • October 18, 2018

#### **BUILDING I LANDSCAPE PLAN**

SCALE"]" = 50'-0"

Address • 197-301 North Harbor Drve and 425-500 East Waterside Drve

Applicant • IJKL, LLC and Lakeshore East LLC

Introduced • September 13. 2018 Plan Commission • October 18. 2018

## **Planting Schedule**

SYMBOL Shr alcss\* 5BG1±N 20K#±N 1CS1±N © 6DC#±N © 1rd/#±N 1HN/:+N © 2KS1±N 0 2aC1±N 7MC#±N (Md) 6RC1+N

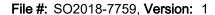
(Rpc) 4RK2±N

SYMBOL	Groundcover Herbaceous				
0	2AV6±N NN				
0	7ERf±				
©	2GV#±NN				
© ©	1LY#±NN 1FC ½N				
©					
	3PJ6±N				
	1ST# <u>+</u> N				
SYMBOL		undcover sses/sedge	SPACING	G'N/NC/NN	
©	1.303	Carex h:rtHAIRY Wf 1 (3 GA	L±12-	NN	
©	1.5G5	Carex jamGRASS SI11 (1 GA	AL±12'		
©	815 50	WOOD SE  Carex sprkONG-BE#1 (1 GA SEDGE	L±18"	N N	
	ВО	LratfosUs PURPLE Itl (1 GAL GHASS	)+ 1B"	N	

Address • 197-301 North Harbor Drive and 425-500 East Waterside Drive Applicant \* IJKL. LLC and Lakeshore East LLC Introduced • September 13. 2018 Plan Commission • October 18, 2018

# Finaf for Publicatio

# Final for Publication



ENLARGED DOG PARK PLAN SCALE: 1/16" = I'-O" Address • 197-301 North HarborDnve and 425-500 East Waterside Drive Applicant • IJKL, LLC and Lakeshore East LLC Introduced \* September 13, 2018 Plan Commission • October 18. 2018

Address • 197-301 North Harbor Drive and 425-500 East Waterside Drive Applicant • IJKL, LLC and Lakeshore East LLC Introduced • September 13, 2018 Plan Commission 

October 18, 2018

# Final for Publication

-IIe #: SO2018-7759, <b>version:</b> 1	
NTERMEDIATE LEVEL VEHICULAR ACCESS PLAN	
uddress • 197-301 North Harbor Drive and 425-500 East Waterside Drive Applicant • LIKL, LLC and Lakeshore East LLC, Introduced ■ Septe	mber 13, 2018 Plan Commission * October 18, 2018
ddress • 197-301 North Harbor Drive and 425-500 East Waterside Dnve Applicant • IJKL. LLC and Lakeshore East LLC. Introduced ■ Septe	mber 13, 2018 Plan Commission * October 18. 2018
uddress • 197-301 North Harbor Drive and 425-500 East Waterside Dnve Applicant • IJKL. LLC and Lakeshore East LLC. Introduced ■ Septe	mber 13, 2018 Plan Commission * October 18. 2018
uddress • 197-301 North Harbor Drive and 425-500 East Waterside Dnve Applicant • IJKL. LLC and Lakeshore East LLC. Introduced ■ Septe	mber 13, 2018 Plan Commission * October 18. 2018
uddress • 197-301 North Harbor Drive and 425-500 East Waterside Dnve Applicant • IJKL. LLC and Lakeshore East LLC. Introduced ■ Septe	mber 13, 2018 Plan Commission * October 18. 2018
uddress • 197-301 North Harbor Drive and 425-500 East Waterside Dnve Applicant • IJKL. LLC and Lakeshore East LLC. Introduced ■ Septe	mber 13, 2018 Plan Commission * October 18. 2018
uddress • 197-301 North Harbor Drive and 425-500 East Waterside Dnve Applicant • IJKL. LLC and Lakeshore East LLC. Introduced ■ Septe	mber 13, 2018 Plan Commission * October 18. 2018
uddress • 197-301 North Harbor Drive and 425-500 East Waterside Dnve Applicant • IJKL. LLC and Lakeshore East LLC. Introduced ■ Septe	mber 13, 2018 Plan Commission * October 18. 2018
uddress • 197-301 North Harbor Drive and 425-500 East Waterside Dnve Applicant • IJKL. LLC and Lakeshore East LLC. Introduced ■ Septe	mber 13, 2018 Plan Commission * October 18. 2018
ddress • 197-301 North Harbor Drive and 425-500 East Waterside Dnve Applicant • IJKL. LLC and Lakeshore East LLC. Introduced ■ Septe	mber 13, 2018 Plan Commission * October 18. 2018
ddress • 197-301 North Harbor Drive and 425-500 East Waterside Dnve Applicant • IJKL. LLC and Lakeshore East LLC. Introduced ■ Septe	mber 13, 2018 Plan Commission * October 18. 2018
ddress • 197-301 North Harbor Drive and 425-500 East Waterside Dnve Applicant • IJKL. LLC and Lakeshore East LLC. Introduced ■ Septe	mber 13, 2018 Plan Commission * October 18. 2018
ddress • 197-301 North Harbor Drive and 425-500 East Waterside Dnve Applicant • IJKL. LLC and Lakeshore East LLC. Introduced ■ Septe	mber 13, 2018 Plan Commission * October 18. 2018
ddress • 197-301 North Harbor Drive and 425-500 East Waterside Dnve Applicant • IJKL. LLC and Lakeshore East LLC. Introduced ■ Septe	mber 13, 2018 Plan Commission * October 18. 2018
ddress • 197-301 North Harbor Drive and 425-500 East Waterside Dnve Applicant • IJKL. LLC and Lakeshore East LLC. Introduced ■ Septe	mber 13, 2018 Plan Commission * October 18. 2018
ddress • 197-301 North Harbor Drive and 425-500 East Waterside Dnve Applicant • IJKL. LLC and Lakeshore East LLC. Introduced ■ Septe	mber 13, 2018 Plan Commission * October 18. 2018
ddress • 197-301 North Harbor Drive and 425-500 East Waterside Dnve Applicant • IJKL. LLC and Lakeshore East LLC. Introduced ■ Septe	mber 13, 2018 Plan Commission * October 18. 2018
ddress • 197-301 North Harbor Drive and 425-500 East Waterside Dnve Applicant • IJKL. LLC and Lakeshore East LLC. Introduced ■ Septe	mber 13, 2018 Plan Commission * October 18. 2018
ddress • 197-301 North Harbor Drive and 425-500 East Waterside Dnve Applicant • IJKL. LLC and Lakeshore East LLC. Introduced ■ Septe	mber 13, 2018 Plan Commission * October 18. 2018
ddress • 197-301 North Harbor Drive and 425-500 East Waterside Drive Applicant • IJKL. LLC and Lakeshore East LLC. Introduced ■ Septe	mber 13, 2018 Plan Commission * October 18. 2018
ddress • 197-301 North Harbor Drive and 425-500 East Waterside Drive Applicant • IJKL. LLC and Lakeshore East LLC. Introduced ■ Septe	mber 13, 2018 Plan Commission * October 18. 2018
viddress • 197-301 North Harbor Drive and 425-500 East Waterside Dnve Applicant • IJKL. LLC and Lakeshore East LLC. Introduced ■ Septe	mber 13, 2018 Plan Commission * October 18. 2018
ddress • 197-301 North Harbor Drive and 425-500 East Waterside Dnve Applicant • IJKL. LLC and Lakeshore East LLC. Introduced ■ Septe	mber 13, 2018 Plan Commission * October 18. 2018
ddress • 197-301 North Harbor Drive and 425-500 East Waterside Drive Applicant • IJKL. LLC and Lakeshore East LLC. Introduced ■ Septe	mber 13, 2018 Plan Commission * October 18. 2018
ddress • 197-301 North Harbor Drive and 425-500 East Waterside Drive Applicant • IJKL. LLC and Lakeshore East LLC. Introduced ■ Septe	mber 13, 2018 Plan Commission * October 18. 2018
UPPER LEVEL VEHICULAR ACCESS PLAN	* Address • 197-301 North Harbor Drive and 425-500 East Waterside Drive  Applicant • LJKL, LLC and
UPPER LEVEL VEHICULAR ACCESS PLAN	' Address • 197-301 North Harbor Drive and 425-500 East Waterside Dnve Applicant • IJKL. LLC and Lakeshore East LLC Introduced ■
	' Address • 197-301 North Harbor Drive and 425-500 East Waterside Dnve Applicant • IJKL, LLC and

File #:	SO2018-7759, Version:	1
---------	-----------------------	---

Address 197-301 North Harbor Drive and 425-500 East Waterside Drive Applicant \* IJKL, LLC and Lakeshore Fast LLC Introduced • September 13, 2018 Plan Commission \* October 18, 20ie

WEST SERVICE ROAD

EAST SERVICE ROAD AND LAKE SHORE DRIVE UNDERPASS

\*ANY IMPROVEMENTS UNDER LAKE SHORE DRIVE ARE SUBJECT TO APPROVAL OF THE CHICAGO PARK DISTRICT AND/OR OTHER APPROPRIATE AUTHORITIES

SERVICE ROAD PLAN SCALE: 1" = 50'- 0"

- 1) PROVIDE STOP SIGNS WITH STOP BARS TO ESTABLISH ALL-WAY STOP
- ©PROVIDE LANE EDGE STRIPING TO HELP CLARIFY TRAFFIC CONTROL





- 3 ) PROVIDE "SHARROW" PAVEMENT MARKINGS AND CAUTION/MERGE SIGNAGE TO INDICATE BICYCLE LANE MERGING WITH DRIVE LANE
- 4 ) PROVIDE TEXTURED PAVING
  MATERIAL TO SLOW BICYCLE SPEEDS AND INCREASE AWARENESS OF INTERSECTION FOR
  APPROACHING DRIVERS



©REFLECTIVE STRIPING APPLIED TO ASPHALT DESIGNATING PEDESTRIAN CAUTION ZONE



- 6) PROVIDE BOLLARDS TO PREVENT BICYCLES FROM USING PEDESTRIAN PATH
- 7) INSTALL FLASHING RED SIGNAL TO REINFORCE ALL-WAY STOP TRAFFIC CONTROL

# LOWER HARBOR-SERVICE ROAD INTERSECTION SCALE: N.I.S.

Address • 197-301 North Harbor Drive and 425-500 East Waterside Drive Applicant • IJKL, LLC and Lakeshore East LLC Introduced • September 13, 2018 Plan Commission • October 18, 2018

f for P

# **Final**

SECURITY FENCE TO CENTRALIZE PEDESTRIAN

OUTLINE OF PRECASTE CONCRETE WALL BEHIND

PAINTED PRECAST CONCRETE WALL

ENLARGED SECTION

**UNDERPASS** 

\*ANY IMPROVEMENTS UNDER LAKE SHORE DRIVE ARE SUBJECT TO APPROVAL OF THE CHICAGO PARK DISTRICT AND/OR OTHER APPROPRIATE AUTHORITIES

LAKE SHORE DRIVE UNDERPASS

SCALE: 1/32" = I'-0"

Address 

197-301 North Harbor Drive and 425-500 East Waterside Drive Applicant? IJKL, LLC and Lakeshore East LLC Introduced 
September 13, 2018 Plan Commission 

Oclober 18. 2018

# Final for Publication

\*ANY IMPROVEMENTS UNDER LAKE SHORE DRIVE ARE SUBJECT TO APPROVAL OF THE CHICAGO PARK DISTRICT AND/OR OTHER APPROPRIATE AUTHORITIES

LAKE SHORE DRIVE UNDERPASS

NTS

Address • 187-301 North Harbor Drive and 425-500 East Waterside Drive Applicant • IJKL, LLC and Lakeshore East LLC Introduced • September 13, 2018 Plan Commission • October 18, 2018

LOWER LEVEL 05 LOWER LEVEL 04
RETAIL RETAIL

#### **LOWER LEVEL 05 BASE ELEVATION**

SCALE: 1" = 50'-0"

Address " 197-301 North Harbor Drive and 425-500 East Waterside Drive Applicant \* IJKL, LLC and Lakeshore East LLC Introduced \* September 13, 2018 Plan Commission • October 18, 2016

# **Fina**

#### **BUILDING I - NORTH AND EAST ELEVATIONS**

SCALE: 1" = IOO'-O"

Address • 197-301 North Harbor Drive and 425-500 East Waterside Drive Applicant \* UKL. LLC and I akeshore East LLC Introduced • September 13, 2018 Plan Commission \* October 18, 2018

#### **BUILDING I - SOUTH AND WEST ELEVATIONS**

SCALE: 1" = IOO'-O"

Address • 197-301 North Hartior Drive and 425-500 East Waterside Drive Applicant • IJKL, LLC and Lakeshore East LLC Introduced • September 13, 2018 Plan Commission • October 18, 2018

# Final Publication

for

#### **BUILDING I - ENLARGED NORTH ELEVATION**

SCALE: 1" = 40'- 0"

Address • 197-301 North Harbor Drive and 425-500 East Waterside Drive Applicant ■ IJKL. LLC and Lakeshore East LLC Introduced • September 13, 2018 Plan Commission ■ October 18, 2018

File #·	SO2018-7759	Version:	1
I 110 m.	302010-1133	. VEISIUII.	- 1

MECHANICAL PENTHOUSE

SPANDREL GLASS

VISION GLASS ACCENT SPANDREL GLASS

## **BUILDING J- NORTH AND EAST ELEVATIONS**

SCALE: 1" = IOO'-O"

Address \* 197-301 North Harbor Drive and 425-500 East Waterside Drive Applicant \* IJKL. LLC and Lakeshore East LLC Introduced \* September 13, 2018 Plan Commission 
© October 18. 2018

178'-1"

A

A

A

A

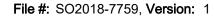
A


A

A

A

Y<sub>y</sub>V\$- 3" jL2' - iy T-Ty 29'-6" y 28'-11" y 26'-11" y 22'-T ylV-Vy





MIDDLE GRANITE CLADDING

**BASE** 

ALUMINUM -FLUOROPOLYMER COATING

VISION GLASS

SPANDREL GLASS TO MATCH VISION GLASS ACCENT SPANDREL GLASS

VISION GLASS

ACCENT SPANDREL GLASS

SPANDREL GLASS TO MATCH VISION GLASS

LAMINATED GLASS BALCONY GUARDRAIL

VISION GLASS ACCENT SPANDREL GLASS SPANDREL GLASS TO MATCH VISION GLASS ACCENT SPANDREL GLASS ANNODIZED ALUMINUM PANEL

#### **TYP PLAN**

#### **BUILDING J - ENLARGED WEST ELEVATION**

SCALE: 1" = 40'-0"

Address • 197-301 North Harbor Drive and 425-500 East Waterside Drive Applicant • IJKL, LLC and Lakeshore East LLC Introduced • September 13, 2018 Plan Commission 

October 18, 2018

#### **BUILDING KL - SOUTH AND WEST ELEVATIONS**

SCALE: 1" = 100'-0"

Address • 197-301 North Harbor Drive and 425-500 East Waterside Drive Applicant • IJKL, LLC and Lakeshore East LLC Introduced 
September 13, 2018 Plan Commission • October 18, 2018

'- -X-

31'-5" y&-V '[y<sup>22</sup>"6" y

ALUMINUM-ELUOROPOLYMER COATING

VISION GLASS

SPANDREL GLASS TO MATCH VISION GLASS

ACCENT SPANDREL GLASS

VISION GLASS

ACCENT SPANDREL GLASS

SPANDREL GLASS TO MATCH VISION GLASS ------ VISION GLASS ACCENT . SPANDREL GLASS

SPANDREL GLASS TO MATCH VISION GLASS ANNODIZED ALUMINUM PANEL

LAMINATED GLASS BALCONY GUARDRAIL

# **TYP PLAN**

## **BUILDING K/L - ENLARGED EAST ELEVATION**

SCALE: 1" = 40'-0"

Address • 197-301 North Harbor Drive and 425-500 Easi Waterside Dnve Applicant 🗷 IJKL, LLC and Lakeshore East LLC Introduced • September 13. 2018 Plan Commission • October 18, 2018

\_. I

c c o U o Q)\_Q D

ro-5-,

Office of the City Clerk Page 51 of 106 Printed on 6/27/2022

£j CD

cE°F

CJ

to y O

cu - ra ra
- A

E

cd "53

8 O CO

c: "a y

a| 2 - 0 < u cd

O £ CL

i- h h n o. a

E atz Cl u\_-a a> aj o c o o o ra -F

B



Ǽro III

IS

52 COLU a a < z 0)

CL


## 5 11

£Q. aj o E E

$$\begin{array}{c} \overset{\text{`inns'}}{\text{opcool}} 3x \\ \text{opcool} 3z \text{opcool} 3x \\ \text{opcool} 3x \text{opcool} 3x \\ \text{`ss} \\ \text$$

CD U) 03

3auq 3Joq\$ est el



j::r[pAia pan Jt-.p-^4

-i
V"
0
† i<sup>1</sup>i<sup>p</sup>I
I
J

anuanv ue3iipi>/|

со

o CN

0 000

\_

S ES a Ss

= o Q) S 3 o C- .9I CD < O >

c g o u o

```
c
D
```

а О -с

Ect£< CLOca E£coca

- с ~ТЈ
- ^ CO -C S

Е **е** 

- S 5 Tj .
- в тј

00 0 CN

υ **Ο** 

> D) C

# for Publication

- 0)-

Ε£

COZJŁEQ CO CL Q\_Cu

0

€₽o

С

```
£ a o > 0
```

```
«"5E
S3o.°
```

c 11 o

```
a, o _ ro
ui s o^
J! o £3
"S 5"
S2
g.£
          tj<sub>2</sub> g
          § s
s«
ΙE
        ■£
                              8
          > c
9 g
92 %
•> 8
     Ε
0
              Æ.
                              0
2 -5

t o silt

- £=

- cx-

O
     -5
              £
                              £
                              tj
■° 3
    o §11 ° f -III
         tuu.ccS
       , i- ra£-clo
     -p:
             Si «£
£ 3 .2 Q
EE<sup>3</sup>
=2 =§|=
«> tj 2
DSc
 3 1.11
 j S tt a.
```



tt) cn £

Office of the City Clerk Page 60 of 106 Printed on 6/27/2022

```
3-5£->■ c

o3 xu
e 1 a

o CN
CD_Q
O Ti
O
Egg uics

CO ti T)
6 Q
E S E
```

# **Publication**

0) ∨ ■ %x: "c7

o. a. 13



» 5 = ? ∞∘

O CN

£1 O U O

or **■**a

NgJ

2 a

ο£

=0 0 > 0 < J -0 0 5 0 5 CL 0 cl

L

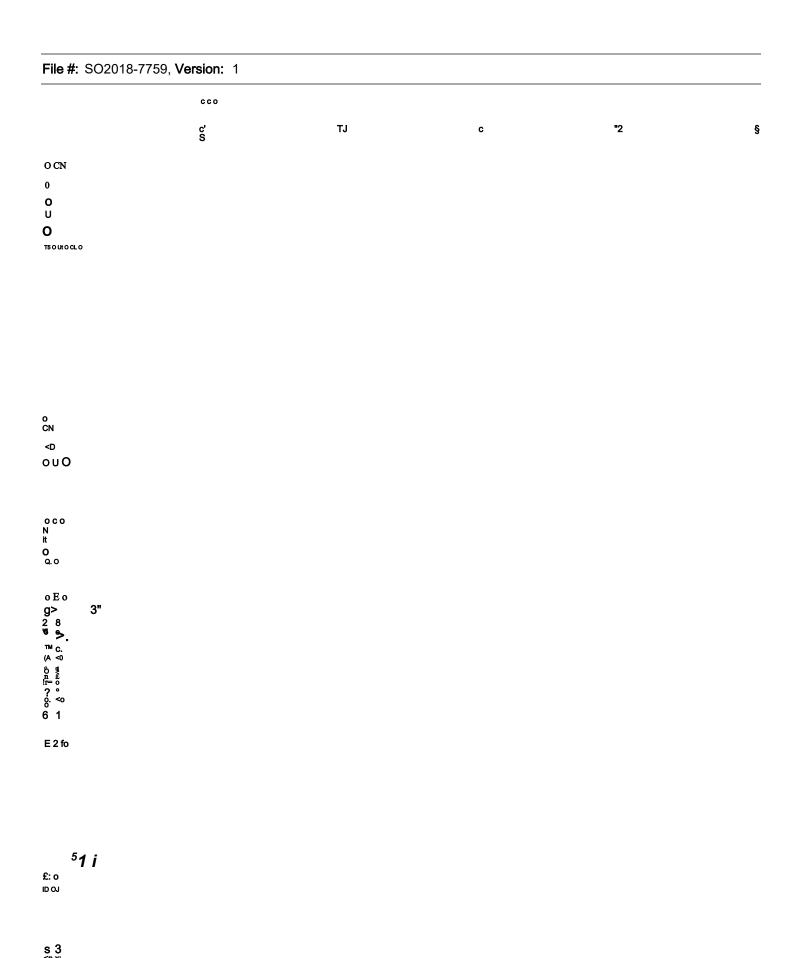
1

II II II II II

a)

-s -

°aE



Office of the City Clerk Page 63 of 106 Printed on 6/27/2022

∠ 0 TJ 2

E .5.

O (3£ «cu5

O CM CD XI O U O

СО

8 f

c £

5

Ш

^5 I

65

to E

O CN CD XI O 13

in

2
ACC B

ACC

8£

?8c?

# Final for Publication

Office of the City Clerk Page 65 of 106 Printed on 6/27/2022

5 D

```
CO
O
CN
aj
O U O
```

O CM O n o u O

```
Ci

m
Q
I
W

5£

S*2*~S^

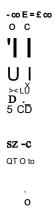
s v> B
o to w
is tt+D C
```

O CN

CD XI O U 0

I r-rr, O

LU 0. >-



r-Lil HI CC r- CO X r-

co

s

or O  $\,\mathbf{Z}\,$ 

UI CL

u. \*

CO O CN 1-? <D XI O U O

o or

LU CONTROL LU CONTROL LU CONTROL CONTR

o z

fo o.

c?«

E ro ro to

ro E c^- x co 9

la

LU O (- £ O <sup>M</sup> **m** 

x »

Осо

ξ̄: ο z

UJ CL >-r-

13 tS 7 z **€€** 

I in O

3 JC T

o CN **o3 n o** u O

39" 3 3

```
< -: - a o,n
```

```
OCN

OD

OCC

CC

COLU

5

CD

CEO

CEO

O | LU

£ M | Juli | > ^

CO + DO

OTS CUC-CD o CO

9 5

XI 149 ** 0 3 £ ro ^.
```

0 0 0) CD



### Final for Publication

u <

12 O

O CN

CD\_Q O **T3** 

O LU CL

81



10'5

```
00
O
CN
0 £) O
U
CD U D
a
t/O
c o a O
    rc co
ui a)
f, ° "
CO5= 0J ~
DJ £ - oj
                           <sup>1</sup> CL 2
              -- ∎a-s
    u a ai u
» 9 5 » E »
5 CO TJ
\begin{array}{ccc} t & N & C \ ; \\ \text{-E to} & & \\ & & \text{CD} & \\ & & & \text{O} \end{array}
-Q o CD £ (0 91(0 «
■s; ro oj £ UJ jz -t-
ra « cd
   ^ ro cn >• ^ -o
  -= 13 nj
```

```
.= 0
HI¹
 S3
 11
\overset{Lra}{5J} \circledast \ 2? \ge to \ O
   -So -
 °3 «-
to 3 « " E ro
5 CD °-
TO O C

(D CD y) Q. 'C jc:

Q W & D TM

Q CJ TJE

CD O Q. CO
   s it
   E •-,
oj oCi
CL-C a. £ \overset{\text{to}}{\text{co}} ro S o o \overset{\text{10}}{8} a5 2 i5. \overset{\text{^{\circ}}}{\text{^{\circ}}} coj£^{\circ}a
 ro - " c ° n
^{=3}_{\mathrm{CL}} o Q 5 '(/) LJJ
= £ "3 r a) .5
01 t= CD
? « ?J! o to o
jz
                   £ oj
                   o .£
     » sf 8
  ffi ~ «!.
*- i- CD COO)
8 -g ~
OJ£
n E
co ro
JZ c
S ro S ojJ!
o S
  "» s£S
E 5 .9
2 £ £ ■- K
```

o "

О

0 Q

© 0 Q 0 Z> Q 0 U C O U

0 C-

۹0

O O-"D O O JZ O Ja jZ O Z O JZ to o £

<D £Z

```
E_zt
O
5
i3 Q-^
c ı- cuco
```

D) 0) jj

SE=503-5

rgo Fo. xi
c CO £ OT
CO X- O. I

```
ocn
cu
ou
O
```

Q Z3 0 ui o. < 0

ຫ **a**:

```
Q Ero
CLa-§0°E
50
0£
2.
```

xIEoEo

3 t>.S v co t:

```
■aoy-ro

co-cocc

D. *s
■°=3<«
      1-1§i
       *3*
       c:gc
SECD...
CD CD CZ O CD > 70 ~ Q. 1) Q. D.J. 5 U -O a s 3<sup>£</sup>
   OJ "
oleo 5
                11
 ^3 Ui OD V)
t OI 3 OI
C/O tn
C CD_
   . 3 C O ==
DI E £=D
CZ O CED J
D Q. E J P
A tn E £
d. ro O m
CD c. of O Cau
                                                                                                                                                                                                                                                                                                 ■g
                                                                                                                                                                                                                                                                                                    0
 \ddot{D}_{-t}^{\mathrm{U}}
  οс
 CD
 CL
 x: o
jo
 _C
D) '0
 0
-C
           £ ro
           fi
E*
```

о о го-р.

y o

aiu Da <sup>∞</sup>C<sup><D</sup> "T3-CO

0

CO 2 CO

to £

- \*i

W \* Q - CO

CO CO

CO CO

E f? o £

\*-T>-ft <

co h-0) o XI tJJ

82

2x≪ Cji a3

O CM CD XI C

File #: SO2018-77	59, <b>Version:</b> 1		
oc <			
o or <			
OL p<			
» 2' S			
co oʻxi			
f0 01 :5 CI			
< z			
S O			
> DC Q			
be: <			
« t trc S ti <≞£			
4ilis			
<b>(((S</b> <sup>S</sup> ) > it o			
ii nm on oj 13 aa. O>o wme			
on ol 13 aa. (D o w m* - b m H t t t t t t t t t t t t t t t t t t			

## Final for Publication

co ∞d £3

```
UI
2 x § oj n
co c-±
e 2> -r .g> S
```

CXD O CN

```
cB n o u O
```

O = OTJ

```
2 ra ? w L

2 x CON tO CD Cc

4 cl£ Q nt cu^ucd

C O

U
D
```

₀. S

0

```
5 u J i

covico n.

5 cn o I

njo. ≠= coxi
```

o.<

£ - tz-n

,80

```
tj.>

tj.>

Soco se final se f
           a Sa eg o co 2
           *D >--Cl
> is -2
CD C *CD
£ ** «
CD CT *ETJ
Sol? a £ × g
                                                                                                                                                                                                               HE
                                                                                                                                                                                                                                 CD «)±3
.1-8 .E
```

Fin

**O°** QQ

```
£ "CD
          v, y
  -1= Cu C \
-O
      U
   ■5= >■ *r
       0) CU ^Q
co tl U
o r 5 O M
                                                                    p_{C-} - o \le u_{f>-}
  5 ~ mn
'ft S £
      •2 8 co J»
   'tĪ? * "
      §>~ coS
2S £m
£» ne
       Si »O
8 8-o
co -c
» Q"
         g >- " c c c. Sj> f £ ™. =5 5
   -in-∎=--j3~C0-
       -S* 05 CD
     s
(D HŪ ÇD H
x: o o tj
I- .2to co
                  ۸ ۸
                   1? "O TM

4 Ct)" TM

5 VCD
  C0 ~ CD***
E '-5 £5

5

c

c

c

c

c

c

c

c

c

c

c

c

c

c

c

c

c

c

c

c

c

c

c

c

c

c

c

c

c

c

c

c

c

c

c

c

c

c

c

c

c

c

c

c

c

c

c

c

c

c

c

c

c

c

c

c

c

c

c

c

c

c

c

c

c

c

c

c

c

c

c

c

c

c

c

c

c

c

c

c

c

c

c

c

c

c

c

c

c

c

c

c

c

c

c

c

c

c

c

c

c

c

c

c

c

c

c

c

c

c

c

c

c

c

c

c

c

c

c

c

c

c

c

c

c

c

c

c

c

c

c

c

c

c

c

c

c

c

c

c

c

c

c

c

c

c

c

c

c

c

c

c

c

c

c

c

c

c

c

c

c

c

c

c

c

c

c

c

c

c

c

c

c

c

c

c

c

c

c

c

c

c

c

c

c

c

c

c

c

c

c

c

c

c

c

c

c

c

c

c

c

c

c

c

c

c

c

c

c

c

c

c

c

c

c

c

c

c

c

c

c

c

c

c

c

c

c

c

c

c

c

c

c

c

c

c

c

c

c

c

c

c

c

c

c

c

c

c

c

c

c

c

c

c

c

c

c

c

c

c

c

c

c

c

c

c

c

c

c

c

c

c

c

c

c

c

c

c

c

c

c

c

c

c

c

c

c

c

c

c

c

c

c

c

c

c

c

c

c

c

c

c

c

c

c

c

c

c

c

c

c

c

c

c

c

c

c

c

c

c

c

c

c

c

c

c

c

c

c

c

c

c

c

c

c

c

c

c

c

c

          _co_o. £ o
   ■E S 5> S -5 := ca LU 8 38
                                                                                                                                                                                                                                                                                                                                                                                                                                                                                                                uj c:
  E S c m
  CO CD CD
E£-5
£t
   to CJ c
   _{
m o} or {
m oj} <
   2 cjj
                                                     rj £
                    o oj to
£ ca q.
a. 5
                               5 S o
                                                                  i ca
* oj
ca co 2> E
                                     8 » 5
```

```
。 CL OJ
> E
§ CJ Q.
                                                      ~ OJ CL
         % 2
W O C O

tf) CD *CO

JTJOJ

TJ>

=OJ

21J
       ^ oj oj
?5 E
JJC * s s
CO£
oj ca
       5 sSli
         to ti Sa ° LJ
ca S o- TJ
       \begin{array}{l} j|\:a.\:6\:x:\:I-E\:£\:o\:o\:\:>\:"\:OJ\:\:jj\:X\\ c_o\:\:c_0\:\:b_o\\ S\:\:5>S\:H\\ \cdot^{_1}\:\:\circ\:O_J\:\:\circ\:M\:\:JS\:5\\ \end{array} 
                                                                    i TJ JJ sL
         = E
         OJ §
         SĔ
                                                                                                                                                                                                                                                                                                                                                                                                                                                                                                                                                                                                                                                                                                                                                                                                                                                                                                                                                                                                                                                           ■ £3 x: >, o == \blacksquarec'
                          TJ TJ CO o-'
       EE
b; O CO £CO
                                              £E
                  oi oi oj±;
                                                • tj a .2
       a> cd
                                                   ■D = ^ .ffi c = 3 0.2
    **D = ^ .fff c = 3 0

**a T - **

" 2 E

CO "5

CD 0

-3 S

= « « p " 5 p TJ XJ F Om

O S

CO t

" N O CD

cd "E CO "5

" S = **

" S = *

" S = **

" S = *

" S = **

" S = *

" S = *

" S = *

" S = *

" 
CD O CD O CD O S S & ✓

a. o ■9 8

To 3 S

e a
                                                                                                                                                             °£
                                                                                    ■§.
°0.
                                                                                                                                                             8
xi
o
               .e a<sup>a</sup> .
"S co S .
S -i °S
         codis E°
       = 2X0,
CD O
XI OI OJ CZ
      O XI g w:

« X: H cl

- E 3 0

1 = n

0

1 ° ¥=

X: _ cd H £ tj

CD CD^ 3CD

TJ CO
                                                                                                                                                                                                                                                                                                                                                                                                                                                                                                                                                                                                                                                                                                                                                                                                                                                                                                                                                                                                                                                                                                          © -s ,E
                                                                                                              o dj S
       <sup>oj oj</sup>
e oj
                                                                       E xl J2
£ E
         E 5c
                                                                    TJ 5
         5 E
                                                                       ΕgΙ
                               = E
         5> co .=
                                        CD JO _ LJ^
                                                         Qj CO CO XOJ
         E - tf o
```

```
Е
S 5
S-2 = J2
« Q £
```

00 O CN <D

ουΟ

g

(J c CD Q O) c

DO

۰E

5 y j

```
3 CD X) Jb
```

^ 5 ££tj mot | E" 1 s I j?

```
đi Q
c *5
x: en
3 co
Ш
TJ.2

£ Ol

coc

i !

oj >-

» d

x oo

■- ¥

5 TJ
          CDOJ S
ΝI
          o>SI
 to .b
о 32
         cd co
~ ©
cn
                             s;
x £
w2
£ ocd
         "P E t- P.
EntEfrico CO CO TIVE X~
                               ■5££
                          55
TJ E
                     CO oj£
      * s g
'x + cd co
                               TJ > _ C=
£E tjcc=
-- c co jp
Di cfl -J1=m
t· o;11
```

8 & \* p

o 2 co

E

**E** °

 $\mathsf{m}\,\mathsf{m}\,\mathsf{E}$ 

```
O CM CD O O O E 9.££5
```

С

U c u> CJJ Q D) c '5 ∞ 5 0 \$ -d a .sot?

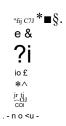
### 

TJ xi TJ 01,OJ OI 1Î ii W

' 2 3 r y w ij

•c 3 P S -3 55 S'

& TM £



ro a § 1

° £2

5 n tj

\$ \*

' tr tj ra tj

**F**eu**1** CJ.5.

```
CO GI O) U

00

CM O

N O

U O
```

# Fina! for Publication

```
■F. e -vr; 9 a
                   £5 m-
  ? °»
" M n ";rCD --
3 CD £mO
CD. Q. co - fi 1= "5
;£O
S ij I
S. i a
    fZ % _ 1- TJ «j
J- *t⊳^~n
c co
Ε
CD
32 '5
   » (0) s c
c ij T3 (1)
~ ^ ∎= ro
"£ » 3 * g ° 1 x r?
```

```
cd £ *! 55,
> m
S r? ro ^ ■£
       §es»§
SS'le°ic»E
        £ I o- E I
  % <a l
-.e ■■■!=-c-
a; E
CO tf]
o J Ij ? c
D) « « WTJ
EG"
LU
¹ Cn cn
JC Jc JC OJ U
           S£OE
E g
0) 22
« 1
CO CO
sz cn - ffl cn
f_{33}
                                                                                                                                                                                                   ■5 2 cau
СО
         - ^ c= l= cn,
oj en I
          2. 5)
5= 0
0.3 coo jc x:
tj OT=
a C >>>
  SIE |
     £ E•§
cl 2 l
SE
•S ? nre
WWtj to E E E
        CO£
        oj x:
    E j5
       DE
                                                                                                                                                                                                         ■g ^
```



CDC f=

```
$\frac{\psi_{0}}{\psi_{0}} \frac{\psi_{0}}{\psi_{0}} \frac{\psi_{0}}{\
```

0 U O

```
OITJ CD (j)
3 f?
CO QJ (/J
cn "bi;
in 3
D J*O
5 8-5
jd cr-c>
XJ CDD-C
c "cal
in
i2 cd

TJ ^ CO to
c-r: *T 9-

CO CD

E _ C_CD CD OCJ

S § I

Oj >
f ! T. tS
```

cD

030

^ xt to cr\* E iS

```
*E o)

% E
E V. <-
So? tn (0 P tn C ^ O-
to E
S £
```

ffESiSuCO)

```
£ H £ £

Z £ f S A

A S 8 I

5 £

"E.

3 C A TM a fi

"CO 3 E S TO C TO CO
```

,

OI TJ

tO CNJ OJ £

```
ra c b! i? 2 m < 0
s1
     jÇÇ×j<sub>St•»∎</sub>
co_c: -j=
£ CJ -2 o_ _ OJ
           2 3 O T? o cr 3 O
sz * .S> •* >. mJ^ o o. c**o
                Si8
          oj otj
          g o=
2 TJo
19 COCO
i_ ttJ
J2 OJ
          £ oS
        ■ o J
       Ego
fli Ci
           E1£S
          l€fi
         i-CD<sup>10</sup> C
CO SZTJCO
          0Jo3c
tjc:ora
```

)<


```
co co CJ ^
(5.Euo
```

### Final for



\*5 2 <\* -( Q - ° = E-

£CD



### DEPARTMENT OF PLANNING AND DEVELOPMENT CITY OF CHICAGO

#### **MEMORANDUM**

To: Alderman Daniel S. Solis

Chairman, CKY Council Committee on Zoning

From: II

David L. Rewman Commissioner

Department of Planning and Development Date: October

18, 2018

Re: Proposed Amendment to Planned Development #70 (2018) (generally located at 197-301 N. Harbor Drive and 452-500 E. Waterside Drive

On October 18, 2018, the Chicago Plan Commission recommended approval of a proposed Amendment to Planned Development #70 (2018), submitted by the Co-Applicants, Lakeshore East, LLC, and IJKL, LLC, for the property generally located at 197-301 N. Harbor Drive and 452-500 E. Waterside Drive. The applicant is proposing to construct a three building residential/mixed use project on an interconnected base, not to exceed 950' in height with accessory parking and open space.

A copy of the proposed ordinance, planned development statements, exhibits, bulk table, staff report and Chicago Plan Commission resolution are attached. I would very much appreciate your assistance in having\_this matter heard at the next possible City Council Committee on Zoning. If you have any questions in this regard, please do not hesitate to contact me at 744-9476. Thank you.

Cc: Anna Robles, Dan Klaiber
121 NORTH LASALLE STREET, ROOM 1000, CHICAGO, ILLINOIS 60602

PD Master File (Original PD, copy of memo)