

Office of the City Clerk

City Hall 121 N. LaSalle St. Room 107 Chicago, IL 60602 www.chicityclerk.com

Legislation Text

File #: O2018-9205, Version: 1

CHICAGO November 14, 2018

To the President and Members of the City Council:

Your Committee on Finance having had under consideration a communication recommending a proposed ordinance concerning the authority: (1) to approve the enlargement of the boundaries of the Original Area of Special Service Area Number 48 and to authorize the levy of a Services Tax upon the property within the enlarged area; (2) to approve the Special Services distinct from the Original Special Services; (3) to approve the extension of the Levy Period for the levy of the Services Taxes within Special Service Area Number 48; (4) to approve the 2019 Budget; and (5) to approve the Service Provider Agreement for Special Service Area Number 48.

Direct Introduction

Having had the same under advisement, begs leave to report and recommend that your Honorable Body pass the proposed Ordinance Transmitted Herewith.

This recommendation was concurred in by of members of the committee with

Respectfully submitted

Chairman

Department of Planning and Development CITY OF CHICAGO

November 6, 2018

TO THE HONORABLE CHAIRMAN, EDWARD M. BURKE AND MEMBERS OF THE COMMITTEE ON FINANCE OF THE CITY COUNCIL

Ladies and Gentlemen:

I transmit herewith two ordinances for Special Service Areas.

Your favorable consideration of these ordinances will be appreciated.

David L. Reifman Commissioner
121 NORTH LASALLE STREET. ROOM 1000, CHICAGO, ILLINOIS 60602

Very truly yours,

ORDINANCE

WHEREAS, special service areas may be established pursuant to Article VII, Sections 6(1) and 7(6) of the Constitution of the State of Illinois, and pursuant to the provisions of the Special Service Area Tax Law, 35 ILCS 200/27-5 et seq., as amended from time to time (the "Act") and pursuant to the Property Tax Code, 35 ILCS 200/1-1 et seq., as amended from time to time (the "Code"); and

WHEREAS, on December 2, 2009, the City Council of the City of Chicago (the "City Council") enacted an ordinance (the "Establishment Ordinance") which established an area known and designated as City of

Chicago Special Service Area Number 48 (the "Original Area") and authorized the levy of an annual tax, for the period beginning in 2009 through and including 2018 (the "Original Period"), not to exceed an annual rate of three tenths of one percent (0.3%) of the equalized assessed value of the taxable property therein (the "Original Services Tax") to provide certain special services in and for the Area in addition to the services provided by and to the City of Chicago generally (the "Original Special Services"); and

WHEREAS, the Establishment Ordinance established the Original Area as that territory consisting approximately of North Avenue from the east side of Orleans Street to the west side of LaSalle Street on the south side of North Avenue and from the east side of North Park Avenue to the west side of LaSalle Street on the north side of North Avenue; Wells Street from the north side of Schiller Street to North Avenue, to include the buildings on all four corners at the intersection of North Avenue and Wells Street; and

WHEREAS, the Original Special Services authorized in the Establishment Ordinance include, but are not limited to: recruitment of new businesses to the Area, rehabilitation activities, maintenance and beautification activities, security, coordination of promotional and advertising activities, strategic planning for the Area, and other technical assistance activities to promote commercial and economic development (which may include, but are not limited to, streetscape improvements, strategic transit/parking improvement including parking management studies, and enhanced land use oversight and control initiatives); and

WHEREAS, the City Council finds that it is in the best interests of the City to (i) enlarge the boundaries of the Original Area (as enlarged, the "Area") (ii) authorize certain special services in the Area distinct from the Original Special Services (the "Special Services"), (iii) increase the maximum rate of the Original Services Tax from an annual rate of three tenths of one percent (0.3%) to 0.450% of the equalized assessed value of the taxable property within the Area (the "Services Tax") and (iv) authorize the extension of the time period for which the levy of the Services Tax is authorized within the Area from the Original Period to a period from tax year 2018 through and including tax year 2032 (the "Levy Period"); and

WHEREAS, certain funds in Fund A77 ("Fund A77") in the amount of \$35,384 are available for use in connection with the Area; and

WHEREAS, the Establishment Ordinance provided for the appointment of the Old Town Special Service Area Commission (the "Commission") to advise the City Council regarding the amount of the Services Tax to be levied and for the purpose of recommending to the City Council: (1) a yearly budget based upon the cost of providing the Special Services; (2) an entity to serve as a service provider (the "Service Provider"); (3) an agreement between the City and the Service Provider for the provision of Special Services to the Area (the "Service

201 <SSSA4S-L⁻\tension I-.nlarae Ord.doc

Provider Agreement"); and (4) a budget to be included in the agreement between the City and the Service Provider (the "Budget") (the aforementioned items 1 through 4 shall be known collectively herein as the "Recommendations"); and

WHEREAS, the Commission has heretofore prepared and transmitted to the Commissioner of the Department of Planning and Development (the "Commissioner") its Recommendations to the City Council, including the Budget; now, therefore,.

Be It Ordained by the City Council of the City of Chicago:

SECTION 1. Incorporation of Preambles. The preambles of this ordinance are hereby incorporated into this text as if set out herein in full.

SECTION 2. Findings. The City Council finds and declares as follows:

- a) The City Council enacted an ordinance on September 20, 2018 authorizing a public hearing (the "Public Hearing") to consider (i) the enlargement of the boundaries of the Original Area to the Area while keeping its designation as City of Chicago Special Service Area Number 48, (ii) the authorization of the Special Services distinct from the Original Special Services, (iii) the authorization of the extended Levy Period, and (iv) increase the maximum rate of the Original Services Tax from an annual rate of three tenths of one percent (0.3%) to 0.450% of the equalized assessed value of the taxable property within the Area, the Services Tax;
- b) Notice of the Public Hearing was given by publication at least once not less than fifteen days prior to the hearing in the Chicago Sun-Times, a newspaper published in and of general circulation within the City, and notice of the Public Hearing was also given by depositing said notice in the United States mail addressed to the person or persons in whose name the general taxes for the last preceding year were paid on each property lying within the Area, not less than ten days prior to the time set for the Public Hearing. For any properties for which taxes for the last preceding year were not paid, the notice was sent to the person last listed on the tax rolls prior to that year as the owner of the property;
 - c) The notice complied with all ofthe applicable provisions of the Act;
- d) The Public Hearing was held on November 1, 2018 by the Committee on Finance of the City Council. All interested persons, including all persons owning real property located within the Area, were given an opportunity to be heard at the Public Hearing regarding any issues embodied in the notice and have had an opportunity to file with the City Clerk of the City of Chicago (the "City Clerk") written objections on such issues;
- e) The Committee on Finance of the City Council has heard and considered all of the comments, objections, protests and statements made at the Public Hearing with regard to the issues embodied in the notice and has determined to recommend to the City Council that it is in the public interest and in the interest of the City and the Area to authorize the Special Services, extend the Original Period and the levy of the Services Tax, increase the maximum rate of the Original Services Tax from an annual rate of three tenths of one percent (0.3%) to 0.450% of the equalized assessed value of the taxable property within the Area and all as provided in this ordinance;
 - f) The Public Hearing was finally adjourned on November 1, 2018;

201 8SSA48-Lxtcnsion Imhirue Ord.doc

- (g) The sixty day period as described in Section 27-55 of the Act, in which an objection petition to this ordinance may be filed, commenced on November 1, 2018; and
- (h) The City Council hereby finds and determines that it is in the best interests of the City to (i) authorize the enlargement of the boundaries of the Original Area to the Area (ii) authorize

certain Special Services in the Area distinct from the Original Special Services (iii) authorize the extension of the time period for which the levy of the Services Tax is authorized within the Area from the Original Period to a period from tax year 2018 through and including tax year 2032, and (iv) increase the maximum rate of the Original Services Tax from an annual rate of three tenths of one percent (0.3%) to 0.450% of the equalized assessed value of the taxable property within the Area.

SECTION 3. Area Enlarged. The Original Area is hereby enlarged to the Area, which shall consists of the south side of North Avenue between Orleans and North Park; both sides of North Avenue between North Park and Clark Street; both sides of Wells Street between Concord and Hill Street; and Division Street between the CTA Brown Line elevated tracks on the west to LaSalle Street on the east. A legal description of the Area is attached as Exhibit 1 hereto and hereby incorporated herein. A map of the Area is attached as Exhibit 2 hereto and hereby incorporated herein. A list of Permanent Index Numbers for the properties in the Area is attached hereto as Exhibit 3 and hereby incorporated herein.

SECTION 4. Special Services Authorized. The Special Services authorized hereby include but are not limited to: customer attraction, public way aesthetics, sustainability and public place enhancements, economic/business development, safety programs, and other activities to promote commercial and economic development. The Special Services may include new construction or maintenance. Some or all of the proceeds of the proposed Services Tax are anticipated to be used by an entity other than the City of Chicago to provide the Special Services to the Area, which such entity shall be a "service provider" pursuant to a "services contract," each as defined in the Act. The Special Services shall be in addition to services provided to and by the City of Chicago generally.

SECTION 5. Authorization of Levy. There is hereby authorized to be levied in each year beginning in 2018 through and including 2032 the Services Tax upon the taxable property within the Area to produce revenues required to provide the Special Services, said Services Tax not to exceed an annual rate of 0.450% of the equalized assessed value of the taxable property within the Area. The Services Tax shall be in addition to all other taxes provided by law and shall be levied pursuant to the provisions of the Code. The levy of the Services Tax for each year shall be made by annual ordinance, commencing with this ordinance.

SECTION 6. Appropriations. There is hereby appropriated the following sums in the amounts and for the purposes necessary to provide the Special Services in and for the Area, the estimated amounts of miscellaneous income and the amounts required to be raised by the levy of the Services Tax indicated as follows:

OLD TOWN SPECIAL SERVICE AREA COMMISSION SPECIAL SERVICE AREA BUDGET

For the fiscal year commencing January 1, 2019 and ending December 31, 2019.

EXPENDITURES

201 8SSA4<S-r:.\tension Knlanie Ord.doc
Service Provider Agreement for the provision of Special Services

TOTAL BUDGET REQUEST

SOURCE OF FUNDING

Tax levy at an annual rate not to exceed of the equalized 0.450% assessed value, of the taxable property within Special Service Area Number 48

Carryover funds currently available from prior tax years

Fund A77

Late collections received by the City of Chicago attributable to the levy of the Services Tax in prior tax years, along with interest income thereon, if any

SECTION 7. Levy of Taxes. There is hereby levied pursuant to the provisions of Article VII, Sections 6 (a) and 6(I)(2) of the Constitution of the State of Illinois and pursuant to the provisions of the Act and pursuant to the provisions of this ordinance, the sum of \$482,950 as the amount of the Services Tax for the tax year 2018.

SECTION 8. Service Provider Agreement. The Commissioner of the Department of Planning and Development (the "Commissioner"), or a designee of the Commissioner (each, an "Authorized Officer"), are each hereby authorized, subject to approval by the Corporation Counsel as to form and legality, to enter into, execute and deliver a service provider agreement (the "Service Provider Agreement") as authorized herein with Old Town Merchants and Residents Association an Illinois not-for-profit corporation, as the service provider (the "Service Provider"), for a one-year term in a form acceptable to such Authorized Officer, along with such other supporting documents, if any, as may be necessary to carry out and comply with the provisions of the Service Provider Agreement. The Budget attached as Exhibit 5 hereto and hereby incorporated herein shall also be attached to the Service Provider Agreement as an exhibit. Upon the execution of the Service Provider Agreement and the receipt of proper documentation the Authorized Officer and the City Comptroller are each hereby authorized to disburse the sums appropriated in Section 6 above to the Service Provider in consideration for the provision of the Special Services described in the Budget. The Department of Planning and Development shall make a copy of the executed Service Provider Agreement readily available for public inspection.

2018SSA48-E\tension Enlarge Ord.doc

SECTION 9. Protests And Objections. If a petition of objection is filed with the Office of the City Clerk signed by at least fifty-one percent (51%) of the electors residing within the boundaries of the Area and by at least fifty-one percent (51%) of the owners of record of the property included within the boundaries of the Area within sixty (60) days following the adjournment of the Public Hearing, all as provided for in Section 27-55 of the Act, as a result of such filing the portions of this ordinance which authorize (i) the enlargement of the boundaries of the Area, (ii) the Special Services distinct from the Original Special Services, (iii) the extension of the Original Period and the levy of the Services Tax, (iv) the increase the maximum rate of the Original Services Tax from an annual rate of three tenths of one percent (0.3%) to 0.450% of the equalized assessed value of the taxable property within the Area, and (v) the Service Provider Agreement, shall be deemed to be null and void, and such provisions shall not take effect.

SECTION 10. Severability. If any provision of this ordinance or the application of any such provision io

any person or circumstances shall be invalid, such invalidity shall not affect the provisions or application of this ordinance which can be given effect without the invalid provision or application, and to this end each provision of this ordinance is declared to be severable.

SECTION 11. Filing. The City Clerk is hereby ordered and directed to file in the Office of the County Clerk of Cook County, Illinois (the "County Clerk"), in accordance with Section 27-75 of the Act, a certified copy of this ordinance containing an accurate map of the Area and a copy of the public hearing notice attached as Exhibit 4. The City Clerk is hereby further ordered and directed to file in the Office of the Recorder of Deeds of Cook County, in accordance with Section 27-40 of the Act, a certified copy of this ordinance containing a description of the Area, within 60 days of the effective date of this ordinance. In addition, the City Clerk is hereby further ordered and directed to file in the Office of the County Clerk, in accordance with Section 27-75 of the Act, a certified copy of this ordinance on or prior to December 25, 2018, and the County Clerk shall thereafter extend for collection together with all other taxes to be levied by the City, the Services Tax herein provided for, said Services Tax to be extended for collection by the County Clerk for the tax year 2018 against all the taxable property within the Area, the amount of the Services Tax herein levied to be in addition to and in excess of all other taxes to be levied and extended against all taxable property within the Area.

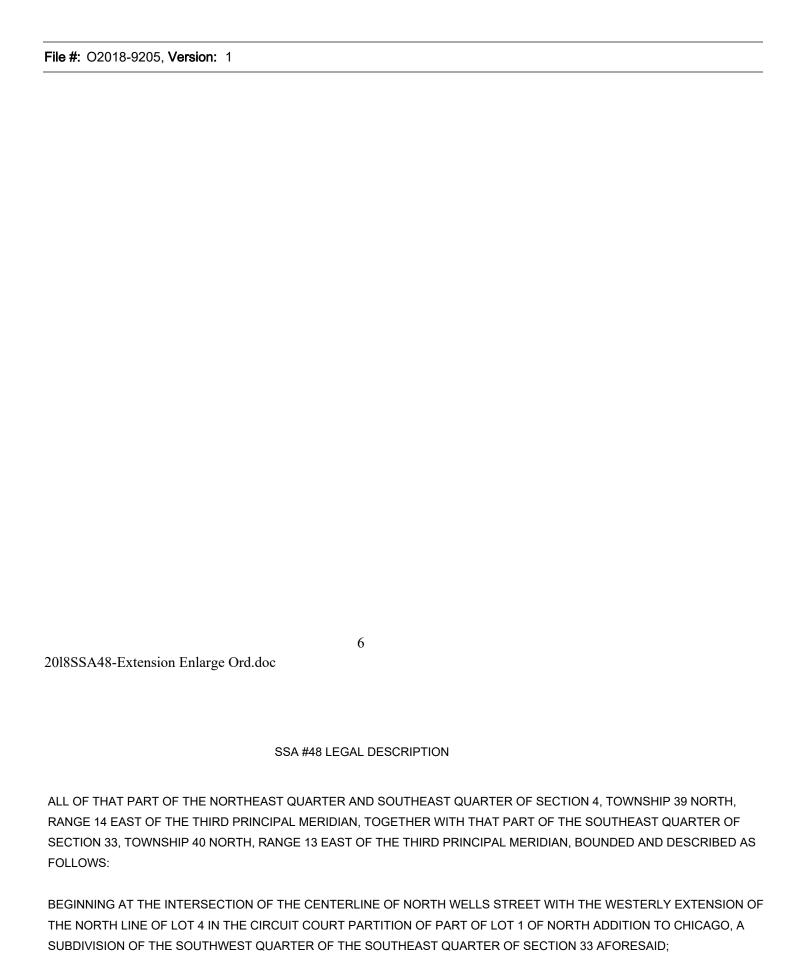
SECTION 12. Conflict. This ordinance shall control over any provision of any other ordinance, resolution, motion or order in conflict with this ordinance, to the extent of such conflict.

SECTION 13. Publication. This ordinance shall be published by the City Clerk, in special pamphlet form, and made available in her office for public inspection and distribution to members of the public who may wish to avail themselves of a copy of this ordinance.

SECTION 14. Effective Date. This ordinance shall take effect 10 days after its passage and publication.

201 8SSA48-E.\tcnsion I-nhirye Orel.doe

EXHIBIT 1 Legal Description See attached pages.



THENCE EAST ALONG SAID WESTERLY EXTENSION AND THE NORTH LINE OF LOT 4 IN CIRCUIT COURT PARTITION AFORESAID TO THE WEST LINE OF LOT 15 IN BLOCK B IN COUNTY CLERK'S DIVISION OF THAT PART OF UNSUBDIVIDED LAND LYING BETWEEN THE EAST LINE OF NORTH AMERICAN ADDITION AND THE WEST LINE OF CLARK STREET, IN THE SOUTHEAST QUARTER OF SECTION 33 AFORESAID;

THENCE NORTH ALONG SAID WEST LINE OF LOT 15 IN BLOCK B IN COUNTY CLERK'S DIVISION TO THE SOUTH LINE OF THE NORTH 108 FEET THEREOF;

THENCE EAST ALONG SAID SOUTH LINE OF THE NORTH 108 FEET OF LOT 15 IN BLOCK B IN COUNTY CLERK'S DIVISION AND THE EASTERLY EXTENSION THEREOF TO THE CENTERLINE OF LASALLE STREET;

THENCE SOUTH ALONG SAID CENTERLINE OF LASALLE STREET TO THE WESTERLY EXTENSION OF THE NORTH LINE OF THE SOUTH 100 FEET OF LOTS 4 & 5 IN REHM'S LINCOLN PARK ADDITION TO CHICAGO IN THE SOUTHEAST QUARTER OF THE SOUTHEAST QUARTER OF SECTION 33 AFORESAID;

THENCE EAST ALONG SAID WESTERLY EXTENSION AND THE NORTH LINE OF THE SOUTH 100 FEET OF LOTS 4 AND 5 IN REHM'S ADDITION TO CHICAGO AND THE EASTERLY EXTENSION THEREOF TO THE CENTERLINE OF CLARK STREET;

THENCE SOUTHEASTERLY AND SOUTH ALONG SAID CENTERLINE OF CLARK STREET TO THE EASTERLY EXTENSION OF THE SOUTH LINE OF LOT 7 IN THE SUBDIVISION OF LOT 108 (EXCEPT THE SOUTH 120 FEET THEREOF) OF BRONSON'S ADDITION TO CHICAGO IN THE NORTHEAST QUARTER OF SECTION 4 AFORESAID;

THENCE WEST ALONG SAID EASTERLY EXTENSION AND THE SOUTH LINE OF LOT 7 IN THE SUBDIVISION OF LOT 8, AND THE WESTERLY EXTENSION THEREOF TO THE CENTERLINE OF SANDBURG TERRACE;

THENCE NORTH ALONG SAID CENTERLINE OF SANDBURG TERRACE TO THE EASTERLY EXTENSION OF THE SOUTH LINE OF THE NORTH 85.05 FEET OF LOT 1 IN CHICAGO LAND CLEARANCE NO. THREE, A CONSOLIDATION OF LOTS AND PARTS OF LOTS AND VACATED ALLEYS IN BRONSON'S ADDITION TO CHICAGO AND CERTAIN RESUBDIVISIONS, TOGETHER WITH CERTAIN STREET AND ALLEY DEDICATIONS, ALL IN THE NORTHEAST QUARTER OF SECTION 4 AFORESAID;

SSA #48 LEGAL DESCRIPTION

THENCE WEST ALONG SAID EASTERLY EXTENSION AND THE SOUTH LINE OF THE NORTH 85.05 FEET OF LOT 1 IN CHICAGO LAND CLEARANCE NO. THREE AND THE WESTERLY EXTENSION THEREOF TO THE CENTERLINE OF LASALLE STREET;

THENCE NORTH ALONG SAID CENTERLINE OF LASALLE STREET TO THE WESTERLY EXTENSION OF THE SOUTH LINE OF LOT 10 IN ASSESSOR'S DIVISION OF LOT 109 OF BRONSON'S ADDITION TO CHICAGO IN THE NORTHEAST QUARTER OF SECTION 4:

THENCE WEST ALONG SAID EASTERLY EXTENSION AND THE SOUTH LINE OF LOT 10 IN ASSESSOR'S DIVISION OF LOT 109 AND THE WESTERLY EXTENSION THEREOF TO THE CENTERLINE OF THE 12 FOOT WIDE ALLEY WEST OF LASALLE STREET:

THENCE SOUTH ALONG SAID CENTERLINE OF THE 12 FOOT WIDE ALLEY WEST OF LASALLE STREET TO THE CENTER LINE OF THE 12 FOOT ALLEY SOUTH OF NORTH AVENUE;

THENCE WEST ALONG SAID CENTERLINE OF THE 12 FOOT WIDE ALLEY SOUTH OF NORTH AVENUE TO THE CENTERLINE OF THE 12 FOOT WIDE ALLEY EAST OF WELLS STREET, BEING ALSO THE NORTHERLY EXTENSION OF THE EAST LINE OF THE WEST 118.34 FEET OF.LOT 110 IN BRONSON'S ADDITION TO CHICAGO;

THENCE SOUTH ALONG SAID NORTHERLY EXTENSION AND THE EAST LINE OF THE WEST 118.34 FEET OF LOT 110 IN BRONSON'S ADDITION TO CHICAGO TO THE SOUTH LINE THEREOF:

THENCE EAST ALONG SAID SOUTH LINE OF LOT 110 IN BRONSON'S ADDITION TO CHICAGO TO THE EAST LINE OF THE 9 FOOT WIDE ALLEY EAST OF WELLS STREET:

THENCE SOUTH ALONG SAID EAST LINE OF THE 9 FOOT WIDE ALLEY EAST OF WELLS STREET TO THE NORTH LINE OF THE 20 FOOT WIDE ALLEY EAST OF WELLS STREET;

THENCE WEST ALONG SAID NORTH LINE OF THE 20 FOOT WIDE ALLEY EAST OF WELLS STREET TO THE WEST LINE THEREOF:

THENCE SOUTH ALONG SAID WEST LINE OF THE 20 FOOT WIDE ALLEY EAST OF WELLS STREET TO THE CENTERLINE OF THE 12 FOOT WIDE ALLEY NORTH OF BURTON STREET;

THENCE WEST ALONG SAID CENTERLINE OF THE 12 FOOT WIDE ALLEY NORTH OF BURTON STREET TO THE WEST LINE OF THE 12 FOOT WIDE ALLEY EAST OF WELLS STREET;

THENCE SOUTH ALONG SAID WEST LINE OF THE 12 FOOT WIDE ALLEY EAST OF WELLS STREET TO THE CENTERLINE OF THE 12 FOOT WIDE ALLEY SOUTH OF BURTON STREET;

2of n

SSA #48 LEGAL DESCRIPTION

THENCE EAST ALONG SAID CENTERLINE OF THE 12 FOOT WIDE ALLEY SOUTH OF BURTON STREET TO THE NORTHERLY EXTENSION OF THE WEST LINE OF THE EAST 172.06 FEET OF LOTS 1 & 2 IN COUNTY CLERK'S RE-DIVISION OF LOT 117 OF BRONSON'S ADDITION TO CHICAGO IN THE NORTHEAST QUARTER OF SECTION 4 AFORESAID:

THENCE SOUTH ALONG SAID NORTHERLY EXTENSION AND THE WEST LINE OF THE EAST 172.06 FEET OF LOTS 1 & 2 IN COUNTY CLERK'S RE-DIVISION OF LOT 117 TO THE SOUTH LINE OF LOT 2 AFORESAID;

THENCE WEST ALONG SAID SOUTH LINE OF LOT 2 IN COUNTY CLERK'S RE-DIVISION OF LOT 117 TO THE EAST LINE OF THE WEST 172.5 FEET OF LOTS 10 TO 13, INCLUSIVE, OF ASSESSOR'S DIVISION OF LOTS 92, 93, 94, 99,101,102 & PARTS OF LOTS 95, 96, 97 & 100 OF BRONSON'S ADDITION TO CHICAGO (EXCEPT THE WEST 114 FEETTHEREOF);

THENCE SOUTH ALONG SAID EAST LINE OF THE WEST 172.5 FEET OF LOTS 10 TO 13, INCLUSIVE, OF ASSESSOR'S DIVISION AFORESAID TO THE SOUTH LINE OF LOT 10 AFORESAID;

THENCE WEST ALONG SAID SOUTH LINE OF LOT 10 OF ASSESSOR'S DIVISION TO THE EAST LINE OF THE WEST 172.08 FEET OF LOTS 1 & 2 IN WACKER & OTHER'S RE-SUBDIVISION OF PART OF ORIGINAL LOTS 96, 97 & 99 IN BRONSON'S ADDITION TO CHICAGO:

THENCE SOUTH ALONG SAID EAST LINE OF THE WEST 172.08 FEET OF LOTS 1 & 2 IN WACKER & OTHER'S RE-SUBDIVISION TO THE SOUTH LINE OF LOT 2 AFORESAID;

THENCE WEST ALONG SAID SOUTH LINE OF LOT 2 IN WACKER & OTHER'S RE-SUBDIVISION TO THE WEST LINE OF LOT 6 IN THE RESUBDIVISION OF SUB-LOTS 4, 5 & 6 OF LOT 98 IN BRONSON'S ADDITION TO CHICAGO IN THE NORTHEAST QUARTER OF SECTION 4 AFORESAID;

THENCE SOUTH ALONG SAID WEST LINE OF LOT 6 IN THE RESUBDIVISION OF SUB-LOTS 4, 5 & 6, AND THE SOUTHERLY EXTENSION THEREOF TO THE CENTERLINE OF SCHILLER STREET;

THENCE EAST ALONG SAID CENTERLINE OF SCHILLER STREET TO THE NORTHERLY EXTENSION OF THE WEST LINE OF LOT 2 IN THE SUBDIVISION OF LOTS 82 & 83 IN E.H. SHELDON'S SUBDIVISION OF LOTS 61 TO 90, INCLUSIVE, IN BRONSON'S ADDITION TO CHICAGO IN THE NORTHEAST QUARTER OF SECTION 4 AFORESAID:

THENCE SOUTH ALONG SAID NORTHERLY EXTENSION AND THE WEST LINE OF LOT 2 IN THE SUBDIVISION OF LOTS 82 & 83 IN SHELDON'S SUBDIVISION TO THE NORTH LINE OF LOT 84 IN E.H. SHELDON'S SUBDIVISION;

THENCE EAST ALONG SAID NORTH LINE OF LOT 84 IN E.H. SHELDON'S SUBDIVISION AND THE EASTERLY EXTENSION THEREOF TO THE CENTERLINE OF THE 20 FOOT WIDE ALLEY EAST OF WELL STREET;

3J? il

SSA #48 LEGAL DESCRIPTION

THENCE SOUTH ALONG SAID CENTERLINE OF THE 20 FOOT WIDE ALLEY EAST OF WELLS STREET TO THE CENTERLINE OF GOETHE STREET;

THENCE WEST ALONG SAID CENTERLINE OF GOETHE STREET TO THE NORTHERLY EXTENSION OF THE CENTERLINE OF THE 13 FOOT WIDE ALLEY EAST OF WELLS STREET;

THENCE SOUTH ALONG SAID NORTHERLY EXTENSION AND THE CENTERLINE OF THE 13 FOOT WIDE ALLEY EAST OF WELLS STREET TO THE NORTH LINE OF LOT 59 IN BRONSON'S ADDITION TO CHICAGO;

THENCE EAST ALONG SAID NORTH LINE OF LOT 59 IN BRONSON'S ADDITION TO CHICAGO AND THE EASTERLY EXTENSION THEREOF TO THE CENTERLINE OF THE 16.9 FOOT WIDE ALLEY EAST OF WELLS STREET;

THENCE SOUTH ALONG SAID CENTERLINE OF THE 16.9 FOOT WIDE ALLEY EAST OF WELLS STREET TO THE EASTERLY EXTENSION OF THE NORTH LINE OF LOT 22 IN REAVE'S SUBDIVISION OF LOTS 44, 47, 48, 57 & 58 IN BRONSON'S ADDITIONS TO CHICAGO;

THENCE EAST ALONG SAID EASTERLY EXTENSION OF THE NORTH LINE OF LOT 22 IN REAVE'S SUBDIVISION TO THE CENTERLINE OF THE 13 FOOT WIDE ALLEY EAST OF WELLS STREET;

THENCE SOUTH ALONG SAID CENTERLINE OF THE 13 FOOT WIDE ALLEY EAST OF WELLS STREET TO THE EASTERLY EXTENSION OF THE NORTH LINE OF LOT 7 IN OWNER'S RESUBDIVISION OF ORIGINAL LOTS 55 & 56, AND PART OF ORIGINAL LOTS 46, 47, 48, 49, 50, 54 & 57 IN BRONSON'S ADDITION TO CHICAGO IN THE NORTHEAST QUARTER OF SECTION 4 AFORESAID;

THENCE WEST ALONG SAID EASTERLY EXTENSION OF THE NORTH LINE OF LOT 7 IN OWNER'S RESUBDIVISION TO THE CENTERLINE OF THE 20 FOOT WIDE ALLEY EAST OF WELLS STREET:

THENCE SOUTH ALONG SAID CENTERLINE OF THE 20 FOOT WIDE ALLEY EAST OF WELLS STREETTO THE SOUTH LINE THEREOF:

THENCE EAST ALONG SAID SOUTH LINE OF THE 20 FOOT WIDE ALLEY EAST OF WELLS STREETTO THE WEST LINE OF LOT 11 IN OWNER'S RESUBDIVISION AFORESAID;

THENCE SOUTH ALONG SAID WEST LINE OF LOT 11 IN OWNER'S RESUBDIVISION TO THE SOUTH LINE THEREOF;

THENCE EAST ALONG SAID SOUTH LINE OF LOT 11 IN OWNER'S RESUBDIVISION TO THE WEST LINE OF THE 10 FOOT WIDE PRIVATE ALLEY WEST OF LASALLE STREET;

THENCE SOUTH ALONG SAID WEST LINE OF THE 10 FOOT WIDE PRIVATE ALLEY WEST OF LASALLE STREET TO THE WESTERLY EXTENSION OF THE SOUTH LINE OF LOT 12 IN OWNER'S RESUBDIVISION;

(1

SSA #48 LEGAL DESCRIPTION

THENCE EAST ALONG SAID WESTERLY EXTENSION AND THE SOUTH LINE OF LOT 12 IN OWNER'S RESUBDIVISION AND THE EASTERLY EXTENSION THEREOF TO THE CENTERLINE OF LASALLE STREET:

THENCE SOUTH ALONG SAID CENTERLINE OF LASALLE STREET TO THE EASTERLY EXTENSION OF THE SOUTH LINE OF LOT 1 IN THE SUBDIVISION OF LOT 1 IN ASSESSOR'S DIVISION OF BLOCK 21 OF BUSHNELL'S ADDITION TO CHICAGO IN THE EAST HALF OF THE SOUTHEAST QUARTER OF SECTION 4 AFORESAID:

THENCE WEST ALONG SAID EASTERLY EXTENSION AND THE SOUTH LINE OF LOT 1 IN THE SUBDIVISION OF LOT 1 IN ASSESSOR'S DIVISION OF BLOCK 21 TO THE EAST LINE OF LOT 1 IN THE SUBDIVISION OF BLOCK 1 IN JOHNSTON, ROBERTS & STORR'S ADDITION TO CHICAGO IN SECTION 4 AFORESAID;

THENCE SOUTH ALONG SAID EAST LINE OF LOT 1 IN THE SUBDIVISION OF BLOCK 1 AND THE SOUTHERLY EXTENSION THEREOF TO THE CENTERLINE OF THE 12 FOOT WIDE ALLEY SOUTH OF DIVISION STREET;

THENCE WEST ALONG SAID CENTERLINE OF THE 12 FOOT WIDE ALLEY SOUTH OF DIVISION STREET TO THE CENTERLINE OF THE 10 FOOT WIDE ALLEY EAST OF WELLS STREET;

THENCE SOUTH ALONG SAID CENTERLINE OF THE 10 FOOT WIDE ALLEY EAST OF WELLS STREET TO THE CENTERLINE OF ELM STREET:

THENCE WEST ALONG SAID CENTERLINE OF ELM STREET TO THE NORTHERLY EXTENSION OF THE EAST LINE OF THE WEST 76 FEET OF LOT 3 IN THE SUBDIVISION OF BLOCK 8 IN JOHNSTON, ROBERTS & STORR'S ADDITION TO CHICAGO;

THENCE SOUTH ALONG SAID NORTHERLY EXTENSION AND THE EAST LINE OF THE WEST 76 FEET OF LOT 3 IN THE SUBDIVISION OF BLOCK 8 IN JOHNSTON, ROBERTS & STORR'S ADDITION TO CHICAGO TO THE SOUTH LINE THEREOF;

THENCE EAST ALONG SAID SOUTH LINE OF LOT 3 IN THE SUBDIVISION OF BLOCK 8 IN JOHNSTON, ROBERTS & STORR'S ADDITION TO CHICAGO AND THE EASTERLY EXTENSION THEREOF TO THE CENTERLINE OF THE 10 FOOT WIDE ALLEY EAST OF WELLS STREET;

THENCE SOUTH ALONG SAID 10 FOOT WIDE ALLEY EAST OF WELLS STREET TO THE NORTH LINE OF VACATED HILL STREET;

THENCE WEST ALONG SAID NORTH LINE OF VACATED HILL STREET TO THE CENTERLINE OF WELLS STREET:

THENCE SOUTH ALONG SAID CENTERLINE OF WELLS STREET TO THE CENTERLINE OF HILL STREET;

SSA #48 LEGAL DESCRIPTION

THENCE WEST ALONG SAID CENTERLINE OF HILL STREET TO THE EASTERLY LINE OF THE CTA RIGHT OF WAY;

THENCE NORTHERLY ALONG SAID EASTERLY LINE OF THE CTA RIGHT OF WAY TO THE CENTERLINE OF DIVISION STREET;

THENCE EAST ALONG SAID CENTERLINE OF DIVISION STREET TO THE SOUTHERLY EXTENSION OF THE EAST LINE OF THE WEST 22 FEET OF LOT 4 IN ASSESSOR'S DIVISION OF LOTS 194 & 195 IN BRONSON'S ADDITION TO CHICAGO IN THE NORTHEAST QUARTER OF SECTION 4 AFORESAID:

THENCE NORTH ALONG SAID SOUTHERLY EXTENSION AND THE EAST LINE OF THE WEST 22 FEET OF LOT 4 IN ASSESSOR'S DIVISION OF LOTS 194 & 195 IN BRONSON'S ADDITION TO CHICAGO TO THE SOUTH LINE OF LOT 193 IN BRONSON'S ADDITION TO CHICAGO;

THENCE WEST ALONG SAID SOUTH LINE OF LOT 193 IN BRONSON'S ADDITION TO CHICAGO AND THE WESTERLY EXTENSION THEREOF TO THE WEST LINE OF LOT 7 IN ASSESSOR'S DIVISION OF LOTS 196, 199 & 200 OF BRONSON'S ADDITION TO CHICAGO:

THENCE NORTH ALONG SAID LOT 7 IN ASSESSOR'S DIVISION OF LOTS 196, 199 & 200 OF BRONSON'S ADDITION TO CHICAGO TO THE SOUTH LINE OF LOT 6 IN ASSESSOR'S DIVISION OF LOTS 196, 199 & 200 OF BRONSON'S ADDITION TO CHICAGO;

THENCE EAST ALONG SAID SOUTH LINE OF LOT 6 IN ASSESSOR'S DIVISION OF LOTS 196,199 & 200 OF BRONSON'S ADDITION TO CHICAGO AND THE EASTERLY EXTENSION THEREOF TO THE EAST LINE OF THE WEST 25 FEET OF LOT 192 IN BRONSON'S ADDITION TO CHICAGO;

THENCE NORTH ALONG SAID EAST LINE OF THE WEST 25 FEET OF LOT 192 IN BRONSON'S ADDITION TO CHICAGO AND THE NORTHERLY EXTENSION THEREOF TO THE CENTERLINE OF SCOTT STREET;

THENCE EAST ALONG SAID CENTERLINE OF SCOTT STREET TO THE SOUTHERLY EXTENSION OF THE CENTERLINE OF THE 14 FOOT WIDE ALLEY WEST OF WELLS STREET:

THENCE NORTH ALONG SAID CENTERLINE OF THE 14 FOOT WIDE ALLEY WEST OF WELLS STREET AND THE NORTHERLY

EXTENSION THEREOF TO THE CENTERLINE OF GOETHE STREET:

THENCE WEST ALONG SAID CENTERLINE OF GOETHE STREET TO THE SOUTHERLY EXTENSION OF THE WESTERLY LINE OF LOT 6 IN ASSESSOR'S DIVISION OF LOTS 185 & 186 IN BRONSON'S ADDITION TO CHICAGO:

THENCE NORTH ALONG SAID SOUTHERLY EXTENSION AND THE WESTERLY LINE OF LOT 6 IN ASSESSOR'S DIVISION OF LOTS 185 & 186 IN BRONSON'S ADDITION TO CHICAGO AND THE NORTHERLY EXTENSION THEREOF TO THE NORTH LINE OF LOT 184 IN BRONSON'S ADDITION TO CHICAGO:

SSA #48 LEGAL DESCRIPTION

THENCE EAST ALONG SAID NORTH LINE OF LOT 184 IN BRONSON'S ADDITION TO CHICAGO TO THE CENTERLINE OF THE VACATED 10 FOOT WIDE ALLEY WEST OF WELLS STREET:

THENCE NORTH ALONG SAID CENTERLINE OF THE VACATED 10 FOOT WIDE ALLEY WEST OF WELLS STREET AND THE NORTHERLY EXTENSION THEREOF TO THE CENTERLINE OF EVERGREEN STREET;

THENCE EAST ALONG SAID CENTERLINE OF EVERGREEN STREET TO THE SOUTHERLY EXTENSION OF THE WEST LINE OF THE EAST 85.85 FEET OF LOTS 62 TO 72, INCLUSIVE, IN THE RESUBDIVISION OF LOTS 142 TO 151, 154 TO 156, 163 TO 165 173 TO 176,178 TO 183 IN BRONSON'S ADDITION TO CHICAGO;

THENCE NORTH ALONG SAID SOUTHERLY EXTENSION AND THE WEST LINE OF THE EAST 85.85 FEET OF LOTS 62 TO 72, INCLUSIVE, IN THE RESUBDIVISION OF LOTS IN BRONSON'S ADDITION TO CHICAGO 116.17 FEET;

THENCE WEST, PERPENDICULAR TO THE LAST DESCRIBED COURSE, 18.91 FEET TO THE WEST LINE OF THE EAST 104.76 FEET OF LOTS 62 TO 72, INCLUSIVE, IN THE RESUBDIVISION OF LOTS IN BRONSON'S ADDITION TO CHICAGO;

THENCE NORTH ALONG SAID WEST LINE OF THE EAST 104.76 FEET OF LOTS 62 TO 72, INCLUSIVE, IN THE RESUBDIVISION OF LOTS IN BRONSON'S ADDITION TO CHICAGO 51.06 FEET;

THENCE EAST, PERPENDICULAR TO THE LAST DESCRIBED COURSE, 23.18 FEET TO THE WEST LINE OF THE EAST 81.58 FEET OF LOTS 62 TO 72, INCLUSIVE, IN THE RESUBDIVISION OF LOTS IN BRONSON'S ADDITION TO CHICAGO;

THENCE NORTH ALONG SAID WEST LINE OF THE EAST 81.58 FEET OF LOTS 62 TO 72, INCLUSIVE, IN THE RESUBDIVISION OF LOTS IN BRONSON'S ADDITION TO CHICAGO AND THE NORTHERLY EXTENSION THEREOF, 109.44 FEET;

THENCE WEST, PERPENDICULAR TO THE LAST DESCRIBED COURSE, 38.29 FEET TO A LINE 119.87 FEET WEST OF AND

PARALLEL WITH THE WEST LINE OF WELL STREET;

THENCE NORTH ALONG SAID LINE 119.87 FEET WEST OF AND PARALLEL WITH THE WEST LINE OF WELL STREET TO THE CENTERLINE OF SCHILLER STREET;

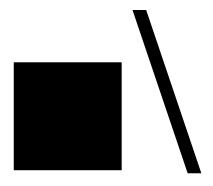
THENCE EAST ALONG SAID CENTERLINE OF SCHILLER STREET TO THE SOUTHERLY EXTENSION OF THE EAST LINE OF THE 14 FOOT WIDE ALLEY WEST OF WELLS STREET, BEING ALSO THE SOUTHERLY EXTENSION OF THE EAST LINE OF LOT 40 IN SCHILLER PLACE RESUBDIVISION OF VARIOUS LOTS IN THE FOLLOWING SUBDIVISIONS OF BRONSON'S ADDITION TO CHICAGO: W.B. OGDEN'S SUBDIVISION, ASSESSOR'S DIVISION AND E. FAYMANVILLE'S SUBDIVISION, ALL IN THE NORTHEAST QUARTER OF SECTION 4 AFORESAID;

7 *f ii

SSA #48 LEGAL DESCRIPTION

THENCE NORTH ALONG SAID SOUTHERLY EXTENSION AND THE EAST LINE OF LOT 40 IN SCHILLER PLACE RESUBDIVISION TO THE SOUTH LINE OF LOT 150 IN W.B. OGDEN'S SUBDIVISION OF THE WEST HALF OF LOTS 120 & 125, ALL OF LOTS 123, 124, 127 TO 134 AND 137 OF BRONSON'S ADDITION TO CHICAGO;

THENCE WEST ALONG SAID SOUTH LINE OF LOT 150 IN W.B. OGDEN'S SUBDIVISION AND THE WESTERLY EXTENSION THEREOF TO THE CENTERLINE OF WIELAND STREET;



THENCE NORTH ALONG SAID CENTERLINE OF WIELAND STREET TO THE WESTERLY EXTENSION OF THE NORTH LINE OF LOT 3 IN M.O. WILLIAM'S SUBDIVISION OF THE SOUTH 2 FEET OF THE NORTH 5 FEET OF THE EAST 44 FEET OF LOT 153, THE SOUTH 20 FEET OF LOTS 153 & 154, ALL OF LOTS 151 & 152, AND THE NORTH 5 FEET OF LOTS 149 & 150 ALL IN THE SUBDIVISION OF THE WEST HALF OF LOTS 120 & 125 AND ALL OF LOTS 123,124, 127 TO 134 & 137 IN BRONSON'S ADDITION TO CHICAGO:

THENCE EAST ALONG SAID WESTERLY EXTENSION AND THE NORTH LINE OF LOT 3 IN M.O. WILLIAM'S SUBDIVISION TO THE EAST LINE OF LOT 2 IN M.O. WILLIAM'S SUBDIVISION;

THENCE NORTH ALONG SAID EAST LINE OF LOT 2 IN M.O. WILLIAM'S SUBDIVISION TO THE NORTH LINE THEREOF;

THENCE EAST ALONG SAID NORTH LINE OF LOT 2 AND THE NORTH LINE OF LOT 1 IN M.O. WILLIAM'S SUBDIVISION TO THE SOUTHWEST CORNER OF LOT 156 IN W.B. OGDEN'S SUBDIVISION OF THE WEST HALF OF LOTS 120 & 125, ALL OF LOTS 123, 124, 127 TO 134 AND 137 OF BRONSON'S ADDITION TO CHICAGO;

THENCE NORTH ALONG THE WEST LINE OF SAID LOT 156 IN W.B. OGDEN'S SUBDIVISION AND THE NORTHERLY EXTENSION THEREOF TO THE NORTHWEST CORNER OF LOT 173 IN W.B. OGDEN'S SUBDIVISION, BEING ALSO THE SOUTHWEST CORNER OF LOT 10 IN COUNTY CLERK'S DIVISION OF LOT 126 AND THE EAST HALF OF LOT 125 (EXCEPT THE NORTH HALF OF THE NORTHWEST HALF THEREOF) IN BRONSON'S ADDITION TO CHICAGO:

THENCE NORTH ALONG THE WEST LINE OF LOT 10 IN COUNTY CLERK'S DIVISION TO THE SOUTH LINE OF LOT 9 IN COUNTY CLERK'S DIVISION;

THENCE EAST ALONG SAID SOUTH LINE OF LOT 9 IN COUNTY CLERK'S DIVISION TO THE EAST LINE OF THE WEST 10 FEET THEREOF:

THENCE NORTH ALONG SAID EAST LINE OF THE WEST 10 FEET OF LOT 9 IN COUNTY CLERK'S DIVISION TO THE NORTH LINE THEREOF;

%£ il

SSA #48 LEGAL DESCRIPTION

THENCE WEST ALONG SAID NORTH LINE OF LOT 9 IN COUNTY CLERK'S DIVISION TO THE WEST LINE OF LOTS 2, 5 & 6 IN COUNTY CLERK'S DIVISION:

THENCE NORTH ALONG SAID WEST LINE OF LOTS 2, 5 & 6 IN COUNTY CLERK'S DIVISION AND THE NORTHERLY EXTENSION THEREOF TO THE SOUTH LINE OF LOT 2 IN THE RESUBDIVISION OF THE NORTH HALF OF THE NORTHWEST QUARTER OF LOT 125 IN BRONSON'S ADDITION TO CHICAGO;

THENCE WEST ALONG SAID SOUTH LINE OF LOT 2 IN THE RESUBDIVISION OF THE NORTH HALF OF THE NORTHWEST QUARTER OF LOT 125 IN BRONSON'S ADDITION TO CHICAGO TO THE EAST LINE OF THE WEST 80 FEET THEREOF;

THENCE NORTH ALONG SAID EAST LINE OF THE WEST 80 FEET OF LOT 2 IN THE RESUBDIVISION OF THE NORTH HALF

OF THE NORTHWEST QUARTER OF LOT 125 TO THE NORTH LINE THEREOF;

THENCE EAST ALONG SAID NORTH LINE OF LOT 2 IN THE RESUBDIVISION OF THE NORTH HALF OF THE NORTHWEST QUARTER OF LOT 125 IN BRONSON'S ADDITION TO CHICAGO TO THE WEST LINE OF THE EAST HALF OF THAT PART LYING BETWEEN WELLS STREET AND WIELAND STREET OF LOT 122 IN BRONSON'S ADDITION TO CHICAGO AFORESAID;

THENCE NORTH ALONG SAID WEST LINE OF THE EAST HALF OF THAT PART LYING BETWEEN WELLS STREET AND WIELAND STREET OF LOT 122 IN BRONSON'S ADDITION TO CHICAGO TO THE NORTH LINE THEREOF:

THENCE WEST ALONG SAID NORTH LINE OF LOT 122 IN BRONSON'S ADDITION TO CHICAGO TO THE WEST LINE OF THE EAST 102.37 FEET OF LOT 121 IN BRONSON'S ADDITION TO CHICAGO;

THENCE NORTH ALONG SAID WEST LINE OF THE EAST 102.37 FEET OF LOT 121 IN BRONSON'S ADDITION TO CHICAGO TO THE NORTH LINE THEREOF;

THENCE WEST ALONG SAID NORTH LINE OF LOT 121 IN BRONSON'S ADDITION TO CHICAGO AND THE WESTERLY EXTENSION THEREOF TO THE CENTERLINE OF WIELAND STREET;

THENCE SOUTH ALONG SAID CENTERLINE OF WIELAND STREET TO THE EASTERLY EXTENSION OF THE NORTH LINE OF THE SOUTH 25 FEET OF LOT 5 IN THE SUBDIVISION OF THE WEST HALF OF LOTS 118 & 121 IN BRONSON'S ADDITION TO CHICAGO:

THENCE WEST ALONG SAID EASTERLY EXTENSION AND THE NORTH LINE OF THE SOUTH 25 FEET OF LOT 5 IN THE SUBDIVISION OF THE WEST HALF OF LOTS 118 & 121 TO THE WEST LINE OF THE EAST 66.15 FEET THEREOF:

THENCE SOUTH ALONG SAID WEST LINE OF THE EAST 66.15 FEET OF LOT 5 IN THE SUBDIVISION OF THE WEST HALF OF LOTS 118 & 121 IN BRONSON'S ADDITION TO CHICAGO TO THE SOUTH LINE THEREOF;



SSA #48 LEGAL DESCRIPTION

THENCE WEST ALONG SAID SOUTH LINE OF LOT 5 IN THE SUBDIVISION OF THE WEST HALF OF LOTS 118 & 121 IN BRONSON'S ADDITION TO CHICAGO AND THE WESTERLY EXTENSION THEREOF TO THE CENTERLINE OF THE 10 FOOT WIDE ALLEY EAST OF NORTH PARK AVENUE;

THENCE NORTH ALONG SAID CENTERLINE OF THE 10 FOOT WIDE ALLEY EAST OF NORTH PARK AVENUE TO THE EASTERLY EXTENSION OF THE SOUTH LINE OF LOT 2 IN THE SUBDIVISION OF THE WEST HALF OF LOTS 118 & 121 IN BRONSON'S ADDITION TO CHICAGO AFORESAID;

THENCE WEST ALONG SAID EASTERLY EXTENSION AND THE SOUTH LINE OF LOT 2 IN THE SUBDIVISION OF THE WEST HALF OF LOTS 118 & 121 IN BRONSON'S ADDITION TO CHICAGO AND THE WESTERLY EXTENSION THEREOF TO THE CENTERLINE OF NORTH PARK AVENUE:

THENCE SOUTH ALONG SAID CENTERLINE OF NORTH PARK AVENUE TO THE EASTERLY EXTENSION OF THE NORTH LINE OF LOT 3 IN F.A. JENSH'S SUBDIVISION OF THE EAST HALF OF LOTS 119 & 120 IN' BRONSON'S ADDITION TO CHICAGO:

THENCE WEST ALONG SAID EASTERLY EXTENSION AND THE NORTH LINE OF LOT 3 IN F.A. JENSH'S SUBDIVISION TO THE EAST LINE OF LOT 5 IN F.A. JENSH'S SUBDIVISION;

THENCE SOUTH ALONG SAID EAST LINE OF LOT 5 IN JENSH'S SUBDIVISION TO THE SOUTH LINE THEREOF;

THENCE WEST ALONG SAID SOUTH LINE OF LOTS 5 TO 8, INCLUSIVE, IN JENSH'S SUBDIVISION AND THE WESTERLY EXTENSION THEREOF TO THE WEST LINE OF ORLEANS STREET:

THENCE NORTH ALONG SAID WEST LINE OF ORLEANS STREET TO THE CENTERLINE OF NORTH AVENUE;

THENCE EAST ALONG SAID CENTERLINE OF NORTH AVENUE TO THE CENTERLINE OF NORTH PARK AVENUE;

THENCE NORTH ALONG SAID CENTERLINE OF NORTH PARK AVENUE TO THE WESTERLY EXTENSION OF THE SOUTH LINE OF LOT 22 IN NORTH ADDITION TO CHICAGO, A SUBDIVISION OF THE SOUTHWEST QUARTER OF THE SOUTHEAST QUARTER OF SECTION 33 AFORESAID;

THENCE EAST ALONG SAID WESTERLY EXTENSION AND THE SOUTH LINE OF LOT 22 IN NORTH ADDITION TO CHICAGO AND THE EASTERLY EXTENSION THEREOF TO THE CENTERLINE OF WELLS STREET;

THENCE SOUTH ALONG SAID CENTERLINE OF WELLS STREET TO ITS INTERSECTION WITH THE WESTERLY EXTENSION OF THE NORTH LINE OF LOT 4 IN THE CIRCUIT COURT PARTITION OF PART OF LOT 1 OF NORTH ADDITION TO CHICAGO, IN THE SOUTHWEST QUARTER OF THE SOUTHEAST QUARTER OF SECTION 33 AFORESAID, AND THE POINT OF BEGINNING.

10 <rf!(

SSA #48 LEGAL DESCRIPTION

ALL IN THE CITY OF CHICAGO, COOK COUNTY, ILLINOIS.

H*fi/



MAPLE ST

Old Town SSA #48

EXHIBIT 3 Permanent Index Numbers See attached pages



File #: O2018-9205, Version: 1	
17042140620000	
17042140630000	
17042140640000	
17044110300000	
17042210400000	
17044040110000	
17044040100000	
17044040090000	
14334220520000	
14334220540000	
14334220550000	
14334220560000	
14334220640000	
14334230350000	
14334230360000	
14334230430000	
14334230440000	
17042210390000	
17042150180000	
17042150540000	
17042150530000	
17042010020000	
17042050670000	
17042150070000	
17042030250000	
17042150190000	
17042040300000	
17042031540000	
17042040390000	
1704204040000	
17042040380000	
17042040290000	
17042040410000	
17042040420000	
17042210120000	
17044030280000	
17042040150000	
17042150010000	
17042150060000	
17042040160000	
17042190580000	
17042050320000	
17042050600000	
17042150110000	
17042200340000	
17042050590000	
4 5 0 4 0 4 5 0 4 0 0 0 0 0	

17042150120000

17042190620000, 17042030520.000 17042040571084 17042031511050 17042031511037 17042031511045 17042031511042 17042200581091 17042200581093 17042200581092 17042150591004 17042040461001 17042150591002 17042150591006 17042150591001 17042150591005 17042150591003 17042050701002 17042210451001 17042210451002 17042210451003 17042210451004 17042210451005 17042031511039 17042031511030 17042031511031

File #: O2018-9205, Version: 1

```
17042050681026 17042031511040 17042031511047 17042031511048 17042031511009 17042031511008
17042050681011 17042050681029 17042050681021 17042200481003 17042050681024 17042031511020
17042031511021 17042031511044 17042031511051 17042031511026 17042050681019 17042050681016
17042200581096 17042031511005 17042031511036 17042031511024
17042031511034 17042031511035 17042050681004 17042050681006 17042031511043 17042031511016
17042031511025 17042031511027 17042030991001 17042031511012 17042050681009 17042050681001
17042050681014 17042050681028 17042050681022 17042031511038 17042040571031 17042050661005
17042050681012 17042050681018 17042031511017 17042031511046 17042031511049 17042031511032
17042050681027 17042031511041 17042031511109 17042050681007 17042050681030 17042050681017
17042050681023 17042050681008 17042050661004 17042050681005 17042031511029 17042031511033
17042050681013 17042200481001 17042031511019 17042031511022 17042050681025 17042031511007
17042031511010 17042050681002 17042050681020 17042031511028-
17042050681003
17042050681015
17042050661019
17042040461004
17042040571012
17042050681010
17042031511006
17042031511011
17042031511108
17042031511107
17042031511110
17042031511002
17042040571010
17042031511003
17042031511014
17042200581083
17042200581071
17042200581065
17042150721001
17042050661017
17042200581053
17042031511013
17042040571011
17042040571009
17042200481002
17042050661015
17042200581035
17042031511015
17042050661003
17042200581029
17042040571007
17042200581085
17042200581017
17042200581079
```

Page 1 of 6

SSA #48 PIN LIST

17042200581076 17042200581013 17042150721049 17042040571004 17042200581070 17042200581007 17042210521030 17042200581064 17042200581001 17042150721053 17042150721077 17042150721079 17042150721073 17042210521040 17042200581058 17042210521060 17042040571023 17042210521070 17042200581046 17042150721058 17042210521080 17042150721045 17042150721035 17042210521090 17042200581034 17042150721033 17042030991002 17042030991003 17042210521110 17042150721050 17042150721080 17042030991004 17042150721037 17042200581022 17042150721027 17042200581016 17042150721059 17042200581010 17042150721042 17042150721048 17042040461003 17042150721029 17042150721031 17042150721019 17042150721068 17042150721062 17042200581088 17042150721061 17042150721063 17042200581066 17042150721040 17042210521020 17042150721021 17042150721023 17042210521140 17042150721011 17042150721054 17042210521150 17042150721055 17042150721043 17042210521160 17042150721009 17042200581048 17042150721026 17042150721032 17042210521170 17042150721041 17042200581052 17042150721052 17042210521190 17042040571001 17042040571027 17042150721003 17042150721064 17042210521200 17042150721047 17042150721018 17042150721024 17042150721078 17042210521210 17042210521220 17042150721005 17042210521120 17042150721056 17042200581012 17042210521230 17042040571002 17042200581028 17042150721039 17042200581006 17042200581081 17042150721076 17042150721016 17042200581075 17042150721070 17042210521010 17042200581069 17042150721025 17042200581063 17042150721030 17042200581004 17042200581090 17042200581084 17042200581078 17042150721002 17042200581057 17042200581072 17042031511001 17042040571016 17042040571022 17042210521050 17042150721017 17042150721022 17042150721034 17042210521130 17042200581039 17042150721060 17042200581060 17042200581054 17042040571015 17042210521100 17042200581086 17042200581027

File #: O2018-9205, Version: 1

17042200581042		
17042210521180		
17042210521100		
17042200581021		
17042200581074		
17042150721013		
17042200581068		
17042040571014		
17042040571021		
17042200581009		
17042200581030		
17042200581024		
17042150721044		
17042200581056		
17042200581018		
17042040571017		
17042150721007		
17042150721038		
17042200581050		
17042200581087		
17042150721004		
17042050661016		
17042050661006		
17042150721010		
17042050661020		
17042200581032		
17042050661011		
17042150721008		
17042200581020		
17042200581051		
17042150721028		
17042200581045		
17042200581040		
17042200581033		
17042150721020		
17042050661008		
17042150721014		
17042200581080		
17042200581015		
17042200581062		
17042150721012		
17042150721006		
17042200581003		
17042150721036		
17042050661018		
17042200581044		
1.00.400.00.00.00.00.00.00.00.00.00.00.00		

17042200581038

Page 2 of 6

SSA #48 PIN LIST

17042210521102	17042210521011	17044040261010	17042210521021	17042040571019	17042210521129
17042210521031	17042210521051	17042210521172	17042210521179	17042210521192	17042210521029
17042210521199	17044040261031	17042210521202	17042210521039	17042210521034	17044040261028
17042210521212	17042210521044	17042210521121	17042210521131	17042210521219	17042210521002
17042210521069	17042210521012	17042210521151	17042210521022	17042210521089	17042210521084
17042210521161	17042210521099	17042210521104	17042210521181	17044040261007	17042210521144
17042210521062	17042210521201	17042210521154	17042210521211	17042210521221	17042210521016

17042210521018 17042210521092 17042210521026 17042210521194							
17042210521112	17044040261033	17042210521122	17044040261018	17042210521132	17042210521036		
17042210521038	17044040261009	17044040261025	17042210521142	17042210521204	17042210521046		
17042210521139	17044040261011	17044040261012	17042210521152	17042210521149	17042210521041		
17042210521162	17042210521068	17042210521159	17044040261022	17042210521004	17042210521076		
17042210521078	17042210521169	17044040261016	17044040261019	17042210521061	17042210521182		
17042210521014	17042210521086	17042210521088	17042210521071	17042210521024	17042210521096		
17042210521098	17042210521189	17042210521081	17042210521106	17042210521091	17042210521037		
17042210521101	17042210521128 170	42210521047 17044	040261023				
17042210521111	17042210521136	17042210521138	17042210521209	17042210521146	17042210521148		
17042210521222	17042210521054	17042210521067	17042210521156	17042210521158	17042210521141		
17044040261026	17042210521229	17042210521077	17042210521166	17042210521074	17042210521087		
17042210521097	17042210521188	17044040261029	17042210521094	17042210521107	17042210521196		
17042210521117	17042210521015	17042210521114	17042210521191	17042210521127	17042210521025		
17042210521124	17042210521137	17042210521206	17042210521134	17042210521147	17042210521228		
17042210521035	17042210521167	17042040571018	17042210521164	17042210521006	17042210521008		
17042210521177	17042210521174 170	42210521055 17042	210521184				
17042210521028	17042210521085	17042210521003	17042210521095	17044040261008	17042210521207		
17042210521013	17042210521048	17042210521007	17042210521217	17042210521023	17042210521115		
17042210521214	17042210521056	17042210521058	17042210521125	17042210521224	17042210521066		
17044040261015	17044040261032	17042210521135	17042210521017	17042210521064	17042210521145		
17042210521027	17044040261030	17042210521033	17042210521155	17042210521108	17042210521175		
17042210521116	17042210521118	17042210521063	17042210521185	17042210521126	17042210521073		
17042210521195	17042050661012	17042210521057	17042210521103	17042210521168	17042210521113		
17042210521176 17042210521178 17042210521123 17042210521215							
17042210521186	17042210521198	17042210521143	17042210521005	17042210521153	17042210521173		
17042210521208	17042210521183	17042210521216	17042210521218	17042210521157	17042210521193		
17042210521226	17042210521045	17042210521065	17042210521197	17042210521213	17042210521075		
17042210521223	17042210521105	17044040261027	17042210521227	17042210521043	17042210521165		
17042210521053	17042210521083	17042210521093	17042210521205	17042210521133	17042210521225		
17042210521187	17042210521163	17042210521203	17042210521395	17042210521396	17042210521397		
17042210521398	17042210521400	17042210521401	17042210521402	17042210521403	17042031511112		
17042031511061	17042031511060 170	42040571059 17042	040571066				

Page 3 of 6

SSA #48 PIN LIST

17042040571035
17042040571071
17042040571034
17042040571038
17042040571039
17042040571040
17042040571041

17042040571063. 17042040571055 17042040571083 17042040571078 17042050681038 17042050681032 17042050681033 17042050681036 17042050681037 17042050681040 17042050681041 17042050681043 17042050681044 17042050681045 17042050681046 17042050681047 17042050681048 17042050681049 17042050681050 17042050681051 17042050681053 17042050681054 17042050681057 17042050681058 17042050681060 17042050681061 17042050681052 17042050681059 17042031511111 17042210521316 17042210521317 17042210521318 17042210521319 17042210521320 17042210521321 17042210521322 17042210521323 17042210521324 17042210521325 17042210521326 17042210521327 17042210521328 17042210521329 17042210521331 17042210521332 17042210521333 17042210521334

File #: O2018-9205, Version: 1

```
17042210521335 17042210521336 17042210521337 17042210521338 17042210521339 17042210521340
17042210521341 17042210521342 17042210521343 17042210521344 17042210521345 17042210521346
17042210521347 17042210521348 17042210521349 17042210521350 17042210521351 17042210521352
17042210521353 17042210521354 17042210521355 17042210521356 17042210521357 17042210521358
17042210521359 17042210521360 17042210521361 17042210521362 17042210521363 17042210521364
17042210521365 17042210521366 17042210521367 17042210521368 17042210521369 17042210521370
17042210521371 17042210521372 17042210521373 17042210521374 17042210521375 17042210521376
17042210521377 17042210521378 17042210521379 17042210521380
17042210521381 17042210521382 17042210521383 17042210521384 17042210521385 17042210521386
17042210521387 17042210521388 17042210521389 17042210521390 17042210521391 17042210521392
17042210521393 17042210521394 17042210521399 17042210521404 17042210521405 17042210521406
17042210521407 17042210521408 17042210521409 17042210521410 17042210521411 17042210521412
                                     17042210521415
                                                        '17042210521416
17042210521413
                  17042210521414
                                                                           17042210521417
17042210521418 17042210521419 17042210521420 17042210521421 17042210521422 17042210521423
17042210521424 17042210521425 17042210521426 17042210521427 17042210521428 17042210521429
17042210521430 17042210521431 17042210521432 17042210521433 17042210521434
17042210521435 17042210521436 17042210521437 17042210521438 17042210521439 17042210521440
17042210521441 17042210521442 17042210521443 17042210521444 17042210521445 17042210521446
17042210521447 17042210521448 17042210521449 17042210521450 17042210521451 17042210521452
17042210521453 17042210521454 17042210521455 17042210521456 17042210521457 17042210521458
17042210521459 17042210521460 17042210521461 17042210521462 17042210521463 17042210521464
17042210521465 17042210521466 17042210521467 17042210521330 17042210521249 17042210521250
17042210521251 17042210521252 17042210521285 17042210521286 17042210521288 17042210521289
17042210521293 17042210521294 17042210521296 17042210521297
```

Page 4 of 6

SSA #48 PIN LIST

17042210521299
17042210521308
17042210521310
17042210521311
17042210521312
17042210521313
17042210521314
17042210521315
17042031511087
17042031511052
17042031511054
17042031511055
17042031511056
17042031511057
17042031511058

17042210521298

17042031511059					
17042031511063					
17042031511064					
17042031511065					
17042031511066					
17042031511060					
17042031511067					
17042031511069					
17042031511009					
17042031511070					
17042031511071					
17042031511072					
17042031511073					
17042031511074					
17042031511075					
17042031511078					
17042031511079					
17042031511080					
17042031511081					
17042031511082					
17042031511083					
17042031511084					
17042031511085					
17042031511086					
17042031511088					
17042031511089					
17042031511090					
17042031511091					
17042031511092					
17042031511093	15040001511005	17040001511006	15040001511005	15040001511000	15040001511000
			17042031511097		
			17042031511103		
			17042210521232		
			17042210521239		
			17042210521245		
			17042210521255		
			17042210521261	1/042210521262	1/042210521263
	17042210521265			17040010501050	17040010501050
			17042210521271		
			17042210521277		
			17042210521283		
			17042210521295		
			17042210521305		
			17042200581162		
			17042200581180	1/042200581108	1/042200581146
	17042200581109	1/04/200581117	1/042200581097		
17042200581098					

File #: O2018-9205, Version: 1 17042200581165 17042200581166 17042200581167 17042200581168 17042200581170 17042200581171 17042200581172 17042200581173 17042200581175 17042200581176 17042200581177 17042200581178

17042200581181 17042200581182 17042200581183 17042200581184 17042200581185 17042200581187 17042200581188 17042200581189 17042200581190 17042200581191 17042200581193 17042200581194 17042200581195 17042200581196 17042200581121 17042200581110 17042200581114 17042200581169 17042200581179 17042200581139 17042200581141 17042200581144 17042200581101 17042200581112 17042200581186 17042200581125 17042200581137 17042200581174 17042050681034 17042050681035 17042050681042 17042050681055 17042050681056 17042050681039

Page 5 of 6

SSA #48 PIN LIST

```
14334230180000
17042031520000
17042030900000
17042030960000
17042150090000
17042030200000
17042150150000
17042150140000
17042040020000
17042040050000
17042040060000
17042030030000
17042030040000 17042040040000 17042210530000 17042210540000 17042210460000 17042150200000
14334240160000 14334220620000 14334220580000 14334240170000 17042040080000 17042040030000
17042150210000 17042010100000 17042030210000 17042010090000 17042010080000 17042030300000
14334220610000 17042060060000 17042050510000 17042190560000 17042030490000 17042030500000
17042030780000 17042040140000 17042030480000 17042030360000 17042030980000 17042040120000
17042030350000 17042030320000 17042030330000 17042030870000 17042150130000 14334220300000
14334220290000 14334220360000 14334220340000 17044040050000 17044040060000 17044040070000
17044040080000 17044040250000 14334220630000 17042210680000
17044040240000 14334220270000 14334220280000 14334220350000 17042210710000 14334220400000
14334220410000 14334220570000 17042210690000 14334220590000 17042210670000 17042210640000
17042210720000 17042210700000 17042210650000 17042210660000 17042210521468 17042050701001
17042050661013 17044040261006 17042050661001 17044040261005 17044040261002 17042050661002
17042050681031 17044040261001 17044040261003 17044040261004
```

Page 6 of 6

EXHIBIT 4 Public Hearing Notice See attached pages.

OLD TOWN RESIDENTS AND MERCHANTS ASSOCIATION SSA

ADORDERNUMBER: 0001072036-01 PO NUMBER: SSA#48p1of3 AMOUNT: 0.00

NO OF AFFIDAVITS: 1

State of Illinois - County of Cook

Chicago Sun-Times, does hereby certify it has published the attached advertisments in

the following secular newspapers. All newspapers meet Illinois Compiled Statue

requirements for publication of Notices per Chapter 715 ILCS 5/0.01 et seq./LS. 1874,

P728 Sec 1, EFF. July 1. 1874. Amended by Laws 1959, P1494, EFF. July717, 1959.

Formerly 111. Rev. Stat. 1991, CH100, Pl. /

Note: Notice appeared in the following checked positions. *

PUBLICATION DATE(S): 10/11/2018

Chicago Sun-Times

File #: O2018-9205, Version: 1	
	Official Seal Dawna Altes Notary Public State of IBtnois My Commtotlon Expire* 02/05/2022
	Expire* 02/05/2022
	IN WITNESS WHEREOF, Ihe undersigned, being duly authorized, has caused this
	Certificate to be signed
OLD TOWN RESIDENTS AND MERCHANTS ASSOCIATION 1543 N. WELLS ST LOWER LEVEL SSA #48 OLD TOWN CHICAGO. IL of Mary Lou Davis Account Manager - Public Legal Notices	60610
This 11 th Day of October 2018 A.D	
CLASSIFIEDS 312.321.2345	
ss	
o- ~o	

```
CO
co O
  msQ:
  c S
  o i
  cojcjg
  25I
```

Legat Deadloss and Fermant is book thathers ALL OF THAT PARI OF THIT ROFITHEAST QUAHERAND SOUTHEAST QUAHTRUI OT SCTION 4.TOWNSHIP 30 HonTH, PUNIC 14 LAST OF THE THIRD POHCPAL HPPICKS. TOGETHER WITH HAV PAHT OF THE INVIDIAL PROPERTY OF THE THIRD POHCPAL HPPICKS. TOGETHER WITH HAV PAHT OF THE INVIDIAL PROPERTY OF THE THIRD POHCPAL HPPICKS. TOGETHER WITH HAV PAHT OF THE INVIDIAL PROPERTY OF THE THIRD POHCPAL HPPICKS. TOGETHER WITH HAV PAHT OF THE INVIDIAL PROPERTY OF THE THIRD POHCPAL HPPICKS. TOGETHER WITH HAV PAHT OF THE INVIDIAL PROPERTY OF THE THIRD POHCPAL HPPICKS. TOGETHER WITH HAV PAHT OF THE INVIDIAL PROPERTY OF THE THIRD POHCPAL HPPICKS. TOGETHER WITH HAV PAHT OF THE INVIDIAL PROPERTY OF THE THIRD POHCPAL HPPICKS. TOGETHER WITH HAV PAHT OF THE INVIDIAL PROPERTY OF THE INVID

MERAMISMOFDAKODESCRIOASPOULWS
REGINADA OT THE HTIGHTED OF MS. CLITTEPH CT U-TIL WEIIS SITIS WITH THE WESTERLY NTEKION OF THE NORTH IN OF LOT "II TIC CBUI COURT PARTINGU OF PART OF LOT 1 OF NORTH ADDITION TO CHICACO A SUBCMSIO" 0T- THE SOUTHWEST OLARIFR OF SOUTHWEST OLARIFR OF SOUTHWEST OLARIFR OLARIFR OF THE SOUTHWEST OLARIFR OL

HENCE SOUTHEASTER AND SOUTH ALONG AND OTH MICH COLOURS OF THESE TO THE MOSTIFICATION TO THE SOUTH LAD OF TO BE ALONG TO THE MOSTIFICATION TO SARRIBLE STRENGS ON HEIGHT AND SOUTH ALONG AND THE MOSTIFICATION AND THE SOUTH LAD OF THE MOSTIFICATION AND ALONG AND THE MOSTIFICATION OF SARRIBLE STRENGS ON HEIGHT AND SOUTH LAD OF THE MOSTIFICATION AND ALONG AND THE MOSTIFICATION OF SARRIBLE STRENGS ON HEIGHT AND SOUTH LAD OF THE MOSTIFICATION AND ALONG AND THE MOSTIFICATION AND SARRIBLE STRENGS ON HEIGHT AND SARRIBLE STRENGS ON H

HINES LIKE: SAID CHIT/INING OF THE 17 FOOT WIDE ALLEY SOUTH OF NOH 'H AVENUE III HIS CHITW/III (IF HIN 17 1801 'ASIGE ALIVE PAST VIWE'IS STREET BEIT) ALSO THE NORMHEN'S HOUSE HINE OF THE WEST TO JUFF 10 1111 PC IN BRIGHT

CHACAGO;
THENCE SOUTH LAONS SAD HORTITICALY EXTENSION AND HE EASI LH OF THE WEST 111MA FFET OI LOT 110H HORDISONTS ADDISONTO CHACAD TO THE SOUTH ALT MERGE SOUTH ALT MAD SOUTH LAON SAD FORTITION OF THE FORT WISE ALT WEST 110H FET OF LOT 110H HORDISONTS ADDISONTO CHACAD TO THE LAST LICE OF THE LEGG SOUTH ALT WEST 110H FET OF WEST

of lots n h a m sheldoks suecntsun to he north im of loi m h eji sheldun-s

THFULU UIST AV.0HG SAD HORTH VIT OT LOT UMLILSHUYONSSUKTHEXIT ANDTHE EASTEH. Y EXTEHSUN THEREOF TO THE CENTEHUM OF THE 20 FOOT WIDE ALLEY EASI OF WELL STREET. THLINCE SOUTH ALONG SAD CENTERUM OF THE 20 FOOT WIDE ALLEY EASI OF WELL STREET THENCE WEST ALONG SAD CENTERUM OF GOETHE ST REFT TO THE NORTNERLY EXTENSION OF THE CENTERUME OF THE 11 FOOT WIDE ALLEY EAST OF WELLS STREET THENCE SOUTH ALONG SAD NORTHERLY EXTENSION OF THE CENTERUME OF THE 11 FOOT WIDE ALLEY EAST OF WELLS STREET TO THE OBTINITY OF THE OUT HOLD SAD NORTH LIM OF IDT SS R BUNSOTS ADDITION TO CHKAGO AND THE EASTERLY OTENSION THEREOF TO THE CENTERUME OF THE 1U FOOT HIDE ALLEY EASI OF WELLS STREET TO THE DATE OF THE STREET TO THE CENTERUM OF THE CENTERUM OF THE THE TOOT HIDE ALLEY EASI OF WELLS STREET TO THE DATE OF THE STREET TO THE CENTERUM OF THE STREET TO THE STREET TO THE STREET TO THE CENTERUM OF THE STREET TO THE STREE

THENCE SOUTH ALONG SAD ONTERING OF THE ICS FOOT WELLS STREET TO THE EASTERLY EXTEKSION OF HE NORTH LK OF LOT 72 H REAVES SUGGYCEVI OF LOS 44.4.7 41.67 A SI R BRUSON*ACOINONS. TO CHICAGO; THENCE EAST ALONG SAD EASTERLY EXTENSION OF THE NORTH LIM OF LOT 72 H REAVES SUBBINSCH TO HE CENTERLM OF THE 13 FOOT WIDE ALLEY EASI OF WELLS STREET, HENCE SOUTH ALONG SAD CENTERLM OF THE 17 FOOT WIDE ALLEY EASI OF WELLS STREET, HENCE SOUTH ALONG SAD CENTERLM OF THE 18 FOOT WIDE ALLEY EASI OF WELLS STREET, HENCE SOUTH ALONG SAD CONTERNED OF THE NORTH HENCE SOUTH ALONG SAD CONTERLE OF WELLS STREET OF WELLS STREET TO THE SOUTH HENCE WEST ATOMS SAD EASTERY FXTTNIF3ON OF IN NORTH LH OF LOT 7 (1 OWNER; RLSUDOMSIN TO TICE CENTERLM OF THE 20 FOOT WIDE ALLEY EAST OF WELLS STREET TO THE SOUTH ALONG SAD CONTERLK OF DC 70 FOOT WUC ALLEY LAST OF WELLS STREET TO THE SOUTH ALONG SAD CONTERLK OF DC 70 FOOT WUC ALLEY LAST OF WELLS STREET TO THE SOUTH ALONG SAD CONTERLK OF DC 70 FOOT WUC ALLEY LAST OF WELLS STREET TO THE SOUTH ALONG SAD CONTERLK OF DC 70 FOOT WUC ALLEY LAST OF WELLS STREET TO THE SOUTH ALONG SAD CONTERLK OF DC 70 FOOT WUC ALLEY LAST OF WELLS STREET TO THE SOUTH ALONG SAD CONTERLK OF DC 70 FOOT WUC ALLEY LAST OF WELLS STREET TO THE SOUTH ALONG SAD CONTERLK OF DC 70 FOOT WUC ALLEY LAST OF WELLS STREET TO THE SOUTH ALONG SAD CONTERLY OF THE 20 FOOT WUC ALLEY LAST OF WELLS STREET TO THE SOUTH ALONG SAD CONTERLY OF THE 20 FOOT WUC ALLEY LAST OF WELLS STREET TO THE SOUTH ALONG SAD CONTERLY OF THE 20 FOOT WUC ALLEY LAST OF WELLS STREET TO THE SOUTH ALONG SAD CONTERLY OF THE 20 FOOT WICE STREET TO THE SOUTH ALONG SAD CONTERLY OF THE 20 FOOT WICE STREET TO THE 20 FO

EAST ALONG SAD SOUTH LIM OF THE 20 FOOT WIDE AUTY EAS! OF WELLS STREET TO THI WEST LIK OF 1011 M OWTJEF/S RTJLBITUSION AFORESAID. 1HFJKI SOUTH ALONG SAD WEST LIM OF 101 11 H OWNER'S RESUBOMSDN TO THE SOUTH LIRE

ATTRICE EAST ALONG SAD SOUTH IM OF LOT U R OWNER'S RE SUBOFVISION 10 THE WISI LIM OF THE 10 FOOT WOE PRIVATE ALLEY WESL OF LASALLE STREET, THENCE SOUTH ALONG SAD WEST LH OF TW IDDOOL WIDE PFVMTE AILEY WEST OF IASALLE STREET TO THE WESTERLY EXTENSION OF TW SOUTH IM OF LOT 1/R OWNER'S WESUB-MISIONANDTW EASHRY EXTENSION IT THE CHITETIAM OF LASALLE STREET TO THE CHITETIAM OF LASALLE STREET TO THE CHITETIAM OF LASALLE STREET TO THE EASTRIV EXENTION UT TW SOUTH IM OF LOT 1/R THE SUBOVICION OF LOT 1/R ASSESSOR'S DMISON OF BLOCK 71 0° BUSH NEIL'S ADDITION TO CHICAGO H TW EAST HALF OF I IE SOUTHEAST OUARTER 01 SECTION 4/4 00 RE SAD.

IHFICI WEST ALONG SAID EASTERLY FXIENSDNAWIW SOUTH LIM OF LOT IFN IHE SUEDMISION OF LOT 1 M ASSESSOR'S DIMSON OF BLOCK 21 10 THE EAST IM OF 1011 R TW SUBDIVISC* OF BLOCK 1 IN JOHNSTON. ROBERTS 1 SIOBTS ADDITIONTO ORCAGO H SECTION 4 AF ORE SAD. INVICE SOUTH 4 10NG SAD EAST LIM OF 101 1 R TW SUBDIVISOR OF BLOCK 1 AND IHE SOUTHERLY EXIEKSUN THEREOF TO TIC CENTERLIM OF INV 17 FOOT WILE ALLEY SOUTH 01 OMUON STREET

THENCE WEST ALONG SAD CENTERLINE OF ELM STREET 10 HE NORTHPRY EITENSESN OF THE EASI IM OF THE WESI II FEET OF LOI 2 IN THE SUMIPACN OF BLOCK I IN JOHNJON HUSEMS 1 STORR'SACOIIION 10 CHICAGO.
THENCE SOUTH ALONG SAID NORTHPRY DTNSONANO IHE EAST INE CUY HE WESI 7S FEFT OF 101 3 IN THE SUCOMANN OF BLOCK 1 H. JOHNSTON ROBERTS I SIGRIN 5 ADDRIVED IC CYCACU 10 THI SOUTH LM THI RTOT.
THENCE EASI ACRONS SAID SOLVIAL MILE OF IC 3 IN THE SUBGO-TION OF BLOCK 30 IN JOHNSTON OR ELCOK SOLVIAL SOL

THE LOCATION OF THE CONTROL OF THE CONTROL OF THE CONTROL OF THE WEST TO THE CONTROL OF THE WEST TO THE STEEL OF THE WEST TO T

IS 19** 1917 TOD OF GROWNESSTS.

MIN GOWARD 10 KWINE RID BY A BASSESSOR'S ORGON OF LOSE ISBN. 1931 TOD

MIN GOWARD 10 KWINE RID BY A BASSESSOR'S ORGON OF LOSE ISBN. 1931 TOD

MIN GOWARD 10 KWINE RID BY A BASSESSOR SON OF THE SAST SON OF THE PROPERTY OF THE PROPERTY OF THE SAST SON OF T

ET; TWINCE WEST ALONG SAD CENTERAM OF GOTHW STREET TO LOG SCUTHERLY EXTENSION OF TWE STREAT, LIT OF LET! IT A ASSESSOR'S CANSON OF LOIS 194.1 TH H BINNSOR'S ADOPTION TO COCKAY;

EN ORTH ALONG SAD SOUTHERLY DELINSON, AND THE WESTERLIK OF LOI I RASSESSOR'S DIMSON OF LOIS 195.1 THE RONSONS AMI TON 10 DEBCACO, ANY TWO NOTIVITIES VESTERISON IN MERCET TO THE NORTH LIM OF LOT 104 H affOHSOJTS ADDITION TO CHKAO.

JEASI A CMC SAD NORTH LH OF LOT IM H DRINSOR'S ADDITION TO CIKAGO TO TIC CENIERME OF TWIN ACATED 10TOOT WIDE ALLEY WEST OF WELLS SITCH. TI. NCI NORTH ALONG SAD CINTERIM OF TIC WORLD 10 FOOT WILL ALLEY WEST OF WELLS SITCH. TI. NCI NORTH ALONG SAD CINTERIM OF TIC WORLD 10 FOOT WILL ALLEY WEST OF WELLS SITCH. TI. NCI NORTH ALONG SAD CINTERIM OF TOWN OF PREVENTION SET STORY OF THE WEST LICE THE SET LICE TO THE CHIEF TO THE CHIEF TO THE WEST LICE TO THE WEST LICE THE WEST LICE THE WEST PREVENTION OF LOTSHMONE ADDITION FOR THE WEST AND THE WEST PREVENTION OF THE WEST OF THE TOT THE WEST PRETT TO THE WEST PRESENCE OLD ALLEY WEST TO THE WEST TO THE WEST PRESENCE OF THE WEST LICE THE WEST PRESENCE OF THE WEST LICE THE WEST PRESENCE OF THE WEST P

DIENCE NORTH ALONG SAD WEST UNE OF TW EAST 81 SI FEEI OF LOTS (2 TO 77. RC

THENCE WEST, FTRY-INXIGULAR TO DIE LAST DESCRIBED COURSE, 3L79 FEBI TO A LK 11117 FEBI WEST OT AND PIBM 111 MI HI H WISILM OT WES STRUT; INXIGE NORTH AN CIC SAD LIRE 119.17 EET WEST OF AND PAPALLE, WITH THY WEST LM OF WELL STRIET TO INV CENTIFIENDE OF SOB I R STREET, BIF OR JE OF WHS STREET, BIF OR JE OF THIS STREET STREET AND THIS STREET STR

iot tonecAffinAeffiannsvirjf)NToTw south im or lot isonvb.ouen*slodmedn
OF IHE T.181 HALF OT IOIS 170 1 ITS, ALL OF LOIS 173.174 1 77 1 0 1)4 AND 137 OF BRONSON'S AUUIION IOCIILAGO,

THE CAPE OF THE CA

THUMEN SOMEWHATE THE COLLET IN U.C. TEAMS IS BUBLICANT TO THE MORNING MEDICAL THE COLLEGE AND ADDRESS OF THE MORNING THE COLLEGE AND ADDRESS OF THE MORNING THE MORNING THE SOLIT HIS SUBMISSION OF THE WAY IN THE MORNING THE SOLIT HIS SOLIT HIS SOLIT HIS SOLIT HIS SUBJECT OF THE MORNING THE MORNING TO THE MORNING TO THE MORNING THE MORNING THE MORNING TO THE MORNING TO THE MORNING THE MORNING THE MORNING THE MORNING TO THE MORNING THE M

ilCLASSIFIEDS 312.321.2345

HALF OF NE NORTH-MEST CAWPTER OF 101175 H BRONBON'S ADOITION TO CHAAGO, THENCI WAS ALONG BAD BOUTH I ME OF 101 7 M TEXESUBDIMISM OF THE NORTH HALF OF THE NO RT HAY ST CLARATER OF LOT 11 M BRONBORTS ADOITION TO PHAGOTO THE BORTH HALF OF THE NORTH HALF THE NORTH HALF OF THE NORTH HALF OF THE NORTH HALF OF THE NORTH HALF THE NORTH HALF OF THE NORTH HALF OF THE NORTH HALF THE NORTH HALF OF THE NORTH HALF OF THE NORTH HALF THE NORTH HALF OF THE NORTH HALF OF THE NORTH HALF THE NORTH HALF OF THE NORTH HALF OF THE NORTH HALF THE NORTH HALF OF THE NORTH HALF OF THE NORTH HALF THE NORTH HALF OF THE NORTH HAL

TITE-TIGNOCOU TRATEGIOCOU TRAVENTINGO TRAV

96 L'042Q4Q671084 170470118°.1080 17017031911037 170°7031611J°J 042031911110 170420318T1002 17042040871010 17042031611003 7047031611014

1047710821109 TOPVANDENDE TOPY710821009 TOPY

Thursday, October 11,2018

CLASSIFIEDS 312.321.23A5

1704/22003/1156 1704/220051137 170/370051 M 1704/220051159 1704/22

 $17042530780000\ 170420^{\circ}0140000\ 170470X410000\ 17042030\ 170^{\circ};\\ 170^{\circ}20^{\circ}0120000\ 1704203350000\ 17042030320000\ 17042030330000\ 170^{\circ}2030870000\ 170^{\circ}1501X000$

153422030000 1433*22032000 1433422035000 1433422035000 170440005000 1704400500 1704000 17040000 17040000 17040000 17040000 1704000000 170400000 17040000 17040000 17040000 170400000 17040000 17040000 17040000 17040000 17040000 17040000 17040000 170400000 170400000 17040000 17040000 17040000 170400000 17040000 17040000 170400000 170400000 170400000 170400000 170400000 170400000 1704000000 1704000000 1704000000 170400000 1704000000 17040000000 170400

14334226570000 17047710690000 14334220590000 17043210670000 17072210690000 17072210730000 17047210700000 17042310S50000 17047210680000 1707221052146S 17042050701001 17077050681015

to UI

ZD CO **O < O**

25 ∞10

o: cm;

0) I 10 J QS

ADS THAT WORK AS HARD AS WE DO. THE HARDEST-WORKING PAPER IN AMERICA.

Call 312-321-2345 to place your job posting.

SUNTIMES.COM http://SUNTIMES.COM

Monster CS*T

Exhi 5 Bud

48

Special Service Area #

Service Provider Agency: Old Town Merchants and Residents Association

2019 BUDGET SUMMARY

Budget and Services Period: January 1, 2019 through December 31, 2019

		2018 Levy					
CATEGORY		Collectable Levy	Estimated Loss Collection' ¹	Carryover Fun	dTIF Rebate Fund #A77	Estimated Lat Collections and Interest	e Total All Sources
1.00 Customer Attraction		\$41,500	\$5,000	\$0	\$0	\$0	\$46,500
2.00 Public Way	,	\$219,500	\$ 0	\$ 0	\$15,000	\$ 0	\$234,500
3.00 Sustainabil Public Places	ity and	\$25,000	\$ 0	\$ 0	\$ 0	\$5,000	\$30,000
4.00 Economic/ Business Develo	nmont	\$ 0	\$ 0	\$ 0	\$5,384	\$ 0	\$5,384
5.00 Safety Prog 6.00 SSA Mana 7.00 Personnel	grams	\$135,000 \$10,750 \$46,200	\$0 • \$0 \$0	\$0 \$0 1111 11	\$15,000 \$0 \$0	\$0 \$0 \$0	\$150,000 \$10,750 \$46,200
	Sub-total	\$477,950	\$5,000				g pg
GRAND TOTALS	Levy Total	\$482,950		\$0	\$35,384	\$5,000	\$523,334

LEVY ANALYSIS

Estimated 2018 EAV: Authorized Tax Rate Cap: Maximum Potential Levy limited by Rate Cap:

Requested 2018 Levy Amount

File	#:	O2018-9205, Version :	1
------	----	------------------------------	---

Estimated Tax Rate to Generate 2017 Levy

LAW DEPARTMENT -ORDINANCE TRANSMITTAL FORM

- 1. Date of transmittal: November 2, 2018 \(^v\^O\)
- 2. <u>Title/subject matter of ordinance An ordinance authorizing the 2018 tax levy, 2019 budget, and Service Provider Agreement for Special Service Area 45.</u>
- 3. <u>Originating department: Department of Planning and Development</u>
- 4. Originating department contact: Karen Forte (Ext. 4- 4867)

Mark Roschen (Ext.4-1083)

5. Law Department contact: Sweta Shah (Ext. 4-

0441)

- 5. ,6. Bates No. (if applicable): N/A
- 7. Completed Economic Disclosure Statement (if required):
- 8. Completed summary of ordinance (prepared by

originating department): N/A

- 9. *Original and four copies of ordinance attached: X*
- 10. To be introduced into:

City Council

Council Committee X

If Committee, please specify and explain reason: The Committee on Finance at the request of the Department of Planning and Development.

- 11. Date of requested introduction: November 9. 2018
- 12. List of exhibits/appendices to ordinance: Exhibit 1 Legal Description. Exhibit 2 Map, Exhibit 3 Permanent Index Numbers, Exhibit 4 Public Hearing Notice, Exhibit 5-Budget

13. Comments/remarks:

Prepared by: Svvcta Shah

<u>Assistant Corporation Counsel</u> <u>Finance and Economic Development Division</u>

CITY OF CHICAGO ECONOMIC DISCLOSURE STATEMENT AND AFFIDAVIT

SECTION I -- GENERAL INFORMATION

A. Legal name of the Disclosing Party submitting this EDS. Include d/b/a/ if applicable:

Old Town Merchants and Residents Association

Check ONE of the following three boxes:

Indicate whether the Disclosing Party submitting this EDS is:

- 1. [x] the Applicant OR
- 2. [] a legal entity currently holding, or anticipated to hold within six months after City action on
- 2. the contract, transaction or other undertaking to which this EDS pertains (referred to below as the
- 2. "Matter"), a direct or indirect interest in excess of 7.5% in the Applicant. State the Applicant's legal
- 3. [] a legal entity with a direct or indirect right of control of the Applicant (see Section 11(B)(1)) State the legal name of the entity in which the Disclosing Party holds a right of control:
- B. Business address of the Disclosing Party: 1543 N Wells Street, Lower Level
 Chicago, IL 60610
- C. <u>Telephone: 312.951.6106 Fax: 312.951.9427 Email: itobin@oldtownchicago.org</u> mailto:itobin@oldtownchicago.org
- D. Name of contact person: Ian M Tobin
- E. Federal Employer Identification No. (if you have one):¹;

File #: O2018-9205, Version: 1	
applicable): To allow Old Town	er to which this EDS pertains. (Include project number and location of property, if a Merchants and Residents Association to enter into a service provider agreement with the vide special services within SSA 48.
G. Which City agency or depart	ment is requesting this EDS? Department of-Plannina & Development
If the Matter is a contract be following:	ing handled by the City's Department of Procurement Services, please complete the
Specification #	and Contract #
Ver.2017-1	Page 1 of 14
SECTION II DISCLOSURE A. NATURE OF THE DISCLO	OF OWNERSHIP INTERESTS
A. NATURE OF THE DISCLO	
[] Person [] Publicly registered business of privately held business corporations [] Sole proprietorship [] General partnership [] Limited partnership [] Trust Party: [] Limited liability compant [] Limited liability partners [] Joint venture [x] Not-for-profit corporation (Is the not-for-profit corporation [] Yes [X]No [] Other	by ship on ation also a 501(c)(3))?
2. For legal entities, the state (o	r foreign country) of incorporation or organization, if applicable:
Illinois	
3. For legal entities not orga State of Illinois as a foreign ent	nized in the State of Illinois: Has the organization registered to do business in the ity?
[x] Organized in Illinois	
B. IF THE DISCLOSING PAR	TY IS A LEGAL ENTITY:

1. List below the full names and titles, if applicable, of: (i) all executive officers and all directors of the entity; (ii) for not-for-profit corporations, all members, if any, which are legal entities (if there are no such members, write "no members which are legal entities"); (iii) for trusts, estates or other similar entities, the trustee, executor, administrator, or similarly situated party; (iv) for general or limited partnerships, limited liability companies, limited liability partnerships or joint ventures, each general partner, managing member, manager or any other person or legal entity that directly or indirectly controls the day-to-day management of the Applicant.

NOTE: Each legal entity listed below must submit an EDS on its own behalf.

Name Title

See attached list of Directors. No members which are legal entities.

2. Please provide the following information concerning each person or legal entity having a direct or indirect, current or prospective (i.e. within 6 months after City action) beneficial interest (including ownership) in excess of 7.5% of the Applicant. Examples of such an interest include shares in a corporation, partnership interest in a partnership or joint venture, interest of a member or manager in a

Ver.2017-1 Pnge2ofl4

Title	First Name \	Last Name	Role
Exe'cutiy^ '^r			
Chairman President 1st VP Vice	PGiulia	Sindler	Both
	Tim	Egan	Both
	Frank	Guske	Both
	Mary	Quincannon	Both
	Christopher	Donovan	Both
	Amy	Lemar	Both
Director Director Director Director Director Director Director		Allen	Director
	Jennifer	Tremblay	Director
	James	Dattalo	Director
	Scott	Wilhelm	Director
	Caitlin	O'Brien	Director
	JT	Thomas	Director
	Don	Goldstein	Director
	Bert	Haas	Director
	Peter	Lardakis	Director
	Chad	Novak	Director

File #: O2018-9205, V	ersion: 1			
	Sara	Plocker	Director	
	Patrick	Shaughnessy	Director	
	Margaret	Comer	Director	
Executive Director	lan	Tobin	Both	
Associate Director	Mary	McMarjon	Staff	
limited liability con "None."	npany, or interest of a bend	eficiary of a trust	, estate or other sir	milar entity. If none, state
NOTE: Each legal	entity listed below may be r	equired to submit	an EDS on its own	behalf.
Name	Business Address	Perce	entage Interest in the	e Applicant
	None.			
SECTION III - 1 OFFICIALS	INCOME OR COMPENS	SATION TO, (OR OWNERSHIP	BY, CITY ELECTED
	Party provided any income ecceding the date of this EDS	•	to any City elected o	official during the [x] No
_	g Party reasonably expect to ng the 12-month period follo		-	to any City [x] No
If "yes" to either of such income or com	the above, please identify be apensation:	elow the name(s)	of such City elected	official(s) and describe
Does any City elect	ed official or, to the best of	the Disclosing Par	rty's knowledge afte	r reasonable
	ected official's spouse or don e Municipal Code of Chicag [X] No			st (as defined in
If "yes," please ider (s) and describe the	ntify below the name(s) of financial interest(s).	such City elected	l official(s) and/or s	spouse(s)/domestic partner

SECTION IV - DISCLOSURE OF SUBCONTRACTORS AND OTHER RETAINED PARTIES

The Disclosing Party must disclose the name and business address of each subcontractor, attorney, lobbyist (as defined in MCC Chapter 2-156), accountant, consultant and any other person or entity whom the Disclosing Party has retained or expects to retain in connection with the Matter, as well as the nature of the relationship, and the total amount of the fees paid or estimated to be paid. The Disclosing Party is not required to disclose employees who are paid solely through the Disclosing Party's regular payroll. If the Disclosing Party is uncertain whether a disclosure is required under this Section, the Disclosing Party must either ask the City

whether disclosure is required or ma	ike the disclosure.			
Page 3 ofJ4				
Name (indicate whether Business retained or anticipated Address to be retained)	Relationship to Disclosing Party (subcontractor, attorney, lobbyist, etc.)	Fees (indicate whether paid or estimated.) NOTE; "hourly rate" or "t.b.d." is not an acceptable response.		
see attached.				
(Add sheets if necessary)				
[] Check here if the Disclosing Pa	arty has not retained, nor expect	s to retain, any such persons or entities		
SECTION V - CERTIFICATIONS				
A. COURT-ORDERED CHILD SU	JPPORT COMPLIANCE			
Under MCC Section 2-92-415, sub- in compliance with their child supp		s that contract with the City must remain tract's term.		
Has any person who directly or ind arrearage on any child support oblig				
[] Yes[] No [x] No person directly	y or indirectly owns 10% or more	ofthe Disclosing Party,		
If "Yes," has the person entered into person in compliance with that agree		payment of all support owed and is the		
[]Yes []No				
B. FURTHER CERTIFICATIONS				
1. [This paragraph 1 applies only if the Matter is a contract being handled by the City's Department of				

Procurement Services.] In the 5-year period preceding the date of this EDS, neither the Disclosing Party nor any Affdiated Entity [see definition in (5) below] has engaged, in connection with the performance of any public contract, the services of an integrity monitor, independent private sector inspector general, or integrity compliance consultant (i.e., an individual or entity with legal, auditing, investigative, or other similar skills, designated by a public agency to help the agency monitor the activity of specified agency vendors as well as help the vendors reform their business practices so they can be considered for agency contracts in the future, or continue with a contract in progress).

2. The Disclosing Party and its Affiliated Entities are not delinquent in the payment of any fine, fee, tax or other source of indebtedness owed to the City of Chicago, including, but not limited to, water and sewer charges, license fees, parking tickets, property taxes and sales taxes, nor is the Disclosing Party delinquent in the payment of any tax administered by the Illinois Department of Revenue.

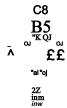
Page 4 of14





tl
a.
Tat c
3
EC(TIMOINT)

oao



- 5 -s
- 9
- 3 ST

<

- 3. The Disclosing Party and, if the Disclosing Party is a legal entity, all of those persons or entities identified in Section 11(B)(1) of this EDS:
- a. are not presently debarred, suspended, proposed for debarment, declared ineligible or voluntarily excluded from any transactions by any federal, state or local unit of government;
- b. have not, during the 5 years before the date of this EDS, been convicted of a criminal offense, adjudged guilty, or had a civil judgment rendered against them in connection with: obtaining, attempting to obtain, or performing a public (federal, state or local) transaction or contract under a public transaction; a violation of federal or state antitrust statutes; fraud; embezzlement; theft; forgery; bribery; falsification or destruction of records; making false statements; or receiving stolen property;
- c. are not presently indicted for, or criminally or civilly charged by, a governmental entity (federal, state or local) with committing any ofthe offenses set forth in subparagraph (b) above;
- d. have not, during the 5 years before the date of this EDS, had one or more public transactions (federal, state or local) terminated for cause or default; and
- e. have not, during the 5 years before the date of this EDS, been convicted, adjudged guilty, or found liable in a civil proceeding, or in any criminal or civil action, including actions concerning environmental violations, instituted by the City or by the federal government, any state, or any other unit of local government.

- 4. The Disclosing Party understands and shall comply with the applicable requirements of MCC Chapters 2-56 (Inspector General) and 2-156 (Governmental Ethics).
- 5. Certifications (5), (6) and (7) concern:
 - the Disclosing Party;
 - any "Contractor" (meaning any contractor or subcontractor used by the Disclosing Party in connection with the Matter, including but not limited to all persons or legal entities disclosed under Section IV, "Disclosure of Subcontractors and Other Retained Parties");
 - any "Affiliated Entity" (meaning a person or entity that, directly or indirectly: controls the Disclosing Party, is controlled by the Disclosing Party, or is, with the Disclosing Party, under common control of another person or entity). Indicia of control include, without limitation: interlocking management or ownership; identity of interests among family members, shared facilities and equipment; common use of employees; or organization of a business entity following the ineligibility of a business entity to do business with federal or state or local government, including the City, using substantially the same management, ownership, or principals as the ineligible entity. With respect to Contractors, the term Affiliated Entity means a person or entity that directly or indirectly controls the Contractor, is controlled by it, or, with the Contractor, is under common control of another person or entity;
 - any responsible official of the Disclosing Party, any Contractor or any Affiliated Entity or any other official, agent or employee of the Disclosing Party, any Contractor or any Affiliated Entity, acting pursuant to the direction or authorization of a responsible official of the Disclosing Party, any Contractor or any Affiliated Entity (collectively "Agents").

Page 5 ofl 4

Neither the Disclosing Party, nor any Contractor, nor any Affiliated Entity of either the Disclosing Party or any Contractor, nor any Agents have, during the 5 years before the date of this EDS, or, with respect to a Contractor, an Affiliated Entity, or an Affiliated Entity of a Contractor during the 5 years before the date of such Contractor's or Affiliated Entity's contract or engagement in connection with the Matter:

- a. bribed or attempted to bribe, or been convicted or adjudged guilty of bribery or attempting to bribe, a public officer or employee of the City, the State of Illinois, or any agency of the federal government or of any state or local government in the United States of America, in that officer's or employee's official capacity;
- b. agreed or colluded with other bidders or prospective bidders, or been a party to any such agreement, or been convicted or adjudged guilty of agreement or collusion among bidders or prospective bidders, in restraint of freedom of competition by agreement to bid a fixed price or otherwise; or
- c. made an admission of such conduct described in subparagraph (a) or (b) above that is a matter of record, but have not been prosecuted for such conduct; or
- d. violated the provisions referenced in MCC Subsection 2-92-320(a)(4)(Contracts Requiring a Base Wage); (a)(5)(Debarment Regulations); or (a)(6)(Minimum Wage Ordinance).
- 6. Neither the Disclosing Party, nor any Affiliated Entity or Contractor, or any of their employees, officials,

agents or partners, is barred from contracting with any unit of state or local government as a result of engaging in or being convicted of (1) bid-rigging in violation of 720 ILCS 5/33E-3; (2) bid-rotating in violation of 720 ILCS 5/33E-4; or (3) any similar offense of any state or ofthe United States of America that contains the same elements as the offense of bid-rigging or bid-rotating.

- 7. Neither the Disclosing Party nor any Affiliated Entity is listed on a Sanctions List maintained by the United States Department of Commerce, State, or Treasury, or any successor federal agency.
- 8. [FOR APPLICANT ONLY] (i) Neither the Applicant nor any "controlling person" [see MCC Chapter 1-23, Article I for applicability and defined terms] of the Applicant is currently indicted or charged with, or has admitted guilt of, or has ever been convicted of, or placed under supervision for, any criminal offense involving actual, attempted, or conspiracy to commit bribery, theft, fraud, forgery, perjury, dishonesty or deceit against an officer or employee of the City or any "sister agency"; and (ii) the Applicant understands and acknowledges that compliance with Article I is a continuing requirement for doing business with the City. NOTE: If MCC Chapter 1-23, Article I applies to the Applicant, that Article's permanent compliance timeframe supersedes 5-year compliance timeframes in this Section V.
- 9. [FOR APPLICANT ONLY] The Applicant and its Affiliated Entities will not use, nor permit their subcontractors to use, any facility listed as having an active exclusion by the U.S. EPA on the federal System for Award Management ("SAM").
- 10. [FOR APPLICANT ONLY] The Applicant will obtain from any contractors/subcontractors hired or to be hired in connection with the Matter certifications equal in form and substance to those in Certifications (2) and (9) above and will not, without the prior written consent of the City, use any such

Ver.2017-1 Page 6 of 14

contractor/subcontractor that does not provide such certifications or that the Applicant has reason to believe has not provided or cannot provide truthful certifications.

11. If the Disclosing Party is unable to certify to any of the above statements in this Part B (Further Certifications), the Disclosing Party must explain below:

none.

If the letters "NA," the word "None," or no response appears on the lines above, it will be conclusively presumed that the Disclosing Party certified to the above statements.

12. To the best ofthe Disclosing Party's knowledge after reasonable inquiry, the following is a complete list of all current employees of the Disclosing.Party who were, at any time during the 12-month period preceding the date of this EDS, an employee, or elected or appointed official, of the City of Chicago (if none, indicate with "N/A" or "none").

none.

13. To the best of the Disclosing Party's knowledge after reasonable inquiry, the following is a complete list of all gifts that the Disclosing Party has given or caused to be given, at any time during the 12-month period preceding the execution date offhis EDS, to an employee, or elected or appointed official, of the City of Chicago. For purposes of this statement, a "gift" does not include: (i) anything made generally available to City employees or to the general public, or (ii) food or drink provided in the course of official City business and having a retail value of less than \$25 per recipient, or (iii) a political contribution otherwise duly reported as required by law (if none, indicate with "N/A" or "none"). As to any gift listed below, please also list the name of the City recipient.

None.

C. CERTIFICATION OF STATUS AS FINANCIAL INSTITUTION

- 1. The Disclosing Party certifies that the Disclosing Party (check one)
 - . [] is [x] is not
 - a "financial institution" as defined in MCC Section 2-32-455(b).,
- 2. If the Disclosing Party IS a financial institution, then the Disclosing Party pledges:

"We are not and will not become a predatory lender as defined in MCC Chapter 2-32. We further pledge that none of our affiliates is, and none of them will become, a predatory lender as defined in MCC Chapter 2-32. We understand that becoming a predatory lender or becoming an affiliate of a predatory lender may result in the loss ofthe privilege of doing business with the City."

Page 7 of 14

If the Disclosing Party is unable to make this pledge because it or any of its affiliates (as defined in MCC Section 2-32-455(b)) is a predatory lender within the meaning of MCC Chapter 2-32, explain here (attach additional pages if necessary): N/A

If the letters "NA," the word "None," or no response appears on the lines above, it will be conclusively presumed that the Disclosing Party certified to the above statements.

D. CERTIFICATION REGARDING FINANCIAL INTEREST IN CITY BUSINESS

Any words or terms defined in MCC Chapter 2-156 have the same meanings if used in this Part D.

1. In accordance with MCC Section 2-156-110: To the best of the Disclosing Party's knowledge after reasonable inquiry, does any official or employee of the City have a financial interest in his or her own name or in the name of any other person or entity in'the Matter?

File #: O2018-9205, Ve	ersion: 1	
[] Yes	[x] No	ems D(2) and D(3). If you checked "No" to Item D(l), skip Items
D(2) and $D(3)$ and proc		sins $D(2)$ and $D(3)$. If you checked No to item $D(1)$, skip items
shall have a financial in property that (i) belongs suit of the City (collective	nterest in his or her own name or is s to the City, or (ii) is sold for tax	ling, or otherwise permitted, no-City elected official or employee in the name of any other person or entity in the purchase of any es or assessments, or (iii) is sold by virtue of legal process at the pensation for property taken pursuant to the City's eminent thin the meaning of this Part D.
Does the Matter involve	e a City Property Sale?	
[] Yes	[] No	
	" to Item D(l), provide the names and identify the nature of the Fina	s and business addresses of the City officials or employees having ncial interest:
Name	Business Address	Nature of Financial Interest
4 T D' 1 ' D		
4. The Disclosing Party official or employee.	y further certifies that no prohibi	ted financial interest in the Matter will be acquired by any City
Page 8 of 14		

E. CERTIFICATION REGARDING SLAVERY ERA BUSINESS

Please check either (1) or (2) below. If the Disclosing Party checks (2), the Disclosing Party must disclose below or in an attachment to this EDS all information required by (2). Failure to comply with these disclosure requirements may make any contract entered into with the City in connection with the Matter voidable by the City.

- X 1. The Disclosing Party verifies that the Disclosing Party has searched any and all records of the Disclosing Party and any and all predecessor entities regarding records of investments or profits from slavery or slaveholder insurance policies during the slavery era (including insurance policies issued to slaveholders that provided coverage for damage to or injury or death of their slaves), and the Disclosing Party has found no such records.
- 2. The Disclosing Parly verifies that, as a result of conducting the search in step (1) above, the Disclosing Party has found records of investments or profits from slavery or slaveholder insurance policies.

The Disclosing Party verifies that the following constitutes full disclosure of all such records, including the names of any and all slaves or slaveholders described in those records:

SECTION VI - CERTIFICATIONS FOR FEDERALLY FUNDED MATTERS

NOTE: If the Matter is federally funded, complete this Section VI. If the Matter is not federally funded, proceed to Section VII. For purposes of this Section VI, tax credits allocated by the City and proceeds of debt obligations of the City are not federal funding.

A. CERTIFICATION REGARDING LOBBYING

1. List below the names of all persons or entities registered under the federal Lobbying Disclosure Act of 1995, as amended, who have made lobbying contacts on behalf of the Disclosing Party with respect to the Matter: (Add sheets if necessary):

(If no explanation appears or begins on the lines above, or if the letters "NA" or if the word "None" appear, it will be conclusively presumed that the Disclosing Party means that NO persons or entities registered under the Lobbying Disclosure Act of 1995, as amended, have made lobbying contacts on behalf of the Disclosing Party with respect to the Matter.)

2. The Disclosing Party has not spent and will not expend any federally appropriated funds to pay any person or entity listed in paragraph A(l) above for his or her lobbying activities or to pay any person or entity to influence or attempt to influence an officer or employee of any agency, as defined by applicable federal law, a member of Congress, an officer or employee of Congress, or an employee Ver.2017-1

Page 9 of 14

of a member of Congress, in connection with the award of any federally funded contract, making any federally funded grant or loan, entering into any cooperative agreement, or to extend, continue, renew, amend, or modify any federally funded contract, grant, loan, or cooperative agreement.

- 3. The Disclosing Party will submit an updated certification at the end of each calendar quarter in which there occurs any event that materially affects the accuracy of the statements and information set forth in paragraphs A(1) and A(2) above.
- 4. The Disclosing Party certifies that either: (i) it is not an organization described in section 501(c)(4) of the Internal Revenue Code of 1986; or (ii) it is an organization described in section 501(c)(4) of the Internal Revenue Code of 1986 but has not engaged and will not engage in "Lobbying Activities," as that term is defined in the Lobbying Disclosure Act of 1995, as amended.

5. If the Disclosing Pasubstance to paragraphs A Disclosing Party must ma certifications promptly av	A(l) through intain all su	A(4) above from a uch subcontractors'	all subcontractors certifications for	s before it awa	ards any subcont	ract and the
B. CERTIFICATION RE	GARDING	EQUAL EMPLOY	YMENT OPPOR	RTUNITY		
If the Matter is fede submit the following information						l subcontractors to
			Is the Disclosin	ng Party the A _l	pplicant?	
			[]Yes \		[] No	
If "Yes," answer the three	questions	below:				
1. Have you developed at (See 41 CFR Part 60-2.) [] Yes	nd do you h []No	nave on file affirmat	tive action progr	ams pursuant	to applicable fed	leral regulations?
2. Have you filed with the Programs, or the Equal Er			nission all reports			
3. Have you participated clause?	in any prev	vious contracts or su	bcontracts subje	ect to the equal	opportunity	
[] Yes	[] No					
If you checked "No" to qu	estion (1) o	or (2) above, please	provide an expla	anation:		
Page 10 ofl4						

SECTION VII - FURTHER ACKNOWLEDGMENTS AND CERTIFICATION

The Disclosing Party understands and agrees that:

File #: O2018-9205, Version: 1

A. The certifications, disclosures, and acknowledgments contained in this EDS will become part of any contract or other agreement between the Applicant and the City in connection with the Matter, whether procurement, City assistance, or other City action, and are material inducements to the City's execution of any contract or taking other action with respect to the Matter. The Disclosing Party understands that it must comply with all statutes, ordinances, and regulations on which this EDS is based.

B. The City's Governmental Ethics Ordinance, MCC Chapter 2-156, imposes certain duties and obligations on

persons or entities seeking City contracts, work, business, or transactions. The full text of this ordinance and a training program is available on line at www.citYofchicago.org/Ethles http://www.citYofchicago.org/Ethles, and may also be obtained from the City's Board of Ethics, 740 N. Sedgwick St., Suite 500, Chicago, IL 60610, (312) 744-9660. The Disclosing Party must comply fully with this ordinance.

- C. If the City determines that any information provided in this EDS is false, incomplete or inaccurate, any contract or other agreement in connection with which it is submitted may be rescinded or be void or voidable, and the City may pursue any remedies under the contract or agreement (if not rescinded or void), at law, or in equity, including terminating the Disclosing Party's participation in the Matter and/or declining to allow the Disclosing Party to participate in other City transactions. Remedies at law for a false statement of material fact may include incarceration and an award to the City of treble damages.
- D. It is the City's policy to make this document available to the public on its Internet site and/or upon request. Some.or alLof.the information provided in, and appended to, this EDS may be made publicly available on this Internet, in response to a Freedom of Information Act request, or otherwise. By completing and signing this'EDS; the Disclosing Party waives and releases any possible rights or claims which it may have against the City in connection with the public release of information contained in this EDS and also authorizes the City to verify the accuracy of any information submitted in this EDS.
- E. The information provided in this EDS must be kept current. In the event of changes, the Disclosing Party must supplement this EDS up to the time the City takes action on the Matter. If the Matter is a contract being handled by the City's Department of Procurement Services, the Disclosing Party must update this EDS as the contract requires. NOTE: With respect to Matters subject to MCC Chapter 1-23, Article I (imposing PERMANENT INELIGIBILITY for certain specified offenses), the information provided herein regarding eligibility must be kept current for a longer period, as required by MCC Chapter 1-23 and Section 2-154-020.

Page II of 14

CERTIFICATION

Under penalty of perjury, the person signing below: (1) warrants that he/she is authorized to execute this EDS, and all applicable Appendices, on behalf of the Disclosing Party, and (2) warrants that all certifications and statements contained in this EDS, and all applicable Appendices, are true, accurate and complete as of the date furnished to the City.

Plot Tow/? /^enrhctfyjs W Rfei~f*rfr<? Sh^nr/^f^. (Print or type exact legal name of Disclosing Parly)

(Print or type name of person signing)

Executive D/~r-f<riar-

(Print or type title of person signing)

Signed and sworn to before me on (date) at fyrflC. County,

OFFICIAL SEAL

i NOTARY PUBUC - STATE OF ILLINOIS . MY COMMISSION EXPIRES 06/28/2021

Page 12 of .15

CITY OF CHICAGO ECONOMIC DISCLOSURE STATEMENT AND AFFIDAVIT APPENDIX A

FAMILIAL RELATIONSHIPS WITH ELECTED CITY OFFICIALS AND DEPARTMENT HEADS

This Appendix is to be completed only by (a) the Applicant, and (b) any legal entity which has a direct ownership interest in the Applicant exceeding 7.5%. It is not to be completed by any legal entity which has only an indirect ownership interest in the Applicant.

Under MCC Section 2-154-015, the Disclosing Party must disclose whether such Disclosing Party or any "Applicable Party" or any Spouse or Domestic Partner thereof currently has a "familial relationship" with any elected city official or department head. A "familial relationship" exists if, as of the date this EDS is signed, the Disclosing Party or any "Applicable Party" or any Spouse or Domestic Partner thereof is related to the mayor, any alderman, the city clerk, the city treasurer or any city department head as spouse or domestic partner or as any of the following, whether by blood or adoption: parent, child, brother or sister, aunt or uncle, niece or nephew, grandparent, grandchild, father-in-law, mother-in-law, son-in-law, daughter-in-law, stepfather or stepmother, stepson or stepdaughter, stepbrother or stepsister or half-brother or half-sister.

File	#•	0201	18-9205	Version:	1
	π .	UZU 1	ローさとしい。	V CI SIUI I.	

"Applicable Party" means (1) all executive officers of the Disclosing Party listed in Section ILB.l.a., if the Disclosing Party is a corporation; all partners of the Disclosing Party, if the Disclosing Party is a general partnership; all general partners and limited partners of the Disclosing Party, if the Disclosing Party is a limited partnership; all managers, managing members and members of the Disclosing Party, if the Disclosing Party is a limited liability company; (2) all principal officers of the Disclosing Party; and (3) any person having more than a 7.5% ownership interest in the Disclosing Party. "Principal officers" means the president, chief operating officer, executive director, chief financial officer, treasurer or secretary of a legal entity or any person exercising similar authority.

Does the Disclosing Party or any "Applicable Party" or any Spouse or Domestic Partner thereof currently have a "familial relationship" with an elected city official or department head?

[] Yes [x] No

If yes, please identify below (1) the name and title of such person, (2) the name of the legal entity to which such person is connected; (3) the name and title of the elected city official or department head to whom such person has a familial relationship, and (4) the precise nature of such familial relationship.

Page 13 of 14

CITY OF CHICAGO ECONOMIC DISCLOSURE STATEMENT AND AFFIDAVIT APPENDIX B

BUILDING CODE SCOFFLAW/PROBLEM LANDLORD CERTIFICATION

This Appendix is to be completed only by (a) the Applicant, and (b) any legal entity which has a direct ownership interest in the Applicant exceeding 7.5% (an "Owner"). It is not to be completed by any legal entity which has only an indirect ownership interest in the Applicant.

1. Pursuant to MCC Section 2-154-010, is the Applicant or any Owner identified as a building code scofflaw or problem landlord pursuant to MCC Section 2-92-416?

[] Yes [x] No

2. If the Applicant is a legal entity publicly traded on any exchange, is any officer or director of the Applicant identified as a building code scofflaw or problem landlord pursuant to MCC Section 2-92-416?

File #: O2018-9205, Version: 1		
[] Yes	[]No	[x] The Applicant is not publicly traded on any exchange.

3. If yes to (1) or (2) above, please identify below the name of each person or legal entity identified as a building code scofflaw or problem landlord and the address of each building or buildings to which the pertinent code violations apply.

Page 14 of 14

CITY OF CHICAGO ECONOMIC DISCLOSURE STATEMENT AND AFFIDAVIT APPENDIX C

PROHIBITION ON WAGE & SALARY HISTORY SCREENING - CERTIFICATION

This Appendix is to be completed only by an Applicant that is completing this EDS as a "contractor" as defined in MCC Section 2-92-385. That section, which should be consulted (www.amlegal.com' http://www.amlegal.com), generally covers a party to any agreement pursuant to which they: (i) receive City of Chicago funds in consideration for services, work or goods provided (including for legal or other professional services), or (ii) pay the City money for a license, grant or concession allowing them to conduct a business on City premises.

On behalf of an Applicant that is a contractor pursuant to MCC Section 2-92-385, 1 hereby certify that the Applicant is in compliance with MCC Section 2-92-385(b)(1) and (2), which prohibit: (i) screening job

applicants based on their wage or salary history, or (ii) seeking job applicants' wage or salary history from current or former employers. I also certify that the Applicant has adopted a policy that includes those prohibitions.

[X] Yes

[]No

[] N/A -1 am not an Applicant that is a "contractor" as defined in MCC Section 2-92-385. This certification shall serve as the affidavit required by MCC Section 2-92-385(c)(l). If you checked "no" to the above, please explain.

Page 15 of IS

File #: O2018-9205, Version: 1