

Legislation Text

File #: SO2020-1899, Version: 1

Pinal for

ORDINANCE

BE IT ORDAINED BY THE CITY COUNCIL OF THE CITY OF CHICAGO

SECTION 1: Title 17 of the Municipal Code, of Chicago, the Chicago Zoning Ordinance is hereby amended by changing all the M2-2 Light Industry District and Cl-2 Neighborhood Commercial District symbols and indications as shown on Map No. 12-1 in the area bounded by

West 48th Street; South Western Avenue; a line 617.85 feet south of and parallel to West 48th Street; a line 200 feet west of and parallel to South Western Avenue; a line 597.85 feet south of and parallel to West 48* Street; a line 1,281.73 feet west of and parallel to South Western Avenue; the south and east line of Rockwell Street as dedicated; the east line of Rockwell Street as dedicated;

to the designation: of POS-1 Parks and Open Space District and a corresponding use district is hereby established in the area above described.

SECTION 2: Title 17 of the Municipal Code of Chicago, the Chicago Zoning Ordinance, is hereby amended by changing all POS-1 Parks and Open Space District symbols and indications established in Section 1 above to the designation of Planned Development No., which is hereby established in the area above described, subject to such use and bulk regulations as are set forth in the Plan of Development attached herewith and made a part hereof and to no others.

SECTION 3;; This Ordinance shall be in force and effect from after its passage and due publication.

Common Address: 4800-4858 South Western Avenue; 2401-2559 West 48th Street, Chicago, Illinois

52593205;!

Final for Publication

PLANNED DEVELOI'MENT STATEMENTS

- The area delineated herein as Planned Development Number No. , ("Planned Development") consists of approximately 758,722 square feet of property which is depicted on the attached Planned Development Boundary and Property Line Map (Property) and is owned or controlled by the Applicant, Chicago Park District.
- 2. The requirements, obligations and conditions contained within this Planned Development shall be binding upon the Applicant, its successors and assigns and, if different than the Applicant, the legal title holders and any ground lessors. All rights granted hereunder to the Applicant shall inure to the benefit of the Applicant's successors and assigns and, if different than the Applicant, the legal title holder and any ground lessors. Furthermore, pursuant to the requirements of Section 17-8-0400 of the Chicago Zoning Ordinance, the Property, at the time of application for amendments, modifications or changes (administrative, legislative or otherwise) to this Planned Development are made, shall be under single ownership or designated control. Single designated control is defined in Section 17-8-0400.
- 3. All applicable official reviews, approvals or permits are required to be obtained by the Applicant or its successors, assignees or grantees. Any dedication or vacation of streets or alleys or grants of casements or any adjustment of the right-of-way shall require a separate submittal to the Department of Transportation on behalf of the Applicant or its successors, assigns or grantees.

Any requests for grants of privilege, or any items encroaching on the public way, shall be in compliance with the Planned Development.

Ingress or egress shall be pursuant to the Planned Development and may be subject to the review and approval of the Departments of Planning and Development and Transportation. Closure of all or any public street or alley during demolition or construction shall be subject to the review and approval of the Department of Transportation.

Pursuant to a negotiated and executed Perimeter Restoration Agreement ("Agreement") by and between the Department of Transportation's Division of Infrastructure Management and the Applicant, the Applicant shall provide improvements and restoration of all public way adjacent to the property, which may include, but not be limited to, the following as shall be reviewed and determined by the Department of Transportation's Division of Infrastructure Management.

- Full width of streets
- Full width of alleys
- Curb and gutter

- Pavement markings
- Sidewalks

I.'lln.(hk\.il I'l.m r^iiim UIICACO t'AUK OIS I kit' I •IK0O--IX<R y»I.1111 WI.S I I''K.^k an;ii i \20-0 *Si I'll MUH'. 17 2'*):<)

vl7ll |07X I

Final for Publication

- ADA crosswalk ramps
- Parkway & landscaping

The Perimeter Restoration Agreement must be executed prior lo any Department of Transportation and Planned Development Part II review permitting. The Agreement shall reflect that all work must comply with current Rules and Regulations and must be designed and construcied in accordance with the Department of Transportation's Construction Standards for work in the Public Way and in compliance with the Municipal Code of Chicago Chapter 10-20. Design of said improvements should follow the Department of Transportation's Rules and Regulations for Construction in the Public Way as well as The Street and Site Plan Design Guidelines. Any variation in scope or design of public way improvements and restoration must be approved by the Department of Transportation.

Upon review and approval by IDOT, a new traffic signal shall be designed and installed at the intersection of 48 ^{lh} Place and Western Avenue at the Applicant's expense or through alternative financing sources prior to Certificate of Occupancy.

- 4. This Plan of Development consists of seventeen (17) Statements: a Bulk Regulations Table; an Existing Zoning Map; an Existing Land-Use Map; a Planned Development Boundary and Property Line Map; Site Plan; a Ground Level Plan; an Upper Level Plan; a Roof Level Plan; a Landscape Plan; and Building Elevations (North, South, East and West) prepared by John Ronan Architects and dated April 15, 2020, submitted herein. Full-sized copies of the Site Plan, Landscape Plan and Building Elevations are on file with the Department of Planning and Development. In any instance where a provision of this Planned Development conflicts with the Chicago Building Code, the Building Code shall control. This Planned Development conforms to the intent and purpose of the Chicago Zoning Ordinance, and all requirements thereto, and satisfies the established criteria for approval as a Planned Development. In case of a conflict between the terms of this Planned Development Ordinance and the Chicago Zoning Ordinance, this Planned Development shall control.
- 5. The following uses are permitted in the area delineated herein as a Planned Development No.

: office; day care; arboretums and botanical gardens; band shells and outdoor theaters; batting cage; bowling alley; community center, recreation building and similar assembly use; community garden; composting; conservatories and greenhouses; dog park; driving range; forest or nature preserve; ice staking rink (indoor and outdoor); miniature golf; passive open space; playgrounds including water play areas; playing courts; playing fields (indoor and outdoor); skate park; swimming pools; tennis courts (indoor and outdoor); trails for hiking, bicycling, or running; cultural exhibits and libraries; food and beverage retail sales; eating and drinking establishments including incidental liquor sales; field house, locker rooms or other similar buildings that support primary outdoor recreation areas; off-street parking, accessory and non-accessory; restrooms, storage and maintenance areas/buildings; wireless communication facilities co-located and freestanding; and minor, entertainment and spectator sports including indoor special event including incidental liquor sales, small venue and medium venue including incidental liquor sales, banquet or meeting hall including

A;i|)lir;,inl

InIroiiu'i-Cil fl.'III Otjmmis⁴i CHICAGO I'AliK DISTRICI ASOIMS'IS SOI. 11 < http://SOI. 11> II WI3SITIW WTNI-L =M'KII li 2'i:0 SI I'11 MIII.K I'' 2nV}

Final for Publication

incidental liquor sales: sports and recreation, participant, including outdoor, indoor, and children's play center; and all other accessory and related uses.

- 6. On-Premisc signs and temporary signs, such as construction and marketing signs, shall be permitted within the Planned Development, subject to the review and approval of the Department of Planning and Development. Corporate sponsorship signage may be permitted within the Planned Development subject to approval by the Chicago Park District Board of Directors or their official designee and also subject to the review and approval of the Department of Planning and Development as a minor change in accordance with Section 17-13-0611.
- 7. For purposes of height measurement, the definitions in the Chicago Zoning Ordinance shall apply. Ihe height of any building shall also be subject to height limitations, if any, established by the Federal Aviation Administration.
- 8. The maximum permitted floor area ratio (FAR) for the Property shall be in accordance with the attached Bulk Regulations and Data fable. For the purpose of FAR calculations and measurements, the definitions in the Zoning Ordinance shall apply. The permitted FAR identified in the Bulk Regulations and Data Table has been determined using a net site area of 758,722 square feet and a base FAR of 0.19.
- 9. Upon review and determination, Part II Review, pursuant lo Section 17-13-0610, a Part II Review Fee shall be assessed by the Department of Planning and Development. The fee, as determined by staff at Ihe lime, is final and binding on the Applicant and must be paid to the Department of Revenue prior to the issuance of any Part II approval.
- 10. Prior to Part 11 Approval (Section 1 7-13-0610 of the Chicago Zoning Ordinance), the Applicant shall submit a site plan, landscape plan and building elevations for the specific project for review and approval by Ihe Department of Planning and Development (DPD). Review and approval by DPD is intended to assure that specific development components substantially conform with the Planned Development (PD) and to assist the City in monitoring ongoing development. Site Plan Approval Submittals (Section 17-13-0800) need only include that portion of the Property for which approval is being sought by the Applicant. The site plan provided shall include all dimensioned and planned street Rights-of-Way.

No Part II Approval for any portion of the Property shall be granted until Site Plan Approval has been granted. Following approval by DPD, the approved Site Plan Approval Submittals, supporting data and materials shall be made part of the main file and shall be deemed to be an integral part of the PD. This planned development constitutes Site Plan Approval for the proposed Chicago Park District Headquarters.

After approval of a Site Plan, changes or modifications may be made pursuant to the provisions of Statement No. 13. In the event of any inconsistency between approved plans and the terms of the PD, the terms of the PD shall govern. Any Site Plan Approval Submittals shall, at a minimum, provide the following information:

```
AppliciniC'IICAO-O PARK DISIKIL IAildk--.;.-IS'IO- IR5K Sf U 'TI I WIS 11 IsM AVPM.'i J In : -2'i'.' WI'sT IS'^SIKU'TIiilh.hl;cNAPKII. I S .M'O
```

File #: SO2020-1899, Version: 1

l'Kin CiiiiniiisMMM SI. I¹11 MI3I.P. [/.2i:20

Final for Publication

fully-dimensioned site plan (including a footprint of ihe proposed improvements); fullydimensioned building elevations; fully-dimensioned landscape plan(s); and, statistical information applicable to the subject property, including floor area, the applicable floor

statistical information applicable to the subject property, including floor area, the applicable floor area ratio, uses to be established, building heights and setbacks.

Site Plan Approval Submittals shall include all other information necessary lo illustrate substantial conformance to the PD.

- 11. The Site and Landscape Plans shall be in substantial conformance with the Landscape Ordinance and any other corresponding regulations and guidelines, including Section 17-13-0800. Final landscape plan review and approval will be by the Department of Planning and Development. Any interim reviews associated with site plan review or Part JI reviews, arc conditional until final Part II approval.
- 12. The Applicant shall comply with Rules and Regulations for the Maintenance of Stockpiles promulgated by the Commissioners of the Departments of Streets and Sanitation, Fleet and Facility Management and Buildings, under Section 13-32-085, orany other provision of the Municipal Code of Chicago.
- 13. The terms and conditions of development under this Planned Development ordinance may be modified administratively, pursuant to Section 17-13-0611-A, by the Zoning Administrator upon the application for such a modification by the Applicant, its successors and assigns and, if different than the Applicant, the legal title holders and any ground lessors.
- 14. The Applicant acknowledges that it is in the public interest to design, construct and maintain the project in a manner which promotes, enables and maximizes universal access throughout the Property. Plans for all buildings and improvements on the Property shall be reviewed and approved by the Mayor's Oflice for People with Disabilities to ensure compliance with all applicable laws and regulations related to access for persons with disabilities and to promote the highest standard of accessibility.
- 15. The Applicant acknowledges that il is in the public interest to design, construct, renovate and maintain all buildings in a manner that provides healthier indoor environments, reduces operating costs and conserves energy and natural resources. The Applicant shall obtain the number of points necessary to meet the requirements of the Chicago Sustainable Development Policy, in effect at the time the Part 11 review process is initialed for each improvement that is subject to the aforementioned Policy and must provide documentation verifying compliance.
- 16. The Applicant acknowledges that it is the policy of the City to maximize opportunities for Minority and Womenowned Business Enterprises ("M/WBEs") and city residents to compete for contracts and jobs on construction projects approved through the planned development process. To assist the city in promoting and tracking such M/WBE and city resident participation, an applicant for planned development approval shall provide information at three points in the city approval process. First, the applicant must submit to

A|.|iln;iiii CHICAGO I'AKK DISIKICI' ISOO-.I85S SOI I n I V. |.S I P<,\' AVLNUI- 2101 -."M <W WI. ST ig'-'sikl 1.1' /Villus-Inlroiliicci! Al'RIL 15, 20.'0 I'bn (.omim .Mi'M *M. I' IT. MIU K I 7 2<)2\)*

5-17(i I': 7S I

4

Final for Publication

DPD. as pari of ils application lor planned development approval, an MAVBE Participation Proposal. The M/WBE Participation Proposal must identify the applicant's goals for participation of certified MAVBH firms in the design, engineering and construction of the project, and of city residents in the construction work. The cily encourages goals of (i) 26% MBE and 6% WBE participation (measured against the total construction budget for the project or any phase thereof), and (ii) 50% cily resident hiring (measured against the total construction work hours for the project or any phase thereof). The M/WBE Participation Proposal must include a description of the Applicant's proposed outreach plan designed to inform M/WBEs and city residents of job and contracting opportunities. Second, at the time of the Applicant's submission for Pari II permit review for the project or any phase thereof, the Applicant must submit to DPD (a) updates (if any) to the Applicant's preliminary outreach plan, (b) a description of the Applicant's outreach efforts and evidence of such outreach, including, without limitation, copies of certified letters to M/WBE contractor associations and the ward office of the alderman in which the project is located and receipts thereof; (c) responses to the Applicant's outreach efforts, and (d) updates (if any) to the applicant's M/WBE and city resident participation goals. Third, prior to issuance of a Certificate of Occupancy for the project or any phase thereof, Ihe Applicant must provide DPD with the actual level of M/WBE and cily resident participation in the project or any phase thereof, and evidence of such participation. In addition to the forgoing, DPD may request such additional information as the department determines may be necessary or useful in evaluating the extent to which M/WBEs and cily residents are informed of and utilized in planned development projects. All such information will be provided in a form acceptable to the Zoning Administrator. DPD will report the data it collects regarding projected and actual employment of M/WBEs and cily residents in planned development projects twice yearly to the Chicago Plan Commission and annually lo the Chicago City Council and the Mayor.

17. This Planned Development shall be governed by Seciion 17-13-0612. Should this Planned Development ordinance lapse, the Zoning Administrator shall initiate a Zoning Map Amendment to rezone the property to M2-2 and Cl-2.

Ap|>hu.t:u AiMri.^ inuiKluCol I liiitnmini ..Mil CHIf ACO I'AKK OIS I I? It I .iSiUMiKS SOUTI I V'.'h.S I'h!≺\' AVLNIj! MOI-Jii') VV I- S I ATM! Ii. SI I'lI VUI.K 17 .702U

5

.S I'IU 1.1

v|7(i|y7:s.l

Final for Publication

BULK REGULATIONS AND DATA TABLE

NET SITE AREA: AREA IN PUBLIC RIGHT OF WAY: GROSS SITE AREA: 758.724 s.f. 125,763 s.f. 884,487 s.f.

MAXIMUM FAR:

MAXIMUM BUILDING HEIGHT:

MINIMUM PARKING SPACES:

MINIMUM LOADING SPACES:

MINIMUM BICYCLE PARKING SPACES: 80

SETBACKS:

FRONT YARD: REAR YARD: SIDE YARDS:

in accordance with site plan in accordance with site plan in accordance with site plan

Final for Publication

B3-1

. M2-3 I

ern Avenue c and two story building

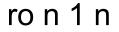
EXISTING ZONING MAP

Drawing Legend:

Property Line (Net Site Area)

Planned Development Boundary Line (Gro5s5ne Ares)

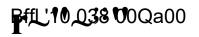
PLANMEDDEVzLCP^ENi'/'^XXX CIT CAC-O !V RK DIS I r?IC " - PARr-r .-,96



John Ron.m Architects t.io r.:-.f < »'> m ji :

Final for Pubis





; 4830 S Western Avenue j Proposed park and two story building DO H3

l-u L.jrrjn.1 - -- ■

- A- Single ► jmily Residtflt .II
- A! MuitilamilyRcsidcnlial
- R Institutional (-3 Scfioo'i
- r iVe.-rhan:,!,-
- (5 Industrial
- H Storage Units

<iOO'Poundaiy

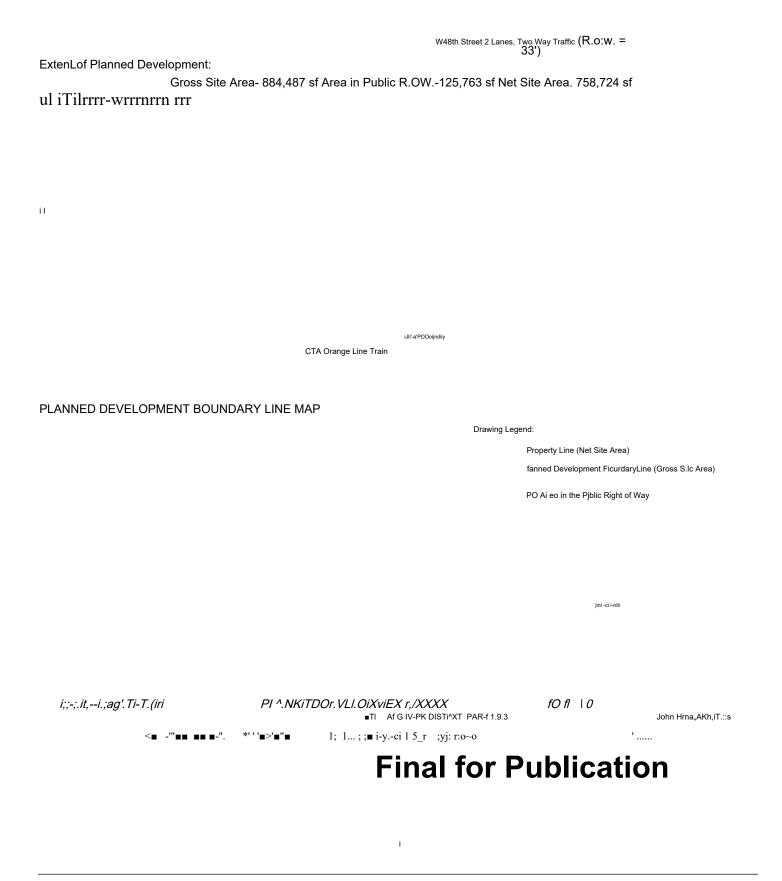
DaccpDDnDQaa gi:j

Drawing Legend:

' ' Prnpfi[yl_jne(r\.""[Srti

U-ilG'GOI-^v-I?:-:Di:;[:] I'-.',:" Pa:;; -. <

Final for Publication



-W-.jS'th Street

Proposed Vacated Street 9,806 J

Proposed Vacated Alley 9.332 sf

St™::. ₃₃ ₀'/

r .3..

 $\begin{array}{c} \text{IOSr-s'PiopfilyImc 1331-Q'PODoundiry} \\ \hline \textbf{L} \ \textbf{Ji} \\ \text{``} \ , 1 \ D^*p'\text{-} \ Q' \ pTfl \ Ll \ h; \ l \end{array}$

RIGHT-OF-WAY ADJUSTMENT

pr i_i,i*r; nrmli



 $P! \: A \: / \! / \! / \! K / \! ;: i.) :: [VLLO^{13} :' \blacksquare \blacksquare < ! i; N'!' / / ' ;: 'XY$

ron1n

Office of the City Clerk

■< / f. 'O-";. . ■ 'Ti ■ 1" H1L .,_>..'.". P. a,. cl: ,.i;',/i;,-;iOⁿi it ■• 1 y- ;rt:, r/>::>u

File #: SO2020-1899, Version: 1

ുരംഗ, **11, III ന:.-**

Pinal for Publication

jTbi^i-^uiun»∎ >[:];an;i'itti>jit<nn ,,:AjfHfffln.^ii--ii^?^n^j.tjjjrxl^CTg^g^^^rnrTTl;;-^^tTj- §

. i»r-0'POtlOvnO«i7 I

CTA Orange LineTrain-

SITE PLAN

Keynote Legend:

- Parking Let 200 Spices (Includes 9 Accessible Spaces) 2 Existing S'dcwa[^]
- 3 t/rcungSUcer Light ti>:st!ng F.re Hyt(r,int
- New-ire Hydrant
- 6 T-ashCnc'oSLirc
- Gas Meter and i'r.visf'oiiTmr on Concrete Pad ,»
- 8 r./eadowwthIV:rh
- 9 Grand Lawn
- 10 Ai li.'urial r.;r("i^id
- 11 Newt oncrctrPatl'uvirh Intermittent PI.iAis Oub^oom Terra; ^
- 11 1?
- : {. Spray Pod
- i<i Playground
- Nature P.ay t.
- Onnd^tand wiih fqu'pineiU Sior;1.':^ if} Ueinii-Vi 3t. ftcifEr*! Jsc.";k* w
- iti P.^St'Ciyf/I C(Oj)-(jfl
- .9 ; ljgpolfcS
- .'O Sr.uis/Corici f\».lid Deplcyabk1 P.IrJClvs

Drawing Legend:

-
* - Piopertyl.inc (Net Site Area)

Planned Development Boundary Line (Gro'^s Site Area)

Pi opesed Street Tree in Hush free Crate

'.-oposTd Shade/Oi narnental Tree

PubliCfklcMigiwirrV- " S(aff/rJ«Oiwimi Entry

L

Key Plan

Keynote Legend: i He.idfjii:-]f:e!'» ? Fiekliioi.be } Courtyard (i W,HCr r-Mluie

- I leaqLLiiio'vCniiyPLi^a ('-> OubRoonTer-ace
- Meadow

Graiir.II <http://Graiir.II> 3>.v> ti.

Drawing Legend:

PropertvLme

(Net Site Area)

Planned Development Bn.incJaiy L.ne (Cro^ Sue Area)

Ornamental! rec

100 200

ron1n



I.'I.--111(001 "-J '.'I Ci.vn.tO 'II V:,-, .ma I:'

II-¹ "Pi;I;' i-'LC- ■ :-" L - ■. ro-~m~/in~//in~-... ″<;∎ ->∎ Jolin ICorjn Architect". IU '.' I _fli; L)∎ ': ; **Final for Publication** C i:?i:r'!:!'!;!-i:-;k iiil Ш **D. EAST ELEVATION** © © Kt: M " ₿©́і!;!i

 M

 II

 E. SOUTH ELEVATION

EAST AND SOUTH ELEVATIONS

Keynote Legend:

Pedaimed Chicago Comrnon Brick

- 2 Alicdired Aluminum Framed Curtain Wall with Bronze Insulated Low-E Glass
- 3 Anodi/ed Aluminum rrumedCurta.n Wall with Rcllectrve Bi enze Ii isulaied Low-C G'ass

4 Doors

5 Anodized Aluminum Copmg

6. Anodi-'ed All innruiTiKpar'rVd Metal Screen 7 Rocf Top Linit with Aluminum Screen

ronin

Final for Publication

0

l 🖬

TrrrTM !. i i.iJ.J.

F. WEST ELEVATION

WEST AND NORTH ELEVATIONS

Keynote Legend-.

- Reclaimed ChicagoCornmort Brick ? Anodi/ed Alumi num Framed Curtain Wall with Bronze Insulated Low-E Glass 3 Anodized Aluminum Framed Cur tarn Wall witn Reflective Bronze insulated Low-E Glass /) Doors
- c Anodi?ed Aluminum Coping
- ri AnodTcd Alumnu.nl <http://Alumnu.nl> Fxn.indcdfV.etal Screen
- 7 Roof 1 op Unit with Aluminum Screen

I^JI ANI\F D i">!-' VI- LO-"' VIE.\^T -V V> CHICAGO ! V^i; DIS^TI"!|i' I ^ ./

r C:.HI"I:I"> .'".'I- i'.."J.". i I ."A'COOi-∎IiXJOr'J \: ∎" /.-;;∎'.

ronin

'hi in .'.orii'in Archn i:r i s '-.k; -j: -irh,"i. ;i..ui.n -.,..-,.jo il. • I • • 'tl.i[:U-JL' SITE LANDSCAPE PLAN

Drawing Legend:

Propei ty Lino

f^Jrc>|CtlLiinn Line

j ∎ ~j Directional Brushed Concrete

| Exposed Aciqmgate Conciei c

)) Pi ccast Concrete

!) integral Colored Concrete

[_') PubbcrbuTTaciiit)

j Pi CCI;; P,;.vi-, j Aiphall Pavei ncnt

ו J **r**

j Decorjtivr; Agyregai e

j Engineered 'A'Cod IVjer j Art licuil ruri "Mt Wo«jM.T.<<i

r.pin^. ^iii i∎ ji∎ ir

r--iii:i-il [;]ouv

6' VV -luihCor'j'.'t'r'] ml;

.-, ·-<f'.k'.*,!r_t-«v:i i-l:

NnturalAtea Fence

<\'H Welded Wire Mesh Fence

Perimeter Fence

Prefabr icated Bench

Rike Racks

Water Fountain

Bollard

Uphijh;

light Pole

Fountain leaiure

Scort'ooaid

I.oy ;3eorris and Slump-.

C'.ilcror>pi.':c)^c,IO"-.' WaterPuiiip

We'.H'Plaf'orms

i":iid(j':

S jsOi"ii;iec i-.'i-'. S'-j;.' iri

Emhankiv.cnt Slide Cci ncil Ring Log Seating Storage Bui Hpside-Doftiilree rM'jiniii Iree

Si" atl.'Tree O.nainei'iiaM'iee I-vertjrt'en Tree

il. hPn.,;

." ..I '**=**'•;! Aw S-vrcl.ntj F--ci." v;0'vE-1-;r./P.-!li-

i"! Ar^.CDr.'I'\'iil ."rliCAGO i:"":r; li"i-!

ronin ,<jtm Ro:--fln /\rrh(rrtr ~

File #: SO2020-1899, Version: 1

DEPARTMENT OP' PLANNING AND DEVELOPMENT CITY OE CHICAGO

MEMORANDUM

To: Aldennan Thomas Tunney Chairman, City Council Committee on Zoning

Fron, -*f^fC.

Maurice D. Cox, Chicago Plan Commission

Date: September 17, 2020

Re: Proposed Parks and Open Space Planned Development for the property generally located at 4800 S. Western Ave.

On September 17, 2020, the Chicago Plan Commission recommended approval of the proposed planned development submitted by the Chicago Park District. A copy of the proposed planned development is attached. I would very much appreciate your assistance in having this introduced at the next possible City Council Committee on Zoning.

Also enclosed is a copy of the staff report (o the Plan Commission which includes the Department of Planning and Development, Bureau of Zoning and Land Use recommendation and a copy of the resolution. If you have any questions in this regard, please do not hesitate to contact me at 744-9476.

Cc: Steve Valen/Jano

PD Master File (Original PD, copy of memo)

121 NORTH LASALLE STREET, ROOM 1000, CHICAGO, ILLINOIS 60602