

Legislation Text

File #: SO2020-3707, Version: 1

ORDINANCE ¹ BE IT ORDAINED BY THE CITY COUNCIL OF THE

CITY OF CHICAGO:

SECTION 1. That the Chicago Zoning Ordinance be amended by changing all of the Residential-Business Planned Development No. 1347 symbols and indications as shown on Map 13-G in the area bounded by:

West Winona Street; the public alley next east of and parallel to North Broadway; a line 400 feet next south of and parallel to West Winona Street; North Broadway; West Winnemac Avenue; a line 156.10 feet next west of and parallel to North Broadway; the public alley next north of and parallel to West Winnemac Avenue; the public alley next west of and parallel to North Broadway; West Carmen Avenue; North Broadway; a line 250 feet next south of and parallel to West Winona Street; a line 135 feet next east of and parallel to North Broadway; a line 100 feet next south of and parallel to West Winona Street; North Broadway;

to those of Residential-Business Planned Development No. 1347, as amended.

SECTION 2. This Ordinance shall be in force and effect from and after its passage and publication.

FINAL FOR PUBLICATION

5046-5056 North Broadway; 1200 West Winnemac Avenue; 5077 North Broadway; 5051 -5063 North Broadway; 1 125 West Winona Street

HASTU 74759264]

RESIDENTIAL-BUSINESS PLANNED DEVELOPMENT NO. 1347, AS AMENDED PLANNED DEVELOPMENT STATEMENTS

- The area delineated herein as Planned Development Number TBD. ("Planned Development") consists of approximately 125,370 square feet of property which is depicted on the attached Planned Development Boundary and Property Line Map ("Property"). 5050 North Broadway Property, LLC is the "Applicant" for this planned development pursuant to authorization from the other owners.
- 2. The requirements, obligations and conditions contained within this Planned Development shall be binding upon the Applicant, its successors and assigns and, if different than the Applicant, the legal title holders and any ground lessors. All rights granted hereunder to the Applicant shall inure to the benefit of the Applicant's successors and assigns and, if different than the Applicant, the legal title holder and any ground lessors. Furthermore, pursuant to the requirements of Section 17-8-0400 of the Chicago Zoning Ordinance (the "Zoning Ordinance"), the Property, at the time of application for amendments, modifications or changes (administrative, legislative or otherwise) to this Planned Development, shall be under single ownership or designated control. Single designated control is defined in Section 17-8-0400 of the Zoning Ordinance.
- 3. All applicable official reviews, approvals or permits are required to be obtained by the Applicant or its successors, assignees or grantees. Any dedication or vacation of streets or alleys or grants of easements or any adjustment of the right-of-way shall require a separate submittal to the Chicago Department of Transportation ("CDOT") on behalf of the Applicant or its successors, assigns or grantees.

Any requests for grants of privilege, or any items encroaching on the public way, shall be in compliance with the Plans.

Ingress or egress shall be pursuant to the Plans and may be subject to the review and approval of the Department of Planning and Development ("DPD") and CDOT. Closure of all or any public street or alley during demolition or construction shall be subject to the review and approval of CDOT.

All work proposed in the public way must be designed and constructed in accordance with CDOT Standards for Work in the Public Way and in compliance with the Municipal Code of the City of Chicago. Prior to the issuance of any Part II approval, the submitted plans must be approved by CDOT.

4. This Plan of Development consists of these 16 Statements; a Bulk Regulations and Data Table and the following exhibits and plans attached hereto prepared by Booth Hansen and dated December 17, 2020 (the "Plans"): an Existing Zoning Map; an Existing Land Use Map; a Planned Development Boundary and Property Line Map; a Subarea Map; a Subarea A Site Plan; a Subarea B Site Plan; a Subarea A Landscape Plan; a Subarea B Landscape Plan and Details; a Subarea A Green Roof Plan; a Subarea B Green Roof Plan; Subarea A Elevations (North, South, East and West); Subarea B Elevations (North, South, East and West); Subarea B Elevations (North, South, East and West) and that certain Advisory Opinion issued on November 16, 2018. In any instance where a provision of this Planned Development conflicts with the Chicago Building Code, the Building Code shall control. This Planned Development conforms to the intent and purpose of the Zoning Ordinance, and all requirements thereof, and satisfies Ihe established criteria for approval as a Planned Development. In case ofa conflict between the terms of this Planned Development Ordinance and the Zoning Ordinance, this Planned Development Ordinance shall control.

5050 North Broadway Properly. LLC
5046-5056 North Broadway; 1200 West Winnemac Avenue; 5077 North Broadway; 5051
5063 North Broadway; 1 125 West Winona Street
Inlroduced: July 22. 2020

Plan Commission: December 17. 2020

PUBLICATION

! \S i I ; i'oV.V) 1 2

- 5. The following uses are permitted in the area delineated herein as a Business Planned Development: Dwelling Units located on and above the ground floor; Multi-Unit Residential; Cultural Exhibits and Libraries; Animal Services (excluding shelter/boarding kennels and stables); Artist Work or Sales Space; Business Support Services; Eating and Drinking Establishments (all, including outdoor patio on a rooftop and at grade); Small Venues; Financial Services (excluding payday loan, pawn shops and drive-through facilities); Food and Beverage Retail Sales; Vacation Rental; Medical Service; Office; Personal Service; Repair or Laundry Service, Consumer; General Retail Sales; Indoor Participant Sports and Recreation; Children's Play Center; School; Daycare; Artisan Manufacturing; Co-located Wireless Communication Facilities; accessory and non-accessory parking (up to 45% pursuant to Section 17-10-0503) and related, incidental and accessory uses.
- 6. On-Premise signs and temporary signs, such as construction and marketing signs, shall be permitted within the Planned Development, subject to the review and approval of DPD. Off-Premise signs are prohibited within the boundary of the Planned Development.
- 7. For purposes of height measurement, the definitions in the Zoning Ordinance shall apply. The height of any building shall also be subject to height limitations, if any, established by the Federal Aviation Administration.
- 8. The maximum permitted Floor Area Ratio ("FAR") for the Property shall be in accordance with the attached Bulk Regulations and Data Table. For the purposes of FAR calculations and measurements, the definitions in the Zoning Ordinance shall apply. The permitted FAR identified in the Bulk Regulations and Data Table has been determined using a Net Site Area of 125,370 square feet and an FAR of 5.0.
- 9. Upon review and determination, "Part II Review", pursuant to Section 17-13-0610 of the Zoning Ordinance, a Part 11 Review Fee shall be assessed by DPD. The fee, as determined by staff at the time, is final and binding on the Applicant and must be paid to the Department of Revenue prior to the issuance of any Part II approval.
- 10. The Site and Landscape Plans shall be in substantial conformance with the Landscape Ordinance and any other corresponding regulations and guidelines. Final landscape plan review and approval will be by DPD. Any interim reviews associated with site plan review or Part II reviews, are conditional until final Part II approval.
- 11. The Applicant shall comply with Rules and Regulations for the Maintenance of Stockpiles promulgated by the Commissioners of the Departments of Streets and Sanitation, Fleet and Facility Management and Buildings, under Section 13-32-125 of the Municipal Code, or any other provision of that Code.
- 12. The terms and conditions of development under this Planned Development ordinance may be modified administratively, pursuant to section 17-13-061 1-A of the Zoning Ordinance by the Zoning Administrator upon the application for such a modification by the Applicant, its successors and assigns and, if different than the Applicant, the legal title holders and any ground lessors.
- 13. The Applicant acknowledges that it is in the public interest to design, construct and maintain the project in a manner which promotes, enables and maximizes universal access throughout the Property. Plans for

 Applicant:
 5050 North Broadway Property. LLC

 'Address:
 5046-5056 North Broadway: 1200 West Winnemac Avenue; 5077 North Broadway: 5051-5063 North Broadway; 1 125 West Winona Street Introduced:

 'Plan Commission:
 December 1 7. 2020

FINAL FOR

i :..\S I \I 7175926-1 2

all buildings and improvements on the Property shall be reviewed and approved by the Mayor's Office for

PUBLICATION

People with Disabilities to ensure compliance with all applicable laws and regulations related to access for persons with disabilities and to promote the highest standard of accessibility.

- 14. The Applicant acknowledges that il is in the public interest to design, construct, renovate and maintain all buildings in a manner that provides healthier indoor environments, reduces operating costs and conserves energy and natural resources. The Applicant: shall achieve building certification and provide a 50% net green roofor comply with the current City Sustainability Policy.
- 15. The Applicant acknowledges and agrees that the rezoning of the Property from 131-2 to Neighborhood Shopping District to C2-5 Motor Vehicle-Related Commercial District and then to this Residential-Business Planned Development No. 1347 triggers the requirements of Section 2-44-080 of the Municipal Code (the "Affordable Requirements Ordinance" or "ARO"). Any developer of a "residential housing project" within the meaning of the ARO must: (i) set aside 10% of the housing units in the residential housing project ("ARO Units") as affordable units, or with the approval of the commissioner of the Department of Housing ("DOH") (subject to the transition provisions of Section 2-44-040(c)), in consultation with the commissioner of the Department of Planning and Development ("DPD") as appropriate; (ii) pay a fee in lieu of the development of the ARO Units (Cash Payment); or (iii) any combination of (i) and (ii); provided, however, that residential housing projects with 20 or more units must provide at least 25%> of the ARO Units on-site or off-site (Required Units). If the developer elects to provide ARO Units off-site, the off-site ARO Units must be located within a two-mile radius from the residential housing project and in the same or a different higher income area or downtown district. The Property is located in a higher income area within the meaning of the ARO and the project has a total of 525 units. As a result, the Applicant's affordable housing obligation is 53 ARO Units (10%> of 525, rounded up). Subarea A is improved with 345 rental units and the Applicant satisfied its affordable housing obligation by providing 35 ARO units pursuant to a previously recorded affordable housing agreement. The Applicant has agreed to satisfy its affordable housing obligation for Subarea B by providing 18 ARO Units in the rental building to be constructed in the Planned Development to be approved by the Department of Housing in consultation with DPD as appropriate, as set forth in the Affordable Housing Profile

Form attached hereto as Exhibit []. The Applicant agrees that the ARO rental Units must be affordable to households earning no more than 60% of the Chicago Primary Metropolitan Statistical Area Median Income (AMI), as updated annually by the City of Chicago. If the Applicant subsequently reduces (or increases) the number of ARO Units in the Planned Development, the Applicant shall update and resubmit the Affordable Housing Profile Form to the Department of Housing for review and approval, and DOH may adjust the number of required ARO Units without amending the Planned Development. Prior to the issuance of any building permits for any residential building in the Planned Development, including, without limitation, excavation or foundation permits, the Applicant must record an affordable housing agreement in accordance with Section 2-44-080(L). The terms of the affordable housing agreement and any amendments thereto are incorporated herein by this reference. The Applicant acknowledges and agrees that the affordable housing agreement will be recorded

Applicant: Address:	5050 North Broadway Property. I 5046-5056 North Broadway; 120 5063 North Broadway: I 125 Wes Introduced: July 22, 2020	West Winnemac Avenue; 5077 North Broadway; 505 1 -
Plan Commis	sion: December 17.2020	FINAL F'OR

LAsni7,17S026.12

against the Planned Development, or the applicable portion thereof, and will constitute a lien against such property.

PUBLICATION

The Commissioner of DOI I may enforce remedies for any breach of this Statement 15, including any breach of any affordable housing agreement, and enter into settlement agreements with respect lo any such breach, subject to the approval of the Corporation Counsel, without amending the Planned Development.

16. This Planned Development shall be governed by Section 17-13-0612 of the Zoning Ordinance. Should this Planned Development ordinance lapse, the Commissioner of DPD shall initiate a Zoning Map Amendment to rezone the property to Residential-Business Planned Development No. 1347, as it existed prior to this amendment.

FINAL FOR PUBLICATION

Applicant:5050 North Broadway Property. LLCAddress:5046-5056 North Broadway; 1200 West Winnemac Avenue: 5077 North Broadway; 5051-
5063 North Broadway: 1 125 West Winona Street
Introduced: July 22, 2020

Plan Commission: December 17.2020

KASIM7.175V2(vl 2

RESIDENTIAL-BUSINESS PLANNED DEVELOPMENT NO. 1347, AS AMENDED BULK REGULATIONS AND DATA TABLE

Gross Site Area (sf):

Area of Public Rights-of-Way (sf):

Net Site Area (sf):

Maximum Floor Area Ratio:

Maximum Number of Dwelling Units:

Subarea A:

Subarea B: Minimum Off-Street Parking Spaces:

Subarea A:

Subarea B: Minimum Off-Street Loading Spaces:

Subarea A:

Subarea B: Maximum Building Height:

Subarea A:

Subarea B: Minimum Setbacks:

196,24 I

70,871

125,370

5.0

710

345

365

600 (existing to remain)

3 (10'x25') 2(10'x25')

149*8"

90'6" (lop of mechanical) Per plans

FINAL FOR PUBLICATION

Applicant:5050 North Broadway Property. LLCAddress:5046-5056 North Broadway: 1200 West Winnemac Avenue: 5077 North Broadway;
5051-5063 North Broadway; I 125 West Winona Street
Introduced:
July 22, 2020I'lan Commission: December 17. 2020

!^L.AS ! \ 1 7-175S>26 I 2

FINAL FOR PUBLICATION

Existing Zoning Map

5050 BROADWAY DEVELOPMENT APPLICANT . 5050 Nwsh BtoMlwiy Property LLC
PROJECT ADDRESS
5046-5056 Nwsh Btoatiway * 200 West Winnemac Avenue 5077 BOOTH HANSEN
Norm R.'o;-icnvr]y 505*-5Q03 Nor:li &'0ac:-vay 1125 West Winona Street u
INTRODUCTION DATE July 22 2020 PLAN COMMISSION DATE December :7 2020

Legend

#ST.	Number of Stories	PL	Parking Lot
RT	Retail	VL	Vacant Lot
RS	Residential	S	Site
С	Commercial	SC	School

FINAL FOR PUBLICATION

5050 BROADWAY DEVELOPMENT applicant

Existing Land Use Map

PROJECT ADDRESS

CURB EXTENSION W/ ADA RAMP

WINNEMAC AVE

i.00 North B.'oaci-.voy P-onorty LLC I'-o-^Ooo North Rru;Hj-.v:jy KilX Wost Wir-nerr.-;;; Avoo..i-North Hr,.:j-::'.vfiy 5051-5ES3 North B'Oiioivav ==*SWsstVy INTRODUCTION DA11 J-::/v ?0:-0 PLAN COMMISSION DATE Uccon he-1,"

> Net Site Area: 125,370 sf A • IV u, *lai -m o-7H * Area in Right of Way: 70,871 sf Gross Site Area: 196,241 sf publication

FINAL FOR

Plan Development Boundary and Property Line Map

5050 BROADWAY DEVELOPMENT applicant

PROJECT ADDRESS INTRODUCIION DATE

5050 Nam Broad-.vav P'oporvy LLC 50--lo-505(3 North Broadway i200 West Wrrinorr.ac Avenue 507/ North Broadway 5051-5053 Not In Broadway "25 Wost VVrnona Stroo; Ju:v 22 2020 PLAN COMMISSION DATE Dycornbsi 17 2020

3 Z

<٧

».

FINAL FOR PUBLICATION

SITE

Sub Area Map

5050 BROADWAY DEVELOPMENT applicant

PROJECT ADDRESS INTRODUCTION DATE

SOW Ncill'i Hroadway Propoly LLC 50-6-5055 Nor Hi Broadway COO West Winncinac Avcour.: 5071 Norm Broadway 505 i -5063 North Broadway 1125 West Winnea Sirom Jolv 22 2020 PLAN COMMISSION DATE Dmc-tUb)7 2020 EXISTING FIRE HYDRANT

CARMEN AVE owo-way,

NEW 'NO PARKING SCHOOL DAYS -7 30AM - 6 30FM - MON - FRt" SIGNAGE (SIGN CODE R7-9-33)

EXISTING CURB CUT TO -BELOW GRADE PARKING 1-WAY TRAFFIC NEW SHADE TREES IN - FLUSH ON-GRADE PLANTER. TYP. NEW SHADE TREES IN FLUSH ON-GRADE PLANTER. TYP. EXISTING CURB CUT EX1SI1^JG=5T0F">3AR= STRIPING. VI I-

Printed on 4/8/2022 powered by Legistar™

Sub Area A - Site Plan


APPLICANT PROJECT ADDRESS

INTRODUCTION DATE

5050 North Broacway Properly LLC

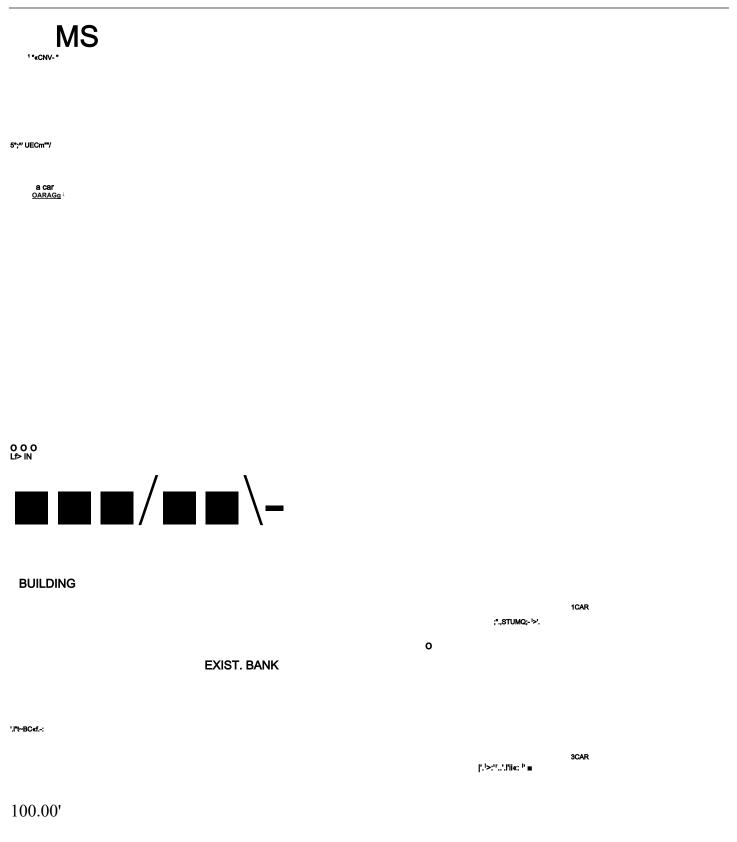
50"5-505G North Droaoway 1200 West Winnemac Avenue 5077 North Broadway 5051 5065 Nonh Broadway 1125 West Winnen Street July 22 2020 PLAN COMMISSION DATE Dec.: iv.o., i 17 2020

NEW	PARKWAY	TREES
W/ AT-GRADE PLANTE	ERS	





1



FZLAL FOR PUBLICATION

to

Sub Area B - Site Plan

5050 BROADWAY DEVELOPMENT applicant

PROJECT ADDRESS INTRODUCTION DATE

5050 Norm iirondway Properly LLC 50-6-5056 North Broadway :200 W]s: Winne.Tiac Aver:¹.;? 507V North Broadway 5051-5063 North Broadway 1125 West Winona Strooi July 22 2020 PLAN COMMISSION DATE Docornoer 1 7 2020 -Inner diameter opening of existing tree grates within the project site must be expanded 6* from outside circumference of .ill existing trees Lava rock fines must be used between the parkway tree and grate to eliminate vo

-For all new Uce planting within existing lice grates, the tree grille opening must be openined to 7A' t.ava rock fines must be used between the parkway iree and grate to elimmaic voids

CARMEN AVENUE

WINNEMAC AVENUE

29-0-^ 15'.0" ^ 77'-Q" FINAL FOR PUBLICATION

Sub Area A - Landscape Plan

5050 BROADWAY DEVELOPMENT applicant PROJECT ADDRESS. INTRODUCTION DATE 5050 Noun H.-oacl-.vay P:o;wily LLC 50'1'5-505'5 Nonh Broadway 1200 W-;;;; Winnemac Avt-m.'-j 5077 Nnirr; Broadway 5051 -50-53 North Broadway ∎ 125 Wos: W"ona Jv.ly 22 2020 PLAN COMMISSION DATE Decent** 17 202 F1J W GINKO BILOJA JMALE UNIKM: CULTIVAR OM.Y) TR[I S I] CUL-BED PARKWAY p: anters. t i p 🛛 🔳 -/ 25'-0' I 25'-0-/ 25" 0- 20" - 0- . **___ &**-O; NEWF. JERCUS BICOLATI TREES IN CURD-ID PARKWAY PLANTERS. TYP WWINONA AVENUE 11-0" 2a'-0**X-**Ν ; ,...-i:BU.ILI3INGc2 ^ \ • ^'c ? ^v r^UILiDjNGoi^^: itT>^ - 5Q83|j BROADW^Y^ "' LU z LU > < >-I € o cc CD UtiOCGUPIABLE i" : gbeen':rop'f ".. ;.-

EXISTING BANK Ti,

UNOCCUPIABLE-, ' GREEN ROOF

WrUNOCCURIABliEv*' . V..GREEN ROOF:V

>____< o CQ => CL

100'-0"

EXISTING SHADE TREE IN TREE GRATE TO REMAIN. IYP

EXISTING PARKING GARAGE

NOTE • INNER DIAMETER OPENING O' EXISTING TREE GRATES WITHIN PROJECT SITE MUST BE BRANDED > FROM OUTSIDE CIRCUMFERENCE OF ALL EXSUNG TREES LAVA ROCK FINES MUST BE USED BETWEEN PAR-IWA'' TREE AND GRATE": TO ELIMINAIE VOIDS

• TO* ALL N:IW TREE PLANTING W=TH:N EXISTING IRFE] GRACES. THE PJ.-HEE G GRIAA; O OPMING MUST EE J EXPANDED 2" I AVA ROCK TIN:.S MUST 3E USED BETWEEN PARKWA TREE AND GRATE TO ELIMINATE VOIDS

Sub Area B - Landscape Plan

5050 BROADWAY DEVELOPMENT applicant

PROJECT ADDRESS

INTRODUCTION DATE

5050 North Broadway Property LI C

50-15-5053 Noun 8r:ad- vay 1200 West Winneinac Avonuo North B.oathvay 5051-5055 Nofth Broadway 1/5 West W. July 22 2020 PLAN COMMISSION DATE Dacorrlijot 1 7

ono Sue :?020

SHADE 1REEWI1H STRONG CENTIWL LEADEN (00 NOT PRUNE. STAKE. OH WRAP TREES UNIESS DIRECTED TO DO SO BY THE LANDSCAPE ARCHITECT)

TREE WATERING BAG (SEE SPECIFICATIONS! INSTALL SAME DAY* TREE IS PLANTED. BAG TO REMAIN ON TREE AND KEPT FULL THROUGHOUT THE GROWING SEASON DURING FUL WARRANTY PERIOD CAST IRON TREE GRATE. SEE ENLARGED DETAIL CENTER TRUNK IN TREE GRATE OPENING NEW SIDEWALK

EXTENT OF SOIL EXCAVATION AND PLANTING MIX BACKFILL TAMPEO PLANTING MIX AROUND BASE OF ROOT BALL

UNEXCAVATEO / UNDISTURBED SUBGRADE

TREE IN TREE GRATE DETAIL NOT TO SCALE

FINAL FOR PUBLICATION

APPLICANT PROJECT ADDRESS

INTRODUCTION DATE ■050 Nonh I.iroa >*« ;0E Norn lor;:-, B-oaa-.vav ■Jway Procorry LLC Ilroac-.vay 1200 Wr»ł V':'iin 505'-5CG3 NorJi Broadway PLAN COMMISSION DATi:

i ;.?5 vvoii Wiacna \$uee: !)-:oor-:bo! 17 2020 1 HOMED CONCRETE IECL ON ALL FOUR SIDES OF GRATE

CONCRETE SIDTWAIK 13 HI BAR AI T AT MIL) TO FRAME S¹ X IO¹ CAST IRON THEE GRATE ANO FRAW.L NEENAH MODEL

BLACK LAVA ROCK MULCH, FULL DLPTH OF VOID BETWEEN TOP OF ROOTBALL AND BOTTOM OF TREE GRATE 18GAUGE \n"x 1/7" WIRE MESH. LEAVE 12> OPENINGS AROUND THE TRUNK TREE ROOTBALL PLANTING MIX BACKFILL

> " TREE GRATE INSTALLATION DETAIL O SCALE: !== !== «=

FINAL FOR PUBLICATION

5050 BROADWAY DEVELOPMENT applicant

PROJECT ADDRESS INTRODUCTION DATE

5050 Norm Broadv.-ay 5051-5002. Nona Broadvay July 22 2020 PLAN COMMISSION DATE

mac Avenue- 507/ 1125 Wesi Wrnona Sir Doc-::mrjor 17 2020

FINAL FOR PUBLICATION

NOTES'

1. 10% of paving area can be green roof

2. Green roof area calculation may be adjusted due to mechanical areas, TBD.

LOWER BUILDING ROOF

Roof Area = 23,150 SF Mech = 1,350 SF Net Roof Area = 21,800 SF 50% Green Roof = 10,900 SF

*y// *!§mW&Wsm^k*

,j:.- pENfH₀∪SE-R'60F""" ∨"

UPPER BUILDING ROOF Roof Area = 14,934 SF Mech = 325 SF Net Roof Area = 14,609 SF 50% Green Roof = 7 305 SF

> -ro <u>' IT</u> <u>1</u>

Office of the City Clerk

LEGEND

VEGETATION/ GREEN ROOE

MECHANICAL

Sub Area A - Green Roof Plan

5050 BROADWAY DEVELOPMENT applicant

PROJECT ADDRESS

.050 North Broadway Prooorty LLC <M0-5050 North Broadway 1200 West Winnoir.aC Avonua 50" No:*:- Broacway S051-50S2. No-:h Broadway I ::25 Wfea Wir-ao; INTRODUCTION DATE Ji.ly 22 2020 PLAN COMMISSION DATE December ;7 20: W WINONA AVENUE



-- i5'-0"+;-NEEDS SURVEY VERIFICATION

V

50% GREEN ROOF PER BUILDING

EXISTING BANK

FINAL FOR PUBLICATION

EXISTING PARKING GARAGE /-- PARKING GARAGE

EXISTING PARKING GARAGE

LEGEND

VhGEIAIION/ GR ROOF MECHANICAL

APPI ICANT PROJECT ADDRESS

INTRODUCTION DATE

5050 NoMh Broadway Properly U.C

5Qi6-5056 North Broadway 1200 Was; Winnemac Avenue 5077 No'th Broadway 5051-5053 Nona Broadway 1125 V*tsl Wrnona Sue July 22 2020 PLAN COMMISSION DATE Deceraaer 17 2020

FINAL FOR PUBLICATION


<

g g o

۵g

S

5 o



- •
- •
- •

-a 🗆 🗆 🗆 czi

- • • •

_

C O "∎4-' CO >			
LU ∎4-> to			
CD I < CO CD			
n ty)			

Sub Area A - Elevations

5050 BROADWAY DEVELOPMENT applicant

PROJECT ADDRESS'

INTRODUCTION DATE

5050 North ".roadway PioMity U.C 5:-:5-505i Nat" Broadway 1205 Wc-sl Wnr-omai: A>'d:\.e 557' Nona Broadway 505' -5063 'Jon¹- Broadway 1125 W-ast W = -or ra S; Ji.ly 22 2020 PLAN COMMISSION DATE Dor.omooi :// 2020

Sub Area A - Elevations

APPLICANT PROJECT ADDRESS

INTRODUCTION DATE

1)050 Norm Broadway Property LLC 50-16-5050 North Broadway 1200 Wosl Winneinac Avenue 5077 North B-oadway 5051-SOW North Broadway tt?S Was: W*-.ona St¹ I..ly 22 5020 PLAN COMMISSION DATE ri.*-.; 'i * 2020

3 O (/)

CO CD

JQ 3 (fi

Sub Area A - Elevations

APPLICANT PROJECT ADDRESS


INTRODUCTION DATE

5050 North BroaOivay Property LI C

5CM8-Cl056 North Broadway 1200 Woel VUrretnac Avenue 507/ North Broacway 5051-5053 North B'oao'way 1125 Wes; Winona Sin.:-; Ir.ly 22 >020 PLAN COMMISSION DATE Decorr.ber 17 2020 CC VCC III > 0. (- Q_ O I-

NJMS M33W O/I 13<JVUVd0/J

FINAL FOR PUBLICATION



3

Sub Area B - Elevations

APPLICAN I PROJECT ADDRESS

IN1R0DUCII0N DATE

5050 North Broadway Properly LLC 50'1'3-505G Norm Broadway 1200 Wesl Winnemac: Nona Broadway 5051-5053 North Broadway 1125 J.Jy 22 2020 PI AN COMMISSION DATE Deer:

Wenuo 507/ .'Vest Winona



C CO > 0) LU ■(J-' CO 0)

CD CO CD

FINAL FOR PUBLICATION Sub Area B - Elevations

5050 BROADWAY DEVELOPMENT applicant

PROJECT ADDRESS. INTRODUCTION DATE

5050 Nonh Broadway Properly LLC 50-15-5055 Norih Broadway 1200 Wo = I vVmnernar Avenue 50/7 North Broadway 5051 -5053 North Broadway 1: 25 VWuat VVnona S July 22 2020 PLAN COMMISSION DATE [Joitorthar I,' 2020

Sub Area B - Elevations

APPLICANT PROJECT ADDRESS

INTRODUCTION DATE

5050 North Broadway Property LLC SWO-5050 North Broadway 🔳 200 Wost Wn'lK North Broadway 5051-5053 North Broadway Ju'v 22 5020 PLAN COMMISSION DATE

ina Siteet :02ťi

DEPARTMENT OF PLANNING AND DEVELOPMENT CITY OF CHICAGO

MEMORANDUM

To: Alderman Thomas Tunney Chairman, City Council Committee on Zoning

From:

Maurice D. Cox Chicago Plan Commission

Date: December 17, 2020

Re: Proposed Amendment to Residential Business Planned Development #1347, for the property generally located at 5051 N Broadway Avenue

On December 17, 2020, the Chicago Plan Commission recommended approval of the proposed planned development submitted by, 5050 North Broadway Property LLC. A copy of the proposed planned development is attached. I would very much appreciate your assistance in having this introduced at the next possible City Council Committee on Zoning.

Also enclosed is a copy of the staff report to the Plan Commission which includes the Department of Planning and Development, Bureau of Zoning and Land Use recommendation and a copy of the resolution. If you have any questions in this regard, please do not hesitate to contact me at 744-9476.

Cc: Steve Valenziano

PD Master File (Original PD, copy of memo)

121 NORTH LASALLE STREET, ROOM 1000, CHICAGO, ILLINOIS 60602